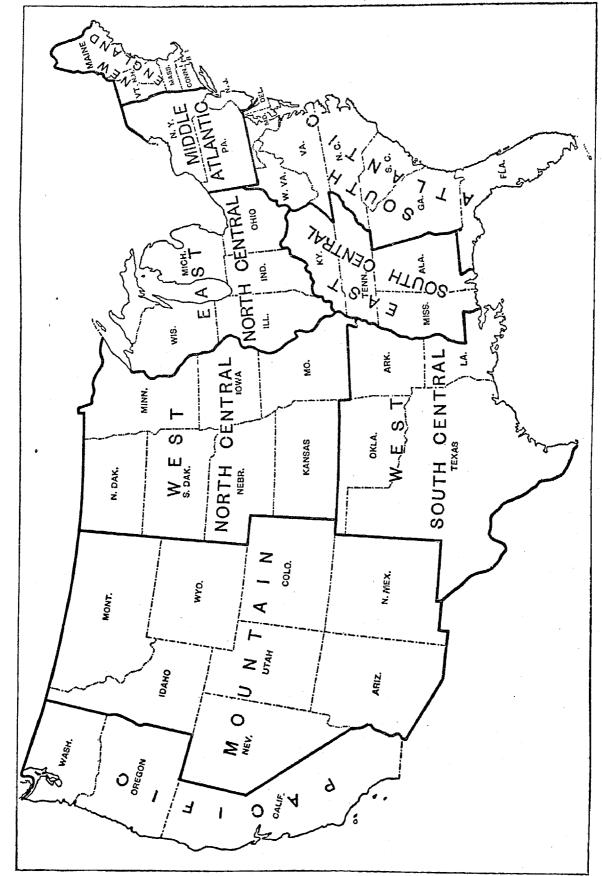
UNITED STATES SUMMARY

BY

GEOGRAPHIC DIVISIONS AND STATES

5

70220-31----2



MAP OF THE UNITED STATES, SHOWING GEOGRAPHIC DIVISIONS

AGRICULTURE—UNITED STATES

NUMBER OF FARMS, FARM ACREAGE, AND SPECIFIED FARM VALUES, BY STATES, 1930

		AI	L LAND IN FAI	RMS, APRIL 1,	1930, CLASSIFIE	D ACCORDING T	O USE IN 1929	
DIVISION AND STATE	Number of farms, April 1,			Crop land			Pasture land	
	1930	All land in farms	Crops harvested	Crop failure	Idle or fallow	Plowable	Woodland	All other
		(acres)	(acres)	(acres)	(acres)	(acres)	(acres)	(acres)
United States	. 6, 288, 648	986, 771, 016	359, 242, 091	12, 708, 583	41, 287, 216	109, 159, 914	85, 321, 900	269, 672, 710
GEOGRAPHIC DIVISIONS:								
New England.	124, 925	14, 283, 197	3, 659, 340	40, 584	314, 938	964, 532	3, 146, 936	2, 155, 032
Middle Atlantic	357,603	35, 047, 145	14, 323, 597	336, 223	2, 295, 636	4, 353, 015	3, 333, 790	4, 529, 139
East North Central	- 966, 502	110, 891, 179	56, 644, 354	1, 594, 831	5, 192, 841	14, 627, 889	12, 547, 421	9, 140, 198
West North Central	1, 112, 755	265, 487, 907	138, 715, 660	4, 057, 686	7, 511, 492	34, 405, 973	13, 261, 050	50, 546, 959
South Atlantic		86, 362, 715	27, 519, 597	567, 628	5, 978, 960	7, 785, 772	9,067,087	4, 941, 567
East South Central		72, 817, 357	25, 148, 170	599, 784	4, 498, 611	10, 844, 764	8,075,842	3, 816, 240
West South Central		183, 906, 346	56, 837, 540	2, 863, 539	5, 045, 984	16, 490, 673	20, 997, 409	70, 120, 970
Mountain Pacific		157, 450, 133 60, 525, 037	23, 279, 028 13, 114, 805	2, 062, 906 583, 402	5, 309, 290 5, 139, 464	15, 217, 230 4, 470, 066	6, 839, 068 8, 053, 297	99, 335, 383 25, 087, 222
NEW ENGLAND;								
Maine		4, 639, 938	1, 304, 014	6,445	91, 306	259, 265	878, 810	499, 461
New Hampshire	. 14,906	1, 960, 061	380, 105	4,074	38, 003	106, 355	576, 398	· 249, 871
Vermont.	24,898	3, 896, 097	1, 073, 693	6, 489	47, 835	274, 179	• 1,017,750	899, 742
Massachusetts	- 25, 598	2,005,461	474, 167	9, 917	79, 970	161, 685	344, 719	246, 684
Rhode Island	3,322	279, 361	55, 214	2, 117	10, 925	35, 205	37, 854	27, 373
Connecticut	- 17, 195	1, 502, 279	372, 147	11, 542	46, 899	127, 843	291, 405	231, 901
MIDDLE ATLANTIC: New York	1-0 -000	11 646 44						
New Jersey		17, 979, 633	6, 958, 936	169, 393	1, 025, 986	2, 375, 854	1, 949, 441	2, 974, 850
Pennsylvania	. 25, 378 . 172, 419	1, 758, 027	776, 954	19,851	190, 510	197, 856	46, 576	95, 175
EAST NORTH CENTRAL:	. 112, 410	15, 309, 485	6, 587, 707	146, 979	1,079,140	1, 779, 305	1, 337, 773	1, 459, 114
Ohio	219, 296	21, 514, 059	10, 115, 652	226, 767	926, 976	3, 762, 605	1 959 700	0 401 000
Indiana	181, 570	19, 688, 675	10, 213, 813	347,912	1, 160, 511	2, 810, 184	1, 853, 703	2, 421, 236 1, 312, 363
Illinois	214, 497	30, 695, 339	18, 958, 337	701, 147	1, 480, 423	4,091,718	2,009,820	1, 512, 505
Michigan	169, 372	17, 118, 951	7, 738, 221	196, 530	1, 159, 282	2,063,766	2, 410, 072	1, 418, 052
Wisconsin	. 181, 767	21, 874, 155	9, 618, 331	122, 475	465, 649	1, 899, 616	4, 439, 957	2, 483, 050
WEST NORTH CENTRAL								_,,
Minnesota	. 185, 255	30, 913, 367	18, 445, 306	254,979	790, 407	2, 249, 203	3, 656, 160	2, 342, 444
Iowa		34, 019, 332	22, 275, 868	231,954	230, 555	4, 981, 837	1, 969, 134	2, 557, 673
Missouri	255, 940	33, 743, 019	13, 175, 947	805, 531	1, 664, 794	7, 017, 663	5, 261, 642	2, 017, 431
North Dakota	. 77, 975	38, 657, 894	21, 254, 660	854, 365	2, 419, 095	3, 182, 676	400, 056	7, 175, 867
South Dakota Nebraska	83, 157	36, 470, 083	17, 856, 178	583, 313	563, 220	5, 706, 998	394, 627	9, 815, 115
Kansas		44, 708, 565	21, 399, 340	359, 783	584, 489	4, 160, 254	798, 141	15, 839, 636
SOUTH ATLANTIC:	. 166, 042	46, 975, 647	24, 308, 361	967, 761	1, 258, 932	7, 107, 342	781, 290	10, 798, 793
Delaware	9, 707	900, 815	407 800	0 500	00 147	00.077	10.070	
Maryland	43, 203	4, 374, 398	407, 609 1, 741, 615	8, 503 17, 906	88, 147 369, 743	82, 855 538, 913	16,070	23, 628
District of Columbia	10, 200	3,071	1, 741, 015	17,500	203	236	205, 474 242	214, 435
Virginia	170, 610	16, 728, 620	3, 975, 307	80, 465	1, 002, 545	2, 925, 350	1.527.726	60 1, 140, 272
West Virginia.	82,641	8, 802, 348	1, 655, 380	25, 304	226, 610	1, 717, 957	1, 120, 611	1, 140, 272
North Carolina	279, 708	18, 055, 103	5, 809, 741	128, 620	1, 073, 840	887, 956	1, 423, 912	533, 415
South Carolina	157, 931	10, 393, 113	4, 136, 809	97, 494	802, 695	350, 839	1, 051, 851	390, 307
Georgia		22, 078, 630	8, 337, 145	163, 591	1, 945, 861	980, 234	2, 880, 358	791, 035
Florida EAST SOUTH CENTRAL:		5, 026, 617	1, 454, 254	45, 664	469, 316	301, 432	840, 843	176, 310
Kentucky	246, 499	19, 927, 286	5, 330, 821	150, 207	1, 445, 887	5 964 840	1 400 001	1 900 4
Tennessee	245, 657	18, 003, 241	5, 330, 821 6, 106, 300	150, 207 145, 470	1, 445, 887	5, 394, 648 2, 751, 200	1, 402, 831 1, 528, 409	1, 322, 477 887, 988
Alabama	257.395	17, 554, 635	7, 113, 937	157,028	928, 074	1, 203, 622	1, 528, 409	610, 616
Mississippi West South Central:	312, 663	17, 332, 195	6, 597, 112	147, 079	710, 644	1, 495, 294	2, 250, 528	995, 159
Arkansas	242, 334	16, 052, 962	6 261 094	000 050	1 000 044	1 100 001	2 424 277	
Louisiana	161 445	9, 355, 437	6, 581, 834 4, 068, 151	232, 250 129, 716	1, 093, 244	1, 169, 961	2,064,288	558, 167
Oklahoma.	203, 866	33, 790, 817	4, 008, 151 15, 553, 185	129, 718 697, 999	542, 528 1, 081, 990	915, 839	917, 138	401, 710
Texas Mountain;	495, 489	124, 707, 130	10, 555, 185 30, 634, 370	1, 803, 574	1, 081, 990 2, 328, 222	3, 248, 518 11, 156, 355	3, 566, 972 14, 449, 011	7, 824, 022 61, 337, 071
Montana	47, 495	44, 659, 152	7, 840, 979	788, 535	2, 769, 407	4 804 525	1 6/1 60-	95 940 999
Idaho	41, 674	9, 346, 908	7, 840, 979 3, 150, 097	86,951	2, 769, 407	4, 694, 535 379, 451	1, 641, 607 736, 456	25, 340, 232 3, 275, 894
Wyoming	16, 011	23, 525, 234	2,007,751	96, 284	188, 633	2, 321, 531	730, 450 468, 113	3, 275, 894 18, 047, 336
Colorado	59, 956	28, 876, 171	6, 750, 398	858,052	840, 234	4, 214, 777	1, 410, 744	18, 047, 330
New Mexico	31, 404	30, 822, 034	1, 493, 998	98, 108	207, 084	3, 198, 497	1, 752, 177	23, 543, 551
Arizona	14, 173	10, 526, 627	478, 411	35, 270	135,011	102, 123	596, 705	8, 982, 704
Utah	27, 159	5, 613, 101	1, 159, 890	47, 550	288, 057	228, 205	177, 014	3, 256, 558
Nevada Pacific:	3, 442	4, 080, 906	397, 504	52, 156	44, 647	78, 111	56, 252	3, 176, 252
Washington	70, 904	13, 533, 778	3, 658, 514	178, 465	2, 438, 371	577, 901	1, 487, 813	4, 175, 098
W ushington	10,001.1							
Oregon California	55, 153	16, 548, 678	2, 906, 324	111, 451	1, 154, 744	816, 803	2, 619, 478	4, 175, 538 7, 942, 543

UNITED STATES SUMMARY

NUMBER OF FARMS, FARM ACREAGE, AND SPECIFIED FARM VALUES, BY STATES, 1930-Continued

	1930, CLASSIFI	ARMS, APRIL 1, ED ACCORDING 29—Continued	SP	ECIFIED FARM VALU	ES, APRIL 1, 1930	
DIVISION AND STATE	Woodland	All other	Farm land and	All farm	Farmers'	Farm imple-
	not used for pasture	land in farms	buildings	buildings	dwellings	ments and machinery
	(acres)	(acres)	(dollars)	(dollars)	(dollars)	(dollars)
United States	64, 623, 825	44, 758, 777	47, 879, 838, 358	12, 949, 993, 774	7, 083, 536, 150	3, 301, 654, 48
GEOGRAPHIC DIVISIONS:						01 000 00
New England	3, 253, 215	748, 620	940, 713, 496	499, 741, 072	277, 132, 434	91, 880, 89
Middle Atlantic	3, 942, 656	1, 933, 089	2,817,767,499	1, 535, 495, 971	800, 027, 655	355, 438, 66
East North Central	4, 527, 574 4, 497, 781	6, 616, 071 12, 491, 306	9, 336, 790, 560 15, 158, 529, 566	3, 167, 238, 610 3, 515, 159, 751	1, 601, 715, 866 1, 734, 991, 965	626, 208, 43 1, 091, 602, 91
South Atlantic	24, 667, 643	5, 834, 461	3, 852, 078, 803	1, 273, 942, 640	828, 804, 061	202, 946, 79
East South Central.	14, 844, 421	4, 989, 525	2, 685, 363, 866	810, 092, 819	534, 557, 348	157, 458, 76
West South Central	6, 853, 935	4, 696, 296	5, 806, 150, 535	990, 551, 653	644, 403, 827	336, 334, 70
Mountain	590, 687	4, 816, 541	2, 458, 482, 740	420, 284, 749	238, 755, 956	210, 944, 33
Pacific	1, 445, 913	2, 630, 868	4, 823, 961, 293	737, 486, 509	423, 147, 038	228, 838, 96
New England: Maine	1 969 100	238, 537	194, 279, 884	98, 658, 634	56, 540, 711	28, 382, 755
New Hampshire	1, 362, 100 495, 599	109, 656	77, 355, 327	45, 176, 597	25, 901, 722	20, 302, 73. 8, 911, 50
Vermont.	485, 931	90, 478	145, 935, 241	82, 316, 178	42, 998, 890	20, 767, 50
Massachusetts	517, 850	170, 469	261, 222, 390	143, 022, 570	78, 076, 382	18, 730, 074
Rhode Island	83, 735	26, 938	34, 507, 749	17, 893, 540	9, 849, 636	2, 718, 369
Connecticut	308, 000	112, 542	227, 412, 905	112, 673, 553	63, 765, 093	12, 370, 693
MIDDLE ATLANTIC:						
New York	1, 684, 798	840, 375	1, 315, 904, 741	715, 819, 989	366, 893, 839	173, 606, 369
New Jersey	232, 316	198, 789	298, 845, 113	146, 354, 585	81, 666, 478	27, 076, 08
Pennsylvania	2, 025, 542	893, 925	1, 203, 017, 645	673, 321, 397	351, 467, 338	154, 756, 206
EAST NORTH CENTRAL: Obio	919, 926	1, 287, 194	1, 693, 030, 716	660, 820, 821	355, 007, 787	103, 175, 957
Indiana	785, 611	1, 237, 134	1, 415, 542, 192	456, 908, 378	246, 656, 882	86, 778, 44(
Illipois	731, 936	1, 216, 461	3, 336, 049, 028	780, 949, 079	386, 687, 848	160, 412, 877
Michigan	824, 666	1, 308, 362	1, 160, 651, 607	522, 628, 561	270, 240, 977	105, 562, 502
Wisconsin	1, 265, 435	1, 579, 642	1, 731, 517, 017	745, 931, 771	343, 122, 372	170, 278, 658
WEST NORTH CENTRAL:						
Minnesota	1, 090, 143	2, 084, 725	2, 125, 093, 278	671, 133, 381	315, 743, 266	181, 767, 478
Iowa	244, 370	1, 527, 941	4, 224, 506, 083	1, 037, 526, 238	475, 397, 844	270, 516, 267
Missouri	2, 438, 358	1, 361, 653	1, 796, 246, 519	490, 297, 223	281, 328, 280	94, 521, 63(
North Dakota	157, 686	3, 213, 489	951, 225, 446	231, 148, 629	109, 805, 873	118, 743, 521
South Dakota	95, 930	1, 454, 702	1, 285, 153, 538	251, 865, 217	. 119, 063, 284	107, 343, 678
Nebraska Kansas	143, 078 328, 216	1, 423, 844 1, 424, 952	2, 495, 203, 071 2, 281, 101, 631	446, 539, 222 386, 649, 841	222, 568, 739 211, 084, 679	150, 925, 108 167, 785, 230
South Atlantic:	328, 210	1, 424, 952	2, 201, 101, 001	300, 010, 011	211,004,070	107, 700, 200
Delaware	187, 628	86, 375	66, 941, 747	31, 711, 364	17, 370, 169	7, 285, 130
Marvland	1,007,629	278, 683	356, 170, 168	157, 716, 366	88, 617, 433	25, 682, 263
District of Columbia	237	275	7, 143, 712	1, 003, 035	436, 500	92, 813
Virginia	5, 167, 430	909, 525	855, 849, 672	321, 941, 879	209, 083, 836	44, 310, 253
West Virginia	2, 007, 939	376, 442	341, 976, 394	119, 212, 536	77, 776, 083	15, 267, 497
North Carolina	6, 902, 522	1, 295, 097	844, 121, 809	270, 363, 969	182, 523, 315	42, 211, 82
South Carolina	2, 850, 684	712, 434	379, 190, 630	119, 055, 369	81, 982, 868	21, 424, 986
Georgia	5, 492, 579	1, 487, 827	577, 338, 409	182, 446, 649	123, 456, 241	31, 216, 549
Florida	1, 050, 995	687, 803	423, 346, 262	70, 491, 473	47, 557, 616	15, 446, 476
EAST SOUTH CENTRAL:	9 909 70#	1 484 690	871, 448, 632	276, 466, 780	169 757 651	28 548 000
Kentucky Tennessee	3, 393, 795 3, 884, 938	1, 486, 620 1, 284, 930	8/1, 448, 032 743, 222, 363	227, 570, 837	163, 757, 651 147, 878, 759	36, 546, 828 45, 758, 092
Alabama	4, 195, 053	1, 284, 930	502, 370, 806	148, 331, 850	104, 969, 633	40, 700, 092 33, 544, 806
Mississippi	4, 193, 035 3, 370, 635	1, 162, 598	568, 322, 065	157, 723, 340	117, 951, 305	41, 609, 042
West South Central:	3, 51 3, 600	-1 -0-1000				, 000, 012
Arkansas	3, 378, 967	974, 251	547, 828, 250	139, 908, 452	94, 841, 462	33, 116, 340
Louisiana	1, 741, 975	638, 380	418, 191, 773	104, 633, 627	72, 097, 049	28, 173, 647
Oklahoma	492, 521	1, 325, 610	1, 242, 723, 526	211, 472, 123	126, 456, 882	92, 857, 906
Texas	1, 240, 472	1, 758, 055	3, 597, 406, 986	534, 537, 451	351, 008, 434	182, 186, 809
Mountain:	100 000	1 105 550	F07 A10 000	04 000 004	10 007 500	AD 050 CT
Montana	178, 299	1, 405, 558	527, 610, 002 417, 249, 572	84, 668, 634 76, 993, 895	43, 225, 733 46, 543, 964	62, 070, 274 39, 748, 803
Idaho	123, 452 47 520	758, 390 348, 056	417, 249, 542	32, 387, 716	46, 543, 964 15, 866, 118	39, 748, 80 17, 617, 85
Wyoming Colorado	47, 530 130, 719	958, 391	629, 346, 675	118, 391, 947	64, 388, 653	50, 241, 43
New Mexico	65,957	462, 662	207, 859, 402	27, 138, 284	16, 516, 597	12, 996, 72
Arizona	20, 287	176, 116	184, 230, 656	23, 376, 883	14, 335, 913	10, 413, 81
Utah	14, 322	441, 505	221, 223, 172	46, 881, 867	32, 290, 238	13, 636, 57
Nevada	10, 121	265, 863	64, 111, 000	10, 445, 523	5, 588, 740	4, 218, 85
PACIFIC:				, ,		.,,
Washington	386, 427	631, 189	773, 662, 602	165, 289, 226	93, 476, 362	50, 511, 85
Oregon	502, 737	494, 598	630, 827, 927	128, 881, 093	72, 627, 906	42, 585, 75
California	556, 749	1, 505, 081	3, 419, 470, 764	443, 316, 190	257, 042, 770	135, 741, 36

THE STATES

ALABAMA

Counties, Principal Cities, Rivers, and Mountains



NUMBER OF FARMS, FARM ACREAGE, AND SPECIFIED FARM VALUES, BY COUNTIES AND MINOR CIVIL-DIVISIONS: 1930

		ALL 1	AND IN PA	RMS, AI	PRIL 1, 11	830, CLAS	SIFIED AC	ORDING	TO USE IN	7 1929	SPECIFIE	D FARM VA	LUES, APRII	. 1, 1930
COUNTY AND MINDE	Num her of farms		c	rop lan	d	F	'asture la	ıd	Wood-	All	Farm land			Farm imple-
CIVIL DIVISION	April 1. 1830	All land in farms	Crops har- vested	Crop failure	Idle or fallow	Plow- able	Wood- land	All other	land not used for pasture	other land in farms	and buildings	All farm buildings	Farmers' dwellings	and ma- chinery
Yeeyyeeyeeyeeyeeyeeyeeyeeyeeyeeyeeyeeyee	-	(acres)	(acres)	(acres)	(acres)	(acres)	(acres)	(acres)	(acres)	(acres)	(dollars)	(dollars)	(dollars)	(dollars)
THE STATE	257, 395	17, 554, 635	7, 118, 937	157,028	928, 074	1,203,622	2,290,928	610, 616	4, 195, 053	1,055,877	502, 370, 806	148,331,856	104,969,633	33, 544, 816
Autauga County		\$15, 477	93, 848	1, 763	7,718	12, 457	34, 998	8, 886	49, 070	11, 743	5, 388, 193	1, 703, 208	1, 138, 385	586, 405
Pres. 1, Frattville Pres. 2, Washington Pres. 3, Autongsville	398 271 333	28, 824 17, 474 24, 743	14,974 10,244 11,274	197 365 594	1, 397 210 1, 051	1,462 2,778 3,060	5, 609 2, 642 3, 751	910 153 256	3, 465 793 3, 236	810 289 1, 521	1,088,195 687,870 459,660	343, 745 138, 660 170, 175	208, 165 90, 825 108, 505	95, 090 30, 716
Prec. 4, Mulberry Prec. 5, Days Bend	282 106	20,041	9,081 3,575	313	241 1	1, 394 135	4,155	80	4,433	344	554,775 167,690	170, 540 35, 800 37, 070	93, 965 8, 850	48, 946 44, 235 5, 520
Pres. 6, Milton. Pres. 7, Bettel Pres. 8, Big Springs. Pres. 9, Independence.	116 196 242	12, 064 14, 343 22, 473	3, 796 5, 466 7, 913	75 30 18	513 542 719	359 651 690	1, 329 1, 326 2, 472	495 645 588	4, 810 1, 313 9, 564	677 4, 570 509	143, 590 225, 990 456, 785	37, 070 122, 445 162, 968	27, 180 93, 500 118, 550	10, 319 21, 230 25, 417
Pres. 9, Independence. Pres. 19, Liberty Pres. 11, Mountain Creek	430	15, 589 31, 915	5,816 12,820 4,929	15 50	23 2, 408	511 1,018	2,163	379 258	5, 894 9, 516	788 1,244	247, 935 762, 415	91, 210 245, 700	72, 475 175, 300	17, 545
Proc. 12, Statesville	136	11, 440 9, 052	4, 929 2, 960	33 45	305 502	170 229	2, 225 2, 665	66 56	3, 406 915	306 680	424, 343 168, 945	132, 600 52, 295	100, 900 40, 170	33, 236 6, 758
Baldwin County	2, 454	180, 859	\$1,009	711	11, 063	5, 153	51, 890	9, 749	84, 788	16, 996	9, 448, 770	3, 155, 142	1, 948, 740	898, 973
Free. 1, Blackshear Free. 2, Montgomery Hill and Lathean	126 19	18,773	2, 183	48	592	589	14, 820	575	********	17	140, 710	30, 485	23, 550	6, 075
and Latham Pret. 3, Stockton and Deans. Pret. 4, Bay Minette	276	10, 106 7, 239 13, 627	644 2, 084 4, 319	17 55 29	352 106 793	71 42 291	1, 409 1, 231 2, 348	33 539 1,029	4, 441 3, 080 1, 356	3, 139 102 3, 462	116, 290 206, 010 780, 940	29,900 54,295 347,815 121,725	22, 400 39, 275 158, 925	4, 288 13, 013
Prec. 5, Perdido and Lottie. Prec. 6, Standston Prec. 7, Holmans and Gates-	183 126	14, 853 7, 967	4, 661 1, 517	64 54	218 536	121 40	968 233	1, 384 35	6, 726 5, 389	711 163	314, 050 194, 980	121, 725	78, 255 29, 315	116, 996 17, 090 15, 569
wood Free, 8, Daphne Pree, 9, Loxiey and Robertz-	71 167	7, 479 17, 447	1, 576 4, 707	83	83 669	302 92	4, 029 7, 644	1, 271 100	105 3, 570	80 665	144, 750 799, 015	47, 975 188, 760	80, 775 125, 155	19, 507 68, 410
dale Prec. 16. Fairborn and	499	29, 154	9, 934	209	2, 397	1, 232	8, 927	1, 352	2, 194	2, 919	2, 569, 525	821, 815	502, 830	205, 385
Zundels. Pret. 11, Summerdale and Mariow.	219 245	12, 925 12, 405	4,009	70 32	939 1, 985	349	2,666	505	3, 371	1,016	758, 600	315, 975	225, 335	84, 346
Prec. 12, Seminole and Lillian Prec. 13, Elberta and	47	3, 416	969		529	239 108	2, 001 487	141 40	1, 256 502	2, 459 781	1, 007, 280 347, 700	851, 900 139, 900	210, 750 95, 700	96, 589 29, 325
Josephine Prec. 14. Faley and Mag- nelia Springs Proc. 18. Hou Second and	155 165	8, 197 13, 493	2, 666 5, 111	23 58	596 971	681 856	2,057	233	523	338	662, 725	225, 152	128, 100	86, 805
Prec. 15, Hon Second and Palmetto Beach	71	2, 848	1, 398	9	297	140	1, 905 665	2, 248	1, 713 562	636 508	1, 100, 300 303, 895	337, 150 100, 850	210, 225 68, 150	112, 825
Barbour County	3, 865	828, 040	158, 630	1,00%	18, 192	16, 765	41, 528	14, 464	49, 605	22, 654	5, 457, 501	8, 042, 551	1, 519, 951	22, 750
Pres. 1, Hawkinsville Pres. 2, Spring Hill Pres. 2, Mount Andrew	323 233	28, 944 22, 643 13, 572	17, 622 8, 014	70 59	1,499	584 4, 563	1, 344 3, 082	565 2, 349	3, 117 2, 344	4, 143	481, 950	181, 300	125, 250	297, 794 30, 103
Proc. 4, Fort Browder Proc. 6 Frederic	184	13, 572 12, 165 35, 993	5, 724 5, 955 15, 189	283 40 167	713 1, 095 1, 591	300 570	1,807	247 400	3, 602 786	836	301, 736 192, 530 178, 700	105,805 67,050 63,100	81, 420 54, 860 48, 400	19,965 15,499 7,025
Pres. 6. Williamsons Pres. 7. Clayton Pres. 8. Starr Hill	125 253	19, 314	4, 687	70	2, 671 2, 746 265	1, 375 96 786	5, 213 3, 947 3, 321	2,998 1,126 717	8, 760 6, 092 5, 905	700 626 1,187	807,660	63, 100 385, 781 58, 455	296, 111 40, 500	49, 245 14, 930
Pres. 16. Com Mills	247 309 253 143	16, 270 26, 649 22, 503	10, 264 13, 412 11, 084	8 30 -	265	2,448	638 8, 524 2, 919	214 1, 279 322	2,328	105	404, 350 250, 823 586, 560	135, 605 86, 225 203, 195	92, 160 53, 275 154, 420	24, 342 20, 569 12, 550
Prec. 11, Richards Prec. 12, Reeders Mill Prec. 12, Fastka	143 325 463	22, 503 12, 105 20, 335 32, 695	5, 533 11, 092	70 9	1, 205	31 772	1, 514 1, 091	322 301 1, 220	4, 418 2, 720 1, 528	619 731 3, 977	408, 835 257, 484 415, 042	198, 335 87, 055	150, 715	29, 406 5, 736
Pres. 13, Fasiks Pres. 14, Cotton Hill Pres. 15, Grants	60 144	7, 948	19, 943 1, 891 7, 113	42 25 86	987 2, 081 329	1, 574 1, 176 484	2, 585 741	404 892	4,343	2,817	520, 650 99, 855	166, 530 157, 510 32, 250	131, 340 127, 450 20, 070	21, 713 24, 300 6, 725
· reads and and an entropy of the second sec	108	9, 278	2, 965	40	771	250	538 1, 406	165 1, 265	314 1, 182	1,469 1,499	257, 575 132, 861	74, 430 39, 925	48, 350 81, 705	12, 175 3, 511
Bibb County	1,950	141, 775		1, 054	7, 042	5, 467	18, 050	2, 185	58, 334	14, 260	2, 971, 158	979, 737	741, 192	224, 645
Pac. 1, Eingdom. Pac. 2, Scuttovillo. Pac. 3, Hailman Pac. 4, Januan Pac. 4, Cambervillo. Pac. 5, Centervillo. Pac. 5, Six Mille. Pac. 9, River Bend. Pac. 98, Hitochon. Pac. 18, Hitochon. Pac. 18, Hitochon.	112 115	10, 674 8, 801	2, 545 2, 216 2, 201	176 50 60	448 586 911	492 164 216	327 1,003 667	352 87 40	3, 359 6, 137	1,003 331	191, 890 143, 985	88, 400 56, 300	63, 965 43, 190	20, 575 13, 499
res. 5. Centerville res. 6. Six Mile	4892 224 139	31, 148 21, 504 12, 683	10, 689 5, 072 2, 640	894 195 74	605 1, 537 620	1, 018 1, 376	5, 376 2, 555 1, 600	485 831	4, 681 11, 747 2, 244	22 834 8, 194	102, 399 980, 601 877, 759	40, 875 255, 221 111, 840	27, 100 198, 302	4, 847 49, 451 17, 221
Tee. 7, Randelph Tee. 8, Ashby Pat. 9, Eiver Bend	832 114	19, 136 6, 514	7, 252 2, 262	40 34	791 617	462 177 991	1,600 3,480 558	328 95 72	6, 418 5, 435 1, 243	541 1,866	980, 601 377, 759 252, 175 398, 615	106, 195 156, 910	88, 390 80, 395 116, 115	17, 221 29, 295 47, 776
ree. 16, Blocton rec. 11, McCkenws	59 7 35	4, 192 75 1, 037	973 42 396	17	245 7 39	254	184	86	2,275	737 158 18	176, 150 63, 728 9, 820	64, 045 14, 212	42, 515 11, 635	11, 779 3, 272
ree. 12, Estine ree. 13, Oldham Place	88 117	7. 742 8. 567	1, 542 2, 530	14	226 410	48 139 130	46 1,569 685	69 220	368 8, 914 5, 505	131 118 807	33, 510 112, 850	5, 400 13, 345 30, 265	3, 950 10, 775 24, 965	440 2, 775 14, 485
Blowni County	4, 878	283, 493	108, 087	, 670 1	B, 451	15, 046	31, 841	5, 411	99, 706	10, 781	127, 671	36, 729	29, 895	9, 230
rae. 1. Blaunt Springs rae. 2. Gam Springs rae. 4. Moores ree. 4. Postkentan ree. 5. Elementsville rae. 6. Brooksville	388 175	5. 942 8, 833	1. 777 4. 126	94 20	752 615	453 812	1, 354 1, 046 229	167	1,055	290	149, 290	2, 424, 706 41, 815	1, 682, 353 30, 100	641, 584
ron. 4. Porskonstan 200. 5. Blountaville	103 117 210	6, 961 11, 436 13, 856	3, 896 5, 278 6, 494	7 79 74	276 470	447	715 (818 18 235	8,152 1,854 4,075	249 234 251	226, 300 322, 150 265, 275	73, 500 81, 875	51, 750 56, 375	18, 595 20, 580 28, 649
ren. 7, Summit	138 183 184	8, 886 11, 312	2, 051 4, 337	113 64	463 888 406	1,464 426 661	2,080 535 1,340	809 173 753	1, 761 3, 480	1, 211 220	417,070 201,290	72, 117 139, 100 66, 675	51, 620 94, 950 43, 915	22, 623 20, 353 23, 706
run, 6. Breakswille Feet 7. Summit Feet 8. Campbells Feet 9. Enods Feet 10. Handwick Feet 11. Handwick Feet 11. Chopschepter Feet 12. Chopschepter	87 96	10, 294 6, 673 8, 098	5, 423 1, 871 2, 409	58 62 14	828 486 565	867 428	1, 340 771 486	12 (3, 567 2, 301 2, 684	184 534 403	305, 540 357, 935	106,600	71, 190 76, 695	20, 471 45, 369
ne. E. Cleveland.	98 273	12, 289 16, 815	2, 409 2, 131 6, 033	17	846 1, 222	199 360 834	1, 146 1, 882 2, 262	258 692 12 115	2,861 6,856	202 185	162, 155 125, 725 278, 100	50, 735 89, 760 106, 225	36, 400 27, 195 70, 965	5,670 6,695
		 						-10	6,031	305 II	430, 295	143, 815	107, 315	13,840 52,364

NUMBER OF FARMS, FARM ACREAGE, AND SPECIFIED FARM VALUES, BY COUNTIES AND MINOR CIVIL DIVISIONS: 1930—Continued

		ALL LA	ND IN FAR	ims, Api	RIL 1, 198	80, CLABSI	FIED ACCO	RDING T	O USE IN	1929	SPECIFIED	FARM VAI	UES, APRIL	1, 1930
COUNTY AND MINOR	Num- ber of farms		Cr	op land		Pas	sture land	L	Wood-	 All				Farm
CIVIL DIVISION	April 1, 1930	All lanđ in farms	Crops har- vested	Crop failure	Idle or fallow	Plow- able	Wood- land	All other	land not used for pasture	other land in farms	Farm land and buildings	All farm buildings	Farmers' dwellings	imple- ments and ma- chinery
		(acres)	(acres)	(acres)	(acres)	(acres)	(acres)	(acres)	(acres)	(acres)	(dollars)	(dollars)	(dollars)	(dollars)
Blount County—Con. Prec. 13, Whites Prec. 14, Remlap Prec. 16, Balleys Prec. 16, Selfville Prec. 18, Straight Mountain Prec. 20, Bangor Prec. 21, Joy Prec. 22, Nectar Prec. 23, Nectar Prec. 24, Sulphur Springs Prec. 25, Mount High Prec. 26, Rock Springs Prec. 28, Calverts Prec. 29, Calverts Prec. 28, Compton Prec. 28, Conterts Prec. 28, Dount Highlands Prec. 31, Blount Highlands Prec. 33, Liberty Prec. 34, Concord Prec. 35, Harmony Prec. 36, Harmony Prec. 38, Onconta Prec. 39, Copelands Prec. 39, Copelands	88 74 84 107 103 123 123 120 50 67 120 58 50 60 108 58 50 120 120 166 105 129 120 129 120 129 120 129 129 129 129 129 129 129 129 129 129	$\begin{array}{c} 5.\ 557\\ 6.\ 362\\ 4.\ 602\\ 6.\ 722\\ 4.\ 708\\ 7.\ 880\\ 9.\ 652\\ 2.\ 679\\ 4.\ 708\\ 8.\ 532\\ 8.\ 892\\ 4.\ 442\\ 2.\ 656\\ 3.\ 907\\ 7.\ 426\\ 3.\ 907\\ 7.\ 7.\ 508\\ 6.\ 5021\\ 6.\ 5021\\ 7.\ 508\\ 5.\ 926\\ 5.\ 926\\ 5.\ 926\\ 5.\ 932\\ 7.\ 503\\$	$\begin{matrix} 1, 804\\ 1, 346\\ 1, 965\\ 2, 081\\ 2, 577\\ 3, 323\\ 942\\ 1, 358\\ 3, 790\\ 2, 727\\ 908\\ 658\\ 1, 212\\ 2, 727\\ 908\\ 658\\ 1, 212\\ 343\\ 1, 481\\ 1, 481\\ 3, 409\\ 4, 094\\ 2, 399\\ 1, 687\\ 1, 869\\ 2, 405\\ 3, 188\\ 1, 131 \end{matrix}$	$\begin{array}{c} 142\\ 27\\ 3\\ 280\\ 13\\ 55\\ 55\\ 55\\ 15\\ 217\\ 147\\ 147\\ 147\\ 52\\ 532\\ 18\\ 52\\ 18\\ 52\\ 13\\ 137\\ 68\\ 3\\ 6\\ 2\end{array}$	$\begin{array}{r} 478\\ 542\\ 74\\ 891\\ 185\\ 363\\ 628\\ 172\\ 2209\\ 227\\ 853\\ 501\\ 329\\ 478\\ 276\\ 513\\ 305\\ 257\\ 574\\ 158\\ 256\\ 257\\ 436\\ 520\\ 424\\ 436\\ 171\\ \end{array}$	$\begin{array}{c} 187\\ 360\\ 300\\ 429\\ 280\\ 281\\ 323\\ 136\\ 452\\ 372\\ 211\\ 162\\ 372\\ 221\\ 162\\ 221\\ 162\\ 221\\ 162\\ 221\\ 165\\ 202\\ 202\\ 105\\ 274\\ 365\\ 241 \end{array}$	690 603 314 892 958 1, 130 1, 275 463 602 602 222 247 479 903 341 600 399 903 341 1, 102 360 399 7791 791 791 720 216 6796 348 638	$\begin{array}{c} 33\\ 70\\ 18\\ 134\\ 253\\ 8\\ 83\\ 83\\ 27\\ 60\\ 145\\ 145\\ 146\\ 13\\ 118\\ 175\\ 46\\ 13\\ 160\\ 110\\ 110\\ 110\\ 110\\ 313\\ 36\\ 72\\ 9\\ 9\end{array}$	$\begin{array}{c} 1,682\\ 3,162\\ 1,631\\ 1,488\\ 713\\ 3,301\\ 2,838\\ 1,9511\\ 2,811\\ 3,611\\ 2,136\\ 1,227\\ 1,3826\\ 2,234\\ 2,136\\ 1,227\\ 1,3826\\ 2,234\\ 2,234\\ 2,552\\ 3,403\\ 1,162\\ 2,552\\ 3,433\\ 1,872\\ 2,552\\ 3,361\\ 1,505\\ 2,132\\ \end{array}$	541 252 287 443 285 217 354 91 575 575 575 575 575 575 575 575 575 57	$\begin{array}{c} 136,430\\ 199,095\\ 104,350\\ 201,500\\ 121,050\\ 124,050\\ 144,795\\ 189,800\\ 68,441\\ 247,855\\ 178,235\\ $	$\begin{array}{c} 54,540\\ 58,320\\ 385,900\\ 73,535\\ 38,900\\ 36,650\\ 69,350\\ 24,560\\ 91,625\\ 61,7550\\ 24,560\\ 91,625\\ 15,750\\ 23,210\\ 62,200\\ 61,175\\ 42,200\\ 61,175\\ 43,840\\ 111,600\\ 55,795\\ 91,040\\ 77,475\\ 38,885\\ 99,460\\ 75,704\\ 61,455\\ 25,200\\ \end{array}$	$\begin{array}{c} 35, 030\\ 41, 840\\ 26, 335\\ 26, 403\\ 49, 335\\ 26, 335\\ 47, 225\\ 112, 075\\ 119, 225\\ 33, 230\\ 40, 423\\ 110, 045\\ 10$	$\begin{array}{c} 13, 859\\ 6, 280\\ 6, 520\\ 9, 900\\ 14, 275\\ 4, 321\\ 20, 640\\ 4, 100\\ 3, 846\\ 18, 792\\ 19, 039\\ 11, 340\\ 8, 410\\ 9, 748\\ 13, 160\\ 13, 516\\ 13, 516\\ 13, 516\\ 13, 516\\ 13, 516\\ 14, 126\\ 29, 550\\ 14, 126\\ 17, 085\\ 20, 776\\ 21, 515\\ 14, 126\\ 17, 085\\ 20, 776\\ 21, 515\\ 14, 126\\ 17, 085\\ 20, 776\\ 21, 515\\ 14, 126\\ 17, 085\\ 20, 776\\ 21, 515\\ 14, 126\\ 17, 085\\ 20, 776\\ 21, 515\\ 14, 126\\ 17, 085\\ 20, 776\\ 31, 515\\ 14, 126\\ 17, 085\\ 20, 776\\ 31, 515\\ 14, 126\\ 17, 085\\ 20, 776\\ 31, 515\\ 14, 126\\ 17, 085\\ 20, 776\\ 31, 515\\ 14, 126\\ 17, 085\\ 20, 776\\ 31, 515\\ 14, 126\\ 17, 085\\ 21, 515\\ 14, 126\\ 17, 085\\ 21, 515\\ 14, 126\\ 14, $
Bullock County	2, 921	229, 099	94, 572	4, 797	26, 218	34, 735	17, 818	18, 127	18,709	14, 123	3, 447, 698	1, 181, 000	855, 427	239, 999 45, 090
Prec. 1, Midway Prec. 2, Enon Prec. 3, Union Springs Prec. 4, Ridgely Prec. 6, Facto Prec. 7, Inverness Prec. 9, Bruceville Prec. 9, Bruceville Prec. 10, Post Oak Prec. 11, Union Church Prec. 12, Suspension	342 191 375 263 159 302 208 169 392 208 168 198 154	18,905 10,986 28,946 17,342 17,995 22,907 13,715 39,534 14,858 17,541 16,918 11,452	$\begin{array}{c} 14,728\\ 6,262\\ 10,934\\ 9,430\\ 5,000\\ 8,714\\ 4,868\\ 11,497\\ 4,454\\ 6,393\\ 6,900\\ 5,392\\ \end{array}$	30 357 480 512 37 129 435 1,616 1,090 64 47	150 1,032 3,577 2,517 2,902 3,203 2,543 2,417 2,011 2,585 1,762 1,519	$\begin{array}{c} 2,877\\ 941\\ 1,048\\ 2,159\\ 297\\ 1,954\\ 969\\ 12,916\\ 3,347\\ 3,006\\ 3,969\\ 1,252\end{array}$	$\begin{array}{c} 463\\ 322\\ 2, 598\\ 504\\ 1, 943\\ 2, 173\\ 1, 983\\ 1, 284\\ 1, 736\\ 2, 366\\ 1, 474\\ 972\end{array}$	863 916 3, 491 3, 163 2, 742 135 318 1, 059 33	149 592 3,558 492 3,411 2,378 1,637 1,352 456 2,486 813 1,385	$145 \\ 564 \\ 1, 260 \\ 1, 037 \\ 1, 242 \\ 1, 614 \\ 1, 166 \\ 3, 350 \\ 1, 629 \\ 323 \\ 894 \\ 899 \\ 899$	348, 460 131, 575 565, 209 274, 760 203, 505 285, 726 182, 935 524, 640 212, 635 190, 465 290, 614 257, 174	66, 175 203, 390 79, 015 54, 580 81, 665 74, 105 132, 935 79, 565 74, 070 80, 450 87, 400	51, 625 147, 223 59, 265 36, 195 65, 774 46, 605 89, 490 54, 815 51, 050 57, 420 63, 660	11, 300 35, 023 16, 124 11, 142 19, 635 13, 146 16, 322 24, 411 11, 815 15, 607 20, 384
Butler County		269, 579	107, 427	1, 247	11, 786	11, 476	38, 013	10,079	70,656	18, 895	5, 925, 900 329, 785	2,042,674	1, 473, 119 86, 281	371,033
Prec. 1, Starlington Prec. 2, Shell Prec. 3, Oaky Streak Prec. 5, Daisy Prec. 5, Daisy Prec. 6, Yellow Shanks Prec. 7, Spring Hill Prec. 8, Dead Fall Prec. 9, Manningham Prec. 10, Monterey Prec. 11, Forest Home and Butler Springs Prec. 12, Greenville Prec. 13, Garland	181 123 281 690	22, 929 12, 099 9, 016 8, 672 8, 764 6, 914 22, 952 14, 846 12, 088 19, 848 24, 365 36, 924 11, 712	6, 384 5, 648 2, 636 3, 833 2, 655 3, 423 9, 555 4, 763 5, 136 3, 484 8, 377 20, 874 5, 168 8, 200	16 50 418	543 467 360 11 976 85 500 285 1,414 402 1,748 347 940	487 954 691 94 152 40 1,409 721 359 3,039 149 1,117 114 605	1,099 554 583 485 1,859 617 2,158 4,655 3,132 6,291 5,064 3,871 779 2,587	992 477 58 86 60 232 554 389 1,817 1,930 739 703 508 136	6, 335 6, 984 4, 075	$ \begin{bmatrix} 2,436\\ 1,187\\ 91\\ 522\\ 251\\ 576\\ 2,090\\ 897\\ 312\\ 1,885\\ 3,249\\ 1,209\\ 625\\ 1,483 \end{bmatrix} $	280, 395 108, 350 212, 050 115, 617 171, 729 446, 616 239, 120 163, 714 546, 110 1, 327, 403	101, 450 36, 600 55, 825 34, 685 53, 185 169, 475 100, 665 106, 395 47, 075 188, 015 462, 416 96, 600	71, 530 26, 075 42, 300 22, 675 36, 440 107, 330 72, 095 78, 715 32, 490 131, 455 334, 055 72, 775 142, 018	26,237 26,290 4,580 23,090 4,502 6,778 36,057 6,528 14,346 11,663 31,234 68,017 25,975 22,100
Prec. 12, Greinand Prec. 14, Georgiana Prec. 15, Mount Olive Prec. 16, Rocky Creek Prec. 17, Pigeon Creek Prec. 18, Bolling Prec. 19, McKenzia	803 99 173	19,032 5,073 10,205	2,653	29	860 133 481	605 53 180	2,587 584 612	859 150	3,608	39 942	582, 525 92, 135 183, 335 149, 615	25, 060 85, 375 53, 990	22,500 52,850 40,980	22,100 7,145 17,213 10,840
Prec. 17, Pigeon Creek Prec. 18, Bolling Prec. 19, McKenzie	95 156 120	8,760 8,408 7,052	2, 537 4, 193 3, 705	38 42 28	327	70 1,009 137	665 771 1,667	144 142 103	1,308	344 616 141	210, 420 217, 705	58, 575	47, 265 53, 290	13,912 14,426
Calhoun County	3, 070	214, 724	84, 827	2, 118	13, 772	13, 132	28, 028	5, 975	53, 218	13, 656	6, 640, 885	2, 206, 610		576, 421
Prec. 1, Jacksonville Prec. 2, Alexandria Prec. 4, Burns Cross Roads Prec. 6, Pecks Hill Prec. 6, Pecks Hill Prec. 7, Hollingsworth Prec. 8, Greens Schoolhouse. Prec. 10, Rabbit Town Prec. 10, Rabbit Town Prec. 11, White Plains Prec. 12, Choccolocco and Iron City Prec. 14, Sulphur Springs	$\begin{array}{c ccccccccccccccccccccccccccccccccccc$	15,009 11,004 9,426 13,250 17,682 9,262 12,918 13,428 6,428 6,831	$\begin{array}{c} 6, 686\\ 6, 176\\ 1, 839\\ 7, 133\\ 2, 470\\ 1, 930\\ 4, 006\\ 5, 026\\ 4, 325\\ 4, 271\\ 5, 841\\ 3, 487\\ 4, 087\\ 4, 091\\ \end{array}$	51 12 180 133 52 50 53 48 34 179 58 258	386 759 2,136 645 1,247 990 836 720 766 107 889	300 2, 356 670 195 1, 959 259 463 399 1, 122 161	1,906 2,160 1,500 2,742 1,902 1,382 847 1,833 869 1,497 1,345 271 397 1,936	127 142 402 303 240 335 290 366 140 60 496 60 359 817	159 1, 174 3, 086 4, 464 4, 518 7, 845 1, 976 5, 032 3, 685 447 3, 282	605 469 430 1, 119 529 1, 315	576, 865 705, 236 320, 850 415, 835 173, 625 103, 270 280, 830 304, 757 303, 960 315, 635 397, 533 237, 210 410, 206 215, 170	91, 057 135, 965 80, 980 137, 231 104, 865	92,065 115,475 46,450 28,580 73,065 67,360 64,500 64,520 107,420 60,980 100,650	49,366 49,504 23,770 41,042 10,230 13,505 38,094 33,779 20,954 37,444 40,520 17,724 22,135 27,550 15,725
Prec. 14, Sulphur Springs Prec. 15, Anniston Prec. 16, Greenwood Prec. 18, Ohatchie Prec. 19, Duke. Prec. 20, Oxanna Prec. 21, Snows Prec. 22, Wellington Prec. 23, Peaceburg Prec. 24, West Point	- 73 - 121 - 118 - 122 - 66 - 18	3, 182 6, 984 7, 039 8, 369 6, 702 6, 702 3, 056 6, 800 7, 441	1, 377 3, 763 4, 104 2, 782 2, 063 210 1, 893 3, 366 2, 674	81 62 68 116 12 12 108 108	433 223 23 271 525 67 1 495 821	255 277 474 15 315 50 267 399 637	291 738 812 1,031 1,290 154 196 659	81 144 856 522 5 302 116	474 1, 154 - 601 3, 140 1, 537 45 - 386 - 744 1, 077	190 676 963 206 334 106 291 727 542	209, 800 217, 040 319, 535 165, 665 158, 650 62, 500 131, 050 276, 000 178, 025	73, 425 51, 340 73, 295 55, 775 52, 640 16, 850 48, 230 94, 910 62, 900	57,000 37,405 49,895 38,885 29,860 9,500 34,775 50,580	$ \begin{array}{c} 10,083\\ 25,955\\ 13,349\\ 13,242\\ 4,605\\ 19,880\\ 22,380\\ 10,290 \end{array} $

NUMBER OF FARMS, FARM ACREAGE, AND SPECIFIED FARM VALUES, BY COUNTIES AND MINOR CIVIL DIVISIONS: 1930-Continued

			- W.R. FW 19-1	ана ала ала	1011 1. 16		IFTETI ACT	DEDING	TO USE IN	1929	SPECIFIEL	FARM VAL	UES, APRIL	1, 1930
-	Num	A.64 A.	,			1	asture lar							
COVIT AND BIRGE CIVIL DIVISION	ber of farms April 1, 1939	All land in farms	Crops har- vested	rop lan Crop failure	Idle or	Plow- able	Wood- land	All other	Wood- land not used for pasture	All other land in farms	Farm land and buildings	All farm buildings	Farmers' dwellings	Farm imple- ments and ma- chinery
an of standard and a manufacture for the second standard standard standard standard standard standard standard		(atres)	(acres)	(acres)	(acres)	(ucres)	(acres)	(acres)	(acres)	(acres)	(dollars)	(dollars)	(dollars)	(dollars)
Chambers County	4, 123	275, 483	193, 628	1, 142	21, 178	22, 349	34, 622	15, 149	40, 879	16, 520	6, 896, 800	2, 465, 657	1, 789, 732	3 95, 391
Prec. 1, Standing Rock Prec. 2, Pearmans Cross	369	21, 156	9, 435	58	2, 180	633	2, 219	1, 244	4, 044	1, 340	565, 495	208, 235	149, 380	31, 603
Reads Pres. 3. Militown and Spar-	358	19,735	10, 488	40	227	229	1,717	1,921	3, 122	1, 991	477, 230	173, 205	133, 615	41,967
kling öprings. Prot. 4, Wise. Prot. 5, Hausburg and Five	438 335	22, 639 21, 484	9, 226 9, 418	137	1, 253 984	1, 612 1, 352	8, 636 4, 566	$1,615 \\ 520$	3, 988 3, 514	572 1, 130	459, 930 393, 370	234, 075 108, 975	183, 055 82, 393	43, 728 31, 777
Points Proc. 6. Predends	\$34 172	27, 344 15, 482	15, 623 6, 136	50 31	892 2, 314	1, 442 513	2, 258 2, 236	3, 223 701	3, 095 2, 167	$761 \\ 1,384$	902, 895 286, 270	$331, 115 \\107, 610$	247, 933 82, 340 74, 704	48, 943 17, 579
Prez. 7, Lanstt Prez. 8, Lakyette	208 370	18,7線 22,411	6, 333 11, 939	296 84	3, 301 1, 164	1,417 1,716	1, 627 1, 964	282 1,566	3, 689 2, 510	1, 894 1, 468	364, 655 605, 255	107, 610 111, 380 241, 515	174, 760	19,515 28,535
Proc. 9. Ridge Grove. Proc. 10. New Marmony and Waverly	259 344	21, 865 22, 563	8, 450 10, 538	87 40	1,978 1,682	3, 780 1, 252	953 4. 168	213 786	5, 177 2, 614	1, 277 1, 473	403, 670 494, 345	180, 900 226, 285	112, 385 162, 515	20, 613 33, 340
Waverly Pres. 11, Oak Bowery Pres. 12, Causeta Pres. 13, Langdale, Shaw- mut, River View, and	348 239	23, 956 17, 567	11, 622 7, 804	300 7	1, 238 2, 324	1,659 1,142	3, 398 2, 124	1, 378 1, 189	3, 534 1, 519	, 170 827 1, 398	538, 450 436, 275	214, 585 159, 800	160, 270 106, 950	23, 804 23, 780
Patrixia,	245	21, 187	6, 616	155	1, 636	5,602	3, 756	511	1, 906	1, 005	468, 960	167, 977	119, 432	30, 207
Cherrikse County		251, 618	100, 632	7, 848	13,624	10, 853	27, 929	8,078	66, 870	15, 788	7, 954, 289	2, 095, 786	1, 473, 690	741, 858
Prec. 1. Mad Creek. Prec. 2. Perrosy. Prec. 3. Technoch. Prec. 4. Berrised. Prec. 5. Barrised. Prec. 6. Center. Prec. 6. Center. Prec. 7. Colorna. Prec. 7. Colorna. Prec. 8. Ball Pray. Prec. 10. Binan Shon. Prec. 13. Band Mountsin. Prec. 14. Band Mountsin. Prec. 14. Band Mountsin. Prec. 14. Mathematical Prec. 14. Mathematical Prec. 14. Band Mountsin. Prec. 15. Prec. 19. Color Springs. Prec. 14. Baramatown Prec. 14. Baramatown Prec. 14. Baramatown Prec. 15. Prec. 19. Color Springs. Prec. 14. Baramatown Prec. 14. Baramatown Prec. 14. Baramatown Prec. 15. Prec. 19. Pr	22 378 121 834 281 261	17, 227 11, 317 2, 402 26, 136 26, 136 13, 540 26, 136 13, 442 14, 644 12, 203 9, 447 16, 693 10, 693 10, 693 14, 141 11, 520 14, 362 16, 693 14, 141 11, 520 16, 693 14, 141 11, 520 16, 693 16, 693 16, 693 11, 520 23, 664 11, 889 23, 665 5, 660 24, 669 16, 696 16, 69	7, 633 4, 437 5, 967 6, 174 19, 303 4, 988 4, 285 4, 285 4	1, 365 68 1 1 87 1 2 372 180 654 224 240 180 654 224 240 190 195 82 115 82 115 82 115 82 115 82 115 85 85 115 82 115 85 85 85 85 85 85 85 85 85 8	522 834 160 542 189 189 189 189 189 236 189 230 234 234 234 234 234 1,366 695 935 560 785 240 785 1,017 181 316 320 13,099 1453 205 1,523 205 1,247 805	57 473 457 1, 348 450 364 1, 251 1, 207 1, 207 1, 207 1, 207 459 459 445 459 150 209 445 454 174 188 560 209 445 450 209 445 450 170 204 42 209 445 209 244 200 244 200 241 200 241 200 244 250 291 291 291 291 291 291 291 291 291 291	2,667 1,318 177 1,333 3,177 1,433 3,528 1,421 1,528 1,421 1,528 1,421 1,688 1,688 1,667 718 647 761 1,070 1,554 554 554 554 554 554 554 554	761 208 14 239 255 163 516 595 420 823 164 93 420 823 164 93 93 447 420 808 506 627 12 130 310 44 203 79 131 5,560 1,183 2,55 131 1,183 2,55 163 164 163 164 163 164 163 164 164 164 164 164 164 164 164 164 164	3, 873 3, 584 4, 131 3, 929 4, 953 4, 953 4, 953 4, 953 4, 953 4, 953 1, 520 9, 857 1, 520 2, 520 1, 520 2, 520 2, 557 1, 557 2, 557 1, 557 2,	314 301 301 2,4%0 607 602 1,066 1,549 220 109 220 207 804 804 804 804 143 650 650 650 162 143 650 650 1,333 804 807 804 807 804 807 804 807 804 807 804 807 807 807 807 807 807 807 807	919, 120 247, 268 37, 870 333, 405 475, 985 926, 050 280, 595 240, 595 247, 411 710, 700 282, 425 294, 437 323, 065 247, 411 710, 700 282, 425 294, 673 294, 673 294, 673 295, 085 222, 605 117, 149 31, 300 4, 663, 986 70, 052 623, 015 220, 980 70, 052 623, 015 220, 980 70, 052 623, 015 70, 052 623, 986 70, 052 70, 0	141,305 88,635 112,945 112,945 112,720 264,560 89,201 72,745 176,453 96,150 80,205 100,820 66,625 100,820 66,625 100,820 66,625 100,820 64,395 44,726 44,727 10,800 10,800 12,777 10,800 132,2325	106, 025 64, 935 64, 935 86, 175 203, 760 64, 145 52, 180 64, 145 52, 180 64, 410 52, 880 64, 410 52, 880 68, 980 44, 375 70, 177 49, 485 64, 625 843, 000 84, 625 845, 005 845, 005 84	73,009 15,776 4,567 31,760 37,245 70,552 39,052 39,052 38,667 22,850 35,419 24,580 35,419 24,580 35,419 25,580 37,180 38,800 37,180 38,800
Free, S. Stanton Free, S. Thorsby Free, S. Canper. Free, S. Canper. Free, I. Canp Creek Free, I. Mineral Springs. Free, I. Macedonia. Free, I. Macedonia. Free, I. Macedonia. Free, I. Philipper.	283 235 291 365 145 167 351 94	11, 721 19, 488 35, 767 35, 548 4, 699 8, 598 13, 518 15, 917 26, 609 4, 265	5,629 4,641 7,120 4,860 1,20 4,860 1,20 4,860 7,087 1,087 1,087	95 79 98 4 3 4 84 89 8 8	627 1, 944 608 81 228 467 1, 130 1, 125 1, 053 143	594 1, 068 942 728 225 596 867 548 354 119	1,024 2,728 3,651 4,110 925 1,869 2,834 3,327 6,172 1,046	160 502 87 204 9 29 34 380 22 19	3, 112 7, 624 4, 915 2, 294 1, 439 3, 631 5, 548 6, 301 4, 980 817	480 539 1,015 288 76 187 217 193 132 56	275, 500 279, 800 848, 550 539, 235 43, 750 163, 580 301, 500 227, 198 389, 180 120, 270	102, 575 105, 575 105, 685 105, 685 106, 510 60, 415 101, 750 70, 015 148, 960 48, 230	114, 700 258, 630 1126, 053 11, 200 44, 405 69, 935 47, 800 103, 745 34, 785	8, 094 81, 762 62, 695 36, 862 3, 347 12, 424 21, 807 25, 786 37, 002 9, 305
Chostaw County	<u>3,743</u> 290	246, 480	69,458	981	7, 855	10, 174	\$5,901	7, 871	82, 998	21, 751	8, 801, 032	1, 446, 700	1, 074, 084	199, 518
Tronglack 2 Pressiver 4 Pressiver 6 Pressiver 6 Pressiver 7 Pressiver 7 Pressiver 8 Pressiver 9 Pressiver 9 Press	227 303 251 384 102 296 139 144 296 204 34	11, 100 21, 101 21, 101 21, 102 21, 101 21, 10, 101 21, 101 21	7,57,58,60,000,20,57,7 17,947,95,67,7,5,8,60,000,20,20,20,20,20,20,20,20,20,20,20,2	62 149 16 5 57 49 85 277 8 13 8 95	871 614 288 543 1, 628 658 742 65 287 881 427 352	1, 637 434 973 1, 416 1, 626 86 2, 129 155 1, 033 842 163 317	4, 192 4, 790 3, 638 1, 463 4, 541 25 4, 738 7, 813 7, 618 8, 256 8, 255 254	2338 240 2, 451 2, 451 1, 668 20 645 170 1, 126 733 2 198	$\begin{bmatrix} 15,525\\ 8,902\\ 7,134\\ 4,492\\ 6,494\\ 2,062\\ 15,885\\ 1,229\\ 8,121\\ 7,297\\ 2,173\\ 3,884\\ \end{bmatrix}$	$\begin{array}{c} 1,563\\ 475\\ 1,351\\ 659\\ 8,814\\ 1,712\\ 3,873\\ 368\\ 472\\ 1,204\\ 560\\ 700\\ \end{array}$	525, 261 353, 900 442, 560 292, 705 574, 873 61, 135 368, 160 187, 350 331, 428 377, 475 169, 785 116, 400	$\begin{array}{c} 171, 995\\ 110, 270\\ 201, 725\\ 99, 710\\ 195, 680\\ 25, 470\\ 143, 070\\ 81, 250\\ 156, 300\\ 161, 550\\ 62, 500\\ 47, 200\end{array}$	$\begin{array}{c} 138, 815\\ 84, 410\\ 152, 175\\ 77, 310\\ 745, 969\\ 20, 750\\ 107, 385\\ 59, 450\\ 105, 100\\ 105, 810\\ 42, 285\\ 35, 075 \end{array}$	20, 533 20, 677 34, 468 13, 805 29, 027 6, 395 16, 761 10, 200 12, 279 15, 744 11, 220 8, 202
Clarke County	www.www.www.	947, 148	61, 505	1, B63	12, 125	18, 904	24, 631	4, 626	104, 716	20, 880	8, 711, 598		973, 221	281, 148
 Trene, J., Carlowskowen,	214 86 790 169	20, 856 13, 213 20, 500 14, 233 20, 309 11, 452 6, 763 9, 563 5, 664	4.051 4.345 1.352 1.355 1.355 1.755 1.057	29 664 14 8 8 102 8 9 85	1, 480 880 672 331 1, 631 255 204 416 449	389 47 763 225 620 400 400 405 381 221	552 296 4, 168 423 2, 782 1, 220 1, 220 1, 220 1, 220 1, 247	835 40 910 87 2, 323 80 22 19	3, 331 7, 247 1, 811 9, 451 8, 993 4, 887 3, 601 6, 189 4, 275	689 1, 385 310 402 1, 044 656 404 10	219, 055 209, 095 175, 396 194, 780 244, 469 181, 651 123, 800 129, 352 83, 220	67, 855 86, 570 74, 040 77, 867 70, 743 49, 325 42, 325 24, 230	53, 455 69, 645 46, 285 57, 850 60, 435 51, 795 36, 400 31, 805 19, 975	10, 594 6, 644 18, 550 10, 476 12, 556 19, 413 8, 774 15, 509 10, 460

NUMBER OF FARMS, FARM ACREAGE, AND SPECIFIED FARM VALUES, BY COUNTIES AND MINOR CIVIL DIVISIONS: 1930—Continued

		ALL LA	AND IN FAI	RMS, AP		30, CLASS	<u> </u>			1929	SPECIFIEI) FARM VAI	LUES, APRIL	1, 1930
COUNTY AND MINOR	Num- ber of farms		Cr	op land		Pa	sture land	1					{	Farm
CIVIL DIVISION	April 1, 1930	All land in farms	Crops har- vested	Crop failure	Idle or fallow	Plow- able	Wood- land	All other	Wood- land not used for pasture	All other land in farms	Farm land and buildings	All farm buildings	Farmers' dwellings	imple- ments and ma- chinery
Clarke County-Con.		(acres)	(acres)	(acres)	(acres)	(acres)	(acres)	(acres)	(acres)	(acres)	(dollars)	(dollars)	(dollars)	(dollars)
Prec. 10, Grove Hill Prec. 11, Anderson Prec. 12, Gates Prec. 12, Coffeeville Prec. 13, Coffeeville Prec. 14, Clarkesville Prec. 15, New Prospect Prec. 16, Tallahatta Springs Prec. 17, Cane Creek Prec. 19, Pleasant Hill Prec. 19, Campbell Prec. 20, Bashi Prec. 21, Choctaw Corner Prec. 22, Dickinson	426 85 55 327 92 522 35 119 24 181 70 272 21	32,769 7,322 1,707 27,233 7,198 3,623 7,432 2,035 11,945 7,371 16,811 3,677	$\begin{array}{c} 0,622\\ 1,526\\ 799\\ 6,988\\ 2,422\\ 1,194\\ 553\\ 2,168\\ 341\\ 4,537\\ 1,565\\ 4,441\\ 433\end{array}$	25 272 50 56 75 48 126 48 36	891 50 397 2, 739 98 407 479 205 376 173 1, 174 255	717 65 1, 777 652 1, 145 325 282 211 2, 717 1, 367 909 234	$\begin{array}{r} 2,774\\72\\29\\2,105\\550\\\hline\\251\\771\\205\\767\\1,994\\2,029\\1,064\\\hline\end{array}$	194 20 529 391 83 22 185 538 395 306 147	$14,011 \\ 4,600 \\ 38 \\ 7,920 \\ 7,797 \\ 4,367 \\ 762 \\ 3,599 \\ 820 \\ 678 \\ 1,401 \\ 7,484 \\ 1,45$	$\begin{array}{c} \textbf{4, 535} \\ \textbf{774} \\ \textbf{359} \\ \textbf{4, 903} \\ \textbf{657} \\ \textbf{394} \\ \textbf{1, 146} \\ \textbf{20} \\ \textbf{2, 206} \\ \textbf{476} \\ \textbf{420} \\ \textbf{54} \end{array}$	$\begin{array}{c} 472,750\\ 66,090\\ 39,130\\ 441,820\\ 147,455\\ 81,650\\ 73,450\\ 118,620\\ 31,905\\ 343,910\\ 64,200\\ 229,605\\ 40,190\end{array}$	198, 860 20, 470 22, 770 151, 675 40, 835 30, 140 22, 118 47, 670 11, 825 23, 745 12, 115 101, 455 11, 600	158, 558 14, 705 17, 050 21, 740 118, 050 21, 740 17, 488 33, 290 8, 525 22, 190 8, 525 22, 190 8, 890 90, 475 9, 075	$\begin{array}{c} 26,858\\ 3,222\\ 4,440\\ 22,825\\ 9,774\\ 8,105\\ 2,114\\ 12,270\\ 3,165\\ 1,990\\ 980\\ 16,109\\ 6,315\end{array}$
Clay County	3, 032	213, 971	65, 028	748	18, 873	10, 490	28, 688	9, 396	66, 513	14, 235	4, 221, 688	1, 854, 020	1, 355, 654	386, 488
Prec. 1, Delta	$\begin{array}{c} 227\\ 109\\ 340\\ 144\\ 59\\ 620\\ 92\\ 95\\ 184\\ 209\\ 327\\ 91\\ 333\\ 122\\ 55\\ 25\\ \end{array}$	$\begin{array}{c} 16, 618\\ 10, 612\\ 21, 464\\ 9, 142\\ 5, 673\\ 80, 653\\ 6, 220\\ 9, 472\\ 15, 428\\ 18, 468\\ 23, 124\\ 8, 326\\ 19, 000\\ 11, 034\\ 4, 719\\ 4, 018\\ \end{array}$	$\begin{array}{c} 5,987\\ 2,289\\ 7,623\\ 3,025\\ 1,216\\ 2529\\ 1,519\\ 2,144\\ 3,522\\ 4,300\\ 6,440\\ 2,146\\ 7,644\\ 2,786\\ 1,230\\ 528\\ \end{array}$	50 44 69 192 74 26 140 39 8 50 39 8	1, 740 548 2, 663 524 2, 388 778 953 1, 384 2, 093 460 648 2, 634 798 099 264	$\begin{array}{c} \textbf{1, 445} \\ \textbf{471} \\ \textbf{399} \\ \textbf{341} \\ \textbf{112} \\ \textbf{2, 326} \\ \textbf{690} \\ \textbf{404} \\ \textbf{362} \\ \textbf{362} \\ \textbf{352} \\ \textbf{1, 140} \\ \textbf{802} \\ \textbf{352} \\ \textbf{1, 022} \\ \textbf{1, 022} \\ \textbf{195} \\ \textbf{365} \\ \textbf{4} \end{array}$	$\begin{array}{c} 1,744\\ 2,541\\ 1,271\\ 1,559\\ 3,951\\ 2,078\\ 2,302\\ 2,809\\ 3,621\\ 1,026\\ 1,741\\ 876\\ 398\\ 582 \end{array}$	$145 \\ 337 \\ 2, 549 \\ 224 \\ 869 \\ 1, 366 \\ 239 \\ 1, 060 \\ 336 \\ 1, 025 \\ 168 \\ 608 \\ 1, 127 \\ 50 \\ 100 \\ 50 \\ 100$	$\begin{array}{c} 4,934\\ 3,898\\ 4,587\\ 2,529\\ 1,903\\ 7,708\\ 5,2983\\ 5,288\\ 6,933\\ 9,976\\ 3,301\\ 4,033\\ 2,480\\ 1,831\\ 2,460\end{array}$	573 484 1, 811 1, 091 1, 458 389 649 1, 334 627 695 677 1, 268 2, 727 138 180	300, 925 123, 000 483, 270 193, 900 79, 600 1, 141, 847 96, 370 130, 250 217, 760 191, 768 312, 405 140, 825 592, 903 127, 825 61, 600 27, 950	$\begin{array}{c} 121, 400\\ 47, 170\\ 170, 595\\ 95, 425\\ 332, 200\\ 552, 075\\ 45, 800\\ 56, 335\\ 97, 910\\ 73, 885\\ 120, 413\\ 74, 875\\ 257, 245\\ 52, 845\\ 52, 845\\ 52, 845\\ 21, 425\\ 4, 720\\ \end{array}$	$\begin{array}{c} 86, 195\\ 35, 655\\ 133, 659\\ 55, 490\\ 24, 200\\ 431, 375\\ 33, 405\\ 33, 405\\ 33, 405\\ 67, 700\\ 48, 520\\ 94, 070\\ 32, 275\\ 215, 560\\ 37, 665\\ 16, 345\\ 3, 500\\ \end{array}$	$\begin{array}{c} 14, 175\\ 9, 163\\ 42, 861\\ 21, 640\\ 9, 407\\ 109, 044\\ 7, 998\\ 15, 153\\ 22, 622\\ 20, 464\\ 39, 162\\ 20, 464\\ 39, 162\\ 20, 464\\ 39, 162\\ 20, 644\\ 14, 507\\ 45, 074\\ 14, 531\\ 2, 696\\ 1, 053\\ \end{array}$
Cleburne County	2,030	175, 903	42, 799	1, 283	10, 526	6, 010	22, 280	5, 4 8B	79, 808	7, 709	2, 738, 023	913, 295	645, 125	227, 322
Prec. 1, Borden Springs Prec. 2, Oak Level. Prec. 3, Muscadine. Prec. 4, Edwardsville. Prec. 7, Bells Mills. Prec. 7, Bells Mills. Prec. 8, Abernathy. Prec. 9, Lost Creek. Prec. 10, Arbacochee. Prec. 11, Pine Knot. Prec. 12, Chulafinuee. Prec. 14, Kentuck. Prec. 15, Fruithurst.	68 160 105 139 94 75 254 526 201 125 203 7 68	$\begin{array}{c} 9,239\\ 19,259\\ 10,164\\ 10,292\\ 12,614\\ 8,323\\ 20,547\\ 29,452\\ 16,109\\ 11,134\\ 14,225\\ 900\\ 7,645\\ \end{array}$	$\begin{array}{c} 1,585\\ 3,287\\ 1,935\\ 2,231\\ 2,363\\ 1,953\\ 5,488\\ 10,873\\ 3,875\\ 2,913\\ 4,947\\ 211\\ 1,138\end{array}$	$15 \\ 43 \\ 30 \\ 95 \\ 72 \\ 6 \\ 50 \\ 105 \\ 373 \\ 21 \\ 394 \\ 61 \\ 18 \\$	365 416 817 1,123 428 859 1,982 1,291 448 1,432 112 821	233 703 281 324 72 189 1,719 711 264 1,232 73 209	$\begin{array}{c} 900\\ 3,097\\ 1,145\\ 1,746\\ 2,598\\ 924\\ 3,941\\ 3,161\\ 1,068\\ 1,235\\ 1,415\\ 58\\ 992\\ \end{array}$	331 356 118 392 410 454 735 440 212 350 1, 369 206 115	$\begin{array}{c} 5,465\\ 10,735\\ 5,724\\ 10,065\\ 6,372\\ 4,388\\ 8,750\\ 8,135\\ 8,125\\ 8,102\\ 5,301\\ 2,314\\ 148\\ 4,279 \end{array}$	345 622 114 316 295 170 505 3,037 477 602 1,122 31 73	87, 350 147, 250 121, 160 149, 515 179, 015 128, 650 329, 435 699, 771 266, 709 181, 800 345, 530 7, 300 94, 538	23,600 46,220 32,780 59,315 59,315 118,055 272,620 82,980 47,928 106,755 1,975 31,920	$\begin{array}{c} 17, 290\\ 31, 515\\ 22, 560\\ 30, 805\\ 45, 475\\ 30, 650\\ 85, 485\\ 191, 830\\ 58, 095\\ 31, 643\\ 76, 767\\ 1, 550\\ 10, 900\\ \end{array}$	$\begin{array}{c} 8,640\\ 18,519\\ 7,646\\ 13,033\\ 12,010\\ 37,050\\ 57,915\\ 21,836\\ 15,132\\ 9,854\\ 450\\ 7,575\end{array}$
Coffee County Prec. 1, Oldtown	4,174	335, 129 9, 504	182,048	1, 103	12, 6 29 58	8,453	51,291 1,924	7, 187	58, 641 227	13, 777 182	9, 109, 652 353, 650	2, 482, 038	1,754,436 68,525	470,085
Prec. 1, Oldfown Prec. 2, Dannelly Cross Roads Prec. 3, Brannen Prec. 4, Childersville Prec. 5, Tilmans Mill Prec. 5, Grant Prec. 7, Peacock Prec. 9, Clintonville Prec. 10, Victoria Prec. 11, Simmons Mill Prec. 12, Centerville Prec. 13, Haw Ridge Prec. 14, Holleys Mill Prec. 15, Deanville Prec. 16, Kimmeys Mill Prec. 17, Enterprise Prec. 19, Carpenter Prec. 10, Carpenter Prec. 20, Parker Prec. 22, Wise Mill	129 111 77 51 258 396 442 201 201 203 203 203 171 36 150 132 135 406 131 84 191 61 86 148	$\begin{array}{c} 3, 953\\ 10, 919\\ 6, 653\\ 5, 473\\ 25, 266\\ 30, 613\\ 227, 182\\ 32, 922\\ 11, 306\\ 11, 306\\ 11, 714\\ 15, 272\\ 10, 576\\ 10, 576\\ 12, 125\\ 13, 251\\ 13, 251\\ 13, 251\\ 13, 251\\ 13, 251\\ 5, 681\\ 8, 330\\ 9, 858\\ \end{array}$	$\begin{array}{c} 5,446\\ 5,446\\ 4,538\\ 3,144\\ 2,376\\ 9,312\\ 19,132\\ 19,132\\ 16,132\\ 16,132\\ 16,132\\ 16,132\\ 16,132\\ 16,743\\ 5,250\\ 6,743\\ 5,250\\ 17,018\\ 5,250\\ 17,018\\ 5,250\\ 17,018\\ 5,250\\ 17,018\\ 5,250\\ 17,018\\ 5,250\\ 17,018\\ 5,250\\ 17,018\\ 5,250\\ 17,018\\ 5,250\\ 17,018\\ 5,250\\ 17,018\\ 5,250\\ 17,018\\ 5,250\\ 17,018\\ 5,250\\ 17,018\\ 5,250\\ 17,018\\ 5,250\\ 10,108$	56 97 86 2 131 37 77 24 253 53 20 2 2 48 90 90 38 8 8	35 635 650 379 310 1, 688 304 1, 011 615 105 2, 648 132 859 613 613 637 89 374 364 91	103 274 320 337 205 372 372 372 372 372 372 372 372 305 305 108 924 107 927 108 924 108 924 108 924 108 924 108 924 108 924 108 924 108 927 108 924 108 926 108 927 108 926 108 927 108 927 108 927 108 927 108 926 108 927 108 92 108 92 108 108 108 108 108 108 108 108 108 108	1, 921 1, 820 1, 820 1, 003 5, 331 4, 028 2, 197 5, 038 4, 028 3, 000 1, 717 2, 571 2, 875 3, 071 2, 875 3, 071 2, 613 1, 030 1, 1077 2, 613 2, 008 770	116 394 901 181 272 1,996 96 1,853 198 109 199 199 199 199 199 174 204 75 4	$\begin{array}{c} 227\\ 1,432\\ 2,523\\ 1,232\\ 1,232\\ 1,232\\ 5,730\\ 5,719\\ 2,797\\ 5,985\\ 6,651\\ 7,156\\ 2,061\\ 4,729\\ 1,005\\ 2,791\\ 1,005\\ 1,767\\ 1,781\\ 307\\ \end{array}$	$\begin{array}{c} 1.12\\ 403\\ 577\\ 793\\ 300\\ 1, 820\\ 260\\ 1, 826\\ 1, 186\\ 615\\ 615\\ 615\\ 615\\ 615\\ 615\\ 615\\ 61$	$\begin{array}{c} 335, 520\\ 305, 200\\ 188, 020\\ 181, 920\\ 131, 920\\ 529, 850\\ 529, 850\\ 1, 446, 560\\ 8770, 133\\ 785, 731\\ 433, 220\\ 384, 910\\ 347, 315\\ 66, 733\\ 372, 690\\ 287, 969\\ 361, 380\\ 1, 077, 520\\ 273, 550\\ 133, 100\\ 451, 025\\ 91, 174\\ 179, 520\\ 316, 850\\ \end{array}$	94, 823 44, 570 31, 275 24, 925 148, 735 210, 523 221, 875 124, 786 124, 786 124, 786 124, 786 132, 866 132, 866 115, 586 115, 586 90, 075 295, 170 70, 650 17, 806 17, 806 17, 806 17, 805 66, 875	63, 900 34, 445 19, 625 15, 900 104, 995 147, 893 147, 893 147, 893 147, 893 147, 893 147, 893 147, 893 147, 893 147, 893 14, 895 54, 075 54, 075 54, 075 54, 075 55, 000 01, 809 218, 735 50, 825 83, 800 12, 225 48, 200 50, 875	$\begin{array}{c} 19, 180\\ 8, 225\\ 5, 063\\ 4, 550\\ 30, 849\\ 27, 295\\ 62, 337\\ 29, 961\\ 24, 764\\ 16, 202\\ 3, 905\\ 13, 415\\ 23, 811\\ 21, 965\\ 35, 435\\ 9, 033\\ 11, 674\\ 19, 625\\ 4, 075\\ 15, 560\\ 15, 365\\ \end{array}$
Colbert County Prec. 2, Tuscumbia Prec. 3, Barion Prec. 4, Cherokee Prec. 4, Cherokee Prec. 5, Riverton Prec. 6, Margerum Prec. 7, Rock Creek Prec. 7, Rock Creek Prec. 10, Poplar Creek Prec. 10, Poplar Creek Prec. 10, Poplar Creek Prec. 12, Camp Smith Prec. 13, Allsboro Prec. 14, Spring Valley Prec. 15, Allsboro Prec. 17, Muscle Shoals	2,904 305 255 192 315 107 138 97 66 161 109 475 87 94 223 80 94 25 185	$\begin{array}{r} 181, 892 \\ 20, 764 \\ 14, 113 \\ 9, 215 \\ 10, 229 \\ 5, 686 \\ 5, 100 \\ 6, 069 \\ 0, 550 \\ 13, 382 \\ 8, 183 \\ 31, 178 \\ 4, 356 \\ 3, 716 \\ 3, 716 \\ 3, 716 \\ 9, 181 \\ 9, 181 \\ 8, 522 \\ 8, 522 \\ \end{array}$	95, 578 13, 735 6, 377 5, 353 10, 056 2, 607 3, 379 2, 657 1, 757 3, 819 2, 946 21, 885 1, 956 2, 135 7, 734 3, 003 409 6, 335	1,475 146 51 231 100 9 85 231 285 231 285 51 279 139 6 59	7,828 1,021 1,024 434 402 103 85 103 855 214 449 419 419 412 184 215 621 166 244 855 5 621 165 244 855 6 244 855 856 244 855 856 856 856 856 856 856 856	9, 905 1, 554 318 428 428 209 314 456 224 629 1, 416 128 214 981 905 5 401	18,044 1,496 514 718 5,359 228 561 3300 627 1,534 917 2,453 945 345 345 347 756	3,246 20 735 43 701 195 152 854 137 60 14 150 47 80 78	$\begin{array}{c} \textbf{35, 609} \\ \textbf{1, 261} \\ \textbf{4, 092} \\ \textbf{1, 979} \\ \textbf{405} \\ \textbf{1, 432} \\ \textbf{2, 167} \\ \textbf{4, 833} \\ \textbf{6, 921} \\ \textbf{2, 888} \\ \textbf{2, 888} \\ \textbf{2, 930} \\ \textbf{546} \\ \textbf{1, 657} \\ \textbf{2, 862} \\ \textbf{5} \\ \textbf{409} \end{array}$	9,694 1,531 932 255 239 531 237 370 771 465 280 1,747 222 144 537 1,747 222 144 537 1,977 237 33 119	9, 699, 565 1, 243, 110 1, 077, 050 447, 950 1, 631, 777 231, 825 311, 825 311, 825 311, 825 311, 825 311, 825 311, 825 311, 526 133, 040 193, 965 183, 040 201, 500 537, 450 355, 700 136, 550 843, 745	1,574,418 211,725 121,980 122,623 185,033 38,450 86,010 86,010 86,0781 38,885 265,213 244,980 72,873 73,802 91,915 1,950 94,025	$\begin{array}{c} 1,137,713\\ 133,305\\ 89,140\\ 94,250\\ 149,400\\ 30,338\\ 69,595\\ 26,535\\ 19,775\\ 39,990\\ 27,646\\ 184,930\\ 32,275\\ 60,050\\ 60,050\\ 52,989\\ 50,810\\ 1,350\\ 70,745\\ \end{array}$	522,945 77,087 24,734 29,370 40,012 15,903 25,064 13,748 11,715 13,450 16,931 131,851 131,851 133,5150 27,005 1,405 35,565

NUMBER OF FARMS, FARM ACREAGE, AND SPECIFIED FARM VALUES, BY COUNTIES AND MINOR CIVIL DIVISIONS: 1930—Continued

			çar aşlaktı taradır.			161 D								
		ALL LA	ND IN FAI	ама, " р	BRL 1, 19	30, CLASSI	FIED ACC	BRDING	to use in	1929	SPECIFIEI) FARM VAL	UES, APRIL	1, 1930
COTUTY AND MINOR CIVIL DEVISION	Num- ber of farms April 1,	All land in farms	Crops	rop land	l Idle or	Pi Plow-	wood-	d All	Wood- land not used for	All other land in	Farm land and buildings	All farm buildings	Farmers' dwellings	Farm imple- ments and ma-
	1999		bar- vested	fainre	fallow	able	land	other	pasture	farms				chinery
		(BCTES)	(geres)	(ccres)	(acres)	(acres)	(acres)	(acres)	(acres)	(acres)	(dollars)	(dollars)	(dollars)	(dollars)
Conecul County Pres. 1, Misens		218, 789	102, 105 5, 401	640 29	5, 384 541	8,856	23, 780 651	2, 482 797	54,935	21, 540 7, 191	6, 018, 217 253, 800	2, 236, 055	1, 521, 394	881, 112 23, 139
Prec. 2, Perk of Sepuiga Prec. 3, Perk of Sepuiga Prec. 4, Beileville. Prec. 4, Beileville. Prec. 7, Brankly Creek Prec. 7, Brankly Creek Prec. 8, Gameslown Prec. 9, Genesiown Prec. 10, Crawella. Prec. 11, Evergreen. Prec. 12, Sparks. Prec. 13, Leven Prec. 14, Calificat Prec. 15, Laree Prec. 15, Laree	132 342 210 226 327	7, 745 18, 443 18, 982 11, 727 21, 727 21, 727 14, 707 14, 707	2,671 13,630 8,336 8,572 10,962 8,372 8,57	98 98 268 112 16 7 40 42 11 11 4	941 100 886 201 529 1,028 229 205 19 186 2420 177	1, 431 47 959 774 964 779 153 475 475 475 273 1, 064 285 89 420 809 244	68 4, 825 2, 005 920 7, 145 1, 748 1, 332 949 694 119 615 544 1, 270 402	$\begin{array}{c} 137\\ 172\\ 419\\ 178\\ 117\\ 205\\ 10\\ 32\\ 125\\ 125\\ 125\\ 125\\ 14\\ 180\\ 5\\ 36\\ \end{array}$	1, 200 7, 739 5, 458 6, 6, 643 998 1, 519 4, 399 4, 419 7, 113 1, 611 4, 70 3, 149 3, 226 7, 225 2, 594	1, 184 1, 639 424 6, 400 752 694 26 415 255 265 796 1, 248	334, 030 476, 213 877, 050 892, 800 700, 710 404, 149 402, 725 305, 300 338, 160 62, 300 310, 290 230, 430 327, 020 332, 250	113, 670 187, 350 178, 040 131, 500 2: 6, 235 134, 540 127, 375 125, 180 159, 495 195, 040 32, 550 104, 100 82, 225 132, 325 117, 730	74,005 144,555 199,750 99,750 96,550 96,550 91,580 108,800 108,800 132,880 21,850 132,880 21,850 132,880 21,850 87,7300 61,800 90,275 87,295	23, 965 30, 129 35, 720 26, 708 37, 517 20, 219 30, 255 22, 635 22, 636 22, 868 4, 585 21, 800 13, 724 20, 101 24, 077
Coose County	1	\$01, 724	40, 271	765	15, 985	8, 963	51, 009	6, 633	68, 894	14, 694	2, 570, 272	1, 132, 508	868, 326	214, 388
Press, 1, Brookswille Press, 2, Nixhurg Press, 4, Geosgiatoy Press, 5, Maenit Gilve. Press, 6, Maenit Gilve. Press, 8, Meckford. Press, 8, Meckford. Press, 8, Meckford. Press, 8, Pitast Hill Press, 11, Vergaffar. Press, 12, Jordan Press, 14, Lewis Press, 14, Lewis Press, 14, Lewis Press, 15, Laudedvike. Press, 14, Lewis Press, 14, Lewis	181 184 184 100 190 190 190 190 190 190 190 190 191 138 191	16,770 19,222 15,062 11,366 8,655 19,659 9,211 9,365 4,417 17,322 16,359 5,169 2,619 12,069 4,865 13,367 2,360 6,459	2,135 4,460 3,149 2,277 1,277 1,277 2,122 1,277 2,448 2,127 2,448 2,127 2,448 2,127 2,448 2,137 2,448 2,137 2,448 2,137 2,448 2,137 2,147 1,277 2,147 1,277 2,147 1,277 2,147 1,277 2,147 1,277 2,147 1,277 2,147 1,277 2,147 1,277 2,147 1,277 2,147 2,147 1,277 2,147 2,147 1,277 2,147 2,147 1,277 2,147	285 6 41 120 385 	$\begin{array}{c} 1, 184\\ 1, 263\\ 2, 798\\ 1, 672\\ 1, 042\\ 724\\ 1, 495\\ 434\\ 640\\ 144\\ 640\\ 992\\ 224\\ 473\\ 1, 063\\ 91\\ 280\\ \end{array}$	1, 192 829 1, 538 445 576 668 199 2966 199 2966 199 900 457 178 649 177 292 693 195	$\begin{array}{c} 3,058\\ 5,8937\\ 1,273\\ 1,4286\\ 6,523\\ 3,612\\ 2,788\\ 6,523\\ 3,612\\ 1,403\\ 5,527\\ 2,930\\ 1,974\\ 176\\ 3,619\\ 5,527\\ 1,650\\ 1,$	422 317 534 396 535 236 555 236 63 683 683 683 683 683 272 307 531 224	2,082 5,509 3,454 7,128 4,067 2,608 7,028 2,608 7,028 2,831 2,474 2,474 2,474 2,474 2,474 2,474 2,474 2,474 2,675 1,525 4,750 917 2,675	671 965 619 481 169 773 975 975 975 975 975 975 975 975 975 975	125, 578 213, 045 287, 330 248, 720 140, 367 142, 685 238, 477 80, 080 61, 845 32, 680 205, 345 114, 130 12, 655 31, 5285 37, 630 129, 405 20, 450 75, 105	61, 920 96, 640 131, 860 104, 120 63, 867 62, 880 133, 635 35, 600 23, 280 10, 800 137, 831 10, 800 137, 831 10, 800 137, 831 46, 250 46, 255 46, 255 46, 255 40, 855 40, 855	46, 780 78, 685 103, 660 84, 860 20, 475 18, 466 99, 000 22, 475 18, 466 7, 050 97, 440 58, 690 22, 225 2, 550 34, 980 14, 910 37, 125 4, 185 25, 245	$\begin{array}{c} 7, 219\\ 17, 907\\ 16, 786\\ 13, 568\\ 5, 953\\ 14, 008\\ 34, 920\\ 7, 243\\ 7, 970\\ 6, 118\\ 17, 980\\ 15, 750\\ 12, 720\\ 2, 215\\ 11, 878\\ 2, 035\\ 2, 055\\ 12, 502\\ 1, 132\\ 6, 534 \end{array}$
Covingion County	4, 498	315, 813	159, 338	1, 599	8, 275	7, 049	40, 818	4, 093	80, 195	13, 918	9, 207, 157	2, 943, 287	2, 140, 544	540, 705
													1.7	
Pres. 1, Andahusia, Pres. 3, Capp. Pres. 4, Rose 1233. Pres. 4, Rose 1233. Pres. 4, Base 1233. Pres. 4, Base 1233. Pres. 8, Davis Shop. Pres. 8, Partis Shop. Pres. 9, Forsta. Pres. 11, Westover. Pres. 12, Genes Bay. Pres. 13, Genes Bay. Pres. 14, Cappers Head. Pres. 14, Straughus School- bouts. Pres. 14, Straughus School- Bouts. Pres. 15, Gastar. Pres. 15, Genes. Pres. 16, Straughus School- Bouts. Pres. 16, Straughus School- Bouts. Pres. 16, Straughus School- Bouts. Pres. 17, Withams Head. Pres. 18, Straughus School- Bouts. Pres. 19, Saydord Pres. 19, Gastard Pres. 19, Gastard	4789 966 165 167 121 267 125 267 1267 267 1267 1267 1267 1267 1267 1	21, 146 16, 658 24, 728 16, 677 8, 200 11, 560 9, 253 7, 427 7, 427 7, 427 24, 770 16, 576 11, 459 12, 766 13, 660 12, 766 14, 665 15, 665 14,	11, 630 4, 529 16, 502 2, 2008 2, 2008	40 310 123 35 74 87 5 23 64 189 138 200 7 7 28 200 7 7 207 7 207 7 207 207	612 1, 337 260 278 138 871 100 221 422 770 617 328 233 180 195 524 199 475 339 1,004 1,015 1,005 1,015 1,	584 500 863 291 440 295 64 452 260 23 260 25 260 25 260 211 148 559 211 148 206 639 669 669	2,982 337 8,814 1,783 1,931 1,008 2,296 2,244 2,517 1,893 2,119 2,119 2,119 1,297 1,241 1,241 1,241	418 563 475 282 31 15 5282 38 70 200 153 507 38 60 14 340 190 246 87 351	257 2, 196 2, 144 4, 780	1, 267 890 606 118 226 627 288 651 328 669 864 772 261 516 516 516 516 324 324 324 324 324 516 516 516 516 516 516 516 516	974, 586 285, 221 1, 105, 728 472, 400 143, 050 164, 470 225, 605 311, 375 551, 155 551, 155 565, 155 407, 970 392, 470 392, 470 505, 795 206, 880 679, 833 179, 525 457, 240	323, 977 91, 675 433, 550 139, 520 31, 150 68, 460 97, 700 112, 825 120, 150 186, 940 109, 250 107, 120 114, 825 130, 240 135, 775 53, 305 298, 040 51, 140	224, 232 50, 625 354, 220 105, 470 18, 625 32, 525 58, 616 67, 425 85, 015 79, 115 116, 410 83, 600 85, 175 80, 095 90, 710 101, 425 40, 875 208, 417 43, 490 93, 325	48, 348 12, 186 02, 766 35, 077 6, 983 8, 815 27, 285 10, 585 10, 585 13, 365 22, 062 31, 100 29, 635 22, 910 34, 757 9, 850 36, 960 9, 581 36, 960 16, 677 16, 677
Prec. 3, Copp. Prec. 4, Ecole 2011. Prec. 5, Shiriby. Prec. 7, Watking. Prec. 7, Watking. Prec. 8, Davis Shop. Prec. 10, Hart. Prec. 11, Hart. Prec. 12, Ecol Level. Prec. 13, Green Bay. Prec. 14, Guptents Head. Prec. 14, Stranghus School- boutse. Prec. 14, Stranghus School- boutse. Prec. 15, Gastin. Prec. 16, Stranghus School- boutse. Prec. 16, Stranghus School- Prec. 18, Stranghus School- Prec. 19, Samburd	4739 960 85 165 185 193 193 193 193 193 2947 193 2947 193 195 2477 195 2477 195 2477 195 247 247 247 247 247 247 247 247 247 247	14, 658 24, 728 25, 2671 8, 260 9, 652 7, 427 26, 576 16, 766 11, 427 11, 427 12, 728 14, 769 12, 728 14, 769 12, 728 14, 160 8, 605 14, 605	4,529 16,529 19,220 2,669 2,669 2,669 4,565 5,664 5,645 7,866 8,5645 7,866 8,5645 7,866 8,5645 7,866 8,5645 4,526 8,5645 4,526 8,5645 4,526 8,5645 4,526 8,5645 4,556 8,5645 4,556 8,5645 8,56555 8,56555 8,56555 8,56	319 123 35 35 74 57 5 23 64 189 138 28 20 7 7 28 207 207 38	1, 337 269 278 138 871 100 221 42 776 617 3326 617 3326 195 195 524 475 239 195	500 863 201 440 295 644 208 817 302 253 250 253 164 185 559 211 148 206 569 211	$\begin{array}{c} 337\\ 8,804\\ 1,783\\ 1,981\\ 1,981\\ 1,008\\ 2,296\\ 2,583\\ 2,517\\ 1,883\\ 2,517\\ 1,883\\ 2,155\\ 2,119\\ 1,174\\ 1,241\\ 2,686\\ 2,19\\ 1,174\\ 1,241$	116 563 475 282 31 15 52 88 70 200 200 153 507 38 600 14 340 190 246 87 351	8, 639 2, 169 3, 198 5, 097 2, 215 2, 295 18, 824 5, 377 831 1, 376 3, 914 3, 248 3, 675 2196	890 606 118 226 627 288 651 328 669 864 772 261 516 324 2,048 2,048 2,048 2,048 2,048 2,048 2,048 2,048 2,050 2,060 2,000 2,000 2,000 2,000 2,000 2,000 2,000 2,000 2,000 2,00000000	285, 221 1, 105, 728 472, 400 143, 050 225, 605 511, 155 551, 155 551, 155 555, 900 413, 100 339, 985 407, 970 392, 470 505, 795 206, 880 679, 833 179, 525	323, 977 91, 675 433, 550 134, 520 31, 150 88, 460 97, 700 112, 826 120, 150 186, 940 107, 120 114, 825 130, 240 135, 775 55, 305 298, 040 61, 140	224, 232 59, 625 354, 220 105, 470 18, 525 58, 815 67, 426 85, 015 79, 115 116, 410 83, 600 85, 175 80, 095 90, 710 101, 425 40, 875 208, 417 43, 400	12, 186 02, 756 036, 077 6, 983 8, 815 27, 285 10, 530 13, 355 22, 062 22, 062 22, 062 22, 062 22, 910 22, 635 22, 910 34, 757 9, 850 36, 960 9, 581 55, 143 16, 360
Prec. 3, Copp. Prec. 4, Ecose 222. Prec. 5, Ecose 222. Prec. 5, Ecose 222. Prec. 7, Watkins. Prec. 7, Watkins. Prec. 10, Hart. Prec. 13, Franka. Prec. 13, Green Bay. Prec. 14, Green Bay. Prec. 13, Green Bay. Prec. 14, Green Bay. Prec. 15, Gasti. Prec. 14, Green Bay. Prec. 15, Gasti. Prec. 15, Hiver Fails. Prec. 15, Hiver Fails. Prec. 21, Williams. Prec. 22, Mechao. Prec. 23, Bulab.	4739 965 1667 1677 167 167 167 267 167 267 167 267 167 267 167 267 167 167 167 167 167 167 167 167 167 1	24, 658 24, 728 25, 671 8, 226 9, 525 9, 525 9, 525 9, 525 9, 525 9, 525 9, 525 11, 652 11, 659 12, 546 14, 546 15, 54615, 546 15, 546 15, 546 15, 54615, 546 15, 54615, 546 15, 546 15, 54615, 546 15, 54	4, 529 16, 558 9, 220 2, 9957 5, 9054 4, 9557 5, 9054 5, 445 7, 8465 5, 7, 8465 5, 6455 6, 558 4,	310 123 35 38 74 87 64 189 188 20 7 7 20 7 7 207 7 36 36 36 51	I, 337 269 278 871 100 221 422 776 617 326 871 190 190 190 221 422 422 190 232 190 190 2524 190 190 190 190 190 190 190 190 190 190	\$00 803 201 440 298 64 208 317 302 23 250 255 211 148 206 559 2211 148 206 559 2211 201 201 201 201 201 201 20	$\begin{array}{c} 337\\ 8,804\\ 1,783\\ 1,655\\ 931\\ 1,931\\ 1,006\\ 1,008\\ 2,296\\ 2,517\\ 1,863\\ 2,517\\ 1,863\\ 2,517\\ 1,863\\ 2,119\\ 1,297\\ 1,1865\\ 2,119\\ 1,297\\ 1,174\\ 1,241\\ 1,241\\ 1,245\\ 135\\ 135\\ 135\\ 135\\ 135\\ 135\\ 135\\ 13$	116 563 475 282 31 15 86 700 20 20 153 807 38 607 14 340 190 246 87 351	$\begin{array}{c} 8, 639\\ 1, 754\\ 1, 754\\ 5, 697\\ 2, 315\\ 5, 697\\ 2, 315\\ 152\\ 2, 295\\ 3, 152\\ 152\\ 3, 914\\ 3, 248\\ 3, 675\\ 2, 196\\ 2, 144\\ 4, 780\\ 4, 376\\ 4, 376\\ 3, 848\\ \end{array}$	890 606 118 225 627 288 651 328 669 864 772 261 516 516 516 516 516 516 516 516 516 5	285, 221 1, 105, 728 472, 400 143, 050 225, 605 248, 160 311, 376 551, 155 329, 900 413, 100 319, 985 407, 970 302, 470 505, 795 208, 880 679, 833 179, 525 457, 265 157, 240	323, 977 91, 675 433, 550 31, 150 97, 700 112, 825 120, 150 107, 700 112, 825 120, 150 107, 120 114, 825 130, 240 135, 776 53, 305 298, 040 51, 140 53, 305 298, 040 51, 140 53, 305 298, 040 51, 140 54, 375 38, 880 54, 360 54, 3605	224, 232 59, 625 354, 220 105, 470 18, 625 32, 525 32, 525 85, 015 79, 115 116, 410 83, 600 85, 175 80, 095 90, 710 101, 425 40, 875 208, 417 43, 400 93, 325 20, 985	$\begin{array}{c} 12, 186\\ 62, 786\\ 62, 786\\ 62, 786\\ 62, 816\\ 62, 816\\ 62, 816\\ 62, 816\\ 62, 916\\ 63, 916\\ 63, 916\\ 63, 916\\ 63, 916\\ 64, 916\\ 79, 850\\ 36, 960\\ 9, 681\\ 36, 960\\ 9, 681\\ 36, 960\\ 9, 681\\ 36, 960\\ 9, 681\\ 16, 360\\ 9, 681\\ 16, 360\\ 1$
Pres. 3, Copp. Pres. 4, Ecose 223. Pres. 4, Ecose 223. Pres. 5, Shirkey. Pres. 5, David Shorp. Pres. 7, Walkins. Pres. 7, Walkins. Pres. 14, Westever Pres. 14, Westever Pres. 14, Westever Pres. 14, Westever Pres. 15, Grant. Pres. 20, Sandard. Pres. 21, Walkans. Pres. 22, Millians. Pres. 23, Sandard. Pres. 24, Hulleh. Pres. 24, Bulleh.	4739 9660 1855 1857 1857 1857 1857 1857 1857 1857	14, 658 14, 658 24, 728 5, 228 6, 228 9, 822 7, 427 11, 359 12, 359 14, 359 11, 4279 11, 4279 11, 4279 12, 725 15, 166 8, 965 16, 9	4, 529 16, 502 2, 698 2, 288 2, 888 4, 554 4, 554 4, 555 4, 556 4, 556 4, 556 4, 556 4, 556 4, 556 4, 556 4, 556 4, 556 4, 556 4, 556 4, 556 4, 55	310 123 35 74 57 57 52 23 64 1859 138 200 7 7 28 207 7 28 207 207 36 51 10	1, 337 2600 2778 1378 8711 1000 2214 422 7700 6117 3226 6127 3236 1800 1955 5244 4755 3339 1,004 475 3339 69 69	500 863 201 440 295 64 64 265 212 23 250 23 250 211 64 164 188 559 211 148 206 559 63 226 63 226	$\begin{array}{c} 337\\ 8,894\\ 1,655\\ 1,931\\ 1,068\\ 2,296\\ 2,583\\ 2,244\\ 2,517\\ 1,863\\ 2,155\\ 2,119\\ 1,274\\ 1,241\\ 1,241\\ 1,241\\ 1,657\\ 4,617\\ 1,657\\ \end{array}$	116 563 475 282 31 1.5 288 70 20 183 507 38 60 14 340 190 246 87 351 	8, 639 1, 754 1, 754 5, 697 2, 216 5, 2169 1, 754 1, 754 1, 757 5, 317 1, 375 5, 377 5, 377 5, 377 5, 377 5, 377 5, 377 2, 196 4, 376 3, 914 3, 944 3, 944 4, 376 4, 36	890 606 606 6118 2265 651 328 669 864 772 261 516 324 2,048 777 860 300 306 746 151 583 680 14,450 1,122	285, 221 1, 105, 728 472, 400 143, 050 164, 470 225, 605 561, 125, 329, 900 413, 100 319, 085 407, 970 322, 470 505, 795 208, 880 679, 833 179, 525 457, 240 210, 690 202, 695 6, 850, 875 147, 223	323, 977 91, 675 433, 550 139, 520 31, 150 88, 460 97, 700 112, 826 120, 150 186, 940 107, 120 114, 825 130, 240 135, 776 53, 305 298, 040 61, 140 142, 375 38, 880 47, 350 60, 115 2, 140, 960 47, 645	224, 232 59, 625 354, 220 105, 470 18, 525 58, 815 67, 425 85, 015 79, 115 116, 410 83, 600 85, 175 80, 095 90, 710 101, 425 40, 875 208, 417 43, 490 93, 325 36, 580 45, 680 1, 530, 608	12, 186 62, 756 62, 756 62, 756 62, 756 8, 815 7, 285 10, 530 13, 356 22, 065 22, 063 22, 910 34, 757 9, 850 36, 960 9, 581 16, 360 16, 677 5, 263 16, 360 16, 677 5, 263 12, 919 14, 163 14, 1857 8, 891
Pres. 3, Copp. Pres. 4, Ecose 223. Pres. 4, Ecose 223. Pres. 5, Shirkey. Pres. 5, David Shorp. Pres. 7, Walkins. Pres. 7, Walkins. Pres. 14, Westever Pres. 14, Westever Pres. 14, Westever Pres. 14, Westever Pres. 15, Grant. Pres. 20, Sandard. Pres. 21, Walkans. Pres. 22, Millians. Pres. 23, Sandard. Pres. 24, Hulleh. Pres. 24, Bulleh.	239 266) 663 853 1333 2207 1331 2207 2207 2207 2207 2207 2207 2207 220	14, 658 24, 728 24, 728 24, 728 24, 728 24, 728 24, 770 24, 770 24, 577 24, 577 24, 577 24, 577 24, 577 24, 577 24, 577 24, 576 24, 576 24, 774 24, 685 24, 774 24, 774	4, 529 16, 502 2, 698 2, 288 2, 887 3, 505 4, 555 5, 566 4, 555 5, 665 4, 555 5, 665 4, 555 5, 665 4, 555 4, 55	3189 1233 385 386 74 577 5 235 235 240 1385 2007 7 265 265 2007 2007 2007 2007 2007 2007 2007 200	1, 337 360 278 871 100 221 42 770 770 770 770 770 770 770 770 770 77	500 863 201 440 295 64 4208 307 302 250 250 250 250 251 145 259 206 559 206 559 201 145 206 559 201 125 125	337 8,894 8,210 1,783 1,655 1,931 1,000 1,008 2,296 2,583 2,244 2,517 1,883 2,517 1,883 2,2119 1,297 1,1741 1,657 87,193 4,173	116 563 475 282 31 15 38 807 200 200 200 20 20 20 20 20 20 20 20 20	8, 639 1, 754 5, 639 1, 754 5, 097 2, 216 1, 22 2, 296 1, 824 5, 377 8, 311 1, 375 3, 14 3, 248 3, 675 2, 196 2, 144 4, 376 4, 3	890 606 118 226 627 288 651 328 669 864 772 261 506 516 516 516 516 516 516 516 516 516 51	285, 221 1, 105, 728 472, 400 143, 050 225, 605 248, 160 311, 375 329, 900 413, 100 319, 985 407, 970 302, 470 505, 795 208, 880 679, 833 179, 525 457, 285 157, 240 210, 690 292, 095 6, 850, 875	323, 977 91, 675 433, 550 139, 520 31, 150 97, 700 112, 826 120, 150 109, 250 107, 120 114, 825 130, 240 135, 776 53, 305 298, 040 51, 140 53, 305 298, 040 51, 140, 960	224, 232 59, 625 354, 220 105, 470 18, 625 32, 525 32, 525 38, 6015 79, 115 116, 410 83, 600 85, 176 80, 095 90, 710 101, 425 40, 875 208, 417 43, 400 93, 325 208, 417 43, 490 93, 325 208, 680	12, 186 62, 766 635, 077 6, 983 8, 815 27, 285 10, 550 13, 365 22, 062 31, 100 29, 635 22, 910 34, 767 9, 850 36, 960 9, 581 55, 143 16, 360 16, 677 5, 263 12, 919 14, 163 12, 919 14, 163
Pres. 3, Supp. Pres. 4, Ease Hill. Pres. 4, Ease Hill. Pres. 5, Shirky. Pres. 5, David Shop. Pres. 7, Walkins. Pres. 7, Walkins. Pres. 1, Preship Shop. Pres. 14, Westever Pres. 14, Westever Pres. 15, Grant Bay. Pres. 15, Genty. Pres. 15, Genty. Pres. 15, Genty. Pres. 20, Sandard. Pres. 21, Walkams. Pres. 22, McRas. Pres. 23, Sandard. Pres. 24, Balah. Pres. 24, Balah. Pres. 25, Balah. Pres. 24, Balah. Pres. 25, Balah. Pres. 24, Balah. Pres. 24, Balah. Pres. 25, Balah. Pres. 24, Balah. Pres. 24, Balah. Pres. 25, Balah. Pres. 26, Balah. Pres. 27, Walkaman. Pres. 28, Balah.	4739 2660 863 1831 1831 2209 2477 2477 2477 2477 2477 1452 2447 1452 2447 1452 2447 1453 1455 1455 1465 2455 1465 2455 1465 2455	14, 658 24, 728 24, 728 24, 728 24, 728 24, 728 24, 770 24, 770 24, 770 24, 776 24, 776 24, 776 25, 876 24, 714 26, 826 24, 714 24, 714 24, 714 24, 714 24, 714 24, 714 25, 265 24, 714 26, 271 26, 275 26,	4, 529 16, 502 2, 698 2, 289 2, 897 5, 502 4, 555 5, 562 4, 555 5, 662 4, 555 5, 662 4, 555 5, 662 4, 555 5, 662 4, 555 4, 55	3189 123 385 385 74 57 5 23 64 1859 1385 207 7 285 207 207 285 265 51 100 494 111 23 25 8	1, 337 360 278 371 100 2278 871 100 221 42 770 67 326 33 190 190 195 524 19 475 339 190 195 339 1, 457 1, 353 2, 131 824	500 863 201 440 2295 64 2295 453 2295 229 2453 259 211 1454 559 211 1454 559 569 63 226 559 125 559 211 1454 559 569 63 226 125 559 263	337 3,894 3,210 1,783 1,655 1,931 1,000 1,068 2,296 2,254 2,2517 1,865 2,119 1,297 1,241 1,241 1,657 4,173 2,614 1,965 2,486	116 563 475 282 31 15 38 70 20 153 560 14 340 190 246 87 351 	8, 639 1, 754 5, 639 1, 754 5, 097 2, 315 1, 2, 236 1, 22 1, 22 1, 22 1, 3, 22 1, 3, 24 3, 245 3, 247 2, 196 2, 296 2, 317 1, 375 3, 244 3, 245 2, 297 2, 196 2, 197 2, 196 2, 297 2, 197 2, 196 2, 197 2, 483 4, 864 4, 063	890 606 606 6118 226 651 328 669 864 772 261 516 324 2,048 777 860 306 746 151 1583 689 14,450	285, 221 1, 105, 728 472, 400 143, 050 154, 470 225, 605 551, 155 329, 900 319, 685 407, 970 302, 470 302, 470 302, 470 302, 470 302, 470 302, 470 208, 880 679, 833 179, 525 457, 240 210, 690 292, 095 6, 850, 875 147, 223 164, 457	323, 977 91, 675 433, 550 139, 520 31, 150 88, 460 97, 700 112, 825 120, 150 107, 120 114, 825 130, 240 107, 120 114, 825 130, 240 135, 775 53, 305 298, 040 142, 375 298, 040 144, 825 140, 140 145, 375 298, 040 144, 825 140, 140 145, 375 140, 140 145, 375 140, 140 145, 375 140, 375 140, 340 140, 340, 340 140	224, 232 59, 625 354, 220 105, 470 18, 625 55, 815 67, 425 85, 015 79, 115 116, 410 85, 600 85, 176 80, 035 90, 710 101, 425 40, 875 208, 417 43, 490 93, 325 36, 580 45, 680 45, 680 1, 530, 608	12, 186 62, 756 62, 756 635, 077 6, 983 8, 815 27, 285 10, 550 13, 3565 22, 962 33, 100 29, 635 22, 910 34, 757 9, 850 36, 960 9, 581 55, 143 16, 360 16, 677 5, 263 12, 919 14, 153 841, 887 13, 851 30, 428 35, 474
Pres. 4, Stepp. Pres. 4, Bose Hill. Pres. 4, Bose Hill. Pres. 5, Shirley. Pres. 7, Ganta. Pres. 7, Davis Shop. Pres. 8, Planks. Pres. 19, Hart. Pres. 11, Westever. Pres. 12, Green Bay. Pres. 14, Gepperss Head. Pres. 14, Gepperss Head. Pres. 14, Straughus Sciwel- bres. 15, Williams. Pres. 14, Straughus Sciwel- bres. 15, Hiver Falls. Pres. 15, Hiver Falls. Pres. 16, Carolina. Pres. 20, Sauford. Pres. 20, Sauford. Pres. 23, Bulah. Greenshaw County. Pres. 2, Medine. Pres. 2, Budah. Pres. 2, Budah. Pres. 2, Bundah. Pres. 4, Bundlayten and Fres. 2, Bundlayten and Fres. 2, Bundlayten and Fres. 2, Bundlayten and Fres. 2, Fullers Crossroads and Live Onk. Pres. 4, Bundlayten and Fres. 4, Bundlayten and Fres. 5, Fullers Crossroads and Live Onk. Pres. 4, Bundlayten and Fres. 4, Bundlayten and Fres. 4, Bundlayten and Fres. 5, Fullers Crossroads and Live Onk. Pres. 4, Leven and Theba.	239 266) 55 153 153 153 229 247 227 227 227 227 227 227 227 227 227	14, 655 24, 725 25, 726 26, 220 26, 220 27, 427 27, 427 24, 576 25, 576 24, 576 25, 566 26, 367 24, 576 25, 566 26, 367 26, 367 27, 427 26, 367 26, 367 27, 427 26, 367 26, 367 27, 427 26, 367 26, 367 27, 427 26, 367 26, 367 27, 427 27, 427 26, 367 26, 367 27, 427 27, 427 26, 367 27, 427 27, 43	4, 529 16, 508 2, 289 2, 289 2, 289 3, 505 4, 555 5, 645 5, 645 5, 645 4, 555 5, 645 4, 555 5, 645 4, 555 5, 645 4, 555 5, 645 2, 7, 882 4, 555 5, 645 2, 7, 882 2, 7, 852 196, 595 6, 532 19, 570 9, 373 19, 570 11, 657 4, 525 11, 657 11, 657	3189 1233 385 386 57 74 57 75 235 200 7 200 7 200 7 200 7 200 7 200 7 200 7 200 200	1, 337 360 278 871 100 2278 871 100 221 42 47 76 326 33 100 195 524 19 42 33 190 195 524 19 42 33 190 195 524 19 42 33 190 195 524 19 42 33 190 195 524 19 42 33 190 195 524 19 42 33 190 195 524 19 42 52 19 40 195 524 19 42 52 19 19 52 19 19 52 19 19 52 19 19 52 19 19 52 19 19 52 19 19 52 19 19 52 19 19 52 19 19 52 19 19 52 19 19 55 19 19 19 55 19 19 19 55 19 19 19 55 19 19 19 19 19 19 19 19 19 19 19 19 19	500 863 201 440 225 64 483 268 483 268 259 211 164 164 164 125 206 63 226 63 226 125 125 13,066	237 3894 3,210 1,783 210 1,655 1,931 1,655 2,296 2,294 2,2517 1,843 2,119 1,297 1,241 1,241 1,657 4,617 1,657 87,195 87,195 8,14 1,965	116 563 475 282 31 15 38 70 20 153 38 60 14 340 190 246 68 779 7,069 7,069 183 493	8, 639 1, 754 5, 639 2, 160 3, 198 5, 097 2, 216 1, 22 2, 296 1, 22 2, 296 1, 82 2, 296 2, 296 2, 182 1, 377 5, 377 3, 914 3, 245 3, 3, 245 3, 3, 245 3, 3, 245 4, 376 4, 376 2, 196 4, 376 4,	890 606 118 226 651 328 661 328 661 324 261 516 324 2,048 77 261 516 324 2,048 306 746 151 583 680 14,450 1,122 408 3,670	285, 221 1, 195, 728 472, 400 143, 050 154, 470 225, 605 551, 155 329, 900 413, 100 319, 985 407, 970 302, 470 505, 795 208, 880 679, 833 179, 525 457, 266 157, 240 210, 690 292, 095 6, 850, 875 147, 223 164, 457 457, 075	323, 977 91, 675 433, 550 31, 150 31, 150 31, 150 31, 150 139, 520 31, 150 139, 520 31, 150 120, 150 120, 150 107, 120 114, 825 130, 240 135, 776 53, 305 298, 040 51, 140 142, 375 38, 880 47, 350 47, 645 559, 770 164, 270	224, 232 59, 625 354, 220 105, 470 18, 625 32, 525 58, 616 67, 425 85, 015 79, 115 116, 410 16, 410 16, 410 83, 600 85, 175 80, 095 90, 710 101, 425 208, 417 43, 490 93, 325 208, 417 43, 490 93, 325 208, 417 43, 490 83, 688 1, 530, 608	12, 186 62, 756 62, 756 62, 756 62, 756 62, 756 72, 283 10, 530 13, 3565 22, 062 31, 100 29, 635 22, 910 34, 767 9, 850 36, 960 16, 637 5, 143 55, 14355, 143 55, 143, 143, 1
Prec. 3, CPDP. Prec. 4, Ecose Hill. Prec. 4, Ecose Hill. Prec. 5, Shiriey. Prec. 7, Watkins. Prec. 8, Ploraka. Prec. 8, Ploraka. Prec. 10, Hart. Prec. 11, Westwer. Prec. 12, Ecol Level. Prec. 13, Green Bay. Prec. 14, Coppensa Head. Prec. 14, Stranghus School- bouto. Prec. 14, Stranghus School- bouto. Prec. 15, Elicar Falls. Prec. 15, Elicar Falls. Prec. 16, George. Prec. 20, Saulterd. Prec. 20, Saulterd. Prec. 23, Bislash. Corenshaw County. Prec. 23, Bislash. Prec. 24, Stranghyton and Prec. 25, Carolina. Prec. 26, Saulterd. Prec. 28, Bislash. Crenshaw County. Prec. 29, Bislash. Prec. 29, Bislash. Prec. 20, Saulterd. Prec. 20, Saulterd. Prec. 20, Saulterd. Prec. 20, Saulterd. Prec. 20, Saulterd. Prec. 21, Sarles and Columna. Prec. 3, Eucloyton and Prec. 4, Economy State and Remailer Columnation and Prec. 4, Sarles and Prec. 4, Mount Ida and Remailer Prec. 31, Relays and Hart. Prec. 31, Relays and Theint. Prec. 4, Mount Ida and Prec. 31, Bullock and Heat. Prec. 31, Bullock and Heat. Prec. 31, Bullock and Heat. Prec. 31, Bullock and Heat.	4739 2660 863 863 1331 2207 2477 2477 2477 2477 2477 2477 2477	14, 658 24, 728 24, 728 24, 728 24, 270 24, 277 24, 277 24, 277 24, 277 24, 277 24, 277 24, 277 24, 277 25, 576 11, 4279 12, 725 25, 586 24, 714 17, 243 20, 556 24, 714 17, 243 23, 356 24, 714 12, 669 24, 714 12, 265 24, 714 25, 326 24, 714 25, 326 24, 714 32, 326 24, 714 32, 326 24, 724 32, 326 34, 724 34, 724 34	4, 529 16, 502 2, 695 2, 695 2, 695 2, 695 4, 555 5, 664 4, 555 5, 664 5, 775 5, 775 5, 775 5, 776 5, 776 5, 776 5, 776 5, 776 5, 776 5, 776 5, 776 5, 7776 5, 777777777777777777777777777777777777	3189 1233 385 385 74 57 75 233 24 56 26 36 36 36 36 36 36 36 36 36 36 36 36 36	1, 337 360 278 371 100 2278 571 100 221 42 770 67 67 326 67 33 190 524 195 524 195 524 195 2339 195 2339 1, 457 1, 353 2, 131 824 730 466 646 1, 054 1, 054	500 863 201 440 2295 64 2295 453 259 250 250 250 259 211 1454 1554 206 559 63 226 559 215 125 637 2,234 263 509 1,497 530 322 449 349 349 493	337 3,894 3,210 1,783 1,951 1,900 1,006 2,296 2,244 2,517 1,893 2,109 1,006 2,294 2,2517 1,893 1,005 2,254 2,119 1,297 1,241 1,055 2,119 1,297 1,241 1,655 4,173 2,614 1,965 2,486 3,281 2,363 4,296 3,667 1,965 1,965 1,965 2,486 3,281 2,363 4,296 1,965 2,486 3,281 2,363 4,296 1,965 2,486 3,281 2,363 4,296 1,965 2,486 3,281 2,363 4,296 1,965 2,486 3,281 2,363 4,296 1,965 2,486 3,281 2,363 4,296 1,965 2,486 3,281 2,363 4,296 1,965 2,486 3,281 2,363 4,296 1,965 2,486 3,281 2,363 4,296 1,965 2,486 3,281 2,363 4,296 1,965 2,486 3,281 2,363 4,296 1,965 2,486 3,286 1,965 2,465 1,965 2,486 3,286 1,965 2,465 1,965 2,465 1,965 2,465 1,965 2,465 1,965 2,466 1,965 2,466 1,965 2,466 1,965 2,466 1,965 2,466 1,965 2,486 3,281 2,363 4,296 1,965 2,486 3,281 2,363 4,296 1,965 2,486 3,281 2,363 4,296 1,965 2,486 3,286 1,965 2,486 3,286 1,965 1,9	116 563 475 282 31 15 38 60 163 50 163 38 60 14 340 190 246 87 351 	8, 639 1, 754 1, 754 5, 097 2, 216 5, 097 2, 215 5, 377 2, 182 1, 375 5, 377 2, 196 3, 245 3, 374 3, 344 3, 344 3, 344 3, 344 4, 376 3, 364 4, 376 3, 378 3, 335 4, 335	890 606 606 6118 226 651 328 669 864 772 201 516 324 2,048 777 860 306 746 151 583 680 14,450 1,122 408 8,670 239 215 443 605	285, 221 1, 195, 728 472, 400 143, 050 154, 470 225, 605 551, 155 329, 900 319, 685 407, 970 302, 470 302, 470 303, 470 304, 470 405, 795 405, 795 405	323, 977 91, 675 433, 550 139, 520 31, 150 88, 460 97, 700 112, 825 120, 150 107, 120 114, 825 130, 240 107, 120 114, 825 130, 240 135, 775 53, 305 298, 040 142, 375 38, 880 47, 350 60, 115 2, 140, 960 47, 645 59, 770 164, 270 142, 850 177, 615 397, 605 166, 145	224, 232 59, 625 354, 220 105, 470 18, 525 55, 815 67, 425 85, 015 79, 115 16, 410 85, 176 80, 095 90, 710 101, 425 40, 875 208, 417 43, 490 93, 325 208, 417 43, 490 93, 325 36, 580 45, 680 1, 530, 608 34, 425 45, 905 129, 155 98, 615 127, 550 274, 255 112, 818	12, 186 62, 756 62, 756 62, 756 62, 756 62, 756 72, 285 72, 285 75, 28
Prec. 3, Copp. Prec. 4, Ecose Hill. Prec. 4, Ecose Hill. Prec. 5, Shiriey. Prec. 7, Watkins. Prec. 7, Watkins. Prec. 8, Floraka. Prec. 19, Hart. Prec. 19, Hart. Prec. 10, Green Bay. Prec. 11, Green Bay. Prec. 12, Green Bay. Prec. 13, Strangbas School- bouto. Prec. 13, Strangbas School- bouto. Prec. 13, Bitson Fails. Prec. 13, Bitson Fails. Prec. 23, Sanford A. Prec. 23, Sanford Prec. Prec. 23, Sanford Prec. Prec. 24, Carolina. Prec. 25, Sanford Prec. Prec. 26, Sanford Prec. Prec. 28, Sanford Prec. Prec. 29, Sanford Prec. Prec. 29, Sanford Prec. Prec. 20, Sanford Prec. Prec. 20, Sanford Prec. Prec. 20, Sanford Prec. Prec. 20, Sanford Prec. Prec. 21, Sanford Columna. Prec. 22, Methage. Prec. 21, Sanford Columna. Prec. 22, Sanford Columna. Prec. 23, Sanford Columna. Prec. 24, Sanford Columna. Prec. 24, Sanford Columna. Prec. 25, Sanford Columna. Prec	239 266) 55 133 167 133 229 247 227 227 227 227 227 227 227 227 227	14, 658 24, 728 24, 728 16, 671 6, 2205 11, 369 9, 522 7, 427 12, 576 14, 576 14, 576 14, 576 14, 576 15, 566 15, 566 15, 566 15, 566 13, 671 12, 665 24, 714 17, 543 22, 336 24, 788 21, 423 21, 788 21, 7	4, 529 16, 502 2, 695 2, 695 2, 695 2, 695 4, 555 5, 664 4, 555 5, 664 4, 555 5, 664 4, 555 5, 664 4, 555 5, 662 4, 555 4, 555 4, 555 4, 555 4, 555 2, 7, 652 4, 555 4, 555 4, 555 2, 7, 652 4, 555 2, 7, 652 4, 555 2, 7, 652 4, 555 2, 7, 652 2, 7, 7, 7, 7, 7, 7, 7, 7, 7, 7, 7, 7, 7,	3189 123 385 386 74 75 251 64 1889 1385 200 7 7 28 200 7 7 28 200 7 7 28 200 7 7 28 200 7 7 28 200 7 7 28 200 7 7 28 200 7 7 28 200 7 7 28 200 7 7 20 20 20 20 20 20 20 20 20 20 20 20 20	1, 337 360 278 371 328 871 100 2278 42 770 670 670 328 571 42 770 675 339 195 524 195 339 1, 067 195 339 1, 057 1, 353 2, 131 824 730 405 445 1, 051 2, 227 2, 131	500 863 201 2295 64 2295 64 2295 2295 229 229 229 229 229 229 229 2	237 3894 3,210 1,733 2,200 1,065 2,296 2,2517 1,865 2,155 2,119 1,297 1,241 2,657 2,155 2,119 1,297 1,241 1,657 87,193 4,173 2,614 1,965 2,486 2,486 2,486 2,171 2,363 4,201 1,950 2,389	116 563 475 282 31 15 38 70 20 153 38 60 00 14 340 190 246 87 351 79 7,069 199 183 493 101 302 809 224 101 302 809 224 1,687 20	8, 639 1, 754 4, 639 1, 754 1, 754 1, 754 1, 754 1, 757 2, 236 1, 152 1, 154 1,	890 606 606 627 627 288 651 328 669 864 772 261 516 516 516 324 2,048 777 860 306 746 151 151 583 883 680 14,450 239 215 443 667 207 1,122 408 8,670 239 215 443 406	285, 221 1, 105, 728 472, 400 143, 050 164, 470 225, 605 551, 155 555, 155 467, 970 392, 470 392, 470 392, 470 392, 470 205, 880 679, 833 179, 525 467, 833 179, 525 467, 833 179, 525 467, 260 202, 095 6, 850, 875 147, 223 164, 457 457, 075 480, 609 663, 095 1, 237, 220 671, 850 833, 430 439, 908 470, 728 328, 590 273, 975	323, 977 91, 675 433, 550 134, 520 31, 150 97, 700 112, 826 120, 150 186, 940 107, 120 114, 825 130, 240 107, 120 114, 825 130, 240 135, 775 53, 305 298, 040 142, 375 388, 040 142, 375 38, 360 41, 140 142, 375 38, 860 47, 645 59, 770 164, 270 142, 850 177, 615 397, 695 166, 145 66, 700 157, 310	224, 232 59, 625 354, 220 105, 470 18, 625 32, 525 58, 615 67, 425 86, 015 79, 115 116, 410 83, 600 85, 176 80, 095 90, 710 101, 425 208, 417 43, 800 93, 325 208, 417 43, 400 45, 680 1, 530, 608 34, 425 45, 680 129, 155 98, 615 127, 550 99, 840 90, 840 120, 770	12, 186 62, 756 62, 756 62, 756 62, 756 62, 756 72, 285 10, 530 13, 355 22, 062 31, 100 29, 635 22, 910 34, 757 9, 850 36, 960 9, 581 35, 360 9, 581 36, 360 16, 360 1
Prec. 3, 1995. Prec. 4, Ecose Hill. Prec. 4, Ecose Hill. Prec. 5, Shiriey. Prec. 7, Watkina. Prec. 7, Watkina. Prec. 8, Floraka. Prec. 10, Hart. Prec. 11, Westever Prec. 12, Eed Leved. Prec. 13, Green Bay. Prec. 14, Straughns School- bouts. Prec. 13, Straughns School- bouts. Prec. 14, Straughns School- bouts. Prec. 15, Baiser Falls. Prec. 23, Sauford A. Prec. 23, Sauford A. Prec. 24, Straughns School- bouts. Prec. 25, Sauford A. Prec. 26, Sauford A. Prec. 27, Sauford A. Prec. 28, Sauford A. Prec. 29, Sauford A. Prec. 29, Sauford A. Prec. 20, Sauford A. Prec. 21, Saufest and Columna. Prec. 22, Mediae. Prec. 23, Bolish. Creation County. Prec. 24, Saufest and Columna. Prec. 25, Sauford The Prec. 26, Sauford County. Prec. 27, Baiser Crosswoods and Live Cut. Prec. 7, Dorman and Videthe. Prec. 4, Kanya and The Prec. 1, Reinwaged Prec. 1, Bullowk and Hest. Prec. 14, Savailaeanod Highland Breats.	4799 2660 2661 2671 1831 2299 2277 2777 2777 2777 2777 2777 2777 2777 2777 2777 2777 2777 2777 27777 2777 2777 2777 2777 2777 2777 2777 2777 2777 2777	14, 658 24, 728 24, 728 24, 228 24, 228 24, 228 24, 277 24, 277 24, 377 24, 377 24, 377 24, 377 24, 377 25, 725 28, 861 4, 376 14, 377 26, 367 15, 655 16, 367 16, 367 16, 367 17, 423 26, 365 18, 463 201, 564 13, 677 12, 665 24, 714 17, 243 23, 356 24, 714 17, 253 23, 356 24, 355 24, 355 35, 355 24, 355 35,	4, 529 16, 502 2, 695 2, 695 2, 695 2, 695 4, 555 5, 664 4, 555 5, 664 5, 775 5, 775 5, 775 5, 776 5, 776 5, 776 5, 776 5, 776 5, 776 5, 776 5, 776 5, 7776 5, 777777777777777777777777777777777777	3189 1233 385 385 74 57 75 233 24 56 26 36 36 36 36 36 36 36 36 36 36 36 36 36	1, 337 360 278 371 100 2278 571 100 221 42 770 67 67 326 67 33 190 524 195 524 195 524 195 2339 195 2339 1, 457 1, 353 2, 131 824 730 466 646 1, 054 1, 054	500 863 201 295 64 208 208 208 208 208 208 208 208 208 208	337 3,894 3,210 1,733 2,200 1,068 2,296 2,244 2,517 1,901 1,008 2,244 2,517 1,893 2,119 1,297 1,174 1,241 2,517 1,657 87,193 4,173 2,648 4,173 2,363 4,251 1,966 2,369 1,816 1,958 1,9	116 563 475 282 31 15 38 80 70 20 153 807 38 80 14 340 190 246 87 351 190 199 183 493 101 302 809 214 1,687 29 1,463	8, 639 1, 754 1, 754 1, 754 1, 754 1, 754 1, 754 1, 987 2, 235 5, 377 2, 235 5, 377 2, 235 5, 377 2, 315 5, 377 5, 378 5, 325 5, 928 5, 928	890 606 606 6118 2265 651 328 661 328 669 669 864 772 261 516 324 2,048 777 8600 306 746 151 583 680 14,450 1,122 408 8,670 239 215 442 6067 207 671 232 442 6067 207 671 232 442 6067 207 671 232 442 6067 207 671 232 240 607 240 607 240 607 240 607 240 240 607 240 740 151 240 240 740 151 240 240 740 240 740 240 740 240 740 240 740 740 740 740 740 740 740 740 740 7	285, 221 1, 105, 728 472, 400 143, 050 164, 470 225, 605 541, 155 329, 900 413, 105 505, 795 208, 880 679, 833 179, 525 467, 970 302, 470 210, 690 292, 695 6, 850, 875 147, 223 164, 457 457, 075 480, 609 603, 095 1, 237, 220 671, 850 883, 430 439, 908 470, 728 328, 590	323, 977 91, 675 433, 550 134, 520 31, 150 97, 700 112, 826 120, 150 186, 940 107, 120 114, 825 130, 240 107, 120 114, 825 130, 240 135, 775 55, 305 298, 040 142, 375 38, 875 38, 875 47, 360 47, 360 47, 360 47, 645 59, 770 164, 270 142, 850 177, 615 397, 695 166, 790 157, 810 149, 275 184, 485 88, 325 128, 625	224, 232 59, 625 354, 220 105, 470 18, 525 58, 815 67, 426 85, 015 79, 115 116, 410 83, 600 85, 176 80, 095 90, 710 101, 425 40, 875 208, 417 43, 400 43, 325 208, 417 43, 400 43, 325 209, 840 120, 770 85, 675 67, 250 102, 990	12, 186 62, 756 635, 077 6, 983 8, 815 27, 285 21, 550 13, 3565 22, 062 31, 100 29, 633 22, 910 24, 757 9, 850 36, 960 15, 677 6, 263 12, 910 14, 153 8, 891 13, 861 30, 428 35, 474 35, 474 36, 233 37, 191 15, 446 24, 197 19, 829 21, 162
Prec. 3, Copp. Prec. 4, Ecose Hill. Prec. 4, Ecose Hill. Prec. 5, Shiriey. Prec. 7, Watkins. Prec. 7, Watkins. Prec. 8, Floraka. Prec. 19, Hart. Prec. 19, Hart. Prec. 10, Green Bay. Prec. 11, Green Bay. Prec. 12, Green Bay. Prec. 13, Strangbas School- bouto. Prec. 13, Strangbas School- bouto. Prec. 13, Bitson Fails. Prec. 13, Bitson Fails. Prec. 23, Sanford A. Prec. 23, Sanford Prec. Prec. 23, Sanford Prec. Prec. 24, Carolina. Prec. 25, Sanford Prec. Prec. 26, Sanford Prec. Prec. 28, Sanford Prec. Prec. 29, Sanford Prec. Prec. 29, Sanford Prec. Prec. 20, Sanford Prec. Prec. 20, Sanford Prec. Prec. 20, Sanford Prec. Prec. 20, Sanford Prec. Prec. 21, Sanford Columna. Prec. 22, Methage. Prec. 21, Sanford Columna. Prec. 22, Sanford Columna. Prec. 23, Sanford Columna. Prec. 24, Sanford Columna. Prec. 24, Sanford Columna. Prec. 25, Sanford Columna. Prec	2399 2600 651 2577 1931 2299 2277 2273 2477 2477 2477 2477 2477 2477	14, 658 24, 728 24, 728 24, 728 24, 728 24, 729 24, 770 24, 5776 24, 5776 24, 5776 24, 5776 24, 5764 27, 427 25, 586 24, 714 17, 243 24, 714 17, 243 24, 3766 24, 714 17, 725 24, 3766 24, 3764 25, 366 26, 3671 12, 6695 24, 714 17, 243 21, 386 24, 714 17, 725 14, 356 15, 864	4, 529 16, 502 2, 695 2, 695 2, 695 2, 695 4, 505 4, 50	3189 1233 385 385 385 74 857 75 235 207 70 385 207 70 385 207 207 207 207 207 200 200 87 300 200 87 35	1, 337 360 278 371 328 871 100 2278 42 770 670 670 328 571 42 770 670 328 100 221 140 323 195 524 19 475 3239 1, 054 475 1, 457 1, 457 1, 457 1, 457 1, 457 2, 131 824 406 646 1, 054 1, 054 1, 054 495 3, 376	500 863 201 2295 64 2295 64 2295 2295 229 229 229 229 229 229 229 2	237 3894 3,210 1,733 2,200 1,065 2,296 2,2517 1,865 2,155 2,119 1,297 1,241 2,657 2,155 2,119 1,297 1,241 1,657 87,193 4,173 2,614 1,965 2,486 2,486 2,486 2,171 2,363 4,201 1,950 2,389	116 563 475 282 31 15 38 70 20 153 38 60 00 14 340 190 246 87 351 79 7,069 199 183 493 101 302 809 224 101 302 809 224 1,687 20	8, 639 1, 754 4, 639 3, 108 4, 097 2, 235 5, 152 1, 154 1,	890 606 606 627 627 288 651 328 669 864 772 261 516 516 516 324 2,048 777 860 306 746 151 151 583 883 680 14,450 239 215 443 667 207 1,122 408 8,670 239 215 443 406	285, 221 1, 105, 728 472, 400 143, 050 154, 470 225, 605 551, 155 329, 900 413, 100 319, 985 407, 970 392, 470 505, 795 208, 880 679, 833 179, 525 457, 265 157, 240 210, 690 292, 095 6 , 850, 875 1 47, 223 164, 457 457, 075 480, 609 603, 095 1 , 327, 220 671, 850 833, 430 439, 908 470, 728 832, 590 273, 975 288, 910 681, 155	323, 977 91, 675 433, 550 134, 520 31, 150 97, 700 112, 826 120, 150 107, 120, 120 107, 120 100, 120	224, 232 59, 625 354, 220 105, 470 18, 525 52, 525 53, 816 67, 425 85, 015 79, 115 116, 410 83, 600 85, 175 80, 095 90, 710 101, 425 40, 875 208, 417 43, 490 33, 325 20, 795 36, 580 45, 680 1, 530, 608 34, 425 46, 905 129, 155 98, 615 127, 550 274, 255 112, 818 35, 770 99, 840 120, 770 85, 675 67, 250	12, 186 (2, 786 (2, 786 (2, 786 (2, 786 (2, 786 (2, 786 (2, 786 (2, 980 (2, 980 (3, 757 (9, 880 (3, 757 (9, 880 (1, 188 (1, 188) (1, 188 (1, 188) (1, 188 (1, 188) (1, 188) (

NUMBER OF FARMS, FARM ACREAGE, AND SPECIFIED FARM VALUES, BY COUNTIES AND MINOR CIVIL DIVISIONS: 1930—Continued

		1									1			
	Num-	ALL LA	ND IN FA	RMS, AP	RIL 1, 19	30, CLASSI	FIED ACCO	DRDING	O USE IN	1929	SPECIFIEI	FARM VAL	UES, APRIL	1, 1930
COUNTY AND MINOR CIVIL DIVISION	ber of farms April 1, 1930	All lanđ in farms	Crops har-	op land Crop failure	Idle or	Pa Plow- able	Wood- land	All other	Wood- land not used for pasture	All other land in farms	Farm land and buildings	All farm buildings	Farmers' dwellings	Farm imple- ments and ma- chinery
ŕ		(acres)	vested (acres)	(acres)	(acres)	(acres)	(acres)	(acres)	(acres)	(acres)	(dollars)	(dollars)	(dollars)	(dollars)
Cullman County	7,060	\$70, 387	160, 701	2, 932	13, 458	20, 813	28, 632	8, 083	121, 700	14, 068	13, 127, 800	4, 665, 130	3, 143, 379	993, 330
Prec. 1, Cullman Prec. 2, Good Hope Prec. 3, Hanceville Prec. 4, Garden City Prec. 5, Stouts Mountain Prec. 6, Country Prec. 7, Arkadelphia Prec. 9, Cold Spring Prec. 10, Bremen Prec. 10, Bremen Prec. 11, Trimble Prec. 12, Crane Hill Prec. 13, Adams Prec. 14, Logan Prec. 15, Jones Chapel Prec. 16, Willow Spring Prec. 19, Kings Prec. 20, Balleyton Prec. 21, Joppa (Findley) Prec. 24, Walter Prec. 25, Berlin Prec. 26, Brushy Pond Prec. 27, Waltie City	637 177 315 85 54 185 177 70 115 164 241 239 273 204 306 205 306 205 3306 205 3306 205 273 373 366 205 205 205 205 205 205 205 205	$\begin{array}{c} 29,174\\ 11,304\\ 11,728\\ 6,026\\ 3,941\\ 12,918\\ 11,770\\ 6,442\\ 7,343\\ 10,376\\ 16,831\\ 21,763\\ 13,008\\ 13,035\\ 19,038\\ 13,008\\ 13,008\\ 13,035\\ 19,038\\ 13,035\\ 19,038\\ 13,035\\ 14,669\\ 13,088\\ 17,733\\ 21,223\\ 10,088\\ 17,733\\ 21,223\\ 10,088\\ 17,733\\ 21,028\\ 10,088\\ 17,733\\ 21,028\\ 10,088\\ 17,733\\ 21,028\\ 10,088\\ 17,733\\ 21,028\\ 10,088\\ 10,733\\ 21,028\\ 10,088\\ 10,733\\ 21,088\\ 10,088\\ 10,733\\ 21,088\\ 10,$	$\begin{array}{c} 12, 831\\ 4, 034\\ 6, 404\\ 2, 116\\ 1, 377\\ 5, 343\\ 3, 681\\ 1, 429\\ 2, 678\\ 3, 114\\ 4, 709\\ 4, 7087\\ 2, 576\\ 10, 992\\ 8, 418\\ 6, 551\\ 10, 992\\ 8, 418\\ 10, 790\\ 6, 938\\ 6, 557\\ 3, 7599\\ 4, 997\\ 3, 505\\ 2, 359\\ 4, 997\\ 5, 505\\ 5, 502\\ 5$	47 45 91 116 547 835 86 43 43 17 94 19 25 17 209 51 298 39 55 15 97 222 22 27 77 72 203 51 203 39 78 15 97 22 22 22 23 77 77 77 77 209 25 77 77 78 36 77 78 30 59 70 19 19 19 19 19 19 19 19 19 19 19 19 19	$\begin{matrix} 1, 327\\ 903\\ 17\\ 459\\ 92\\ 939\\ 332\\ 235\\ 783\\ 1, 577\\ 743\\ 527\\ 743\\ 527\\ 743\\ 527\\ 743\\ 527\\ 743\\ 527\\ 743\\ 527\\ 743\\ 527\\ 743\\ 527\\ 743\\ 527\\ 743\\ 527\\ 743\\ 527\\ 743\\ 527\\ 743\\ 527\\ 743\\ 527\\ 743\\ 527\\ 743\\ 527\\ 743\\ 743\\ 743\\ 743\\ 743\\ 743\\ 744\\ 744$	$\begin{matrix} 1,758\\977\\853\\100\\201\\654\\650\\218\\251\\437\\785\\2,364\\855\\2,364\\818\\841\\315\\1,038\\841\\1,445\\814\\141\\1,233\\1151\\161\\315\\234\\234\\8149\\955\\849\\955\end{matrix}$	3, 168 114 509 518 506 606 606 606 707 1, 215 887 1, 215 887 1, 215 887 1, 215 887 1, 215 887 1, 215 860 606 609 1, 571 1, 429 1, 570 609 4312 609 4312 609 4312	429 40 267 52 529 529 529 529 529 529 74 40 40 0 17 434 512 377 464 160 471 517 3152 637 1255 637 1255 637 585	$\begin{array}{c} 7.064\\ 4.203\\ 2.918\\ 2.247\\ 1,503\\ 4.630\\ 4.552\\ 3.207\\ 4.552\\ 3.207\\ 4.825\\ 12.035\\ 3.207\\ 4.825\\ 12.035\\ 3.5268\\ 6.639\\ 2.837\\ 8.5263\\ 3.652\\ 3.870\\ 4.606\\ 6.291\\ 1.562\\ 3.672\\ 3.470\\ 2.598\\ 2.194\end{array}$	2, 550 898 577 117 185 216 216 259 559 1, 297 370 873 807 873 807 873 803 803 803 803 803 803 803 803 803 80	$\begin{array}{c} 1,788,505\\ 315,544\\ 501,625\\ 3182,100\\ 89,700\\ 96,875\\ 128,039\\ 96,876\\ 128,039\\ 151,954\\ 318,825\\ 456,616\\ 419,872\\ 275,180\\ 380,735\\ 132,105\\ 848,805\\ 569,390\\ 766,465\\ 511,865\\ 549,825\\ 969,390\\ 766,465\\ 511,865\\ 549,825\\ 969,390\\ 756,450\\ 575,650\\ 417,175\\ 300,545\\ 155,500\\ 444,150\\ 700,875\\ 700,8$	$\begin{array}{c} 670, 159\\ 116, 715\\ 188, 855\\ 48, 650\\ 23, 400\\ 99, 550\\ 99, 550\\ 064, 265\\ 21, 840\\ 47, 189\\ 66, 511\\ 124, 605\\ 122, 225\\ 126, 650\\ 159, 850\\ 126, 650\\ 126, 650\\ 126, 650\\ 126, 650\\ 126, 8$	467, 817 83, 718 133, 718 32, 7555 17, 850 42, 3500 133, 187 46, 315 105, 250 105, 250 105, 250 105, 760 124, 630 124, 630 127, 325 149, 745 125, 050 124, 630 127, 325 149, 745 125, 050 133, 255 149, 745 137, 353	$\begin{array}{c} 105,037\\ 22,485\\ 335,503\\ 8,710\\ 7,405\\ 17,505\\ 17,505\\ 19,842\\ 6,610\\ 13,385\\ 16,399\\ 23,340\\ 13,385\\ 16,399\\ 23,340\\ 13,385\\ 16,399\\ 23,340\\ 13,385\\ 16,399\\ 23,340\\ 13,385\\ 25,585\\ 29,775\\ 22,585\\ 29,775\\ 22,585\\ 23,775\\ 24,588\\ 66,788\\ $
Dale County		272, 850	117, 938	1, 244	13, 884	12, 665	33, 287	6, 098	74,805	12, 929	6, 327, 682	1, 674, 434	1, 220, 648	295, 828
Prec. 1, Ozark Prec. 2, Westville Prec. 3, Daloville Prec. 4, Newton Prec. 6, Arguta Prec. 7, Rocky Head Prec. 9, Echo Prec. 9, Echo Prec. 10, Clopton Prec. 11, Skipperville Prec. 12, Barnes Cross Roads. Prec. 14, Ewell	206 126 536 198 92 264 190 345 240 92 185 212 110 110	23,899 13,473 44,675 16,663 9,303 15,189 19,410 24,079 26,705 20,705 211,050 20,326 22,395 11,373 14,410	$\begin{array}{c} 8,306\\ 4,143\\ 23,770\\ 8,079\\ 3,390\\ 10,920\\ 6,748\\ 15,801\\ 9,369\\ 4,031\\ 7,215\\ 7,633\\ 3,906\\ 4,627\\ \end{array}$	$\begin{array}{r} 17\\ 27\\ 507\\ 71\\ 24\\ 128\\ 13\\ 154\\ 16\\ 2\\ 18\\ 18\\ 18\\ 249\\ \end{array}$	$\begin{array}{c} 2,955\\ 347\\ 2,290\\ 1,152\\ 374\\ 20\\ 536\\ 178\\ 2,063\\ 450\\ 626\\ 1,501\\ 287\\ 1,105 \end{array}$	$\begin{array}{c} 3,056\\665\\2,556\\1,015\\172\\300\\903\\248\\1,324\\282\\252\\252\\1,047\\441\\404\end{array}$	4, 629 2, 511 5, 657 2, 112 757 1, 265 1, 809 1, 790 3, 486 1, 107 2, 097 2, 248 1, 441 2, 378	712 185 827 396 364 373 500 410 246 1,031 593 293 168	$\begin{array}{c} 3,462\\ 4,490\\ 7,181\\ 3,588\\ 3,123\\ 2,114\\ 5,729\\ 4,933\\ 9,529\\ 5,117\\ 7,683\\ 7,913\\ 4,857\\ 5,089\end{array}$	$\begin{array}{r} 762\\ 1,105\\ 1,887\\ 150\\ 1,099\\ 197\\ 3,060\\ 706\\ 534\\ 47\\ 1,420\\ 1,442\\ 130\\ 390\\ \end{array}$	$\begin{array}{r} 432,740\\ 218,255\\ 1,069,902\\ 434,800\\ 143,095\\ 712,045\\ 330,525\\ 1,476,490\\ 429,890\\ 130,655\\ 215,130\\ 327,455\\ 138,125\\ 268,575\end{array}$	$\begin{array}{c} 150, 695\\ 77, 625\\ 256, 041\\ 122, 943\\ 61, 585\\ 140, 665\\ 109, 685\\ 336, 600\\ 112, 805\\ 34, 950\\ 36, 830\\ 107, 550\\ 38, 500\\ 50, 960\\ \end{array}$	$\begin{array}{c} 111, 050\\ 62, 600\\ 188, 693\\ 93, 490\\ 34, 250\\ 90, 700\\ 90, 700\\ 90, 700\\ 81, 310\\ 25, 135\\ 76, 005\\ 20, 075\\ 35, 810\\ \end{array}$	$\begin{array}{c} 24,079\\ 28,515\\ 35,473\\ 20,889\\ 7,630\\ 21,400\\ 23,335\\ 55,328\\ 28,981\\ 5,740\\ 9,540\\ 9,540\\ 17,486\\ 7,305\\ 10,127\\ \end{array}$
Dallas County	7,096	343, 730	178, 653	1, 935	16, 321	41, 369	89, 635	18, 308	22, 980	24, 529	8, 995, 291	2, 943, 360	2, 210, 940	690, 625
Prec. 1, Plantersville Prec. 2, Summerfield Prec. 3, Woodlawn Prec. 4, Valley Creek Prec. 6, Dublin Prec. 7, Martins Prec. 8, Orrville Prec. 9, Lexington Prec. 9, Lexington Prec. 10, Rivor Prec. 10, Rivor Prec. 12, Oldtown Prec. 13, Pleasant Hill Prec. 14, Richmond Prec. 14, Richmond Prec. 15, Portland Prec. 20, Burnsville Prec. 20, Burnsville Prec. 23, Union Prec. 24, Richmond Prec. 29, Burnsville Prec. 29, Marlon Junction Prec. 20, Browns Prec. 31, Smyly Prec. 33, Carlowville Prec. 34, Boykins Prec. 35, Mitchells Prec. 36, Mitchells Prec. 36	412 390 620 348 424 213 277 325 325 232 252 166	$\begin{array}{c} 8,026\\ 9,909\\ 16,985\\ 0,404\\ 6,869\\ 4,418\\ 11,907\\ 11,3654\\ 18,110\\ 13,628\\ 14,920\\ 18,754\\ 18,110\\ 13,628\\ 14,920\\ 18,754\\ 13,628\\ 14,920\\ 14,853\\ 14,920\\ 14,853\\ 11,213\\ 14,213\\ 11,213\\ 11,215\\ 5,885\\ 9,206\\ 11,286\\ 5,673\\ 15,625\\ 242\\ \end{array}$	$\begin{array}{c} 3,003\\ 3,809\\ 4,902\\ 5,302\\ 1,212\\ 6,115\\ 9,905\\ 13,315\\ 9,905\\ 13,315\\ 9,905\\ 13,315\\ 3,916\\ 8,204\\ 8,014\\ 6,725\\ 5,408\\ 6,657\\ 5,408\\ 6,6821\\ 1,565\\ 5,408\\ 6,6821\\ 1,565\\ 1,2,747\\ 2,801\\ 1,565\\ 1,2,747\\ 2,801\\ 1,565\\ 1,56\\ 1,$	87 69 374 61 19 374 61 6 6 	$\begin{array}{c} 535\\ 815\\ 815\\ 1, 252\\ 146\\ 601\\ 243\\ 1, 062\\ 47\\ 1, 253\\ 1, 253\\ 1, 253\\ 1, 253\\ 1, 253\\ 1, 253\\ 1, 253\\ 1, 362\\ 170\\ 418\\ 235\\ 540\\ 1170\\ 418\\ 235\\ 1, 049\\ 900\\ 144\\ 525\\ 523\\ 3314\\ 960\\ 6\\ 6\end{array}$	$\begin{array}{c} 272\\ 318\\ 1,473\\ 1,008\\ 1,449\\ 1,475\\ 2,3185\\ 5,231\\ 261\\ 293\\ 352\\ 1,163\\ 352\\ 1,261\\ 2,590\\ 2,423\\ 1,030\\ 2,590\\ 2,423\\ 1,030\\ 2,590\\ 2,423\\ 1,044\\ 1,040\\ 2,107\\ 537\\ 3002\\ 1,74\\ 80\\ 2,121\\ 80\\ \end{array}$	$1,852\\829\\1,663\\1,667\\257\\203\\1,926\\1,645\\257\\203\\195\\2,262\\2,262\\2,262\\2,262\\2,262\\2,263\\2,263\\2,263\\443\\443\\2,189\\30\\2,559\\303\\443\\443\\443\\443\\443\\443\\443\\443\\443$	$\begin{array}{c} 20\\ 142\\ 2\\ 348\\ 2500\\ 776\\ 334\\ 1,096\\ 302\\ 117\\ 178\\ 706\\ 302\\ 141\\ 691\\ 1,549\\ 697\\ 7\\ 57\\ 7\\ 706\\ 991\\ 1,704\\ 14\\ 18\\ 102\\ 20\\ 20\\ 25\\ 18\\ 127\\ 934\\ 4,485\\ 2,845\\ 2,845\\ 451\\ \end{array}$	$\begin{array}{c} 2, 130\\ 1, 069\\ 2, 068\\ 447\\ 178\\ 892\\ 642\\ 264\\ 42, 526\\ 368\\ 147\\ 1, 060\\ 124\\ 2, 527\\ 147\\ 64\\ 205\\ 751\\ 415\\ 775\\ 415\\ 775\\ 64\\ 207\\ 2, 770\\ 1, 224\\ 290\\ 1, 371\\ \end{array}$	127 2,918 4,800 202 187 17 401 1,293 365 528 29 2,193 365 528 29 2,193 366 528 299 2,508 299 2,508 299 2,508 299 2,508 204 202 146 62 202 202 187 17 202 193 365 528 299 2,918 202 202 187 202 187 17 202 202 187 202 202 202 202 202 187 202 202 202 202 202 202 202 202 202 20	$\begin{array}{r} 187, 980\\ 183, 405\\ 225, 811\\ 392, 050\\ 166, 705\\ 44, 320\\ 234, 025\\ 338, 945\\ 458, 115\\ 479, 377\\ 403, 380\\ 372, 329\\ 429, 535\\ 226, 295\\ 123, 085\\ 226, 295\\ 123, 085\\ 226, 295\\ 123, 085\\ 226, 9310\\ 338, 036\\ 429, 635\\ 526, 682\\ 226, 682\\ 526, 682\\$	$\begin{array}{c} 78,305\\ 69,225\\ 81,370\\ 103,565\\ 45,945\\ 18,800\\ 71,295\\ 163,845\\ 202,990\\ 137,957\\ 168,915\\ 118,430\\ 124,430\\ 124,130\\ 12$	$\begin{array}{c} 57,855\\ 48,005\\ 48,005\\ 54,950\\ 82,975\\ 133,940\\ 14,800\\ 82,575\\ 134,700\\ 82,575\\ 134,700\\ 83,720\\ 110,602\\ 116,802\\ 10,602\\ 110,602\\ 110,602\\ $	$\begin{array}{c} 14,067\\ 14,071\\ 13,360\\ 18,507\\ 10,229\\ 7,525\\ 21,788\\ 14,085\\ 62,091\\ 51,891\\ 41,508\\ 85,748\\ 12,867\\ 14,860\\ 10,539\\ 22,778\\ 54,347\\ 54,219\\ 14,750\\ 46,768\\ 17,298\\ 33,489\\ 5,730\\ 9,896\\ 8,197\\ 4,852\\ 47,430\\ 6,745\\ \end{array}$
De Kalb County	6, 586	376, 406	163, 180	1, 448	15, 634	17, 122	40, 831	6, 982	118,452	17,757	13, 511, 864	3, 887, 655	2, 717, 485	1,058,406
Prec. 1, Brindley Prec. 2, Walkers Chapel Prec. 3, Collbran Prec. 4, Hendrixville Prec. 5, Van Buren Prec. 6, Collinsville Prec. 7, Lebanon Prec. 8, Hudson Mill Prec. 9, Fort Payne Prec. 10, Rock Collins	129 162 27 62 176 122 111 67 116 78	8, 790 11, 930 2, 760 5, 588 14, 553 9, 280 10, 358 4, 759 8, 651 7, 402	3, 286 4, 454 9400 1, 786 4, 643 2, 987 2, 877 1, 366 3, 040 2, 342	13 40 15 69 284 21 64 171 26 128	538 592 83 450 940 459 852 423 812 213	258 317 5 293 949 278 917 588 69 207	920 1,749 1,358 434 1,251 1,681 164 331 1,550 522	130 309 236 61 300 336 205 171 498 189	3, 386 4, 165 103 2, 346 5, 595 2, 893 1, 974 813 2, 221 3, 391	259 304 20 149 591 625 3,305 896 435 220	150, 450 234, 025 78, 850 146, 375 472, 394 316, 600 246, 280 126, 700 276, 500 169, 775	$\begin{array}{c} 37, 300\\ 68, 075\\ 28, 900\\ 41, 250\\ 150, 000\\ 129, 315\\ 66, 225\\ 36, 325\\ 74, 550\\ 42, 450\\ \end{array}$	24, 895 50, 425 18, 900 25, 650 97, 900 95, 090 48, 890 23, 765 54, 825 29, 375	8, 894 14, 132 4, 415 18, 095 54, 090 31, 722 25, 407 9, 487 16, 919 17, 909

SPECIFIED FARM VALUES, APRIL 1, 1930 ALL LAND IN FARMS, APRIL 1, 1930, CLAMSIFIED ACCORDING TO USE IN 1929 Num-ber ol farms April Pasture land Crep land Farm All imple-ments Wood COUNTY AND MINOR Farm land Farmers' dwellings land not used for pasture All farm All land CIVIL ENVIRONMENT and buildings land in 1. 1949 in farms Crops har-All other buildings and ma-Crop failure Idie or Plow-able Wood farms chinery fallov land vested (dollars) (dollars) (dollars) (dollar's) (acres) (acres) (acres) (acres) (ecres) (ecree) (acres) (acres) (acres) The Kallh County-Con Pres. 11, Valley Head. Pres. 12, Valley Head. Pres. 13, Sulphan Springs. Pres. 14, Deer Head Cove. Pres. 19, Contains. Pres. 19, Contains. Pres. 21, Mentone. Pres. 23, Crussille. Pres. 24, Walton. Pres. 24, Walton. Pres. 24, Walton. 1, 899 2, 256 5, 219 8, 165 5, 667 9, 192 59, 200 58, 250 29, 305 352 335 791 332 217, 775 193, 250 154, 940 295, 605 77, 540 75, 770 39, 830 74, 600 6,736 6,094 9,375 14,992 25,470 2, 880 1, 886 1, 773 3, 873 280 14, 382 724272 778 343 192 194 13, 608 11, 332 411 484 622 528 760 37 36 41 273 101 343 209 1, 491 3, 293 84 182 1890 25, 337 69, 573 123, 532 30 357 53,355 1, 238 904 626 74, 600 253, 495 325, 810 205, 740 483, 300 227, 700 99, 575 110, 350 293, 603 821, 665 272, 102 049, 451 892, 897 1, 536 1, 229 12.68 68 64 25 39 59 1,0891,228215 640 31, 730 31, 494 32, 494 6229 (0.10) 7416 (15 946 3,799 384 347 , 229 781 788 459 214 259 191, 118 93, 651 475 490 985 276 1, 199 1, 342 1, 258 13, 264 19, 172 5, 283 7, 195 3, 1512, 326 1, 673 213 285 250 337,450 163,695 113, 457 7, 195 11, 399 4, 914 2, 165 655, 095 297, 550 211, 000 40,208 26, 675 11, 947 5, 747 2, 643 14, 671 14, 665 20, 957 9,725 4,671 1,228 1,158 8,161 38 12 22, 745 14, 600 10, 566 63, 700 80, 135 37 273 54 4 87 6 18 664 782 990 $\frac{322}{174}$ 110, 350 40, 350 193, 650 177, 400 268, 205 126, 465 194, 395 38, 065 30, 375 110, 650 87 263 236 611 118, 500 33, 550 16 182 32990 506 1, 105 2, 642 1, 586 1, 063 1, 155 512 437 69 238 123 3, 145 3, 521 4, 484 2, 631 2, 935 562 425 975 40, 592 43, 377 78, 661 1,878 672 575,025 129.260575, 025 752, 330 949, 580 482, 150 740, 760 148, 750 94, 250 370, 640 122, 960 189, 180 Prec. 24, Proc. 25, 8, 362 11, 239 Pres. 25, Carlash Pres. 26, Carlash Pres. 26, Lydia. Pres. 27, Johnson Pres. 28, New Organ Pres. 28, Leveless Pres. 39, Skiram 765 273 5,90% 7,6%1 1,4%5 2,824 4,163 139, 180 86, 540 134, 397 26, 750 20, 600 65, 925 40, 581 54, 120 7, 631 5, 632 33, 745 405 363 176 186 753 11.043 5 22 10 499 11, 033 13, 633 7, 313 6, 076 6, 794 171 566 347 313 304 127 17 148 427 2, 935 3, 594 2, 214 505 16 18 20 488 -1 Bloose County 4, 900 262, 214 116, 567 1, 684 11, 691 18,752 47, 426 17, 489 33, 834 14, 691 9, 597, 927 2, 923, 431 2, 163, 353 550, 566 Pres. 1, Colemans. Pres. 2, Channakatakase Pres. 4, Tallanne. Pres. 4, Mitchelle Mill (Warg). Pres. 6, Sanditask. Pres. 6, Scattal. Pres. 7, Bayek Pres. 8, Cold Spring. Pres. 10, Robinson Springs. Pres. 10, Robinson Springs. 3, 153 2, 942 104, 225 139, 900 60, 270 99, 300 143, 510 7,962 24,023 3, 175 4, 171 8, 289 813 267, 990 351, 070 13 2, 933 17 1, 141 1, 116 825 193 184 11. 494 51 667 503 621 1.981 558 282 15.691 248 536 453 3, 723 462 1.280 610 707,632 191.515 24, 880 509, 100 490, 290 270, 570 314, 350 985, 745 , 395, 680 380, 620 7, 136 7, 649 4, 077 118, 530 211, 300 109, 575 173 24, 745 51 14 1, 306 8, 484 1,851 1,942 3, 628 847 87, 115 10, 124 87, 110 154, 250 83, 900 74, 040 137, 135 297, 753 109, 085 82, 378 21, 603 25, 566 82, 074 858 631 499 16, 010 340 3,839 3,501 472 2,348 12月 16, 654 15, 894 24, 373 23, 986 6, 721 10, 892 16, 276 1.077 a, 205 1, 903 2, 781 4, 704 1, 063 2, 449 2,807 8,354 754 643 312 299 8, 078 13, 285 14, 701 1, 566 943 431 109, 575 106, 475 209, 856 406, 175 132, 610 195 459 428 169 149 222 996 187 3. 616 220 1, 393 222 311 462 864 930 407 1, 0% 1.034 343 47 213 3, 616 2, 745 2, 920 647 3, 294 1, 506 3, 787 2, 635 3, 024 438 22 32 10 1 96, 216 19, 150 4, 216 2, 741 4, 474 2, 629 4, 402 7, 171 93 624 Free, 11, Friedman egrings Free, 11, Tübs. Free, 13, Works. Free, 13, Frieddulip. Free, 14, Light wood. Free, 14, Eclaritic. Free, 16, Millbrook 179,037 834,645 217,350 62, 375 127, 450 85, 425 80, 250 51, 725 94, 870 56, 695 64, 285 13, 565 89, 379 6, 137 210 236 282 198 5 84 567 1, 672 458 1, 341 288 18, 276 9, 874 10, 739 18, 220 7, 600 11, 748 Pres. 14, Princencenge Pres. 14, Lightwood Pres. 14, Relactic Pres. 15, Millbrook Pres. 17, Elanore Pres. 18, West Webumpka. Pres. 18, Nessan 9,507 874 545 309 391 695 162 809, 700 576, 424 2, 392 290 565 1 282, 650 98, 090 191, 340 217, 040 190, 805 74, 020 149, 245 169, 050 1.0%0 552 24, 887 1, 778 1, 777 564 211 408 1, 194 471 1, 167 21 37 778 222 862, 015 757, 330 925, 459 262, 920 13, 565 31, 634 38, 163 17, 000 294 360 1, 297 4. 275 138 6, 411 8, 555 8, 141 254 152 101 387 60 11,942 667 269 98, 650 66.300 Escarabia Countr 2, 163 140, 604 67. 371 1.064 2, 621 8, 524 10, 488 1, 784 41, 160 12, 622 5, 938, 633 1, 699, 937 1, 206, 171 313, 325 Pres. 1. Pine Grove Pres. 2. Parker. Pres. 3. Parker. Pres. 4. Poltard. Pres. 4. Poltard. Pres. 4. Jone Hprings. Pres. 4. Jone Hprings. Pres. 5. Wilsona. Pres. 9. Manedonia. 1,843 4,270 13,014 6,890 6,194 16,919 15,799 1,560 6, 610 422 13, 519 5, 017 5, 353 6, 048 3, 336 774 81 10, 994 9, 202 98 117 435 222 920 675 132 185,900 50, 050 81.250 20, 475 22, 153 斓 383 787 122 255 3,405 2,062 928 85, 585 454, 785 194, 470 60, 280 850, 845 131, 255 253, 550 212, 025 62 330 455 22 1, 646 188 490 4, 178 853 627 80 125 238 216 86. 662 380) 389 64, 441 32, 931 14. 147 24 118 37 239 的時期的 554,450 432,720 13,678 131, 255 70, 655 221, 276 306, 985 25, 275 8, 850 32, 931 20, 814 55, 184 90, 777 4, 545 2, 005 94, 860 333, 342 434, 775 36, 920 703 4, 658 694 40 1, 645, 723 1, 487, 540 118, 825 48, 400 148 421 820 1, 391 450 124 206 3,617 2,116 75 7 79 143 122 842 1, 101 15, 150 Bowah County 8, 779 248, 602 93, 596 4. 467 17.656 18, 418 10, 108, 906 34, 490 6,912 62, 740 11, 338 2, 679, 197 1, 948, 918 749, 529 Gadsdep..... 192, 810 849, 425 195, 455 991, 631 323, 995 182, 397 1. 388 204 -21 96 1, 529 54 16 55 280 60 211 75, 425 77, 115 51, 060 217, 750 60, 630 35, 575 78, 720 110, 125 55, 000 80, 460 73, 300 80, 185 17, 470 30, 300 15, 723 68, 866 46.1507, 6/8 5, 611 18, 240 18, 352 4, 019 2, 830 7, 907 317 132 157 33 1,539 51, 490 37, 500 Tee, S. Ball F., Pres, S. Ball F., Pres, S. Ball F., Pres, T. Procks, Pres, R. Jairview, Pres, R. Deck Eprings, Pres, IJ, Cass, Churstiller, March, A. Aurera, Stad Grove, Teek L. 875107143375553244457533846444 2 朝 987 9 139 2,980 2,117 936 1,782 1,243 1,458 1,086 926 926 1, 410 1, 224 701 885 1, 643 3, 606 2, 083 1, 059 3, 498 749 135 555 208 222 1.602 119 159, 106 41, 940 26, 450 55, 075 69, 680 40, 270 281 74 92 201 2, 557 2, 917 314 313 598 157 68,866 35,236 17,695 18,565 25,987 14,990 26,669 18,721 18,849 19,455 5,479 11,182 2, 514 2, 661 1, 863 4, 433 179 294 32 717 373 212,650 329,290 172,400 828,975 250,275 311,200 267,215 158,240 93,265 290,600 280,925 170,155 164,540 869 8, 176 4, 878 15, 129 1, 398 717 913 428 63 175 86 1, 512 1, 062 191 400 1, 284 814 349 1, 329 405 40, 270 62, 145 57, 625 61, 220 53, 450 43, 315 19, 800 55, 275 46, 895 46, 020 34, 475 753 832 4,733 4,735 4,171 2,051 1,255 1,255 5, 630 2, 558 170 250 94 188 44 29 263220 927 280 2, 729 2, 284 2, 143 1, 710 1, 068 722 854 850 125 80, 185 09, 770 56, 380 25, 630 75, 100 59, 135 58, 765 46, 870 38, 100 218, 300 68, 100 485 213 200 47 30 102 e Jane Creek Clear Creek A Italia Reppers Ressue Pres, 11, Pres, 16, Pres, 17, 13, 243 15, 631 12, 245 12, 771 503 220 19 247 210 116 229 173 91 167 2, 379 Crec. 17 Prec. 16 899 2,224 2,117 149 911 1, 736 440 1, 024 1, 710 78 1, 679 4, 098 2, 032 2, 725 2, 225 193 269 137 14 Pres. 10, Pres. 20, 16, 377 27, 755 11, 610 33, 572 881 271 117 428 326 201 16 84 421 34, 475 30, 000 163, 440 51, 760 Warren 1,7,190 1,7,190 1,905 1, artor art Greek 2222 (inter 178 93, 940 93,940 619,570 232,475 121,836 112,882 354,245 647,130 471,250 Howelton 897 650 79 1, 074 18, 290 8, 645 14, 300 22, 148 Rosso. Criten 68, 100 31, 760 31, 867 122, 715 114, 650 105, 200 102, 075 165 75 378 498 139 157 2, 318 1, 816 1, 749 611 1, 388 470 94 787 1, 938 21, 135 24, 045 111, 365 79, 400 76, 500 52, 675 8, 580 54, 795 17, 740 84, 600 88, 210 49, 625 76, 567 Pres. 24, 865 457 1, 274 1, 286 995 97 530 892 87 759 410 Ecostury East Ostalon Pase 306 240 38 Press. 67,3,670 4,419 10,200 4,412 10,320 10,200 518 517 266 34 284 35 54 686 25 Rolling 245 474 187 17 102 54 100 23, 876 26, 125 17, 145 100 208 229 129 175 Pres. 3, Gilbert Pres. 3, Alabarta Pres. 29, Alabarta CRy... Pres. 29, Casta Bend Pres. 31, Massa. Pres. 31, Alabarta Pres. 34, Massa. Pres. 34, Wastans Res.d. Pres. 34, Cardiaba. Pres. 34, Cardiaba. 471, 250 848, 050 820 965 965 4,648 1,656 2,697 64,040 291,705 126,500 11, 590 72, 680 27, 300 41, 150 175 49 7 4, 305 8, 120 9, 107 17, 962 1, 938 218 1, 279 81, 370 592, 475 229, 010 451, 985 蔚 1, 709 969 116, 080 68, 050 122, 585 301 129 839 614 111 267 549 2,060 139 339 289 3, 046 1.007 9,095 328 08, 016

NUMBER OF FARMS, FARM ACREAGE, AND SPECIFIED FARM VALUES, BY COUNTIES AND MINOR CIVIL DIVISIONS: 1930—Continued

NUMBER OF FARMS, FARM ACREAGE, AND SPECIFIED FARM VALUES, BY COUNTIES AND MINOR CIVIL DIVISIONS: 1930—Continued

		ALL LA	ND IN FAI	RMS, AP	RIL 1, 19	30, CLASS	IFIED ACC	ORDING	TO USE IN	1929	SPECIFIEI) FARM VAI	UES, APRIL	1, 1930
COUNTY AND MINOR CIVIL DIVISION	Num- ber of farms April	All land		op land	1	Pa	sture land	1	Wood- land not	All	Farm land	All farm	Farmers'	Farm imple-
	1, 1930	in farms	Crops har- vested	Crop failure	Idle or fallow	Plow- able	Wood- land	All other	used for pasture	land in farms	and buildings	buildings	dwellings	ments and ma- chinery
		(acres)	(acres)	(acres)	(acres)	(acres)	(acres)	(acres)	(acres)	(acres)	(dollars)	(dollars)	(dollars)	(dollars)
Fayette County		266, 927	66,025 6,013	1,603	10, 132	10, 116	31, 967	8,725	123, 011	15, 348	5, 644, 272	1, 154, 485	870, 999	365, 154
Prec. 1, Fayette Prec. 2, Ridge Prec. 3, North River Prec. 4, Berry Prec. 6, Coles Prec. 6, Coles Prec. 7, Hico Prec. 8, Collins Prec. 9, Holly Springs Prec. 10, Lee Prec. 11, Brown Prec. 12, Webster Prec. 13, Boley Springs Prec. 14, Glipin Prec. 16, Clear Creek Prec. 17, Stonewall Prec. 16, Stonewall Prec. 17, Stonewall Prec. 16, Goorges Creek Prec. 21, Hankins Prec. 22, Sugar Creek	118 185 109	$\begin{matrix} 16, 584\\ 9, 802\\ 17, 243\\ 11, 424\\ 18, 207\\ 16, 001\\ 15, 853\\ 7, 335\\ 13, 005\\ 16, 583\\ 7, 335\\ 13, 005\\ 16, 583\\ 15, 155\\ 12, 596\\ 16, 444\\ 16, 217\\ 10, 708\\ 8, 190\\ 13, 850\\ 13, 857\\ 8, 138\\ 4, 559\\ 5, 616\end{matrix}$	$\begin{smallmatrix} 6 & 013 \\ 2 & 403 \\ 3 & 2 & 044 \\ 3 & 213 \\ 3 & 3 & 890 \\ 3 & 890 \\ 3 & 890 \\ 3 & 380 \\ 2 & 485 \\ 4 & 380 \\ 2 & 508 \\ 4 & 403 \\ 3 & 580 \\ 2 & 784 \\ 4 & 403 \\ 1 & 2 & 581 \\ 1 & 2 & 581 \\ 1 & 2 & 581 \\ 1 & 3 & 170 \\ 3 & 580 \\ 1 & 3 & 580 $	64 59 2400 257 316 	$\begin{array}{c} 892\\ 575\\ 540\\ 518\\ 550\\ 164\\ 1,118\\ 884\\ 406\\ 403\\ 567\\ 468\\ 3388\\ 4133\\ 605\\ 174\\ 4227\\ 279\\ 233\\ \end{array}$	$\begin{array}{c} 322\\ 1, 345\\ 539\\ 539\\ 539\\ 574\\ 889\\ 574\\ 574\\ 574\\ 574\\ 574\\ 522\\ 1,070\\ 284\\ 522\\ 130\\ 82\\ 130\\ 82\\ 130\\ 82\\ 130\\ 82\\ 525\\ 525\\ 525\\ 176\\ 375\\ 375\\ \end{array}$	1,903 995 1,033 865 1,599 1,321 1,599 1,321 1,748 1,649 1,748 1,649 1,748 1,946 973 1,059 2,4254 1,946 973 1,059 2,4254 1,946 973 1,059 2,4254 1,059 2,4254 1,059	395 52 425 677 510 299 181 715 558 574 453 307 81 957 81 957 10 485 1,064 406 199 10 258	$\begin{array}{c} 6,347\\ 4,150\\ 12,279\\ 4,450\\ 5,206\\ 8,393\\ 8,160\\ 2,508\\ 8,499\\ 5,409\\ 5,439\\ 5,450\\ 8,499\\ 5,409\\ 5,435\\ 5,566\\ 9,441\\ 8,068\\ 5,106\\ 5,531\\ 5,878\\ 4,793\\ 4,970\\ 6,099\\ 1,811\\ 1,941\\ \end{array}$	$\begin{array}{c} 648\\ 172\\ 391\\ 352\\ 352\\ 364\\ 306\\ 1,081\\ 425\\ 939\\ 939\\ 1,615\\ 714\\ 924\\ 1,324\\ 83\\ 1,559\\ 1,861\\ 1,381\\ 1,861\\ 173\\ 077\\ 135\\ 292\end{array}$	433, 680 102, 930 102, 930 208, 298 202, 095 276, 425 177, 520 128, 780 125, 233 272, 250 124, 465 279, 725 279, 725 119, 319 14, 675 137, 360 90, 450 114, 675 137, 360 63, 175 67, 905 112, 980	$\begin{array}{c} 117, 236\\ 36, 745\\ 381, 970\\ 77, 395\\ 99, 670\\ 55, 080\\ 74, 200\\ 53, 720\\ 69, 820\\ 45, 795\\ 87, 885\\ 87, 885\\ 87, 885\\ 87, 885\\ 85, 945\\ 47, 085\\ 85, 210\\ 22, 280\\ 46, 550\\ 46, 550\\ 46, 552\\ 770\\ 19, 850\\ 17, 226\\ 52, 770\\ 19, 850\\ 17, 226\\ 23, 220\\ 28, 650\\ \end{array}$	95, 335 27, 020 24, 345 57, 310 77, 000 57, 240 53, 080 54, 240 55, 080 55, 280 55, 080 56, 080 26, 885 33, 800 48, 422 19, 725 40, 890 12, 084 12, 084 12, 085 19, 900	$\begin{array}{c} 34,303\\10,673\\10,397\\17,885\\31,083\\19,118\\20,046\\12,680\\13,722\\12,680\\13,722\\12,680\\13,722\\12,682\\12,042\\26,760\\14,483\\12,042\\26,760\\11,125\\17,550\\17,550\\17,550\\17,550\\17,653\\10,820\\9,658\\10,820\\9,658\\\end{array}$
Franklin County	8, 429	235, 904	86, 934	445	12, 584	18, 168	24, 829	4, 402	80, 809	8, 283	6, 311, 734	1, 891, 215	1, 866, 755	557, 311
Prec. 1, Newburg Prec. 2, Russellville Prec. 3, Prankfort Prec. 4, Pleasant Site Prec. 6, Burleson Prec. 7, Beigreen Prec. 8, Phil Campbell Prec. 9, Phil Campbell Prec. 10, Rockwood Prec. 12, Stouts Prec. 12, Stouts Prec. 13, Dime Prec. 14, Halltown Prec. 16, Waco Prec. 17, Jonesboro	358 282 206 208 203 200 297 574 105 57 195 90 115 97 80 47	$\begin{array}{c} 27,435\\ 17,656\\ 14,169\\ 10,406\\ 10,898\\ 27,041\\ 21,182\\ 32,396\\ 11,065\\ 4,311\\ 15,049\\ 5,811\\ 5,568\\ 6,112\\ 7,661\\ 4,518\\ \end{array}$	9, 219 7, 728 2, 908 5, 884 6, 248 5, 028 6, 974 7, 020 12, 812 4, 215 1, 510 5, 851 2, 272 2, 816 5, 851 2, 272 2, 816 5, 851 2, 272 2, 816 5, 851 1, 510 5, 851 2, 272 2, 816 5, 851 1, 215 1, 510 5, 851 1, 510 2, 470 5, 851 1, 510 2, 955 1, 510 2, 955 2, 955 1, 510 2, 955 1, 510 2, 957 2, 955 1, 510 2, 957 2, 955 1, 510 2, 957 2, 955 1, 510 2, 957 2, 957 2	4 25 20 8 4 149 33 53 53 67 28 15 19 20	2, 106 2, 536 1243 194 2, 433 194 2, 431 755 897 690 131 777 451 127 860 249	$\begin{array}{c} 1,214\\ 1,445\\ 1,624\\ 1,624\\ 3,686\\ 1,780\\ 3,686\\ 1,792\\ 1,373\\ 985\\ 305\\ 726\\ 322\\ 356\\ 322\\ 356\\ 3851\\ 881\\ \end{array}$	2,530 1,468 1,705 2,661 1,142 1,183 3,165 3,054 1,085 786 2,657 786 936 272	124 139 175 365 75 133 1,210 413 109 156 230 182 516 468 8	$\begin{array}{c} 11, 694\\ 2, 850\\ 6, 358\\ 2, 437\\ 4, 170\\ 3, 521\\ 10, 789\\ 7, 038\\ 13, 461\\ 3, 676\\ 1, 521\\ 3, 676\\ 1, 521\\ 4, 223\\ 1, 789\\ 1, 380\\ 2, 289\\ 1, 584\\ 1, 499 \end{array}$	$\begin{array}{r} 544\\ 1,465\\ 753\\ 753\\ 710\\ 415\\ 236\\ 614\\ 966\\ 547\\ 261\\ 102\\ 261\\ 102\\ 240\\ 251\\ 91\\ 243\\ 366\end{array}$	494, 518 714, 680 223, 826 450, 960 521, 955 228, 900 403, 115 644, 305 644, 305 644, 305 124, 000 444, 025 139, 900 180, 315 114, 400 221, 060 76, 700	$\begin{array}{c} 139, 185\\ 151, 800\\ 68, 055\\ 170, 970\\ 154, 480\\ 76, 885\\ 100, 195\\ 188, 775\\ 306, 430\\ 138, 350\\ 34, 975\\ 117, 650\\ 34, 975\\ 117, 650\\ 34, 975\\ 117, 650\\ 34, 975\\ 151, 025\\ 23, 590\\ \end{array}$	95,015 101,525 51,400 110,142 56,670 76,400 133,925 220,675 104,025 227,300 87,175 34,720 49,955 32,325 37,870 17,325	43, 779 57, 835 13, 750 41, 958 36, 831 19, 748 49, 240 46, 757 82, 630 54, 310 5, 200 54, 310 10, 814 22, 870 12, 513 13, 635 9, 651
Geneva County	3, 648	262, 074	159, 630	1,001	ŏ, 715	3, 992	45, 429	3, 020	83, 258	10, 029	10, 425, 491	2, 420, 844	1, 735, 528	463, 583
Prec. 3, Malvern	404 358 412 289 324 274 160 251 119 243 95 161 201 47	$\begin{array}{c} 23, 800\\ 23, 386\\ 24, 474\\ 21, 270\\ 19, 646\\ 21, 716\\ 19, 331\\ 16, 903\\ 16, 841\\ 9, 664\\ 15, 476\\ 10, 721\\ 12, 761\\ 20, 503\\ 5, 983\\ \end{array}$	$\begin{array}{c} 15,975\\ 14,419\\ 17,334\\ 13,000\\ 14,886\\ 15,710\\ 12,552\\ 7,986\\ 11,320\\ 5,423\\ 9,523\\ 4,159\\ 6,409\\ 8,452\\ 2,476 \end{array}$	59 61 19 18 20 29 155 64 00 20 212 25 25 82	91 58 205 394 127 479 551 50 296 1,341 437 369 982 51	373 124 610 137 348 120 311 175 714 485 23 102 330 140	3,900 3,659 2,610 3,858 2,985 1,968 1,973 3,165 2,609 2,156 1,459 4,020 2,912	119 116 570 278 187 306 41 148 614 18 474 29 40 71	$\begin{array}{c} 2,524\\ 4,500\\ 1,597\\ 2,722\\ 982\\ 1,549\\ 2,516\\ 872\\ 533\\ 260\\ 3,599\\ 3,130\\ 6,142\\ 110\end{array}$	$\begin{array}{r} 759\\ 449\\ 1,520\\ 707\\ 97\\ 890\\ 1,309\\ 534\\ 726\\ 203\\ 572\\ 318\\ 1,227\\ 506\\ 212\end{array}$	$\begin{array}{c} 1, 162, 575\\ 922, 610\\ 1, 231, 450\\ 947, 490\\ 1, 023, 665\\ 945, 920\\ 645, 920\\ 668, 970\\ 306, 560\\ 029, 605\\ 282, 975\\ 282, 975\\ 282, 975\\ 345, 130\\ 536, 805\\ 136, 900\\ \end{array}$	301, 730 189, 890 288, 725 206, 460 245, 175 205, 255 120, 525 134, 415 76, 405 167, 406 88, 680 89, 100 140, 980 39, 600	215,075 133,005 212,075 152,595 183,475 147,405 84,845 96,185 96,185 106,335 106,335 106,335 123,908 51,850 65,475 82,875 22,450	53, 727 41, 815 48, 198 55, 852 36, 996 38, 860 30, 905 19, 378 35, 468 20, 911 15, 552 12, 482 14, 392 32, 392 6, 625
Greene County	8, 553	188, 848	81, 550	1, 412	12, 851	17, 829	23, 641	9, 357	30, 990	11, 218	4, 270, 764	1, 201, 118	903, 225	274, 518
Prec. 1, Eutaw Prec. 2, Forkland Prec. 3, Tishabee Prec. 4, Boligee Prec. 6, Mount Hebron Prec. 7, Clinton Prec. 8, Pleasant Ridge Prec. 9, Mantna Prec. 10, Union Prec. 12, Springfield Prec. 13, West Greene	$\begin{array}{c} 346\\ 608\\ 385\\ 509\\ 287\\ 337\\ 168\\ 212\\ 190\\ 153\\ 195\\ 163\\ \end{array}$	$\begin{array}{c} 19,882\\ 26,678\\ 9,300\\ 19,442\\ 13,066\\ 14,035\\ 17,910\\ 16,881\\ 14,778\\ 15,628\\ 12,186\\ 9,002 \end{array}$	$\begin{array}{c} 7,238\\ 12,849\\ 7,941\\ 10,468\\ 5,840\\ 10,184\\ 5,434\\ 5,650\\ 4,667\\ 3,397\\ 4,148\\ 3,782 \end{array}$	54 353 116 233 20 39 289 98 111 99	$\begin{array}{c} 1,263\\ 2,592\\ 330\\ 1,225\\ 1,031\\ 348\\ 429\\ 138\\ 1,635\\ 1,086\\ 2,308\\ 486\end{array}$	4, 853 3, 476 2, 312 870 125 839 986 2, 848 600 434 486	4, 545 3, 530 1, 071 1, 250 2, 994 2, 926 2, 076 794 2, 569 3, 176 720	303 830 666 441 1,803 105 816 237 1,134 100 238 2,824	604 1, 942 17 2, 485 1, 020 714 6, 747 6, 662 2, 141 6, 909 1, 352 397	$\begin{array}{c} 1,022\\ 1,106\\ 496\\ 1,324\\ 1,013\\ 1,505\\ 699\\ 1,087\\ 1,330\\ 879\\ 419\\ 428\end{array}$	528, 290 702, 074 272, 182 546, 092 303, 523 345, 484 239, 233 258, 042 243, 210 288, 275 239, 244 244, 215	$\begin{array}{c} 177,277\\ 165,544\\ 77,137\\ 169,808\\ 62,890\\ 95,140\\ 67,097\\ 75,722\\ 94,405\\ 106,490\\ 65,813\\ 43,790 \end{array}$	$\begin{array}{c} 141, 615\\ 120, 979\\ 60, 235\\ 123, 713\\ 46, 215\\ 80, 305\\ 45, 200\\ 49, 738\\ 78, 150\\ 67, 825\\ 55, 060\\ 28, 100\\ \end{array}$	18, 529 40, 382 26, 076 36, 353 19, 441 4, 328 24, 773 20, 816 20, 515 22, 385 1, 925 29, 695
Hale County	4, 833	249, 320	109, 451	2, 089	16, 456	30, 540	27, 441	10, 817	37, 819	15, 207	8, 717, 354	1, 975, 945	1, 380, 465	551, 582
Prec. 1, Havana Prec. 2, Akron Prec. 3, Harrison Prec. 4, Greensboro Prec. 5, Newbern Prec. 6, Sawyervillo Prec. 7, Cedarvillo Prec. 7, Prairievillo Prec. 9, Laneville Prec. 10, Halls Store	178 324 94 698 394 593 492 415 549 174	8, 936 12, 864 10, 478 30, 226 21, 014 25, 520 23, 054 30, 319 20, 781 14, 178	4,072 8,291 1,555 14,911 10,012 11,664 9,801 13,749 11,408 3,408	44 79 88 355 263 294 519 23	315 112 252 1,457 530 5,306 3,884 740 1,585 306	171 110 98 550 7,342 1,121 5,301 10,458 3,182 340	1, 601 2, 322 2, 421 2, 264 1, 897 1, 055 2, 841 659 2, 556	256 1, 130 401 2, 737 557 970 369 954 663 945	2, 337 490 4, 856 4, 891 3, 267 1, 719 564 1, 301 5, 141	140 330 895 3, 328 996 940 062 719 1, 464 1, 459	$\begin{array}{c} 284,122\\742,075\\108,845\\900,739\\839,359\\1,069,775\\663,433\\1,451,915\\815,075\\218,375\end{array}$	68, 595 132, 375 26, 975 229, 275 162, 840 201, 155 108, 045 347, 690 161, 245 63, 570	49, 360 89, 850 19, 895 179, 850 114, 600 215, 385 75, 595 195, 650 111, 810 44, 850	16, 282 33, 276 5, 235 77, 429 68, 740 78, 613 48, 470 59, 017 50, 655 18, 067

NUMBER OF FARMS, FARM ACREAGE, AND SPECIFIED FARM VALUES, BY COUNTIES AND MINOR CIVIL DIVISIONS: 1930—Continued

		NATIONAL OF CONTRACTOR OF CONTRACTOR									1			1 1020
	a.7	AL LA	nd in pai	128, AP	BIL 1, 19	90, CLASS	FIED ACC	DRDING 7	O USE IN	1929	SPECIFIED	FARM VAL	UES, APRIL	1, 1030
COUBTY AND MINOR CIVEL DEVELOM	Num- ber of Inrms April 1, 1999	All land ta farma	Crops bar-	op land Crep failure	Idle or fallow	řa Piov- able	sture land Wood- land	1 All other	Wood- land not used for pasture	Ali other land in farms	Farm land and buildings	All farm buildings	Farmers' dwellings	Farm imple- ments and ma- chinery
		(acres)	vested (ecres)	(acrev)	(46768)	(eeren)	(acret)	(acres)	(acres)	(acres)	(dollars)	(dollars)	(dollars)	(dollars)
Hale Gewarty Constituted Pres. 11, Five Mile Pres. 12, Moundville. Pres. 13, Phipps. Pres. 14, Geodda. Pres. 16, Stewarts Station. Pres. 18, Ingress.	474	8, 425 19, 356 5, 389 2, 258 14, 254 2, 478	1. 381 10, 684 784 6, 663 384 384	41 163 8 12 131 21	5622 3554 4555 154 3485 146	418 1, 176 82 97 73 44	2, 981 1, 757 1, 958 1, 219 1, 489 577	43 431 95 672	2, 244 1, 143 2, 441 1, 112 4, 318 1, 110	708 2, 641 264 67 570 24	75, 465 884, 250 44, 040 35, 700 554, 721 29, 465	23, 835 227, 520 13, 100 10, 675 102, 050 7, 000	16, 250 169, 715 9, 140 7, 775 76, 175 4, 565	9, 530 44, 125 6, 565 2, 810 30, 083 2, 685
Reary County	3, 071	962, 721	133, 665	1, 221	18, 696	10, 189	29, 271	4, 985	58, 780	10, 714	7, 267, 982	1, 849, 995	1, 303, 770	404, 634
Pree. 1, Hendikand Pree. 2, Reskuan Pree. 3, Dengalas Croasronds Pree. 4, Handwicksbarg Pree. 6, Cappa Pree. 6, Cappa Pree. 8, Curvions Pree. 8, Curvions Pree. 8, Curvions Pree. 14, Abbeville Pree. 12, Canterville Pree. 12, Canterville Pree. 14, Lawresceville Pree. 14, Edwin	408 164 1712 2884 72 2888 72 2888 72 2888 72 2888 2888	24, 975 24, 241 15, 341 14, 974 24, 547 24, 468 17, 289 6, 527 7, 666 22, 651 27, 667 26, 1346 12, 6624	18, 524 16, 489 16, 489 18, 489 18, 489 13, 288 13, 288 13, 288 13, 509 13, 481 11, 509 14, 481 4, 584 5, 915 5, 815	2096 100 181 145 11 35 609 27 1001 74 120	586 84 533 1, 119 1, 541 570 281 664 605 1, 874 2, 200 1, 803 1, 815 821	2297 7386 8386 8186 7487 2844 1, 418 1, 413 554 557	$\begin{array}{c} 1, 914\\ 2, 693\\ 2, 865\\ 1, 624\\ 3, 315\\ 1, 626\\ 1, 143\\ 711\\ 641\\ 1, 892\\ 1, 534\\ 5, 480\\ 2, 686\\ 1, 627\\ \end{array}$	273 16 293 70 665 65 496 245 130 83 1,424 430 85	2, 133 2, 999 3, 639 3, 999 6, 247 4, 019 1, 674 2, 337 2, 372 6, 011 11, 675 1, 162 7, 587 3, 546	564 1, 817 317 354 918 998 552 913 439 292 367 1, 646 774 763	1, 669, 126 984, 306 482, 615 414, 530 356, 187 609, 285 796, 210 136, 700 99, 824 570, 99, 824 570, 99, 824 571, 256 230, 674 180, 240	315, 884 224, 120 100, 440 112, 910 110, 551 163, 722 183, 050 45, 088 29, 705 202, 100 147, 530 80, 775 72, 945 54, 175	206, 510 159, 090 67, 910 78, 085 76, 065 125, 725 130, 835 20, 600 149, 950 149, 950 149, 950 149, 950 149, 950 54, 870 39, 375	84,049 52,544 28,345 18,160 21,814 31,351 43,528 11,540 4,709 31,561 26,753 21,330 17,453 12,418
Rousian County	6, 720	276, 400	168, 904	713	8, 681	9, 858	88, 162	7, 818	24, 264	8,231	18, 082, 223	8, 366, 716	2, 401, 848	639, 952
Jalileo Prez. 2, Brauman Stand Prez. 3, Dothan Prez. 4, Piney Grove and	329 331 4 09	19, 238 17, 476 19, 674	12, 319 12, 5%1 14, 6%9	912 333 532	437 189 612	477 76 820	1, 713 1, 176 1, 697	419 538 151	8, 463 2, 415 912	328 466 741	776, 583 1, 249, 520 2, 356, 810	182, 225 288, 665 431, 840	120, 140 198, 533 293, 490	21, 971 63, 549 81, 903
	471 350 454	24, 403 19, 572 28, 374	18, 517 14, 870 18, 080	34 87 38	166 175 405	1, 697 134 313	1, 966 1, 690 4, 236	422 165 2,666	1, 800 1, 632 2, 073	399 1,709 563	1, 586, 163 678, 010 1, 063, 143	421, 551 205, 190 299, 050	298, 160 155, 300 200, 565	73, 254 45, 014
Pres. 3, Madred Pres. 6, Cottenwood Pres. 7, Center Schoolhouse Pres. 7, Conter Schoolhouse	438 386 146	23, 674 23, 696	15, 845 18, 766	80 41	220 50 24	448 222 56	3, 484 3, 369 498	579 423 18	1, 467 1, 379	996 849	928, 085 915, 700	218, 325 299, 800	157, 987 225, 900	77, 159 57, 223 55, 057
Pres. 9, Klassey Pres. 19, Ashford Pres. 11, Grangeburg and	270	6, 339 16, 728	\$, 680 13, 274	32	140	194	1, 745	180	103 200	10 963	462, 295 807, 090	82, 890 252, 300	70, 775 196, 330	15, 875 19, 297
Cressby Pres. 12, Gerdan Pres. 14, Cohambia Pres. 14, Marpera School-	329 332 346	24, 302 19, 322 27, 891	13, 828 13, 932 13, 552	80 194	1, 071 25 5, 451	4, 254 221 638	1, 406 1, 315 2, 462	95 182 1,730	3, 575 3, 582 2, 212	73 185 702	503, 805 637, 985 805, 324	156, 855 189, 840 236, 835	110, 340 127, 255 176, 405	29, 982 35, 097 48, 081
Mould and an and and a second and a second and a second and a second a se	129	6, 688	5, 621		16	178	1, 125	50	51	247	311, 710	101, 350	64, 213	16, 490
Jackson County		\$81, 989	142, 493	14, 728	18, 683	18, 563	27, 941	7, 752	136, 780	13,029	11, 997, 318	3, 029, 422	8, 006, 138	721, 881
Press. 3. Bridgeport. Press. 4. Carpenter. Press. 4. Carpenter. Press. 5. Bass. Press. 7. Bass. Press. 7. Bass. Press. 7. Bass. Press. 7. Carpe Spring. Press. 8. Care Spring. Press. 9. Althout. Press. 9. Althout. Pr		13,955 13,056 11,556 13,556 14,556 14,566614,566 14,5666 14,5666 14,56666 14,5666666666666666666666666666666666666	5,2655 7,452 7,452 7,452 7,525 7,452 7,525 7,555 1,1,967 7,4,55 1,1,967 7,4,55 1,2,775 5,4,775 5,1,777 5,557 1,551 1,557 1,557 1,557 1,557 1,557 1,557 1,557 2,557 4,455 1,557 2,557 4,557 2,577 4,557 2,577 4,557 2,577 4,557 2,577 5,5777 5,57777 5,57777 5,57777 5,57777 5,57777 5,57777 5,577777 5,577777 5,5777777 5,577777777	696 1, 169 2235 1, 169 235 1, 169 235 1, 141 1, 411 1, 411 1, 45 1, 159 1, 955 2259 2550 1, 955 2550 25	1, 492 1, 794 613 613 613 613 613 1, 272 269 1, 565 549 572 296 1, 565 549 572 296 1, 56 549 572 296 1, 56 549 572 296 1, 56 549 572 296 1, 56 549 572 296 1, 56 549 572 296 1, 56 549 572 296 1, 56 572 296 1, 56 657 291 1, 56 657 294 1, 56 572 294 1, 58 572 294 1, 58 572 294 1, 58 572 294 1, 58 572 294 204 204 204 204 204 205 206 206 204 204 204 204 204 205 207 207 207 207 207 207 207 204 204 204 204 204 204 204 204	$\begin{array}{c} 1,273\\ 1,736\\ 1,796\\ 1,068\\ 1,068\\ 1,068\\ 1,068\\ 1,11$	45% 711 715 700 2106 27% 191 225 3.641 1,417 936 605 632 575 15 210 877 1,924 1,033 1,170 9141 1,093 1,170 633 101	188 719 454 4580 235 700 97 344 328 19 171 81 102 293 846 13 501 281 283 100 15 14 201 281 281 283 100 15 14 501 281 15 15 187 185	$\begin{array}{c} 3,918\\ 3,918\\ 4,757\\ 5,558\\ 4,021\\ 176\\ 2,656\\ 4,021\\ 176\\ 2,656\\ 4,021\\ 176\\ 2,656\\ 1,26\\ 2,933\\ 1,176\\ 2,933\\ 1,276\\ 2,933\\ 1,153\\ 2,027\\ 2,933\\ 1,153\\ 2,027\\ 2,337\\ 2,037\\ 1,153\\ 2,023\\ 1,275\\ 2,037\\ 2,037\\ 1,153\\ 2,032\\ 2,033\\ 2,032\\ 2,$	$\begin{array}{c} 385\\ 7155\\ 103\\ 359\\ 616\\ 301\\ 79\\ 443\\ 1, 336\\ 407\\ 386\\ 407\\ 386\\ 407\\ 292\\ 120\\ 251\\ 127\\ 125\\ 145\\ 122\\ 865\\ 1, 154\\ 489\\ 802\\ 285\\ 489\\ 80\\ 66\\ 66\\ 66\\ 138\\ 622\\ 834\\ 278\\ 17\\ 94\\ 18\\ 142\\ 65\\ 150\\ 287\\ \end{array}$	495, 805 709, 795 217, 525 311, 800 666, 225 292, 800 182, 650 182, 650 182, 650 182, 650 182, 650 182, 250 452, 230 452, 230 452, 240 337, 538 191, 480 195, 775 29, 700 336, 350 600, 005 65, 300 124, 130 156, 035 645, 885 246, 395 457, 663 20, 600 122, 182 23, 750 18, 340 105, 963 20, 900 122, 182 23, 750 358, 150 358, 150 372, 740	$\begin{array}{c} 151, 975\\ 262, 937\\ 57, 005\\ 108, 340\\ 128, 520\\ 82, 470\\ 37, 055\\ 284, 950\\ 211, 978\\ 125, 520\\ 211, 978\\ 125, 500\\ 61, 325\\ 84, 100\\ 107, 910\\ 29, 630\\ 84, 560\\ 44, 125\\ 39, 725\\ 49, 435\\ 55, 055\\ 245, 885\\ 7, 975\\ 55, 055\\ 245, 885\\ 7, 975\\ 55, 055\\ 245, 885\\ 7, 975\\ 55, 055\\ 245, 885\\ 7, 975\\ 55, 055\\ 245, 885\\ 7, 975\\ 55, 055\\ 245, 885\\ 7, 975\\ 55, 055\\ 245, 885\\ 7, 975\\ 55, 055\\ 245, 885\\ 7, 975\\ 55, 055\\ 245, 885\\ 7, 975\\ 55, 055\\ 245, 885\\ 7, 7, 680\\ 109, 525\\ 77, 680\\ 109, 525\\ 77, 680\\ 109, 525\\ 77, 680\\ 109, 525\\ 77, 500\\ 25, 785\\ 8, 078\\ 104, 170\\ 114, 329\\ \end{array}$	$\begin{array}{c} 108, 475 \\ 183, 880 \\ 32, 105 \\ 53, 883 \\ 74, 285 \\ 59, 650 \\ 23, 125 \\ 147, 925 \\ 149, 446 \\ 89, 415 \\ 40, 345 \\ 73, 820 \\ 18, 800 \\ 67, 450 \\ 27, 425 \\ 26, 550 \\ 31, 600 \\ 85, 850 \\ 143, 950 \\ 61, 17, 425 \\ 26, 476 \\ 100, 105 \\ 22, 875 \\ 23, 16, 880 \\ 6, 300 \\ 61, 576 \\ 74, 454 \end{array}$	$ \begin{array}{c} 21, 152\\ 36, 514\\ 9, 003\\ 10, 539\\ 88, 090\\ 15, 995\\ 15, 243\\ 10, 710\\ 40, 870\\ 13, 831\\ 20, 725\\ 21, 195\\ 34, 915\\ 10, 690\\ 10, 870\\ 13, 831\\ 20, 725\\ 21, 195\\ 34, 915\\ 10, 690\\ 10, 592\\ 14, 980\\ 16, 905\\ 18, 570\\ 00, 947\\ 1, 220\\ 19, 762\\ 2, 805\\ 6, 025\\ 23, 805\\ 20, 330\\ 20, 300\\ 20, 300\\ 20, 300\\ 20, 300\\ 20, 300\\ 20,$
Jeffermin County	Common common of	178, 869	48, 040	8, 188	14, 879	17, 945	89, 030	6, 313	43, 964	8, 523	15, 991, 824	4, 313, 158	2, 887, 227	802, 326
Product L	28 128 29 195	2, 145 5, 123 1, 963 7, 696	615 1, 232 500 1, 342	2 84 11 20	2 399 167 617	503 715 140 1, 335	206 2, 062 254 836	288 105 10 232	260 291 730 2, 769	129 155 241 275	96, 880 645, 850 62, 260 165, 450	86, 450 161, 885 20, 610 58, 175	26, 300 121, 600 16, 315 44, 900	8, 420 37, 088 7, 970 14, 250

NUMBER OF FARMS, FARM ACREAGE, AND SPECIFIED FARM VALUES, BY COUNTIES AND MINOR CIVIL DIVISIONS: 1930—Continued

		ALL LA	ND IN FAI	RMS, AP	RIL 1, 19				to use in	1929	SPECIFIED	FARM VAL	UES, APRIL	1, 1930
	Num- ber of		· · ·	op land			sture land							
COUNTY AND MINOR CIVIL DIVISION	farms April 1, 1930	All land in farms	Crops har- vested	Crop failure	Idle or fallow	Plow- able	Wood- land	All	Wood- land not used for pasture	All other land in farms	Farm land and buildings	All farm buildings	Farmers' dwellings	Farm imple- ments and ma- chinery
		(acres)	(acres)	(acres)	(acres)	(acres)	(acres)	(acres)	(acres)	(acres)	(dollars)	(dollars)	(dollars)	(dollars)
Jefferson County-														
Continued. Predict 5	109 111	5, 436 6, 169 973	924 1,791 468	230 227 39	980 747 106	1,076 669	236 688	37 488	1, 782 647	171 912	187, 300 209, 600	84, 805 88, 740	68, 550 58, 735	19, 659 14, 690 11, 892
Precinct 8	46 54 69	2, 764 1, 577	631 538	7 103	100 24 72	31 330 581	174 1, 361 157	31 118	42 153	82 258 8	226, 895 378, 144 763, 575	69, 150 87, 300 186, 975	54, 650 61, 625 86, 075	13, 005 31, 543
Precinct 10 Precinct 11	18 82	144 4, 830 6, 402	86 1,394	16 12 43	4 104	16 1,177 271	5 1, 313 296	400	362	17 68	193, 650 753, 750	47, 550 158, 475	32, 250 87, 822	13, 975 42, 155 11, 667
Precinct 12	100 122 103	8, 661 8, 039	2,253 2,403 1,342	127 18	556 839 1, 126	1,468	1,232 1,335	57 4 79	2, 651 2, 441 3, 160	275 147 328	359, 550 829, 350 776, 750	103, 325 198, 700 184, 850	68, 910 92, 450 116, 100	26, 760 53, 565
Precinct 15 Precinct 16	171 148	10, 634 13, 278	2,354 2,492	$ 152 \\ 348 \\ 267 $	1, 208 594	1, 099 923	1, 307 5, 909	188 403	3,879 2,288	447 321	722, 750 340, 775	163, 041 110, 875	117, 995 80, 225 55, 200	16, 680 11, 760 9, 395
Precinct 17 Precinct 18	113 36 13	5,008 1,054 613	1, 916 302 147	93 35	423 81 29	308 210 176	1, 015 67 120	18 25	1, 077 232	2 51 81	256,000 55,450 18,300	65, 575 17, 100 10, 700	11,005 6,600	1,634 1,115
Precinct 20 Precinct 22	45 83	3, 199 2, 576	690 109	64	143 87	81 75	1, 521 15	167 1,587	336 575	197 128	626, 960 103, 700	190, 500 64, 625	77, 150 51, 250	49, 581 15, 610
Precinct 23	181 103 7	9, 973 5, 893 263	2,633 1,672 57	71 30	1, 041 157 44	282 266 7	1,879 1,823 20	358 29	3, 186 2, 356 135	523 60	319, 100 563, 125 212, 800	107, 600 123, 970 31, 175	82,675 101,790 9,525	26, 280 22, 479 2, 686
Precinct 18. Precinct 19. Precinct 20. Precinct 21. Precinct 22. Precinct 23. Precinct 24. Precinct 25. Precinct 26. Precinct 27. Precinct 28. Precinct 30. Precinct 30. Precinct 33. Precinct 33. Precinct 35. Precinct 36. Precinct 38. Precinct 38. Precinct 40. Precinct 40.	49 56	4, 289 2, 394	652 480	35	478 557	450 810	307 139	160 10	2, 128 798	114 65	167, 400 72, 595	56, 250 34, 525	39,500 29,000	20, 123 8, 075
Precinct 28	31 30 38	1, 965 935 1, 890	347 503 597	80 56 45	$321 \\ 84 \\ 54$	32 206 316	89 49 314	15 9 140	868 404	213 28 20	71,050 88,600 146,700	31, 200 31, 700 47, 725	20, 825 20, 500 37, 200	9, 145 4, 260 12, 225
Precinct 31	102 129	5, 143 7, 337	951 2, 562	15 83	417 614	244 850	2,008 546	182 25	1, 318 2, 423	8 234	522,750 256,650	142, 450 118, 000	99,500 80,300	24, 745
Precinct 33	9 16	$ 158 \\ 374 \\ 4, 672 $	148 110 1,321	4 22 90	39 56	42 593	3 80 2, 127	116	72 130	3 9 239	51, 100 310, 750 319, 200	18,700 29,600 167,100	13,500 23,250 122,550	26, 325 2, 775 3, 295 29, 015
Precinct 36	58 5 11	4, 072 36 350	30 123	29	2	3 7	179		18	2	9,600 15,740	2,800	2,800	40 2.880
Precinct 39 Precinct 40	95 64	4, 915 2, 079	845 767	89 62	473	211	1,932 209	184 56 100	1,063	168 722	348, 075 513, 700 474, 350	89, 315 88, 950 118, 265	73, 950 73, 115 82, 465	12, 344 10, 660 21, 765
Precinct 41 Precinct 42 Precinct 43	93 45 21	6, 443 1, 740 1, 645	1, 379 331 326	51 16 58	151 29 154	415 320 223	2, 211 648 283	350 20	1, 781	355 46 483	434, 700 62, 000	76,080	60,145 17,000	17,939
		2, 910 121	645 105	83	447	564 8	376	175	401	219 2	1, 213, 450 62, 500	267,800	170,800 3,850 191,150	21, 960 515 54, 925
Precinct 47	$ 169 \\ 38 \\ 111 $	5,059 1,968 4,039	1,497 409 1,263	152 48 134	426 41 453	78 226 157	2,073 751 439	43 16 25	562 398 1, 373	228 79 195	809, 450 124, 900 255, 100	275, 325 55, 400 78, 985	36, 500 54, 650	5,850 17,595
Precinct 51 Precinct 52	50 14	1,644 229	615 122	13 40	$168 \\ 22$	58 7	224 19	20 16	397	149 8	208,700 61,100	39, 450 5, 700	34,005 4,275	5, 265 2, 560 7, 755
Predict 44	6 9 44	270 387 1,406	141 90 450	10	104 140	10 120 61	108 43 382	4 23	1 260	1 25 84	184, 100 144, 200 171, 900	26, 800 45, 212 53, 675	15,300 18,300 26,900	2,526
All other minor civil divs. (6).	3	27	19			3			2	3	23, 500	6, 100	450	40
Lamar County		273, 523	75,065	839	11,062	11, 380	43,008	9,716	108, 399	14, 058	3, 838, 806 397, 990	1,381,816	1,049,842	402, 767
Prec. 1, Vernon Prec. 2, Lawrence Prec. 3, Sizemore Prec. 4, Brown	306 213 120	20, 477 22, 004 12, 680	7,100 4,751 3,323	59 24	496 802 375	575 534 250	2,782 4,221 1,500	1,039 451 1,347	7,707 10,472 5,277	778 714 584	247, 973 118, 150	96, 628 43, 675	70, 500 34, 650	31,956 15,329
Proc. p. 00008	52	15, 339 6, 413	3,925 1,578	20 19	676 326	647 74	2,991	244 64 332	6, 320 2, 559	516 460 204	187, 895 89, 140 130, 725	81, 475 31, 065 42, 130	63, 870 20, 355 30, 775	17,785 9,311 9,986
Prec. 6, Hensen Prec. 7, Millville Prec. 8, Pine Springs	100 181 135	8,888 18,247 16,545	2,737 4,129 3,021	76 81 47	300 937 711	325 485 391	2,045 2,668 2,966	1,807	2, 869 7, 517 8, 839	623 295	227,605 184,780	71, 750	52, 370 42, 955 111, 055	19, 204 17, 787
Prec. 8, Pine Springs Prec. 9, Moscow Prec. 10, Military Springs	291 132	26,088 10,637	8,803 8,379	73	336 625	4,243	1,518 1,607	221 48	9,903 3,671	991	504,230	146, 840 50, 560 70, 175	111,055 38,920 52,455 43,775	38, 219 15, 926 22, 295
Prec. 11, Betts	146	13, 645 12, 491 8, 504	3, 678 2, 867 2, 354 3, 832	63 28 51 53	621 731 340	326 230 192	2, 144 2, 056 961	113 122 398	5, 053 5, 855 3, 282	1, 682 579 924	182, 350 152, 725 125, 414 252, 421	57, 055 44, 595 83, 295	31,182	20,982
Prec. 13, Vail Prec. 14, Millport Prec. 15, Steen	144	10,014 13,715	4,480	53 40 47	626 377	307 895	1,292 2,273	480	2,090 8,967	1, 347 145	169.655	51,920	67, 665 39, 000 50, 225	9,258 11,190
Prec. 16, Strickland Prec. 17, Wilson	194 61 150	16, 995 5, 647	4,435 1,325 3,134	37 28	590 522 669	871 159 211	3, 383 924 2, 361	124 81 271	7, 573 2, 252 6, 123	519 347 978	175,758 62,060 166,773	69, 678 25, 765 63, 560	18,760	33,712 9,645 20,880
Prec. 15, Steen. Prec. 16, Strickland. Prec. 17, Wilson Prec. 18, Ridge. Prec. 19, Bell. Prec. 20, Curry. Prec. 21, Guim.	80 101	13,775 7,106 9,030	1,905 2,630	73	469 421	596 321	2, 361 1, 393 1, 586	483 285	6, 123 1, 942 2, 980 2, 148	245 788	85, 559 152, 355	39, 400 62, 650	28,060 47,775	20,880 12,290 19,025
and the second	۱. · ·	5, 283	1, 679		112	137	1,002	{			89, 518	33, 650 2, 996, 997		12, 932 765, 181
Lauderdale County	5, 246	295, 589	153, 265	2, 231	18, 921	19,054	22, 545 1, 261	8,169		18,874	11, 975, 219	297.600	202,900	68,633
Prec. 2, Rogersville Prec. 3, Lexington	563 471	25, 841 23, 680	16,542	1 37	1,088	2,826	975 2,397	1,203 228 146	5, 492 2, 932 4, 533 1, 794	1,430	1, 223, 565 812, 665	513, 775 227, 150 147, 932	164,660	\$3,840
Prec. 4, Cross Roads. Prec. 5, Green Hill	344 378 284	14,716	9,086 10,216 8 0#1	170 248 70	1, 626 2, 110 1, 135	1,147 961 1,728	348 2,119 805	130 1,297 159	5,954 2,441	884	499, 915 705, 368 687, 850	157,865	1 111 200	
Prec. 7, Killen Prec. 8, Blackburn	284 145 162	16, 173 7, 636 14, 473	9,086 10,216 8,951 3,716 4,728	1 23	530	1,099	805 795 2,756	824	643 3,704	843	802,065	58,725	45, 245 52, 350 87, 700 324, 820 135, 120 91, 305	39, 313 43, 680 7, 999 11, 047 35, 961 123, 607 66, 493 35, 218 55, 325
Prec. 9, St. Florian Prec. 10, Florence	140	10,756 24,383	5,367	197	656 2,233 1,183	628 2,157 1,937	1, 428 2, 470 1, 770	202 276 1,323	1,964 2,226 6,389	500 706 1,477	480,090 2,049,300 995,820 775,735 671,270 233,986	138, 830 423, 855 197, 245 126, 990	87,700 824,820 185,120	50,901 123,607 66,493
Prec. 12, Oakland Prec. 13, Woodland	439 286 243	26, 856 16, 516 10, 859	12,578 10,202 9,034	119	1,602	487 150	960	890	991	1, 265	775,735 671,270	126, 990 124, 675 64, 465		35, 218 55, 325
Prec. 1, Mitchells Prec. 2, Rogersville Prec. 4, Cross Roads Prec. 4, Cross Roads Prec. 5, Green Hill Prec. 6, Genter Star Prec. 7, Killen Prec. 8, Blackburn Prec. 9, St. Florian Prec. 10, Florence Prec. 11, Cloverdale Prec. 12, Oakland Prec. 14, Chapel Prec. 15, Grarelly Springs Prec. 16, Smithsonia.	162 179	11,045 6,837	3,758 4,878	58	558	360 82 176	1,710 160 42	47	3, 598 1, 350 51	163	176,895	46, 660	45, 255	11,072 6,350
Prec. 17, Waterloo Prec. 18, Spains	236	4, 211 17, 785 7, 682	3, 389 5, 847 2, 163	565 379	235 775 187	940 429	1, 252 519	76	1,623	2,603	514,500	97, 275	1 75.800	21,322
Prec. 19, Atlas	136	7, 241	3, 593	18	1 279	754	1 728		1 1,076	793	183, 547	41, 975	31,060	5,623

NUMBER OF FARMS, FARM ACREAGE, AND SPECIFIED FARM VALUES, BY COUNTIES AND MINOR CIVIL DIVISIONS: 1930—Continued

			LAND 18	Farms	, APRIL)	1, 1930, ((LANN)	FIED A	acordan Cordan	46 TO DI	#E IN 11	29	SPEC	CIFIED FA	RM V.	ALUES, AP	RIL 1, 1930
COUNTY AND MEMOR CEVEL REFERENCE	Num ber of farms A well			Crop I	iaad		Pas	sture la	ınd							1	1
And a see And a Stolen Vide	April L 1939	All lam in farm	s Croj har veste	od fail	ure Idle	or Ple pw sb		Wood land	- All othe		not i for la	All other ind in arms	Farm 1 and buildin		l farm Idings		
. Lawrence County		(acres) 274, 87	and a second	and the second second	erender. entrepension	in the second second	10,000,000 from	(acres)		8) (acr	es) (ucres)	(dollar	(8) (da	llars)	(dollars) (dollars)
Prot. 1, Rillsborn Prot. 2, Countingd	344	17,42	8 11,7		179 14,6		258 961	27, 796				4, 373	10, 562,	075 2,4	32, 482	1, 727, 02	4 737, 700
Pres. 3, Red Bank Pres. 4, Montalain Home. Pres. 4, Montalain Home. Pres. 6, Montalain Home. Pres. 7, Mouthen Pres. 8, Pinhook Pres. 10, Morris Chapel Pres. 11, Multch. Pres. 12, Kitchens. Pres. 14, Elastwa Pres. 14, Monthelain. Pres. 15, Mount Moriah. Pres. 18, Chaityheats Springe	446 1777 3961 3967 - 259 - 259 - 259 - 266 199 - 266 - 2	24, 269 24, 269 34, 366 34, 326 255, 434 255, 434 255, 434 255, 434 265, 434 14, 146 14, 146 14, 146 14, 146 14, 746 5, 2597 8, 767	8 14,9 6 11, 1 1, 8 9 12, 1 12, 12, 12 12, 12, 12 12, 12, 12 12, 12		81 1, 20 65 1, 11 70 34 255 1, 24 254 1, 28 1, 28 1, 28 81 1, 28 51 78 53 1, 30 44 39 53 1, 30 4 379 3 36 15 15	35 1, 36 1, 36 2, 38 2, 38 2, 38 2, 38 2, 39 1, 4, 1 39 1, 41 8 39 1, 41 8 39 1, 6 6 5 6 6 1, 6 1, 1 1	328 367 403 374 143 129 157 157 157 159 409 800 500 81 96 84	$\begin{array}{c} \mathbf{i}, 137\\ 606\\ 3, 606\\ 208\\ 1, 679\\ \mathbf{i}, 868\\ 2, 824\\ 2, 638\\ 1, 354\\ 1, 861\\ 1, 721\\ 621\\ 1, 624\\ 2, 396\\ 964\\ 1, 163\\ 1, 124 \end{array}$	30 34 6 66 85		154 479 591 026 790 908 888 888 974 955 576 '13	371 1, 844 818 1, 072 3, 490 488 379 269 467 793 284 427 255	743, - 894, 1 338, (718, 4 711, 1 1, 246, 5 5, 553, 2 312, 9 124, 3 412, 0 575, 0 302, 0 147, 0 208, 83	$\begin{array}{c c c c c c c c c c c c c c c c c c c $	55, 305 74, 598 5, 625 13, 095 9, 840 9, 135 2, 965 7, 450 4, 132 9, 342 9, 342 9, 490 8, 155 2, 555 2, 555 2, 540 5, 065 5, 065	91, 61 138, 32 152, 19 42, 38 86, 46 157, 96 227, 74 206, 10 64, 30 108, 65 76, 24 20, 90 80, 32 91, 59 50, 800 23, 700 47, 650	$\begin{array}{cccccccccccccccccccccccccccccccccccc$
Lee County Prec 1, Benjah		970, 000	54,87	0 87	5 29, 52	5 25, 21	85 4	19, 108	11, 435	40, 1	99 14	793	5, 654, 68	1			
Pres. 2, Openiasia Pres. 3, Ridge Grove Pres. 4, Rozana Pres. 5, Loachapoka Pres. 6, Aubarna Pres. 7, Grabaans Store Pres. 8, Salem Pres. 9, Prince Crossroads Pres. 19, Principal Pres. 12, Magadows Cross- pres. 13, Magadows Cross- pres. 13, Magadows Cross- pres. 13, Playda Mill Pres. 14, Storyda Mill	234 161 335 381 326 198 199 3 140 3	11, 677 32, 623 23, 769 13, 372 25, 552 31, 859 26, 854 26, 856 16, 656 282 14, 672 15, 677	3, 72, 12, 68 8, 67, 6, 64 10, 35 11, 64 12, 46 7, 284 6, 284 28 5, 240	1 236 148 47 80 37 18 56 20	9 3, 525 9 1, 748 8 1, 145 7 3, 569 7 3, 269 1, 639 1, 769 - 1, 158	2,53 2,10 2,00 5,52 40 1,58	10 19 19 19 19 19 19 19 19 19 19 19 19 19	1. 253 5. 941 3. 666 1. 347 4. 016 5. 536 8. 218 4. 255 2. 455 50 2. 795	30 934 1, 698 444 471 561 2, 567 467 566 1, 692	I, 2 5, 4 1, 8 1, 34 5, 64 4, 78 2, 35 4, 78 2, 35 4, 50 2, 74 1, 57	03 66 1, 78 3, 94 35 91 99 99 99	713 477 902 224 567 608 379 813 948 858	216, 75 890, 16 441, 24 222, 20 626, 00 847, 94 599, 54, 359, 54, 295, 711 16, 00 279, 236	i0 89 i8 341 5 156 15 96 14 174 5 337 5 188 9 141 0 113	935 460 635 155 710 745 940 945	1,424,706 59,401 220,800 104,600 70,930 125,870 221,645 148,740 102,080 79,355 4,650 52,600	343, 592 11, 750 45, 394 20, 908 13, 744 32, 510 55, 929 38, 772 23, 387 22, 914 1, 650 7, 650
Pret. 14, Statistics Station	181	16, 842 16, 739	4, 389 5, 204 4, 307	60 23 51	2, 383	2, 114 2, 074 2, 038	5 2	3, 155 2, 7#8 3, 631	1, 239 149 626	3, 23 3, 29 2, 07	0	606 929 769	205, 78(227, 059 436, 900	0 85, 9 85.	650 100	61, 850 60, 110 112, 075	7, 630 23, 030 17, 175 28, 799
Banna 2 1 12		205, 621 37, 146	181, 945 23, 537	1,835	9, 6 87 810	20, 404		, 988	ð, 839	82, 77	3 18,	585 1	3, 487, 003	3, 528,	545	2, 448, 186	920, 998
Pres. 1. Athenia. Pres. 2. Shouthord Pros. 3. Shouthord Pros. 4. Petitusoville Pros. 5. Githeriskorn Pros. 7. Pinaoani Pros. 7. Pinaoani Pres. 4. Big Creeck Pres. 40. Georgia. Pres. 10. Blough Pres. 13. Gitough Pres. 13. Gitough Pres. 13. Gitough Pres. 14. Quild Nume Pres. 4. Quild Nume Pres. 4. Quild Nume	623 3309 4000 613 176 2400 2400 2400 2400 2400 2400 2400 240	28, 519 28, 734 7, 383 11, 380 17, 496 18, 774 18, 774 18, 382 20, 197 20, 209 10, 201 14, 684 14, 723 14, 311	21, 486 14, 598 4, 489 5, 265 8, 128 7, 269 11, 481 13, 428 14, 194 11, 269 9, 274 19, 558 16, 296 9, 729	22 386 199 182 85 171 28 281 2 14 82 64	517 460 291 1, 762 1, 865 1, 487 376 184 1, 221 801 31 69 210 153	$\begin{array}{c} 1,612\\ 1,102\\ 2,311\\ 1,291\\ 1,291\\ 1,992\\ 4,512\\ 1,003\\ 406\\ 406\\ 406\\ 1,872\\ \end{array}$. 666 . 706 . 233 . 423 . 862 . 107 . 510 . 932 . 983 . 498 . 190 . 064 . 207 . 073 . 029	929 550 693 225 226 29 925 375 444 717 250 30 11 11 82 359	3, 701 1, 824 3, 665 3, 947 2, 253 4, 160 2, 665 803 2, 926 247		41 62 15 57 68 50 41 90 71 1 86 1 44 1 57	2, 328, 028 1, 378, 350 1, 155, 530 221, 885 483, 525 682, 070 434, 960 916, 735 1, 309, 996 1, 297, 675 418, 410 644, 800 886, 125	423, 352, 63, 95, 248, 173, 192, 214, 288, 223, 4 78, 4 113, 8 291, 1	750 074 260 245 220 550 075 220 550 075 285 900 75 35 60	$\begin{array}{r} 447, 420\\ 300, 240\\ 227, 434\\ 47, 060\\ 67, 313\\ 180, 580\\ 120, 425\\ 132, 175\\ 132, 175\\ 132, 175\\ 132, 175\\ 160, 650\\ 48, 125\\ 160, 650\\ 48, 125\\ 70, 700\\ 150, 040\\ \end{array}$	126, 973 88, 900 52, 382 25, 930 77, 635 30, 925 64, 070 60, 230 69, 103 81, 414 38, 625 46, 470 66, 085
Lowndos County		8776, 687	100, 555	1, 858	16, 058	46, 060	39, 7	786 3	1,036				689, 498	159, 1		126, 509	43, 161
Proc. 26, Okeno Creek. Proc. 37, Pinthaia. Proc. 37, Pinthaia. Proc. 38, St. Cowriteshoro. Proc. 28, Wieles Hall. Proc. 21, Wyndham. Maun County.	2177 1721 1200 1998 2008 2008 2008 2009 1448	6, 392 11, 698 18, 287 14, 898 14, 899 14, 899 14, 899 14, 899 14, 899 14, 899 14, 899 14, 899 14, 899 14, 897 15, 897 15, 897 15, 897 16,	2, 634 6, 329 9, 735 1, 246 1, 154 1, 235 4, 125 1, 246 1, 154 1, 235 4, 125 1, 235 4, 125 1, 235 4, 125 1, 235 4, 125 1, 235 1, 235	6655 90 17		224 565 585 445 1,001 1,448 1,005 1,203 4,342 6,250 1,203 4,342 6,125 6,125 7,307 191 832 1,156	7 1, 0 4, 1 1, 0 1, 4 1, 5 3, 4 1, 5 2, 91 1, 66 1, 21 57 7, 52 1, 90 1, 486 1, 486 1, 486	772 740 61 2 440 2440 2440 2440 2440 234 20 6, 29 1, 19 2, 53 5, 30 1, 22 44 31 1, 5 5 31 1, 5 5 31 1, 5 5 30 1, 5 5 30 1, 5 5 30 1, 5 5 5 7 1, 1, 1, 1, 1, 1, 1, 1, 1, 1,	528 718 718 718 718 718 718 718 71	23, 244 700 1, 939 1, 074 526 1, 218 1, 828 1, 828 1, 828 1, 828 1, 828 1, 828 1, 352 247 1, 018 372 247 1, 018 372 1, 007 4, 725 1, 100 1, 336 1, 335 1, 335	18,88 23 44 99 1,18 27 2 1, 9 54 731 458 9322 616 714 7733 164 1,255 427	390055555	, 778, 243 148, 910 267, 726 290, 694 323, 900 44, 225 71, 660 63, 915 74, 000 2201, 485 225, 223 393, 640 123, 516 2261, 110 152, 555 357, 670 162, 840 147, 820 149, 290	1, 692, 44 57, 90 56, 77 85, 22 99, 55 16, 44 21, 29 20, 44 24, 12 85, 28 107, 44 285, 28 107, 44 102, 300 31, 960 67, 177 122, 377 75, 673 182, 640 252, 420 06, 300 80, 282 43, 005		$\begin{array}{c} 126, 129\\ 36, 550\\ 00, 405\\ 00, 405\\ 00, 405\\ 00, 405\\ 00, 405\\ 00, 405\\ 00, 405\\ 00, 405\\ 00, 905\\ 15, 745\\ 13, 150\\ 15, 745\\ 50, 995\\ 80, 920\\ 54, 672\\ 24, 808\\ 45, 000\\ 94, 445\\ 46, 350\\ 00, 670\\ 40, 580\\ 01, 670\\ 40, 580\\ 11, 582\\ 30, 410\\ \end{array}$	878, 195 13, 475 14, 074 38, 413 39, 015 6, 429 7, 953 2, 416 2, 947 10, 175 15, 120 14, 075 15, 120 14, 301 19, 770 21, 999 52, 938 16, 932 24, 935 16, 935 18, 835 18, 835 18, 835 19, 930 18, 835 19, 930 19, 930 10, 175 10, 195 10, 105 10, 10
Pres. 1, Tunkensen	man Barrow	6, 204		*******			27, 28(8 8, 6	877 1	6, 813	15, 442	l		l, 860, 748			
Proc. 3, Lattic Terns. Proc. 3, Society Fill Proc. 4, Warrian Stand Proc. 4, Warrian Stand Proc. 4, Entance Cut. Proc. 7, Cross Keys Proc. 7, Cross Keys Proc. 4, La Place Proc. 40, La Place		4, 616 3, 715 5, 626 5, 601 1, 915 1, 915 1, 729 1,	6, 801 11, 306 11, 965 2, 40, 316 5, 236 9, 136	17 70 1 972 1 219 1 254 961 228	615 , 844 , 671 , 965 432 438	2, 326 1, 357 739 6, 028 1, 014 1, 014 1, 274 555 644 1, 234 991	3,995 1,437 1,437 1,438 563 236 598 3,614 4,318 6,461		204 -12 -88 -04 -98 -27 -12	3, 128 2, 383 2, 650 998 278 557 1, 180 2, 973 2, 185 472	5, 949 513 558 1, 035 901 478 1, 090 3, 443 849 326	1, 21 28 48 56 23 17 44 61 1, 41	16, 365 52, 365 55, 075 57, 710 58, 030 5, 440 1, 730 0, 530	330, 157 75, 110 197, 986 233, 320 79, 195 50, 235 147, 000 191, 370 444, 585 111, 785	20 5 14 15 5 8 10 11 11 84	2, 430 5, 985 5, 575 3, 005 3, 205 8, 170 8, 920 5, 080 6, 845	447, 364 62, 117 31, 500 40, 012 001, 483 30, 403 6, 154 29, 878 83, 247 81, 431 31, 079

NUMBER OF FARMS, FARM ACREAGE, AND SPECIFIED FARM VALUES, BY COUNTIES AND MINOR CIVIL DIVISIONS: 1930-Continued

	1	1								<u></u>	h			
	Num-	ALL L	ND IN FA	RM5, AI	RIL 1, 19	80, CLA85	IFIED ACC	ORDING	TO USE IN	1929	SPECIFIEI	FARM VAL	UES, APRIL	1, 1930
COUNTY AND MINOR CIVIL DIVISION	ber of farms April 1, 1930	All land in farms	Crops har-	Crop	Idle or fallow	Pa Plow- able	sture land	All	Wood- land not used for pasture	All other land in farms	Farm land and buildings	All farm buildings	Farmers' dwellings	Farm imple- ments and ma-
		(acres)	vested (acres)	(acres)	(acres)	(acres)	land (acres)	other (acres)	(acres)	(acres)	(dollars)	(dollars)	(dollars)	chinery (dollars)
Madison County	7, 178	387, 270	221, 785	18, 316	14,922	21, 983	29, 218	6,678	52, 907	21, 511	17, 136, 487	4, 168, 439	2, 873, 215	1, 168, 292
Prec. 1, Huntsville Prec. 2, New Market Prec. 3, Maysville Prec. 4, Colliers Prec. 6, Vienna Prec. 6, Whitesburg Prec. 7, Lincoln Prec. 8, Madison Prec. 9, Olutsville Prec. 10, Madison Cross- rec. 90	425 251 414 268 695 34 839 428	25, 913 17, 199 23, 852 13, 030 11, 815 31, 895 2, 824 31, 422 23, 382	15,002 6,941 10,532 6,227 6,502 21,820 1,677 24,801 13,335	508 596 2, 088 1, 687 2, 291 3, 314 145 252 218	820 1, 027 1, 584 222 208 539 285 947 450	1, 312 1, 524 1, 200 453 175 550 255 551 707	2, 508 1, 401 837 1, 977 1, 365 1, 915 165 2, 198 1, 682	576 470 689 416 100 496 14 121 483	3, 621 4, 405 4, 978 1, 320 256 1, 456 86 714 4, 898	1, 566 775 1, 944 728 918 1, 805 197 1, 838 1, 609	1, 674, 930 679, 386 917, 703 617, 992 626, 933 1, 212, 400 345, 170 1, 130, 362 878, 060	438, 270 170, 305 219, 350 185, 036 179, 265 231, 350 140, 500 265, 000 232, 335	$\begin{array}{c} 293,790\\ 124,930\\ 163,025\\ 100,140\\ 122,885\\ 163,085\\ 108,950\\ 198,655\\ 166,675\end{array}$	83, 057 38, 517 64, 471 62, 840 40, 861 89, 294 31, 085 74, 981 80, 920
roads	535 390	34, 147 20, 021 23, 273 10, 507 3, 656 8, 702 14, 487 10, 335 2, 905 14, 763 2, 386 10, 515 15, 381 14, 098 2, 162	$\begin{array}{c} 20,409\\ 18,052\\ 14,366\\ 5,644\\ 757\\ 3,552\\ 7,939\\ 4,801\\ 1,184\\ 8,336\\ 1,677\\ 13,834\\ 4,476\\ 8,448\\ 1,413\\ \end{array}$	288 820 978 19 1,449 762 168 381 603 74 37 458 301 53	1,003 2,356 627 39 132 583 851 831 21 468 26 77 759 870 197	4, 522 1, 978 1, 461 261 261 1, 513 20 1, 548 87 483 905 987 131	2,020 2,562 2,013 1,275 720 857 1,078 253 280 267 953 1,010 952 87	245 423 34 414 286 14 66 43 142 24 872 317 330 103	$\begin{array}{c} 5, 371\\ 2,008\\ 3,076\\ 1,243\\ 1,689\\ 1,382\\ 1,068\\ 2,692\\ 832\\ 2,027\\ 832\\ 2,027\\ 500\\ 828\\ 1,483\\ 165\end{array}$	289 1, 422 508 508 322 1, 202 1, 421 1, 202 1, 422 1, 422 1, 422 1, 422 1, 422 1, 422 1, 208 1, 422 1, 208 1, 422 1, 208 1, 207 1, 108 1, 207 1, 108 1, 207 1, 207	$\begin{array}{c} 1, 384, 719\\ 1, 442, 025\\ 442, 025\\ 72, 920\\ 408, 405\\ 675, 350\\ 380, 705\\ 675, 350\\ 791, 240\\ 239, 423\\ 765, 026\\ 442, 595\\ 633, 675\\ 220, 073\\ \end{array}$	$\begin{array}{c} 316, 985\\ 338, 490\\ 220, 840\\ 112, 800\\ 112, 800\\ 112, 800\\ 111, 875\\ 95, 500\\ 21, 205\\ 206, 025\\ 51, 950\\ 180, 395\\ 108, 195\\ 158, 528\\ 30, 850\\ \end{array}$	215, 510 232, 220 137, 735 83, 600 8, 455 66, 125 123, 050 63, 225 124, 055 124, 055 124, 055 29, 710 126, 860 75, 835 108, 305 14, 350	$\begin{array}{c} 96,000\\ 98,477\\ 04,562\\ 23,308\\ 2,935\\ 26,810\\ 45,280\\ 49,005\\ 10,924\\ 40,899\\ 13,509\\ 47,030\\ 35,545\\ 24,565\\ 17,327\\ \end{array}$
Marengo County	8, 503	387, 095	133, 119	2, 950	17, 270	52, 415	63, 578	20, 330	67, 583	29, 850	8, 500, 385	2, 539, 016	1, 722, 143	605, 282
Prec. 1, Macon Prec. 2, Demopolis Prec. 3, Jefferson Prec. 4, Spring Hill Prec. 5, Dayton Prec. 6, Faunsdale Prec. 7, McKinley Prec. 8, Linden Prec. 9, Hills Prec. 10, Nanafala Prec. 11, Dixons Mills Prec. 12, Shiloh Prec. 13, Magnolia Prec. 14, Horse Creek Prec. 16, Sweetwater Prec. 17, Hoboken Prec. 19, Thomaston Prec. 20, Myrtlewood	248 209 231 328 326	$\begin{array}{c} 22, 121\\ 20, 114\\ 32, 032\\ 7, 702\\ 18, 189\\ 22, 491\\ 14, 904\\ 30, 207\\ 12, 277\\ 13, 977\\ 17, 328\\ 41, 159\\ 14, 554\\ 17, 406\\ 16, 114\\ 19, 098\\ 10, 181\\ 12, 024\\ 23, 990\\ 11, 077\\ \end{array}$	$\begin{array}{c} 9,213\\ 9,912\\ 12,975\\ 3,030\\ 0,845\\ 17,606\\ 6,372\\ 10,037\\ 3,981\\ 5,011\\ 3,801\\ 5,011\\ 3,801\\ 3,708\\ 4,906\\ 1,643\\ 2,650\\ 8,202\\ 2,509 \end{array}$	24 193 6900 35 50 35 80 20 49 49 133 213 13 13 69 36 886 286	$\begin{array}{c} 699\\ 641\\ 2,021\\ 675\\ 803\\ 142\\ 1,005\\ 596\\ 95\\ 735\\ 661\\ 1,583\\ 867\\ 779\\ 676\\ 565\\ 2,390\\ 1,452\\ 589\\ \end{array}$	$\begin{array}{c} 8,023\\ 4,319\\ 3,841\\ 754\\ 5,520\\ 3,257\\ 7,777\\ 878\\ 1,070\\ 508\\ 846\\ 1,109\\ 1,126\\ 846\\ 1,099\\ 1,208\\ 1,062\\ 1,064\\ 3,082\\ 1,04\\ 3,346\\ 491 \end{array}$	$\begin{array}{c} 997\\ 1, 910\\ 4, 991\\ 1, 838\\ 512\\ 3, 043\\ 8, 093\\ 7, 976\\ 4, 235\\ 10, 556\\ 1, 321\\ 10, 556\\ 1, 321\\ 3, 112\\ 4, 143\\ 4, 765\\ 2, 408\\ 1, 120\\ 3, 767\\ 2, 725\\ \end{array}$	$\begin{array}{c} 654\\ 1, 285\\ 1, 675\\ 45\\ 3711\\ 2211\\ 334\\ 350\\ 950\\ 1, 478\\ 277\\ 5, 246\\ 794\\ 704\\ 776\\ 2, 471\\ 1883\\ 83\\ 2, 548\\ 662 \end{array}$	$\begin{array}{c} 1,003\\ 669\\ 5,495\\ 1,117\\ 247\\ 909\\ 1,103\\ 6,120\\ 127\\ 7,086\\ 6,634\\ 8,344\\ 8,344\\ 8,344\\ 8,344\\ 8,344\\ 8,344\\ 8,344\\ 8,344\\ 3,360\\ 9,3354\\ 4,389\\ 3,354\\ 4,389\\ 2,526\\ \end{array}$	$\begin{matrix} 1,508\\ 1,185\\ 2,196\\ 550\\ 495\\ 2,196\\ 1,295\\ 3,072\\ 1,201\\ 1,089\\ 8,368\\ 2,375\\ 833\\ 560\\ 1,507\\ 868\\ 3662\\ 441\\ 1,289\end{matrix}$	$\begin{array}{c} 873, 990\\ 952, 947\\ 655, 330\\ 165, 055\\ 407, 775\\ 1, 334, 678\\ 334, 340\\ 638, 177\\ 155, 471\\ 331, 145\\ 266, 734\\ 423, 135\\ 286, 424\\ 166, 865\\ 251, 927\\ 247, 727\\ 125, 945\\ 224, 095\\ 224, 095\\ 546, 610\\ 272, 015\\ \end{array}$	$\begin{array}{c} 135, 800\\ 176, 150\\ 254, 368\\ 66, 750\\ 120, 910\\ 263, 133\\ 122, 170\\ 194, 075\\ 45, 575\\ 45, 575\\ 83, 921\\ 97, 850\\ 95, 965\\ 56, 495\\ 81, 864\\ 109, 070\\ 43, 813\\ 42, 700\\ 186, 932\\ 71, 090\\ \end{array}$	89, 850 93, 055 201, 210 42, 750 9845 197, 625 88, 435 144, 435 73, 747 72, 260 42, 708 73, 747 72, 260 42, 410 59, 840 59, 840 34, 287 27, 730 42, 800 61, 380	$\begin{array}{c} 37,053\\61,190\\59,989\\5,211\\34,430\\67,512\\32,185\\41,193\\15,490\\25,856\\20,151\\26,027\\28,009\\19,210\\22,834\\23,865\\3,394\\40,507\\11,415\\\end{array}$
Marion County	3, 746	306, 974	85, 761	925	14, 334	16, 618	27, 781	5,068	138, 066	18, 421	5, 095, 117	1, 848, 781	1, 348, 105	457, 858
Prec. 1, Hamilton Prec. 2, Rye Prec. 3, Camp Prec. 4, Bexar Prec. 5, Shottsville Prec. 6, Reids Prec. 7, Hackleburg Prec. 9, Kimbrough Prec. 9, Kimbrough Prec. 10, Howells Prec. 11, Pearces Mills Prec. 12, Clarks Prec. 13, Baccus Prec. 14, Winfield Prec. 16, Guin Prec. 16, Guin Prec. 18, Guin Prec. 18, Barnesville Prec. 19, Barnesville Prec. 19, Wiginton	238 297 314 241 186 95	$\begin{array}{c} 30,272\\ 13,004\\ 8,031\\ 19,603\\ 35,304\\ 14,245\\ 18,705\\ 19,344\\ 21,008\\ 19,031\\ 7,764\\ 12,771\\ 12,771\\ 15,621\\ 14,831\\ 14,927\\ 7,962\\ 8,570\\ 9,570\\ 7,255\\ \end{array}$	$\begin{array}{c} 11, 312\\ 3, 252\\ 1, 780\\ 5, 358\\ 5, 854\\ 7, 420\\ 7, 612\\ 5, 133\\ 4, 955\\ 1, 804\\ 8, 293\\ 3, 308\\ 6, 986\\ 4, 430\\ 1, 768\\ 2, 588\\ 2, 545\\ 3, 168\\ \end{array}$	30 1 46 74 12 1 466 16 24 25 5 13 2 126 32 126 33 39 3	$\begin{matrix} 1, 495\\ 708\\ 708\\ 371\\ 609\\ 788\\ 402\\ 375\\ 741\\ 1, 115\\ 528\\ 1, 492\\ 1, 082\\ 1, 115\\ 542\\ 319\\ 737\\ 608\\ 115\\ 15\end{matrix}$	2, 216 755 1, 017 2, 001 552 1, 006 1, 105 485 1, 032 661 826 1, 661 826 1, 661 826 1, 522 826 826 1, 522 826 826 820 599	4,586 1,248 1,818 2,108 2,108 2,206 1,416 1,681 1,602 1,248 1,407 711 711 711 705	412 86 372 611 37 206 381 53 15 157 118 1,078 399 75 542 36	$\begin{matrix} 18, 586\\ 6, 792\\ 4, 394\\ 10, 098\\ 17, 118\\ 5, 588\\ 7, 294\\ 11, 448\\ 8, 391\\ 3, 153\\ 3, 153\\ 3, 153\\ 4, 56\\ 7, 760\\ 4, 636\\ 7, 72\\ 4, 636\\ 7, 72\\ 4, 636\\ 7, 72\\ 4, 636\\ 7, 72\\ 3, 478\\ 2, 548\\ \end{matrix}$	635 188 184 443 9,071 34 98 98 379 2,356 195 326 919 919 919 2906 206 735 81	$\begin{array}{c} 737, 856\\ 186, 150\\ 83, 995\\ 203, 730\\ 365, 443\\ 264, 225\\ 441, 935\\ 620, 280\\ 291, 504\\ 211, 120\\ 102, 670\\ 107, 425\\ 215, 300\\ 466, 105\\ 329, 145\\ 73, 085\\ 125, 000\\ 140, 300\\ 169, 250\\ \end{array}$	249, 345 84, 130 65, 105 76, 725 102, 71 <i>k</i> 145, 160 80, 655 40, 655 44, 950 59, 206 76, 575 180, 596 132, 930 23, 625 45, 7075 48, 875 60, 735	$186, 410 \\ 64, 169 \\ 21, 165 \\ 49, 580 \\ 53, 585 \\ 53, 585 \\ 74, 110 \\ 104, 545 \\ 130, 096 \\ 105, 575 \\ 46, 520 \\ 45, 320 \\ 83, 410 \\ 145, 560 \\ 100, 875 \\ 22, 200 \\ 43, 140 \\ 32, 275 \\ 48, 330 \\ 144, 340 \\ 144, 340 \\ $	48, 108 23, 967 11, 769 21, 765 20, 769 21, 765 20, 769 27, 716 50, 622 27, 716 50, 622 21, 405 25, 450 27, 730 21, 807 6, 115 22, 838 16, 644 21, 123
Marshall County	8, 279	302, 657	163, 380	4, 017	8, 232	13, 264	21,823	10, 665	78, 344	12, 934	14, 154, 483	3, 679, 746	2, 687, 174	889, 532
Prec. 1, Guntersville Prec. 2, Grossroads Prec. 3, Big Springs Prec. 4, Albertville Prec. 6, Wakefield Prec. 7, Claysville Prec. 8, Bosharts Prec. 9, Kennamers Prec. 10, Honeycomb Prec. 12, Oleander Prec. 12, Oleander Prec. 14, Warrenton Prec. 16, Red Hill	$\begin{array}{c} 53\\ 82\\ 54\\ 530\\ 226\\ 131\\ 167\\ 138\\ 89\\ 61\\ 147\\ 251\\ 316\\ 173\\ 112\\ \end{array}$	$\begin{array}{c} 2,473\\ 5,432\\ 3,268\\ 18,144\\ 10,307\\ 4,152\\ 10,413\\ 11,051\\ 9,504\\ 5,607\\ 9,978\\ 17,903\\ 10,965\\ 9,782\\ 6,493\\ \end{array}$	873 2,096 1,148 13,403 5,755 3,528 5,555 4,754 1,815 1,611 4,388 5,448 7,449 3,855 2,709	642 135 182 9 280 57 727 45 34 391 85	236 479 166 191 228 350 359 33 166 248 769 236 492 116	61 283 321 959 150 125 403 73 285 31 98 378 378 378 378 3716	194 844 164 600 589 160 1,005 431 533 307 783 2,348 1,007 1,041 600	142 106 24 1,012 722 70 687 872 33 520 467 1,009 118 128 159	$\begin{array}{c} 244\\ 1, 189\\ 996\\ 1, 213\\ 2, 529\\ 4, 216\\ 4, 216\\ 4, 216\\ 5, 959\\ 2, 839\\ 3, 806\\ 7, 602\\ 1, 064\\ 3, 316\\ 1, 708\\ \end{array}$	81 300 257 757 334 246 251 289 119 73 188 304 285 216 334	$\begin{array}{c} 193, 155\\ 182, 350\\ 127, 420\\ 1, 948, 000\\ 581, 442\\ 140, 381\\ 485, 935\\ 1483, 005\\ 138, 840\\ 233, 930\\ 374, 907\\ 628, 176\\ 405, 070\\ 235, 989\\ \end{array}$	$\begin{array}{c} 37, 550\\ 40, 375\\ 31, 730\\ 494, 005\\ 148, 175\\ 34, 230\\ 80, 485\\ 73, 415\\ 45, 550\\ 32, 020\\ 61, 555\\ 84, 175\\ 137, 250\\ 76, 740\\ 60, 235\\ \end{array}$	26, 375 23, 480 20, 440 353, 365 98, 000 29, 401 52, 925 47, 305 29, 625 29, 225 46, 210 58, 595 97, 750 51, 945 48, 705	$\begin{array}{c} 9, 115\\ 12, 465\\ 15, 066\\ 78, 670\\ 34, 155\\ 15, 161\\ 25, 610\\ 42, 872\\ 16, 972\\ 13, 259\\ 22, 381\\ 22, 378\\ 14, 975\\ 25, 015\\ 24, 500\end{array}$

¹ Precincts: 24, West Huntsville; and 25, Merrimack.

NUMBER OF FARMS, FARM ACREAGE, AND SPECIFIED FARM VALUES, BY COUNTIES AND MINOR CIVIL DIVISIONS: 1930—Continued

					V 10101	ND: 1V								
	1	ALL LA	ND IN FAI	lms, Afi	RHL 1, 19	99, CLASSI	FIED ACC)RDING 7	o use in	1929	SPECIFIED	FARM VAL	UES, APRIL	1, 1930
COUNTY AND MINOR CIVIL DIVERSIN	Num ber of farms April 1, 1930	All had	Crops	op land Crop	Idle or	Pa Plow-	sture land Wood-	I All	Wood- land not used for pasture	All other land in farms	Farm land and buildings	All farm buildings	Farmers' dwellings	Farm imple- ments and ma- chinery
	1930		bar- vested	failure	fallow	able	land	other	- -	(acres)	(dollars)	(dollars)	(dollars)	(dollars)
The second design of the second se		(acres)	(aeres)	(acres)	<u>(06768)</u>	(acres)	(acres)	(acres)	(acres)	(40708)	(4001418)	(1001210)		
Marshall County	401 181 287 211 265 280 286 214 294	19, 625 5, 712 13, 496 12, 426 13, 446 12, 426 13, 446 7, 286 12, 491 14, 56 2, 261 14, 56 2, 386 14, 56 3, 324	12,096 4,091 9,641 3,522 19,536 3,991 7,252 4,872 5,647 5,340 5,497 2,675	27 41 71 32 3 5 11 102 235 45 15 451 23 35 57	186 95 759 272 18 125 440 445 279 42 483 26 22 840	1, 254 549 960 643 45 473 262 124 86 507 889 1, 192 1, 058 214	1, 429 131 2, 270 486 314 510 682 842 574 409 1, 065 1, 573 227 609	251 31 89 76 1,690 409 812 405 404 18 40 100 122 87	2, 698 30 5, 260 6, 595 2, 184 2, 196 2, 535 3, 794 1, 639 4, 349 3, 202 829 8, 722	1, 084 744 499 672 267 487 283 440 424 293 2, 932 209 120	945, 260 196, 745 915, 860 227, 582 1, 228, 956 638, 385 359, 030 462, 305 462, 305 462, 305 591, 300 385, 055 682, 175 227, 610	279, 425 62, 588 236, 495 66, 318 489, 225 87, 310 188, 680 77, 305 103, 125 144, 225 173, 875 98, 550 183, 800 44, 735	209, 690 52, 577 171, 425 46, 743 381, 508 88, 185 135, 500 61, 650 74, 100 107, 000 142, 430 71, 110 136, 125 32, 635	85, 464 17, 015 38, 778 13, 610 115, 189 18, 305 43, 000 19, 714 20, 730 24, 444 26, 682 34, 885 33, 830 19, 323
Mobile County	1, 057	118, 610	40, 605	823	7, 877	4, 313	21, 082	2, 183	25, 886	15, 241	9, 422, 774	2, 624, 864	1, 704, 867	674, 737 3, 122
Pres. 1. Citromedie Pres. 2. Mount Vernon and Calvert. Pres. 3. Andrew Malones. Pres. 4. Andrew Malones. Pres. 6. Cal Grove Pres. 7. Wilmer. Pres. 3. Carvers.	147 9 36 19 61 31	12,705 2,821 4,422 3,344 1,284 5,828 1,360	2,639 705 1,195 945 187 1,713 578	104 2 19 27 17	881 42 122 66 8 57 179	288 93 71 20 150 36	8, 083 510 124 15 599 381	14 12 479 300 84	203 300 1,993 2,010 723 2,860 239	491 941 118 128 21 422 46	490, 007 46, 900 113, 275 102, 300 21, 900 200, 690 103, 950	$135,850\\11,720\\51,550\\30,375\\6,700\\52,152\\45,450$	114, 585 5, 600 39, 450 20, 950 4, 025 39, 787 34, 450	4, 925 9, 830 6, 340 921 13, 295 10, 935
Proc. 9, Whistler and Pla- band Proc. 19, Toulminville and	15	264	72		89	7	159	15	. 1	21	74, 400	33, 900	22, 550	2,715
Prichard Pres. B., Crichton Pres. 23, Spring Ellit. Pres. 23, Wheelerville. Pres. 24, Wheelerville. Pres. 16, Grazof Bay and	26 10 59 57 40	869 1, 262 2, 635 3, 352 8, 118	241 283 569 740 2, 444	2 111 12 1	79 174 169 569 267	27 124 305 74 42	19 337 325 498 164	161 14 75	1 339 1,256 287	36 1 914 183 4, 838	118, 680 387, 000 743, 500 264, 900 527, 820	56, 250 136, 700 276, 125 85, 400 72, 100	35, 500 25, 750 169, 250 59, 675 22, 470	6, 308 24, 635 71, 470 13, 985 35, 650
Union Church Pres. 16, 81. Elmo and Ir-	230	14, 792	6,492	25	1,143	124	898	160	3, 763	2, 187	1, 165, 820	330, 430	261, 280	51, 368 78, 347
vingies Pres. 17, Theodore Pres. 28, Bayou Le Batre Pres. 28, Steeleys Pres. 21, Red Store and Har-	6	12,914 10,449 1,503 300	4,840 6,142 290 189	35	787 798 57 58	281 513 98 82	2,033 1,275 706 20	61 17 20	4,080 834 57 107 517	771 816 395 19 491	771, 340 1, 550, 750 195, 000 84, 407 635, 020	249, 490 280, 487 80, 100 20, 650 217, 200	163, 665 165, 895 66, 650 14, 800 128, 800	65, 188 6, 640 9, 087 41, 015
varda Prec. 22, Benrds Mill Prec. 23, Alonzo Thomas	1	4, 473 2, 294	1, 755 1, 296	98 14	345 60	413 94	606 183	248 3	183	461	571, 125	130,650	99,150	20,041
 Store Proc. 24, Houry Pierces. Proc. 25, Coden. Proc. 25, Crawfords. Proc. 25, Chunchuth. Proc. 23, Dawes. Mobile city. All other minor civil divs. (5) 	201 588 403 403	472 6,945 1,007 4,174 3,581 3,683 200 2,684	227 3, 153 425 1, 192 1, 196 949 72 77	20 28 4 28 10 107 12	54 191 90 641 69 851 44 17	44 116 158 115 64 123 45 20	25 1, 392 197 1, 245 103 901 27 252	47 39 299 69 30 34	40 1, 781 84 218 1, 225 639 14 2, 000	5 245 49 426 845 92 7 272	80, 050 275, 960 78, 600 277, 750 76, 360 250, 100 167, 670 47, 500	23, 155 71, 040 29, 200 93, 450 24, 440 45, 210 15, 790 18, 800	12,870 45,905 22,225 58,325 15,225 30,725 10,950 14,300	4,630 31,822 8,603 28,770 4,965 13,035 5,295 1,800
Mennee County		318, 403	106, 767	819	8, 910	21, 640	49, 610	11, 292	96, 595	22, 769	7, 863, 904	2, 278, 911	1, 651, 398	484, 812
Press. 1, Motural Freemant. Press. 2, Perdage Bill. Press. 4, Barrat Corn. Press. 5, Trannel Springs. Press. 7, Trannel Springs. Press. 7, Prankins Press. 7, Prankins Press. 8, Bella Landing Press. 9, Bella Landing Press. 18, Pineväli Press. 11, Simpletinsville Press. 13, Matway Press. 13, Matway Press. 14, Jones Mill.	241 451 198 226 255 290 225 276 96 96	26, 371 43, 079 25, 161 32, 847 16, 852 34, 697 18, 502 22, 522 26, 480 12, 086 12, 086 12, 086 12, 086 12, 086 26, 378	7, 420 8, 064 11, 393 5, 938 6, 175 2, 691 8, 200 4, 737 2, 691 2, 843 13, 883 19, 969	82 133 35 87 38 20 67 85 96 74 10 8	955 838 1, 141 26 1, 346 338 131 407 496 2, 193 378 484 62 115	1, 901 258 839 152 2, 214 296 4, 286 4, 286 1, 500 3, 413 985 326 108 1, 389	$\begin{array}{r} 362\\ 8,710\\ 5,171\\ 1,712\\ 6,638\\ 1,858\\ 6,292\\ 2,604\\ 7,878\\ 4,775\\ 1,484\\ 1,053\\ 403\\ 1,270\\ \end{array}$	$\begin{array}{c} 244\\ 111\\ 165\\ 303\\ 435\\ 1,018\\ 1,736\\ 960\\ 1,242\\ 2,861\\ 1,223\\ 422\\ 224\\ 349\\ \end{array}$	$\begin{array}{c} 14,680\\ 23,819\\ 5,459\\ 3,196\\ 5,445\\ 11,814\\ 9,671\\ 6,065\\ 3,459\\ 2,966\\ 1,817\\ 3,899\\ 1,772\\ 2,533\\ \end{array}$	769 247 860 1,465 175 889 2,762 783 2,058 4,879 3,434 1,276 2,540 632	695, 216 470, 408 1, 004, 511 186, 420 276, 100 373, 410 502, 400 278, 712 313, 836 436, 027 125, 587 130, 468 1, 189, 375 1, 821, 375	144, 900 139, 130 292, 800 55, 060 110, 815 104, 495 171, 841 77, 985 119, 600 207, 580 24, 290 51, 760 273, 775 484, 880	88, 975 111, 410 232, 198 45, 470 80, 690 120, 750 56, 490 187, 900 187, 900 30, 760 39, 550 185, 570 372, 945	27, 648 25, 654 9, 070 11, 758 74, 711
Montgomery County !	homen	324, 071	122, 638	4, 903	23, 692	84, 809	29, 755	14, 749	25, 188	18, 282	11, 820, 774	3, 182, 950	1, 929, 804	632, 409
Press. 1 Press. 2 Press. 3 Press. 4 Press. 4 Press. 4 Press. 8, MacSiehnes Press. 8, MacSiehnes Press. 10, Milloungh Press. 11, Robbertauen Cross-	44 30 30 196 196 312	224 698 629 644 82 122 15,859 22,271 18,430	288 392 380 454 45 46 4,748 7,368 6,897	1 2 524 236 314	4 177 22 38 1, 645 580 1, 979	13 84 199 22 5 8 4, 374 11, 346 5, 637	5 11 710 1,072 781	7 1 1,967 778 1,758	2 29 12 1,049 580 523	$ \begin{array}{c} 12\\ 13\\ 46\\ 8\\ 1\\ 52\\ 291\\ 521\\ \end{array} $	150, 120 65, 965 78, 500 182, 600 4, 300 55, 800 703, 040 902, 625 472, 955	600 19,960 113,770	7, 200 28, 260 500 16, 440 03, 915 151, 945	1,994 3,850 2,765 40 1,500 32,986 33,208
Trees. 23, Forters. Press. 33, First Level. Press. 34, Dublin. Press. 35, Taukers. Press. 16, Cinkon Academy. Press. 17, Pike Road. Press. 18, Old Eliann. Press. 18, Old Eliann. Press. 18, Old Eliann.	1977 288 1977 287 1977 297 1977 2977 2977 2977 2077 1077 1077 1000 1000 1000 1000 1000 1	22, 939 37, 311 26, 536 15, 022 30, 458 17, 188 23, 838 16, 944	8, 789 9, 862 7, 447 4, 971 5, 931 4, 884 10, 799 9, 713	460 172 142 360 124 249 1,041		7, 992 7, 315 4, 505 428 1, 962 7, 236 13, 998 2, 073	2, 154 8, 692 3, 028 2, 430 2, 130 1, 331 1, 930 833	273 594 1,019 2,076 1,046 903 1,527 393	402 7,621 1,760 1,344 3,678 910 1,173 510	1,894 362 354 1,162 2,339 555 3,359 1,039	884, 640	101, 185 131, 090 133, 530 160, 366	80, 295 65, 325 84, 565 107, 080 91, 823	47, 800 21, 525 16, 026 18, 600 24, 560 45, 704

1 Precinets: 5, Creaks; 18, Herron Bay; 26, Dauphin Island; 31, Government Street Loop; and 32, Chickasaw.

^{*} No farms in precinct 4.

NUMBER OF FARMS, FARM ACREAGE, AND SPECIFIED FARM VALUES, BY COUNTIES AND MINOR CIVIL DIVISIONS: 1930-Continued

		ALL LA	ND IN VAL	AME, AP	RIL 1, 19	30, CLASSI	FIED ACC	ORDING 1	to use in	1929	SPECIFIEI	FARM VAL	UES, APRIL	1, 1930
COUNTY AND MINOR CIVIL DIVISION	Num- ber of farms		Cr	op land		Pas	sture land		Wood-	All				Farm
	April 1, 1930	All land in farms	Crops har- vested	Crop failurs	Idle or fallow	Plow- able	Wood- land	All other	land not used for pasture	other land in farms	Farm land and buildings	All farm buildings	Farmers' dwellings	imple- ments and ma- chinery
		(acres)	(acres)	(acres)	(acres)	(acres)	(acres)	<u>(actes)</u>	(acres)	(acres)	(dollars)	(dollars)	(dollars)	(dollars)
Montgomery County- Continued. Prec. 19, Kendall. Prec. 20, Walkers. Prec. 21, Mount Meigs Prec. 22, Snowdoun. Prec. 23, Cloverdale	364 231 413 88 4	19, 253 19, 960 25, 641 13, 956 1, 613	9, 796 12, 673 14, 233 2, 362 430	244 399 507 63	1, 511 498 1, 594 958 20	3, 910 3, 485 1, 806 8, 398 20	1, 514 708 2, 181 227 10	871 306 994 136 100	516 525 3, 010 516 1, 023	891 1, 366 1, 316 1, 296 10	1, 641, 000 1, 560, 145 1, 020, 840 601, 465 231, 000	309, 650 414, 845 275, 210 184, 735 111, 500	209, 625 248, 525 185, 325 112, 435 37, 000	57, 664 109, 845 59, 208 17, 173 20, 870
Morgan County	5, 079	279, 771	134, 839	5, 100	18, 779	13, 864	27, 554	7, 366	59, 918	17, 351	11, 604, 260	3, 002, 700	2, 095, 621	819, 398
Prec. 1, Decatur Prec. 2, Lanes Prec. 3, Danville Prec. 4, Massoy (Gibson) Prec. 5, Falkville Prec. 6, Lawrence Cove Prec. 7. Center Grove	344 139 254 312 236 96	13, 665 7, 618 13, 890 18, 642 16, 300 6, 245	9, 187 3, 198 7, 531 8, 484 7, 514 1, 763	600 25 280 403 220 60	439 774 806 1, 293 954 695	564 538 291 1, 172 669 335	1,2871,1981,8725781,850532	280 8 713 612 612 215	782 1, 519 2, 031 4, 840 3, 876 75	526 358 366 1, 260 605 2, 570	1, 342, 865 280, 084 696, 335 641, 955 642, 346 113, 907	337, 975 77, 270 140, 875 177, 580 189, 265 36, 180	253, 850 57, 955 99, 830 122, 150 127, 455 23, 740	74, 170 21, 529 53, 140 52, 500 45, 956 11, 960
(Apple Grove) Prec. 8, Valhermosa Springs. Prec. 9, Somerville Prec. 10, Hartselle Prec. 12, Priceville Prec. 13, Flint	82 250 627 511 196 314 137	$\begin{array}{c} 9,128\\ 13,000\\ 32,757\\ 25,445\\ 10,031\\ 15,700\\ 6,449\end{array}$	$\begin{array}{c} 1,799\\ 6,738\\ 17,369\\ 11,714\\ 6,152\\ 8,520\\ 3,502 \end{array}$	37 453 624 705 179 436 10	345 5 1, 621 1, 553 821 673 692	494 377 1, 167 1, 355 515 737 203	1, 094 2, 092 3, 597 2, 792 590 1, 594 648	343 255 450 1,115 241 400 8	4, 814 2, 583 7, 023 4, 394 557 2, 783 1, 354	202 497 906 1,817 976 557 32	$\begin{array}{r} 121,650\\ 478,075\\ 1,369,230\\ 1,250,088\\ 559,230\\ 936,465\\ 355,635\end{array}$	38, 305 145, 445 359, 465 359, 835 101, 450 172, 190 90, 620	$\begin{array}{r} 26,705\\ 105,075\\ 255,396\\ 269,520\\ 08,745\\ 126,370\\ 63,095 \end{array}$	4, 483 44, 765 117, 565 57, 461 41, 432 87, 790 11, 964
Prec. 6, Lawrence Cove Prec. 7, Center Grove (Apple Grove) Prec. 8, Valhermosa Springs. Prec. 9, Somerville Prec. 10, Hartselle. Prec. 11, Trinity. Prec. 12, Priceville. Prec. 13, Flint. Prec. 14, Florette (Nunns Mill). Prec. 15, Wolff. Prec. 16, Neel (Shady Grove). Prec. 17, Eva. Prec. 20, Laceys Spring. Prec. 22, Oak Ridge. Prec. 24, Gum Pond.	99 207 204 289 139 191 236 113 103	$\begin{array}{c} 7, 364 \\ 14, 154 \\ 9, 594 \\ 15, 300 \\ 8, 365 \\ 10, 827 \\ 13, 862 \\ 6, 344 \\ 5, 091 \end{array}$	2, 624 5, 452 5, 471 7, 075 3, 287 6, 269 6, 280 2, 804 2, 106	238 87 57 32 53 192 381 28	462 605 485 176 162 75 781 108 254	428 625 981 1,469 505 276 344 578 241	$\begin{array}{c} 697\\ 1,609\\ 547\\ 879\\ 433\\ 1,645\\ 1,206\\ 484\\ 330\end{array}$	343 615 147 379 96 203 210 85 36	2, 357 4, 764 915 4, 363 3, 583 1, 588 4, 053 1, 261 403	215 397 901 927 246 579 007 996 1, 721	$\begin{array}{c} 178, 260\\ 267, 540\\ 345, 840\\ 507, 190\\ 209, 850\\ 526, 443\\ 403, 535\\ 195, 555\\ 122, 180\end{array}$	89, 205 79, 475 53, 725 172, 025 84, 000 101, 570 150, 940 57, 355 37, 950	25, 910 54, 240 37, 400 120, 150 62, 700 64, 150 68, 025 36, 520 26, 640	17, 120 22, 065 16, 845 18, 904 11, 909 51, 680 35, 590 6, 945 13, 625
Perry County	4. 947	265, 614	113, 375	1, 987	15, 145	30, 467	33, 980	7, 144	42, 978	20, 538	6, 303, 208	1, 786, 552	1, 273, 491	492, 350
Prec. 1, Marion_ Prec. 2, Hamburg Prec. 3, Uniontown_ Prec. 4, Scotts Prec. 5, Cleveland Prec. 6, Brush Creek_ Prec. 7, Oldtown_ Prec. 8, Severe_ Prec. 10, Heards Prec. 11, Perryville_ Prec. 12, Oak Grove_ Prec. 13, Radfordville_ Prec. 15, Walthalls Prec. 16, Popes	628 296 383 441 103 235 110 41 148 230 231 231 242 242 409 388	32, 803 16, 346 12, 863 16, 458 8, 361 12, 766 30, 055 24, 637 11, 219 7, 367 11, 219 7, 367 11, 219 7, 367 15, 803 16, 803 17, 803 11, 219 17, 307 11, 219 18, 803 16, 803 16	14, 188 8, 267 9, 355 9, 764 2, 973 2, 707 6, 220 5, 883 3, 091 1, 252 4, 011 8, 200 7, 470 6, 965 13, 291 9, 738	320 156 95 350 105 70 82 165 19 	2, 612 739 335 1, 886 1, 170 1, 641 425 1, 015 385 760 1, 202 1, 016 1, 205 183 492	$\begin{array}{c} 2,048\\ 5,470\\ 1,877\\ 955\\ 1,673\\ 1,661\\ 1,363\\ 886\\ 273\\ 439\\ 1,945\\ 2,529\\ 3,230\\ 3,397\\ 2,024 \end{array}$	$\begin{array}{c} 3,721\\ 111\\ 642\\ 470\\ 1,287\\ 2,347\\ 5,892\\ 4,883\\ 1,939\\ 1,967\\ 4,734\\ 1,946\\ 2,001\\ 857\\ 795\\ 388\\ \end{array}$	644 96 67 1, 203 278 260 318 631 351 99 93 1, 483 354 347 111	$\begin{array}{c} 8,284\\ 747\\ 171\\ 573\\ 1,191\\ 3,981\\ 2,291\\ 10,395\\ 3,937\\ 3,330\\ 795\\ 3,929\\ 1,642\\ 737\\ 221\\ 754\end{array}$	986 760 321 1, 515 402 87 13, 166 237 61 258 658 198 435 35 1, 117	$\begin{array}{c} 1,007,102\\ 454,413\\ 611,636\\ 461,516\\ 118,380\\ 138,835\\ 334,435\\ 405,476\\ 129,895\\ 60,800\\ 110,885\\ 573,017\\ 229,204\\ 450,182\\ 707,655\\ 359,718\\ \end{array}$	381, 569 128, 549 184, 860 112, 241 38, 480 140, 775 138, 350 42, 100 22, 275 34, 130 156, 750 106, 545 75, 725 106, 605 58, 918	291, 967 89, 189 160, 215 86, 935 24, 805 91, 570 92, 730 125, 675 20, 550 113, 205 65, 070 44, 920 67, 875 42, 930	62, 553 28, 791 25, 473 21, 620 5, 806 12, 048 25, 208 41, 375 8, 048 13, 955 114, 270 29, 965 29, 732 32, 358 23, 833
Pickens County		318, 635	103, 561	1, 164	18, 453	26, 540	48, 901	14, 437	79, 422	33, 157	6, 077, 735	2, 194, 615	1, 611, 134	409, 714
Prec. 1, Shelton Prec. 2, Palmetto Prec. 3, Vall Prec. 4, Providence Prec. 6, Ethelville Prec. 7, Beard Prec. 7, Beard Prec. 7, Beard Prec. 7, Beard Prec. 8, Reform Prec. 9, Corrs Prec. 10, Gordo Prec. 11, Bostic Prec. 12, Spring Hill Prec. 13, Pickensylle Prec. 14, Carrollton Prec. 15, Speeds Mills Prec. 16, Olney Prec. 17, Kings Store Prec. 18, Olney Prec. 19, Aliceville Prec. 20, Ocohrane Prec. 21, Cochrane Prec. 22, Vienna Prec. 24, Pine Grove Prec. 25, Whitten		$11, 651 \\ 16, 5524 \\ 10, 866 \\ 7, 736 \\ 866 \\ 7, 786 \\ 12, 615 \\ 14, 155 \\ 14, 155 \\ 14, 155 \\ 14, 703 \\ 20, 836 \\ 20, 836 \\ 20, 836 \\ 21, 025 \\ 24, 948 \\ 8, 275 \\ 14, 559 \\ 10, 266 \\ 21, 025 \\ 24, 948 \\ 8, 275 \\ 14, 559 \\ 10, 266 \\ 21, 025 \\ 24, 948 \\ 8, 275 \\ 9, 224 \\ 5, 713 \\ 8, 573 \\ $	$\begin{array}{c} 3, 229\\ 3, 303\\ 1, 996\\ 1, 551\\ 6, 324\\ 5, 183\\ 3, 990\\ 4, 887\\ 5, 335\\ 6, 700\\ 2, 618\\ 8, 556\\ 6, 700\\ 2, 618\\ 8, 356\\ 1, 642\\ 2, 618\\ 2, 812\\ 2, 612\\$	35 20 118 84 10 119 16 23 75 23 218 15 43 13 5 5 220 	602 594 232 140 200 602 518 970 887 710 1,359 669 413 426 426 426 426 426 413 1,359 413 413 1711 1,103 24 1346 1,056	$\begin{array}{c} 4, 125\\ 4, 967\\ 668\\ 643\\ 992\\ 631\\ 270\\ 2, 645\\ 666\\ 987\\ 898\\ 431\\ 1, 879\\ 54\\ 274\\ 66\\ 263\\ 2, 126\\ 609\\ 120\\ 327\\ 818\\ 1, 196\\ \end{array}$	206 5522 1,707 1,528 5,356 2,967 2,244 1,061 5,283 2,916 1,528 2,916 1,528 2,916 1,528 2,916 1,528 2,916 1,603 1,605 1,6	204 80 996 455 1, 667 704 912 1, 055 203 105 515 3, 221 406 205 205 60 97 205 520.	$\begin{array}{c} 412\\ 431\\ 4, 915\\ 2, 985\\ 5, 692\\ 1, 541\\ 4, 701\\ 4, 701\\ 4, 701\\ 4, 701\\ 4, 701\\ 4, 154\\ 1, 6, 114\\ 3, 984\\ 4, 033\\ 4, 105\\ 3, 080\\ 1, 008\\ 3, 502\\ 1, 008\\ 3, 592\\ 400\\ 1, 770\\ 222\\ 1, 550\\ 420\\ 1, 590\\ 2, 165\\ 420\\ 1, 590\\ 2, 165\\ 420\\ 1, 590\\ 2, 165\\ 420\\ 1, 590\\ 2, 165\\ 1, 590\\ 2, 100\\ 1, 100\\ 2, 100\\ 1, 100\\ 2, 100\\ 1, 1$	$\begin{array}{c} 2,808\\ 3,507\\ 33507\\ 332\\ 434\\ 1,371\\ 6,213\\ 2,753\\ 4,496\\ 1,540\\ 416\\ 5752\\ 2,116\\ 3752\\ 2,116\\ 314\\ 121\\ 121\\ 1819\\ 1,819\\ 1,819\\ 343\\ 600\\ 508\\ 290\\ \end{array}$	177, 920 230, 300 102, 325 76, 618 452, 254 299, 570 208, 150 334, 505 376, 510 185, 304 157, 060 485, 990 637, 270 80, 529 134, 285 24, 965 147, 004 817, 741 101, 150 92, 935 128, 635 111, 400 170, 775	78,040 86,530 42,760 28,665 158,700 162,470 100,070 181,850 154,820 154,820 154,820 121,885 65,615 63,445 228,560 235,500 235,560 235,5000 235,5000 235,5000 235,500000000000000000000000000000000000	50, 255 61, 175 61, 176 22, 475 121, 505 116, 425 76, 577 102, 704 47, 215 102, 704 47, 215 55, 375 170, 675 170, 675 170, 675 102, 744 55, 375 170, 675 145, 770 145, 750 145, 753 385, 753 28, 225 33, 030 32, 950 14, 965 14, 965 15, 176 176, 176 17	4,392 4,3740 5,985 83,665 23,700 16,605 11,502 14,538 23,401 15,170 14,320 24,084 47,263 8,525 6,073 37,149 7,7955 8,555 13,907 13,907
Pike County	8, 669	299, 668	165, 923	1, 019	18, 752	12, 884	33, 682	9, 879	39, 375	23, 654	7, 527, 693	2, 186, 524	1, 521, 993	457, 393
Prec. 1, Troy Prec. 2, Orion Prec. 3, China Grove Prec. 4, Cross Roads Prec. 5, Monticello Prec. 6, Tanyard Prec. 7, Dixons Prec. 8, Grimes	331 215 89 223 156 217 497 243	33, 176 18, 303 8, 728 18, 972 11, 999 15, 935 33, 867 18, 171	17, 668 8, 820 3, 502 7, 764 8, 630 10, 574 22, 729 12, 182	127 18 1 4 47 78 108 63	1, 366 644 215 1, 167 346 264 1, 115 279	1, 675 1, 719 1, 167 2, 136 217 461 842 138	4,750 2,521 1,941 2,425 827 1,787 2,126 1,758	2, 646 25 130 138 365 1, 383 736 223	1, 898 419 791 5, 106 1, 029 365 2, 841 3, 221	3, 046 4, 137 981 232 538 1, 023 3, 370 307	1, 016, 980 253, 300 91, 700 345, 250 278, 474 535, 099 1, 083, 645 554, 190	283, 615 75, 660 25, 080 121, 025 80, 225 164, 505 303, 410 143, 675	195, 225 55, 340 18, 440 86, 700 47, 560 124, 890 218, 210 100, 265	50, 916 14, 308 5, 486 20, 045 17, 590 27, 133 47, 228 23, 401

NUMBER OF FARMS, FARM ACREAGE, AND SPECIFIED FARM VALUES, BY COUNTIES AND MINOR CIVIL DIVISIONS: 1930—Continued

ananan arang kanang		AIL L	and) in y a								SPECIFIE	D FARM VA	LUES, APRIL	1, 1930
COUNTY AND MINOR CIVIL DAVISON	Number of farms April	A 76 3	C:	rop lan	đ	¥	'astare la	M	Wood-	All	Farm land			Farm imple-
never i terni βortis e de todorson de	1, 1999	All land in farms	Crops bar- vested	Crop failure		Plow- abio	Wood- land	All other	land not used for pasture		and buildings	All farm buildings		ments and ma- chinery
Pike Censty-	-10. Januar - Managar	(@0749)	(067es)	(ucres,	(acres)	(00768)	(acres)	(acres)	(acres)	(acres)	(dollars)	(dollars)	(dollars)	(dollars)
Consignated. Proc. 9, Dorrbyn		25, 745 17, 285 15, 311 25, 428 6, 686 18, 129 15, 181 8, 380 7, 785 3, 289	14,960 14,939 3,815 14,612 2,723 12,753 3,625 3,694 3,764 3,783	94 109 71 175 3 37 41 41 48	1, 298 701 1, 287 1, 607 472 282 1, 806 423 130	792 183 720 666 199 391 668 330 839 230	2, 969 1, 554 1, 908	447 447 309 436 409 598 408 138 329 227	4, 057 1, 514 3, 754 4, 942 1, 303 1, 286 3, 373 1, 740 872 864	$\begin{array}{c} 1,780\\ 430\\ 1,801\\ 1,288\\ 107\\ 614\\ 1,458\\ 1,141\\ 1,347\\ 54 \end{array}$	895, 215 565, 849 301, 547 396, 034 89, 190 473, 525 247, 955 158, 495 203, 200 38, 045	199, 495 153, 814 63, 929 142, 481 19, 135 166, 850 101, 210 61, 515 71, 950 8, 950	$135, 655 \\114, 257 \\47, 505 \\82, 993 \\13, 425 \\121, 428 \\64, 115 \\45, 765 \\43, 700 \\6, 520 \\$	35, 178 108, 377 8, 711 26, 297 8, 948 26, 915 13, 915 8, 160 11, 675 3, 110
Bandelph County		285, 221	67, 477	2, 173	16, 156	17, 200	93, 483	9, 517	87, 459	21, 856	6, 244, 562	2, 270, 853	1, 607, 180	447, 761
Prec. 1, Sakons. Prec. 2, Morrisons. Prec. 3, Laurar. Prec. 4, Laurar. Prec. 5, Laurar. Prec. 6, Wedswee. Prec. 7, Eight Shoals. Prec. 7, Prec. 4, Annord. Prec. 4, Annord. Prec. 4, Londran. Prec. 4, Londran. Prec. 13, Econcele. Prec. 13, Econcele. Prec. 13, Econcel. Prec. 14, Prec. 14, Prec. 14, Status.	141 232 342 344 431 235 235 235 154 154 154 154	5, 699 16, 463 31, 906 34, 247 36, 883 34, 247 36, 893 11, 336 21, 679 18, 176 34, 854 13, 164 5, 675 13, 323 15, 742	3,730 6,339 3,220 12,200 13,163 12,361 2,432 4,365 5,332 11,743 6,411 4,255 4,059 5,416	23 15 325 19 194 194 70 145 49 326 326 326 22 127 54	69 286 1,901 1,842 972 1,881 1,638 1,472 1,523 806 123 926 1,033	124 769 2, 012 1, 545 2, 008 3, 705 8400 871 819 1, 440 1, 889 36 371 479	$\left[\begin{array}{c} 1,585\\ 2,521\\ 1,725\\ 3,081\\ 3,737\\ 2,584\\ 3,181\\ 4,823\\ 916\\ 1,184\\ 1,914\\ 1,306\end{array}\right]$	183 157 778 943 39 72 221 3,736 562 1,197 434 541	$\begin{array}{c} 1,927\\ 5,635\\ 4,964\\ 10,578\\ 11,564\\ 9,036\\ 4,733\\ 10,409\\ 6,827\\ 9,505\\ 1,246\\ 827\\ 4,918\\ 5,690\\ \end{array}$	378 561 1, 384 1, 995 1, 857 8, 692 144 997 265 1, 758 579 1, 431 583 1, 232	212, 110 374, 150 338, 595 812, 288 691, 935 247, 305 347, 480 240, 745 798, 385 371, 299 199, 850 387, 990 374, 595	$\begin{array}{c} 66,025\\ 144,265\\ 154,550\\ 251,746\\ 293,705\\ 305,197\\ 83,975\\ 117,075\\ 86,915\\ 289,100\\ 180,030\\ 82,200\\ 106,820\\ 103,250\\ \end{array}$	$\begin{array}{c} 41, 460\\ 102, 565\\ 98, 750\\ 177, 575\\ 204, 485\\ 199, 580\\ 61, 150\\ 94, 385\\ 222, 125\\ 145, 500\\ 58, 405\\ 58, 405\\ 59, 065\\ 70, 010\\ 70, 925\\ \end{array}$	$\begin{array}{c} 13,835\\ 23,036\\ 26,842\\ 60,075\\ 37,780\\ 61,705\\ 16,272\\ 28,250\\ 17,586\\ 48,486\\ 34,958\\ 12,863\\ 45,905\\ 20,078 \end{array}$
Russell County	<u>8, 647</u> 172	254, 269 24, 875	97, 187 6, 504	1, 787	29, 075	13, 099	85, 485	15, 146	50, 563	15, 977	4, 134, 960	1, 189, 883	802, 975	284, 016
Prec. 3, Crawford. Prec. 3, Marry 70. Prec. 4, Uchee. Prec. 5, Fluttshero. Prec. 6, Fluttshero. Prec. 7, Seale. Prec. 6, Oavisher. Prec. 6, Oavisher. Prec. 6, Jernigan. Prec. 30, Giennwille.		30, 613 25, 582 19, 943 22, 223 15, 588 33, 943 34, 984 20, 336 30, 760	6, 344 8, 449 10, 408 8, 263 15, 549 7, 819 16, 536 14, 719 6, 745 6, 745 6, 222	509 70 15 80 192 219 252 252 254 63 202	2, 579 2, 664 1, 969 1, 628 2, 973 6, 791 5, 615 2, 306 3, 194	1, 395 2, 191 3, 786 439 251 1, 078 1, 078 1, 030 689 582	4, 604 4, 852 3, 990 4, 216 4, 211 4, 751 3, 652 2, 476 4, 262	1,7495802651111631902612,7059238,206	5, 285 7, 308 3, 649 5, 201 4, 158 1, 699 8, 461 5, 619 3, 489 5, 694	1,068 4,119 1,510 284 535 915 2,769 3,625 496	654, 895 345, 245 474, 950 180, 704 339, 590 262, 385 504, 470 612, 271 326, 123 434, 327	$\begin{array}{c} 176,440\\ 96,020\\ 157,800\\ 80,535\\ 98,640\\ 51,880\\ 155,008\\ 155,700\\ 84,865\\ 132,395 \end{array}$	$\begin{array}{c} 100,815\\ 64,395\\ 118,075\\ 59,060\\ 81,285\\ 42,980\\ 113,715\\ 85,320\\ 65,000\\ 72,330\\ \end{array}$	43, 879 23, 069 25, 831 17, 159 6, 807 19, 269 86, 317 64, 580 18, 234 28, 871
St. Clair County Poue. 1. Ashville	3, 494 338	204, 873	\$5,968 4 ppc	8, 884	15, 832	7, 529	27, 838	3, 845	81, 891	8, 086	5, 027, 821	1, 532, 647	1, 108, 113	329, 811
 Prec. 3, Friesdessip. Prec. 3, Bernarchwike Prec. 4, Epringwike Prec. 4, Epringwike Prec. 4, Ende. Prec. 4, Ende. Prec. 4, Creenspert. Prec. 4, Creenspert. Prec. 4, Coal Cety. Prec. 4, Reduce. Prec. 4, Coal Cety. Prec. 4, Reduce. Prec. 4, Reduce. Prec. 13, Eddon. Prec. 14, Reduce. Prec. 14, Reduce. Prec. 14, Reduce. Prec. 15, Cook Springs. Prec. 16, Cook Springs. Prec. 16, Cook Springs. Prec. 17, Noody. Prec. 20, Riverside. Prec. 20, Riverside. Prec. 20, Riverside. Prec. 20, Margangi. Prec. 20, Margangi. Prec. 21, Assuart. Prec. 22, Assuart. Prec. 24, Assuart. Prec. 25, Assuart. Prec. 26, Assuart. 		33, 206 14, 425 12, 425 13, 425 13, 425 13, 425 14, 425 15,	e, 3355 2, 4205 4, 7455 4, 7451 2, 6963 2, 451 3, 6963 4, 451 3, 6963 4, 451 3, 6963 4, 451 3, 6963 4, 451 3, 6963 2, 451 3, 6963 2, 451 3, 6963 2, 452 2, 5096 2, 122 2, 5096 3, 5096 4, 5096 4, 5096 5, 50	1, 504 1, 777 146 418 107 169 169 169 169 169 169 169 169	2, 297 694 2, 654 2, 654 2, 657 529 530 532 529 532 529 532 529 532 529 532 54 54 477 211 662 346 568 568 568 5715 115 115 235 715 115 235 246	486 574 574 281 291 295 196 231 95 54 634 603 172 270 125 479 561 381 215 205 250 125 247 95 341 41	$\begin{array}{c} 8,519 \\ 424 \\ 1,807 \\ 2,936 \\ 1,033 \\ 1,846 \\ 310 \\ 1,830 \\ 977 \\ 437 \\ 446 \\ 997 \\ 447 \\ 576 \\ 1,425 \\ 644 \\ 659 \\ 904 \\ 942 \\ 942 \\ 944 \\ 942 \\ 944$	655 525 352 257 69 86 8 8 118 386 8 5 125 125 125 125 125 125 125 125 125 1	$\begin{array}{c} 15, 4.20\\ 5, 4.20\\ 4, 707\\ 3, 951\\ 4, 888\\ 2, 062\\ 4, 888\\ 2, 062\\ 1, 773\\ 4, 297\\ 2, 591\\ 3, 951\\ 1, 716\\ 5, 213\\ 1, 716\\ 5, 213\\ 1, 716\\ 5, 213\\ \mathbf$	$\begin{array}{c} 879\\ 192\\ 361\\ 822\\ 289\\ 311\\ 109\\ 265\\ 105\\ 200\\ 418\\ 192\\ 194\\ 330\\ 701\\ 1,035\\ 142\\ 197\\ 78\\ 59\\ 179\\ 78\\ 59\\ 179\\ 78\\ 59\\ 179\\ 224\\ 75\\ 54\\ 6\end{array}$	$\begin{matrix} 1,006,085\\1900,115\\346,985\\714,580\\184,080\\184,080\\184,080\\189,000\\182,400\\192,400\\192,400\\192,400\\192,400\\192,400\\192,400\\192,400\\192,400\\192,400\\192,400\\192,400\\192,400\\192,400\\192,400\\192,400\\127,600\\127,980$	$\begin{array}{c} 208, 350\\ 56, 325\\ 145, 825\\ 202, 235\\ 57, 105\\ 91, 540\\ 18, 650\\ 59, 375\\ 71, 925\\ 30, 102\\ 27, 355\\ 77, 676\\ 35, 250\\ 20, 600\\ 106, 900\\ 12, 705\\ 63, 390\\ 106, 900\\ 15, 600\\ $	$\begin{array}{c} 142,050\\ 37,675\\ 105,543\\ 134,450\\ 42,280\\ 68,250\\ 13,925\\ 37,400\\ 58,610\\ 22,100\\ 22,100\\ 22,100\\ 22,000\\ 66,476\\ 29,925\\ 10,670\\ 44,100\\ 15,305\\ 72,450\\ 72,450\\ 74,450\\ 74,450\\ 74,450\\ 74,450\\ 74,450\\ 74,450\\ 74,450\\ 74,450\\ 74,450\\ 74,450\\ 74,681\\ 10,400\\ 31,500\\ 31$	60, 800 10, 413 20, 171 15, 079 43, 137 15, 080 43, 220 13, 535 8, 942 9, 985 5, 252 12, 770 8, 942 9, 985 5, 252 12, 770 8, 040 6, 651 13, 665 13, 460 19, 665 13, 460 1, 966 5, 337 7, 040 5, 337 9, 875 1, 200 4, 348 1, 539 1, 200
Sheiby County	240	177, 180 18, 462	54, 810 4, 300	1, 885 108	16, 038 875	12, 280	18, 135	4, 859	58, 252	16, 221			1, 272, 753	382, 737
reme 1. Continuenciation	88 12200 13 34 142 142 142 142 142 142 142 142 144 142 144 142 144 145 144 145 144 145 144 145 144 145 145	5, 719 7, 119 14, 201 874 3, 172 8, 884 12, 735 23, 775 8, 892 8, 665 1, 395 4, 978 8, 993 8, 665 1, 395 4, 978 8, 893 8, 665 1, 466 3, 6199	1, 617 2, 605 4, 878 8, 879 725 2, 488 8, 976 13, 077 13, 877 13, 877 13, 877 13, 877 14, 889 14, 986 942 946 942 946 942 179 1, 009	80 46 446 17 646 25 41 44 49 128 39 43 123	230 844 846 146 296 374 1, 730 374 1, 732 1, 287 1, 325 627 855 1, 624 1, 627 726 209 87 404	$\begin{array}{c} \textbf{1}, \textbf{313}\\ \textbf{297}\\ \textbf{2, 962}\\ \textbf{84}\\ \textbf{479}\\ \textbf{778}\\ \textbf{778}\\ \textbf{778}\\ \textbf{778}\\ \textbf{778}\\ \textbf{1, 983}\\ \textbf{207}\\ \textbf{644}\\ \textbf{159}\\ \textbf{212}\\ \textbf{48}\\ \textbf{453}\\ 453$	2,402 412 647 874 35 148 1,981 1,911 1,939 2,445 2,445 2,445 2,445 2,445 2,445 2,445 2,445 2,445 2,44 2,44	496 249 90 3 29 59 256 974 123 59 296 256 974 123 59 296 82 43 75 52	906 2, 424 2, 918 2, 775 3, 360 5, 354 2, 855 447 2, 228 1, 027 5, 255 447 7, 655 447 7, 655 8, 855 447 7, 655 8, 855 8,	6, 931 94 245 1, 183 895 168 471 1, 555 816 159 816 159 816 159 816 159 816 159 66 133	$\begin{array}{c} 494, 300\\ 103, 981\\ 294, 180\\ 489, 575\\ 25, 250\\ 86, 050\\ 376, 660\\ 228, 150\\ 614, 280\\ 732, 700\\ 1355, 290\\ 316, 390\\ 78, 630\\ 78, 630\\ 108, 900\\ 108, 900\\ 108, 900\\ 108, 900\\ 108, 600\\ 10, 050\\ 205, 200\\ \end{array}$	$\begin{array}{c} 210, 150\\ 36, 175\\ 100, 375\\ 103, 375\\ 163, 500\\ 5, 525\\ 34, 830\\ 95, 495\\ 200, 760\\ 95, 495\\ 200, 760\\ 201, 935\\ 54, 225\\ 73, 675\\ 13, 325\\ 73, 675\\ 13, 325\\ 19, 750\\ 56, 200\\ 104, 005\\ 62, 025\\ 19, 625\\ 28, 450\\ 3, 900\\ 69, 400 \end{array}$	$\begin{array}{c} 130, 825\\ 23, 795\\ 669, 493\\ 104, 885\\ 4, 825\\ 25, 605\\ 114, 675\\ 69, 600\\ 200, 290\\ 167, 780\\ 37, 445\\ 49, 110\\ 8, 450\\ 14, 875\\ 49, 500\\ 75, 145\\ 49, 500\\ 75, 145\\ 49, 500\\ 22, 725\\ 34, 950\\ \end{array}$	85, 159 9, 394 24, 931 1, 175 5, 098 41, 357 354, 673 11, 240 16, 635 2, 780 11, 240 16, 645 2, 780 15, 815 18, 105 10, 242 10, 245 18, 105 10, 242 10, 245 18, 105 10, 242 10, 245 10, 245 10

NUMBER OF FARMS, FARM ACREAGE, AND SPECIFIED FARM VALUES, BY COUNTIES AND MINOR CIVIL DIVISIONS: 1930-Continued

				1	(VISIO)	NS: 19	30—Co	ntinue	d					<u></u>
		ALL	LAND IN F	RMS, AI	PRIL 1, 193	O, CLASSIF	IED ACCOI	DING TO	USE IN 192	ទ	SPECIFIE	D FARM VAL	UES, APRIL :	1, 1930
COUNTY AND MINOR CIVIL DIVISION	Num- ber of farms April 1, 1930	All land in farms	C Crops harvested	rop land Crop failure	l Idle or fallow	Pa Piow- able	sture lan Wood- land	1 All other	Wood- land not used for pasture	All other land in farms	Farm land and buildings	All farm buildings	Farmers' dwellings	Farm imple- ments and ma- chinery
		(acres)	(acres)	(acres)	(acres)	(acres)	(acres)	(acres)	(acres)	(acres)	(dotlars)	(dollars)	(dollars)	(dollars)
Sumter County Prec. 1, Black Bluff Prec. 3, Caston Prec. 3, Thornville Prec. 4, Earbee Prec. 5, Intercourse Prec. 6, York Prec. 7, Livingston Prec. 8, Brewersville Prec. 10, Bluff Port Prec. 11, Jones Bluff Prec. 12, Sunterville Prec. 13, Paynoville	$ \begin{array}{r} 105 \\ 166 \\ 172 \\ 136 \\ 137 \\ 221 \\ 315 \\ \end{array} $	293, 499 4, 040 7, 984 14, 856 7, 057 9, 768 12, 185 22, 705 24, 754 12, 196 24, 754 12, 196 24, 754 12, 196 9, 923 34, 096 9, 923 13, 002	$\begin{array}{c ccccccccccccccccccccccccccccccccccc$	889 4 	19, 368 235 201 348 385 298 340 1, 657 890 317 213 1, 041 2, 253 29 442	57,931 4 171 807 639 92 835 9,243 7,851 1,524 3,237 3,078 13,613 947 2,571	$\begin{array}{r} \textbf{29, 241} \\ \textbf{775} \\ \textbf{1, 694} \\ \textbf{2, 316} \\ \textbf{972} \\ \textbf{2, 064} \\ \textbf{1, 479} \\ \textbf{744} \\ \textbf{560} \\ \textbf{741} \\ \textbf{264} \\ \textbf{1, 758} \\ \textbf{3, 348} \\ \textbf{1, 535} \\ \textbf{1, 426} \\ \textbf{820} \end{array}$	18,918 4 218 520 140 219 1,154 690 1,00 6,204 3,174 676 930 612 775	45, 187 1, 024 1, 881 6, 531 1, 173 2, 509 2, 758 808 3, 756 2, 943 8, 380 1, 187 3, 390 1, 583 677	18, 348 301 691 651 626 1, 645 1, 577 3, 321 3, 178 160 755 966 74 759	6, 710, 098 64, 485 167, 280 240, 130 132, 805 146, 193 225, 916 013, 595 641, 942 494, 865 541, 942 152, 900 370, 040 853, 206 205, 645 311, 947	$\begin{array}{c} 1,838,497\\ \hline 20,640\\ 88,426\\ 80,395\\ 41,475\\ 40,520\\ 62,330\\ 170,020\\ 179,700\\ 145,620\\ 37,500\\ 75,734\\ 207,170\\ 207,170\\ 207,250\\ 75,550\\ 72,792\\ 72,7$	$\begin{array}{c} \textbf{1,334,122}\\\hline \textbf{15,755}\\ \textbf{52,750}\\ \textbf{63,265}\\ \textbf{34,990}\\ \textbf{49,665}\\ \textbf{139,470}\\ \textbf{154,430}\\ \textbf{100,265}\\ \textbf{27,195}\\ \textbf{47,301}\\ \textbf{145,760}\\ \textbf{50,400}\\ \textbf{54,656}\\ \textbf{59,600}\\ 59,60$	407, 219 4, 070 8, 249 17, 376 10, 395 8, 041 17, 040 46, 656 27, 615 27, 598 14, 159 28, 656 44, 165 14, 879 18, 947
Pres. 8, Brewersville	1 1	16, 601 18, 127 6, 733 14, 904 22, 384 3, 891	5,968 5,520 3,505 4,809 9,938 1,105	69 65 20 5 146	1, 500 4, 037 178 365 3, 706 333	5,014 3,362 558 418 8,967	1, 856 335 3, 483 1, 066 1, 105	1,960 857 523 141 15	1,008 965 945 5,437 2,982 1,210	202 1,465 669 246 564 138	386, 540 559, 890 135, 175 483, 685 554, 910 58, 350	64,990 160,730 43,490 137,125 126,570 18,720	53,205 52,900 32,800 100,235 95,430 14,720	17, 998 22, 410 10, 620 28, 817 36, 584 2, 894 518, 570
Talladega County Pred. 1, Lincoln Pred. 2, Estaboga Pred. 3, Silver Run Pred. 4, Ironaton Pred. 5, Alpine Pred. 7, Renfroo Pred. 8, Laniors Pred. 9, Kisers Pred. 10, Fayetteville Pred. 11, Sylacauga Pred. 13, Sycamore Pred. 14, Chandlers Springs Pred. 15, Camps Mill Pred. 17, Avorys Store Pred. 18, Munford	391 265 173 149 276 254 184 269 261 306 327 332 84 62 19 138	265, 205 26, 266 17, 161 9, 974 7, 672 18, 947 16, 027 18, 436 19, 122 18, 316 17, 774 21, 271 20, 256 6, 751 5, 848 1, 406 10, 357 13, 691 15, 931	$\begin{array}{c} 125,285\\\hline 12,571\\10,007\\5,626\\5,446\\11,121\\7,964\\8,103\\10,14\\8,933\\9,735\\2,361\\1,385\\3,3,944\\6,872\\8,002\\\end{array}$	2,821 552 116 80 283 15 299 282 118 17 180 723 	20, 201 -2, 809 087 289 201 1, 218 1, 778 1, 391 2, 570 2, 570 1, 810 2, 406 1, 810 2, 406 1, 107 1, 352 794	9, 395 721 798 93 170 707 707 804 400 433 494 1, 005 903 914 220 281 	$\begin{array}{c} \textbf{36, 464} \\ \hline \textbf{3, 252} \\ \textbf{1, 167} \\ \textbf{2, 013} \\ \textbf{1, 357} \\ \textbf{2, 279} \\ \textbf{2, 168} \\ \textbf{3, 077} \\ \textbf{2, 353} \\ \textbf{2, 959} \\ \textbf{2, 959} \\ \textbf{2, 851} \\ \textbf{3, 044} \\ \textbf{2, 362} \\ \textbf{1, 384} \\ \textbf{947} \\ \textbf{461} \\ \textbf{1, 474} \\ \textbf{1, 487} \\ \textbf{1, 839} \\ \textbf{1, 839} \\ \textbf{1, 839} \\ \textbf{1, 839} \end{array}$	8,808 299 459 222 163 530 469 959 246 149 539 1,997 150 234 358 295	$\begin{array}{c} 45,874\\ 4,558\\ 3,056\\ 3,056\\ 2,118\\ 2,101\\ 5,855\\ 5,855\\ 2,298\\ 4,144\\ 3,230\\ 4,521\\ 3,314\\ 652\\ 2,354\\ 2,354\\ 2,354\\ 2,354\\ 1,433\\ 1\end{array}$	$\begin{array}{c} 16, 359\\ 1, 504\\ 891\\ 191\\ 285\\ 691\\ 728\\ 653\\ 1, 921\\ 1, 373\\ 292\\ 2, 111\\ 693\\ 309\\ 311\\ 946\\ 558\\ 3, 062\\ \end{array}$	6, 983, 564 788, 290 503, 720 300, 475 205, 454 763, 650 380, 785 406, 190 420, 625 841, 930 76, 905 1126, 220 76, 905 11, 650 168, 455 309, 855 305, 850	2, 163, 064 234, 625 157, 845 100, 575 58, 815 245, 050 127, 350 126, 225 126, 225 126, 225 126, 225 126, 225 126, 225 126, 225 126, 225 126, 237, 719 175, 110 45, 125 30, 575 5, 175 36, 360 91, 145 139, 750	$\begin{array}{c} 160,515\\ 110,416\\ 70,365\\ 38,985\\ 143,120\\ 96,990\\ 50,895\\ 90,275\\ 99,920\\ 114,965\\ 163,570\\ 135,340\\ 27,740\\ 21,865\\ 3,620\\ 28,030\\ 69,580\\ 101,850\\ \end{array}$	63, 843 31, 937 24, 265 29, 571 36, 165 14, 123 28, 184 35, 140 46, 617 16, 520 51, 226 51, 628 12, 535 5, 830 950 17, 320 23, 286 29, 730
Tallapoosa County Prec. 1, Gold Branch Prec. 2, Alexander Prec. 4, Poplar Springs Prec. 5, New Sito Prec. 6, Eagle Creek Prec. 7, Dadeville Prec. 7, Dadeville Prec. 8, Oakfusks Prec. 10, Eufala Prec. 12, Reeltown Prec. 12, Reeltown Prec. 12, Rome- Prec. 13, Church Hill Prec. 14, Rome- Prec. 15, Camp Hill Prec. 17, Daviston Prec. 18, Jacksons Gap	$\begin{array}{c c} 154\\ 231\\ 197\\ 143\\ 246\\ 246\\ 246\\ 17\\ 96\\ 882\\ 108\\ 382\\ 108\\ 336\\ 336\\ \end{array}$	279, 164 13, 272 23, 600 24, 142 17, 979 19, 341 17, 351 17, 355 3, 390 5, 916 8, 073 10, 421 23, 529 8, 490 21, 706 14, 679 18, 034 24, 679 6, 727	7,495 4,694 8,076	123 45 24		$\begin{array}{c} 17,420\\ 839\\ 2,247\\ 1,320\\ 764\\ 1,154\\ 687\\ 901\\ 10\\ 1,170\\ 37\\ 1,068\\ 1,039\\ 1,022\\ 1,314\\ 1,651\\ 889\\ 1,018\\ 899\\ 1,018\\ 295\end{array}$	67, 493 3, 432 3, 789 6, 839 5, 161 5, 856 1, 608 1, 608 1, 608 1, 404 2, 837 1, 637 6, 143 1, 149 6, 331 1, 159 4, 204 5, 840 5, 593	13, 299 776 3, 501 201 1, 058 395 1, 376 680 1, 157 415 680 1, 157 418 532 594 418 532 504	$\begin{smallmatrix} & 55, 549 \\ 1, 476 \\ 3, 888 \\ 7, 535 \\ 5, 856 \\ 4, 520 \\ 3, 53$	17, 808 1, 959 781 2, 076 1, 043 1, 004 2, 585 379 356 300 605 613 8322 724 636 9322 1, 962 669	304,730 182,490 269,220 258,320 487,064 25,150 104,020 129,350 127,830 1,995,115 545,065 545,505 508,410 287,871 343,532	66, 195 94, 325 121, 030 138, 060 9, 900 82, 620 58, 270 62, 314 328, 260 41, 350 164, 680 250, 075 104, 762 114, 835	80, 775 46, 075 74, 255 79, 900 107, 655 8, 450 21, 990 36, 701 40, 618 217, 840 82, 645 128, 075 173, 357 69, 240 82, 400 31, 405	227, 669 17, 447 36, 782 21, 814 14, 086 24, 977 14, 300 677 8, 455 5, 800 14, 507 46, 411 10, 455 34, 188 21, 824 27, 577 3, 077 1, 577 1,
Tuscaloosa County Prec. 1, Dunns Prec. 2, New Lexington Prec. 3, Moores Bridge Prec. 4, Marcumville Prec. 6, Ackers Prec. 7, Cowden (Dodsons). Prec. 8, Elrods Prec. 10, Northport Prec. 10, Northport Prec. 12, Parsons Prec. 12, Varson	- 127 - 158 - 128 - 326 - 81 - 80	6, 228 13, 354 31, 562 1, 896 7, 473	3, 289 4, 491 2, 708 9, 315 1, 065 1, 352 5, 237 1, 618 2, 920 13, 170 1, 100 1, 154	73 69 15 79 20 18 96 124 226 	- 487 429 376 452 674 550 1, 187 - 164 297	16, 864 871 929 367 3, 145 287 8 205 1, 146 612 1, 090 75 103		605 208 20 37 753 105 1,045 	2,922 8,685 2,248 3,530 4,185 5,929 8,257 ,328 4,838	141	$\begin{array}{c ccccccccccccccccccccccccccccccccccc$	59,200 62,953 38,565 196,225 23,700 33,810 65,02f 25,990 77,800 263,180 28,64f 21,92f	$\begin{array}{c ccccccccccccccccccccccccccccccccccc$	17, 62 62, 71 1, 39 5, 25
Prec. 7, Cowden (DodSonS). Prec. 8, Elrods. Prec. 9, Hughes. Prec. 10, Northport. Prec. 11, Brookwood. Prec. 12, Parsons. Prec. 12, Vance. Prec. 13, Cotlondale. Prec. 14, Coaling and Joney (Smith). Prec. 16, Cottondale. Prec. 17, Hickmans. Prec. 18, Friersons. Prec. 19, Blockers. Prec. 20, Crossland. Prec. 21, Romulus. Prec. 22, Fosters. Prec. 23, Mitchells. Prec. 24, Reeso. Prec. 24, Reeso. Prec. 27, Taylorville. Prec. 20, Coker. Prec. 20, Coker. Prec. 23, Mulenax. Prec. 24, Mitchells. Prec. 25, Coker. Prec. 26, Coker. Prec. 27, Taylorville. Prec. 28, McDuff (Dobbs). Prec. 20, Carroll.	$\begin{array}{c} 185\\ 8\\ 9\\ -& 95\\ -& 334\\ -& 319\\ -& 151\\ -& 264\\ -& 165\\ -& 101\\ -& 202\\ -& 240\\ -& 240\\ -& 240\\ -& 240\\ -& 240\\ -& 153\\ -& 165\\ -& 165\\ -& 012\\ -& 27\\ -& $	$\begin{array}{c c} 4, 97t\\ 14, 93t\\ 13, 49t\\ 14, 93t\\ 14, 44t\\ 16, 57t\\ 21, 12t\\ 10, 19t\\ 15, 30t\\ 12, 44t\\ 1, 57t\\ 16, 75t\\ 6, 60t\\ 0, 10, 80t\\ 7, 73t\\ \end{array}$	$\begin{array}{c ccccccccccccccccccccccccccccccccccc$	$\begin{array}{cccccccccccccccccccccccccccccccccccc$	361 464 48 1,095 836 84 444 5 377 5 299 1 132 5 689 1 209 1 328	$ \begin{array}{c ccccccccccccccccccccccccccccccccccc$	378 2,041 1,360 2,408 3,743 2,071 2,160 2,755 1,942 1,942 1,942 1,865 2,458 490 490 490 490 490 490 490 490 490 490	$\begin{array}{c ccccccccccccccccccccccccccccccccccc$	$\begin{array}{c} 2,575\\ 2,349\\ 1,060\\ 8,603\\ 4,098\\ 2,516\\ 3,405\\ 8,826\\ 2,395\\ 7,729\\ 7,196\\ 3,650\\ 5,1,747\\ 2,3,706\\ 3,729\\ 7,2,696\\ 3,72,696\\ 3$	$\begin{array}{c} 4, 143\\ 931\\ 1, 165\\ 760\\ 9, 496\\ 1, 238\\ 777\\ 1, 016\\ 33\\ 1, 095\\ 122\\ 88\\ 466\\ 99\\ 9\\ 550\end{array}$	$\begin{array}{c ccccccccccccccccccccccccccccccccccc$	$\begin{array}{c} 0 \\ 268,600\\ 340,89;\\ 70,54;\\ 0 \\ 104,256\\ 6 \\ 32,822\\ 5 \\ 110,616\\ 31,16,18;\\ 146,323\\ 5 \\ 35,922\\ 0 \\ 44,35\\ 0 \\ 112,28\\ 0 \\ 35,922\\ 0 \\ 35,922\\ 0 \\ 36,45\\ 0 \\ 36,45\\ \end{array}$	$\begin{array}{cccccccccccccccccccccccccccccccccccc$	$\begin{array}{c} 36, 58\\ 64, 49\\ 21, 09\\ 17, 17\\ 15, 21\\ 10, 56\\ 10, 56\\ 10, 56\\ 13, 51\\ 24, 98\\ 13, 51\\ 24, 98\\ 13, 51\\ 24, 24\\ 13, 51\\ 13, 51\\ 24, 24, 24\\ 24, 24, 24\\ 24, 24, 24\\ 24, 24, 24\\ 24, 24, 24\\ 24, 24, 24\\ 24, 24, 24\\ 24, 24, 24, 24, 24\\ 24, 24, 24, 24, 24, 24, 24, 24, 24, 24,$

70220-31----3

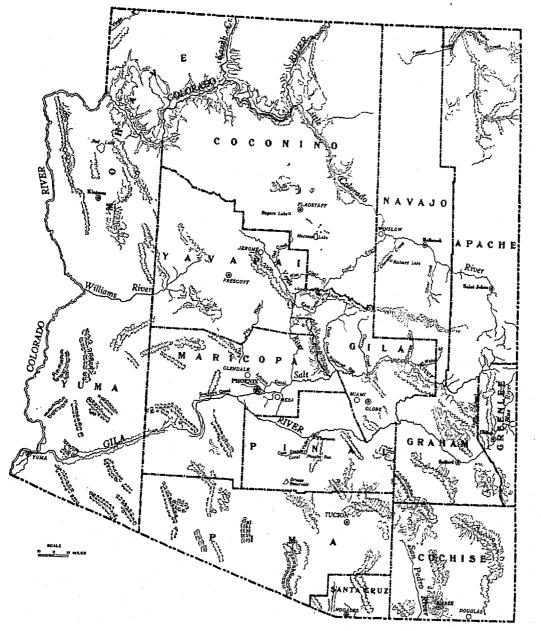
NUMBER OF FARMS, FARM ACREAGE, AND SPECIFIED FARM VALUES, BY COUNTIES AND MINOR CIVIL DIVISIONS: 1930-Continued

									0 7/68 (N 10	196	SPECIFIC	D FARM VAL	UES, APRIL	1. 1930 *
	Nam-	ALL	land in Fi	54MB, A	PELL 3, 31	9289, CLA355	IFIED AGA	JALUNG I	U LEE IN II				1	
COUR TY AND MINOR CIVIL DEVISION	ber of farens April 1, 1930	Ali Innd in farms	Crops	rop lan Crop	d Idle or	P Plow-	asture lan Wood-	All	Wood- land not used for pasture	All other land in farms	Farm land and buildings	All farm buildings	Farmers' dwellings	Farm imple- ments and ma-
		(acres)	harvested (ecres)	fallure (acres)	(cores)	able (acres)	land (ecres)	other (acres)	(acres)	(acres)	(dollars)	(dollars)	(dollars)	chinery (dollars)
Walker County	8, 698	209, 945	65, 883	8, 269	8,975	12,999	21, 338	4, 625	85, 008	7, 810	5, 181, 189	1, 913, 823	1, 404, 643	348, 616
Free. 1, Jasper Pree. 2, Heath Loweil Pree. 3, Class Pree. 4, Cagles Pree. 5, Carbest Hill Pree. 7, Neuth Grove Pree. 7, Heath Grove Pree. 9, Cakinan Pree. 9, Cakinan Pree. 9, Hagt Rid	195 109 55 143 28	13,298 8,440 10,714 4,809 2,392 4,600 2,347 9,068 11,338 4,828	3, 524 3, 888 2, 550 2, 042 1, 347 2, 019 553 2, 489 1, 932 1, 207	141 21 112 52 17 200 22 113 5	1, 158 510 498 254 195 396 69 207 298 155	i, 182 119 358 403 288 116 646 1, 221 438	1, 350 1, 575 1, 276 355 479 408 136 594 691 49	141 208 444 142 79 1 32 217 260 178	5,291 1,862 4,238 1,351 530 2,858 1,344 4,491 4,034 2,650	511 216 238 210 394 240 65 424 789 86	436, 250 227, 075 264, 005 126, 525 171, 060 172, 630 29, 324 189, 850 231, 070 59, 370	163, 650 93, 915 96, 915 58, 550 76, 870 79, 025 10, 420 52, 790 92, 222 21, 925	105, 650 08, 095 71, 370 44, 043 48, 070 62, 925 8, 000 43, 400 72, 280 13, 580	26, 646 23, 230 19, 251 6, 075 7, 345 9, 970 2, 710 14, 211 12, 022 1, 436
Pres. 11, Good Springs (A mor- ma). Pres. 12, Cordova. Pres. 13, Dorts. Pres. 14, Bartsonvila. Pres. 14, Bartsonvila. Pres. 15, Joaris (Enspire). Pres. 17, Turpestike (Mary-	89 185 181 181 187 76 187	2, 515 9, 348 5, 663 7, 654 2, 554 8, 619	685 1,245 1,084 2,264 1,370 3,395	70 230 36 47 82 267	249 238 392 95 224 420	78 1, 054 943 452 120 484	159 720 309 1,021 440 842	81 86 157 877 43 221	1, 124 3, 493 2, 390 2, 821 1, 205 2, 749	78 192 320 257 52 238	86, 905 294, 190 154, 435 227, 220 101, 010 226, 120	41, 850 108, 180 54, 705 70, 175 41, 950 81, 770	29, 740 85, 480 44, 190 54, 400 28, 950 58, 050	3, 635 18, 789 6, 259 19, 321 4, 122 21, 727
100) Free. 19, Corronn. Prec. 29, Alabama Prec. 29, Pleasant Field. Prec. 29, Parrish Prec. 28, Liberty Rill (Cain). Prec. 24, Pocahostaa. Prec. 25, Eldridge Prec. 25, Kanaa. Prec. 27, Pagak (Gravies- Prec. 27, Pagak (Gravies-	98 52 55	9, 351 4, 777 1, 789 4, 873 6, 815 7, 119 5, 712 4, 460 2, 134	2, 350 1, 066 379 1, 114 1, 737 1, 739 1, 579 1, 579 2, 089 968	89 50 3 8	192 331 281 136 386 71 81 487 243	243 179 87 482 432 657 237 232 165	1, 601 62 153 716 452 655 409 380	200 77 248 50 142 31 4	8,548 2,429 976 2,861 3,273 3,852 2,399 1,941 1,283	217 234 13 68 144 187 <i>516</i> 203 91	242, 500 76, 135 39, 060 73, 800 197, 920 82, 200 129, 820 76, 225 73, 170	89, 175 29, 850 10, 525 80, 500 89, 665 31, 922 56, 850 27, 000 29, 910	65, 325 18, 375 8, 115 19, 650 03, 350 18, 055 42, 790 20, 800 24, 710	18, 295 3, 796 3, 685 4, 215 17, 178 5, 023 8, 048 6, 047 7, 720
ton) Prec. 28, Halde Prec. 29, Gamble Mines. Prec. 38, Powell (Pawell-	\$17 \$17 127	4, 461 4, 279 5, 282	853 1,987 1,553	345 30	330 12 185	134 309 130	608 435 1, 191	57 48 187	2,088 1,280 2,025	46 180 11	84, 285 128, 750 100, 125	18, 535 43, 100 29, 305	14, 165 33, 200 28, 630	9,609 11,280 5,503
ville) Prec. 21, Ceni Valley Prec. 22, Prespect Prec. 24, Snackslörd Prec. 34, Snackslörd Prec. 35, Dogtewn All other minor civil diva (2)	86 57 153 139 72 72 27	5, 189 2, 115 8, 483 5, 346 2, 812 8, 216 1, 620	1, 775 744 2, 886 2, 983 989 1, 584 239	111 17 42 17 84 16 20	221 242 239 428 38 546 107	147 69 344 381 341 154 143	491 118 1,026 757 178 1,199 59	50 23 209 173 84 26	2, 370 1, 701 2, 818 3, 209 1, 100 2, 541 888	54 206 894 200 102 86 28	110, 140 53, 225 209, 320 189, 020 79, 825 95, 600 46, 040	32,900 17,005 90,190 59,024 38,815 31,180 11,400	21, 900 12, 625 69, 015 42, 120 31, 805 22, 765 8, 955	8, 017 1, 935 13, 082 15, 980 2, 286 7, 410 2, 810
Washington County Proc. 1, St. Stephens	<u>1, 761</u> 110	199, 190 18, 697	80, 798 2, 070	<u>618</u> 23	6, 961	8, 555	28, 128	7, 811	108, 702	14, 217	3, 018, 375	967, 627	709, 713	207, 015
Proc. 2. Chateni Proc. 3. Frank ville. Proc. 4. Koenton Proc. 5. Healing Springs. Proc. 6. Healing Springs. Proc. 6. Head Creek Proc. 7. Vellow Pine. Proc. 8. Beech (Tibbie). Proc. 9. Beech (Tibbie). Proc. 9. Beech (Tibbie). Proc. 12. Keen Chapel Proc. 12. Fairford Proc. 12. Fairford Proc. 12. Samfower Proc. 14. McIntosh Proc. 15. Samfower Proc. 15. Carnov	**************************************	9, 182 25, 755 35, 755 39, 363 9, 486 6, 486 6, 486 6, 486 6, 486 6, 486 6, 486 6, 486 6, 486 6, 5, 649 13, 566 13, 566 13, 566 14, 564	1,444 2,628 2,653 2,653 1,386 7353 1,655 1,655 1,655 1,655 1,655 1,655 1,655 1,655 1,655 1,655 1,655 1,655 1,655 1,655 1,221 2,221 2,221 2,221 2,231 2,241 2,251 2	304 23 304 23 36 228 43 37 20 5 43	584 320 1,096 958 1,298 390 2200 473 525 95 225 14 123 179	195 105 1, 127 168 694 46 106 27 88 253 214 20 60	911 600 1, 858 460 2, 019 104 2, 068 4, 778 370 1, 937 2, 103 287 1, 180 11 3, 335 4, 309	5 213 3,521 471 5 259 433 72 1,194 404 404 404 483 12 500 234	13, 201 5, 706 12, 003 6, 275 10, 456 3, 357 1, 875 1, 839 5, 803 4, 900 281 1, 73 5, 75 12, 651 23, 305 5, 302	1, 758 764 8, 252 409 384 40 163 98 105 229 2, 454 49 1, 034 5 2, 363	218, 951 173, 345 202, 434 184, 025 302, 265 112, 010 218, 080 113, 235 212, 280 164, 530 145, 325 28, 400 52, 080 161, 800 321, 050	54, 473 67, 850 88, 781 63, 098 97, 060 30, 170 76, 815 27, 866 778, 255 56, 150 9, 275 16, 770 54, 700 54, 700	36,062 46,860 46,811 49,745 70,275 21,100 60,965 18,100 60,310 34,850 40,650 12,495 51,800 61,845	9, 122 12, 836 12, 977 18, 270 18, 977 18, 977 18, 977 18, 977 18, 977 18, 977 18, 975 18, 984 7, 001 29, 437 2, 004 2, 510 8, 384 16, 464
Wilcox County	4,844	814,708	87, 805	997	12, 499	58, 252	9, 009 55, 964	234 29, 205	5, 302 55, 374	1, 030 11, 868	347, 585 d, 258, 529	125, 660 1, 672, 862	97, 495 1, 276, 651	14, 617 862, 666
 Prec. 1. Canadem Prec. 3. Canadem Prec. 3. Reductors Prec. 4. Pradric Blasfi Prec. 5. Cliften. Prec. 6. Soften Prec. 7. Lower Peach Tree. Prec. 7. Lower Peach Tree. Prec. 8. Blasks Blasfi Prec. 9. Alesten Prec. 9. Prime Parking Prec. 10. Restonen Prec. 11. Status Prec. 12. Status Prec. 13. Status Prec. 14. Fox Apsile. Prec. 14. Fox Mills Prec. 14. Fox Mills Prec. 14. Status Prec. 14. Status Prec. 14. Status Prec. 15. Morent Here. Prec. 14. Status Prec. 14. Status Prec. 14. Status Prec. 14. Status Prec. 14. Ackerville Prec. 16. Ackerville Prec. 17. Pressing Based Winstan Compty Prec. 1. Double Springs. Prec. 1. Double Springs. Prec. 2. Ackerville Prec. 3. Ackerville Prec. 3. Materia Prec. 4. Ackerville Prec. 4. Materia Prec. 4. Aven. Prec. 4. Aven. Prec. 5. Aven. Prec. 4. Aven. Prec. 4. Ackerville Prec. 5. Aven. Prec. 5. Arker Prec. 5. Arker 	2008 1125 4554 4554 2251 2255 2255 2255 2255	16,005 26,058 27,887 21,882 22,287 28,287 128,417 138,417 138,601 9,629 9,629 9,629 16,417 138,601 15,601 16,4303 16,450 12,111 6,3333 7,948 7,3535 19,451 179,965 28,577 27,578 28,578 21,426 12,747 27,578 21,426 22,747 24,450 22,747 24,450 22,747 24,450 22,747 24,450 22,747 24,450 22,747 24,450 22,747 24,450 22,747 24,557 27,558 21,459	6, 1299 10, 1100 2, 447 7, 845 7, 855 7, 855 7, 855 8, 857 8, 855 8, 857 8, 857	9 22:2 42 39 6 91 8 8 9 9 9 9 9 9 9 9 88 29 214 8 29 214 8 29 214 8 29 214 8 387 384 79 60 30	53 902 236 502 236 502 502 502 502 502 502 503 504 505 505 505 505 505 505 505 505 505	2,767 5,060 5,0940 2,945 2,753 2,755 2,753 2,753 2,753 2,753 2,753 2,753 2,755	4, 780 4, 2007 4, 2007 4, 2007 4, 2007 4, 2007 4, 495 4, 495 2, 385 4, 385 2, 385 2, 385 2, 385 2, 495 4, 495 2, 385 4, 495 2, 495 4, 4954, 495 4, 495 4, 4954, 495 4, 495 4, 4954, 4	4777 2,607 1,200 2,505 5,502 40 5,502 41 423 1,427 423 1,427 420 1,828 3,555 4,44 1,828 3,555 4,557 1,322 6,557 1,322 1,325 1,355 1,	1, 490 1, 280 2, 280 3, 525 16, 738 1, 649 3, 100 2, 280 3, 200 2, 280 3, 505 4, 405 2, 280 3, 205 2, 380 4, 405 5, 645 4, 5, 650 6, 7, 83 5, 645 4, 405 5, 645 4, 405 5, 645 4, 5, 650 6, 7, 83 5, 645 4, 405 5, 645 6, 7, 83 5, 85 6, 405 6, 7, 85 6, 85 6, 85 6, 85 6, 85 6, 95 6, 95	174 873 1,750 922 922 923 1,012 1012 1013 1013 1013 1013 1013 1013 1	336, 652 445, 325 92, 545 297, 163 3852, 090 464, 624 301, 125 302, 503 277, 835 158, 480 182, 175 279, 701 91, 532 201, 203 201, 203 204, 635 150, 430 204, 703 204, 703 204, 703 204, 703 204, 703 205, 600 204, 703 205, 600 204, 703 205, 600 204, 703 205, 600 205, 705 205,	145,004 127,858 24,510 132,149 120,860 129,515 86,090 46,415 86,090 46,415 86,221 23,710 100,405 42,110 54,505 83,285 39,850 76,270 114,445 931,677 110,405 931,677 110,405 (50,160 94,662 (70,625) (6	118, 205 86, 810 17, 470 17, 470 17, 470 107, 711 101, 395 107, 683 86, 807 77, 122 86, 807 70, 000 70, 000 70, 000 70, 000 74, 200 24, 987 40, 123 20, 492 21, 320 24, 493 20, 493 20, 493 20, 493 21, 320 24, 987 40, 123 20, 493 21, 320 24, 987 40, 123 20, 493 21, 320 21, 320 20, 493 21, 320 21, 320 21	16, 514 38, 368 3, 102 19, 265 29, 818 20, 813 24, 377 14, 952 5, 102 14, 672 9, 130 14, 672 14, 672 15, 160 15, 543 12, 643 12, 643 12, 643 22, 779 10, 955 12, 745 22, 785 25, 185 24, 855 26, 955 26, 955 2
Pres. 4. Manuel. Pres. 5. Arter. Pres. 6. Houston. Pres. 8. Monsiond. Pres. 8. Heliean and Ne Santh. Pres. 10. Delizas. Pres. 11. Achridge.	78 291 37 140 295	1, 584 21, 237 3, 430 10, 162 14, 145 15, 435	1, 961 7, 294 904 1, 223 2, 223 4, 516	10 18 19 21 55	249 97 1, 595 32 407 813 617	234 198 1, 547 160 83 300 247	2, 302 1, 783 1, 154 534 534 773 1, 595 1, 593	I, 845 46 264 103 806 107 1, 085	7, 450 4, 800 11, 669 1, 535 4, 642 8, 944 7, 006	227 189 596 82 218 233	265, 150 82, 480 435, 820 32, 500 188, 050 104, 120	87, 375 29, 365 143, 370 9, 340 69, 075 39, 240	64, 795 63, 025 20, 235 107, 276 6, 465 49, 000 31, 475	5, 385 28, 920 11, 185 38, 048 7, 943 23, 855 4, 805
" Precincia: 31, Ebeneser (u Outinteen	is and the Ta) A instantion				-1 200	ay 000 [7,000	289	215, 825	82, 850	59, 446	25, 915

¹ Precincts: 21, Ebeneser (Quinton); and 26, Bankhead.

ARIZONA

Counties, Principal Cities, Rivers, and Mountains



AGRICULTURE-ARIZONA

NUMBER OF FARMS, FARM ACREAGE, AND SPECIFIED FARM VALUES, BY COUNTIES AND MINOR CIVIL DIVISIONS: 1930

enter en la contra de la contractiva de			AND IN VI	armen. A P	m21. 1. 28	00, CL438	ifies and	ORING TO I)se in 19	29	SPECIFIE	D FARM VAI	UES, APRIL	1, 1930
	Nester						Pasture i							1
てわる「独学寺」 ムが出) 調査的(2句 【漢文書】 和学に記録(2)第	i keer of farma A pril	د 		'reș lan-	i 		L. QUETILLE T	34E1<2	Wood- iand not	All	Farm land	All farm	Farmers'	Farm imple-
4.03 V. 6-000 c.09	1.	Ali kand in Iartha	Cropa Inst-	Crop	ldie or		Wood-	All	used for pasture	land in	and buildings	buildings	dwellings	ments and ma- chinery
			vestad	inihare :	- Sadderw :	特定增长	isn's	other					(1-11-2)	
a companya a	1	1 0007 £8 :	(196728)	(4.17 <i>8</i> 3)	(merns)	(ocres)	(utres)	(GC7ES)	(<i>acres</i>)	(acres)	(dollars)	(dollars)	(dollars)	(dollars)
TRE STATE	14, 173 Millinghesteries	10, 1996, 627 manuscriptions	478, 411	25, 270 zeros setemente	135, 011 Second Solids	192, 123	596, 705	8, 982, 704	20, 287	176, 116	184, 230, 656	23, 376, 883	14, 335, 913	10, 413, 514
A pache County		1, 498, 912	15, 472	1, 194	5, 887		19, 979	57B, 985	578	5, 471	3, 324, 522	719, 838	482, 328	320, 274
Adamasa presiect Alpher presiect	的名词	22, 651 3, 734	95 1, 179 136	62 192	164	\$20 96	1, 232	21, 703 951	50	21 40 9	306, 510 124, 750 49, 440	50, 225 23, 465 47, 695	38, 285 13, 475 32, 510	8, 205 12, 993 21, 635
Chin Les precinct Concho precinct Regar precinct	· 384	335 194, 962 153, 936		83 105	1,811	110	4, 780	194, 0286 145, 251		12 159	284, 954 504, 130	53, 475 111, 350	30, 450 77, 940	16, 925 23, 559
Flay precinct Fort Doftance precinct	3	34, 569 456	44, 57,981 413,09 673,4	60 10	292			34, 034		223 90	50, 500 41, 476	3, 580 39, 780	2, 625 9, 205	5,600 6,285
Onzado presidet. Lukarbukal presidet.	382	1, 544 271	1, 3 87 238	39	6 6			116		5 7	35,093 6,787	25, 010 5, 432	8,865 5,422	25, 411 12, 550
McNary precimet Nutrioso precimet	28	200, 571 7, 362	199 943	289 71	284 239	285 602	2, 392 375	16,277 4,828	163	1,164 120	149,830 124,900	19, 750 15, 225	14, 250 8, 175	8,350 16,615
Playes predact. Poerro precinct	76	4, 371 127, 618	244 966 200	(i) (iii)	106 171	299	350	3,653 156,740	360	59 2	19, 690 189, 579	5,670 38,790	3, 810 20, 480	5,495 10,760
99. Johns predict. 91. Michaels predict. Springer ville predict.	141 191 183	291, 163 1, 727 77, 142	2, 184 1, 186 797	125 126 6	630 194 904	309 2, 148	25 	285,765 30 73,118	2000	1,774 8 167	819, 771 35, 524 325, 090	164, 875 9, 484 35, 150	135,875 6,460 21,177	40, 452 15, 113 13, 935
Versan preciset. All other minor civil diva. (2)'.		37, 200 12, 199	· 733 231	191 4	171	4, 198 335 797	3, 818 83	30,589			100,800	16,010 10,300	8,900 4,250	14, 520
Recorder of tenenty	382	3, 064	1, 967	141	31	10	16	788		148	95, 748	44, 572	40, 174	58, 921
Cachine County	627	1, 928, 156	11,056	2, 282	6, 796	17, 487	29, 996	1, 828, 717	2, 427	24, 491	8, 469, 274	1, 673, 185	855, 780	639, 843
Ash presinct Benson presinct	34	78, 683 124, 936	618 486	285 18	518 162	19 63	673 3, 280	67, 617 129, 423	734 20	180 446	325, 802 392, 453	62, 550 60, 585	35, 540 39, 815	84, 910 29, 735
Bisbee president 0. Bisbee president 7	7 29	15, 373 13, 724	22 94	3 100	12			14, 448 12, 160	639	740 769	36, 760 128, 290	7, 425 26, 925	8, 975 19, 650	2,700
Bowle precinct Buena precinct Central Bridge product	18 4	6, 181 8, 864	187	10	56 1001	29 289		5,843 8,488	30	62 63	106, 190 66, 000	33, 625 34, 500	24, 150 7, 750	7, 250 2, 750
Cochise president	14	12, 856 22, 741 24, 999	396 122	162 3 45	204 2	160 696	828 8, 115	11, 482 18, 0 55 24, 903		115 839 51	247, 170 125, 375	69, 050 27, 100	40, 775 14, 190	87, 540 7, 675
Cartis presidet Den Lois presidet	24 13	7,439	726 209	4	135	1 4, 163	4, 401 1	2,100		72 179	31, 500 83, 965 105, 100	1,800 14,200 23,100	800 10, 450 11, 600	550 8, 115 7, 950
Dos Cabazai precinct Douglas precinct L.,	. 14 7	91, 621 4, 223	24 27	******	23 300	M		90, 946 3, 375	********	26 471	264, 365 55, 500	29,100 19,000	17, 350	7,300
Dunglas precinct à Dragons precinct El Derado precinct	48 7	203, 867 35, 620	112 7	1	48	31	1, 438	201, 837 33, 375	*******	200 2, 238	682,100 141,000	131, 960 50, 300	56,050 13,600	39,060 2,100
Pairback presidet		118, 466 156, 929 3, 945	88 387 52	23 18 31	7 15 2	10 530	245 640	117, 779 156, 059 2, 827	860	297 143	285, 599 343, 720	40, 800 22, 580	16,860 6,285	8,475 8,193
Oleman precipit. Bereford precipit.	3	23. 400 67, 650	4 490	10 18日 1月1日	414	1.970		21, 670 63, 898	******		62, 100 79, 325 431, 975	16,900 10,500 176,100	10,700 7,400 41,200	7,200 2,050 55,975
Hilltop prestnet Light presinct	5 19	4, 1994 46, 720	49 372	323	288	1. 878	298	4, 633 39, 659		4 4, 133	37,000	10, 800	7,650	3,000 7,395
Link presidet	24	1299, 42 7 3%, 613	245 230	4.5 2285	4.5 664	285 785	80 7,210	119,699 28,784	********		568, 655 239, 436	65, 100 19, 700	31, 100 13, 525	20, 375 24, 025
Naco provinst Paradice provinst Paradice product	7 12 19	8, 6651 4, 475	1288 1285		4.5 20	叙明	669	4,473 3,652		7 9	45, 805 134, 900	12, 150 31, 775	5,000 22,350	10, 050 9, 875
Partleville preclarit Port preciari	19	38, 701 29, 426 8, 285	426 91 180	37 68	19 243 121	929 2,637	980	26, 138 7, 700		181 286	109,858 99,150	28, 320 38, 750	7, 475 27, 100	7, 095 12, 815
Robinson president Rucker presided		5, 729 42, 959	4/53 346	91 59 26	224 126	134 8 20	402 151 490	5,127 4,485 41,714	۷ ********	291 358 243	71,040	11, 890 23, 300	5,500 16,750	2,725 18,725
81. Divid president. San Simon president.	83 60	8, 651 28, 659	384 520	79	177 443	14	171	3, 982 27, 061	15	293 248	220, 979 184, 415 279, 040	29, 375 51, 125	17,850 38,550	14,755
der von gegenert. Tombskom preciset.	18	29, 939 83, 979	223 56	35	17 40	235 105		26, 208 62, 958		2, 212 811	279, 940 141, 500 168, 409	91,900 21,775 22,730	55, 600 13, 995 14, 600	28, 495 4, 690 9, 095
Warren precinci) Warren precinci 3 Webb precinci	14	8, 320 4, 207	13		155 196	482		6,146 2,329	620	8 724	16,600 113,300	22, 730 5, 500 48, 075	4,000 21,300	1, 500 25, 489
West Linering precinct. Whitewater precinct	- <u>4</u> 48.	87, 187 873 22, 363	975 34 732	129 29 117	183	1,676 199	100	54, 340 448	*********	81	324, 811 12, 000	38, 360 4, 750	25, 500	20, 940 3, 200
Willows precises:	10 14	42, 611	430	84 19	239 239 48	670	305 3, 329	19,759 25,332 42,428	********		230, 885 217, 920	28, 685 56, 645	20, 430 10, 945	39, 900 10, 711
Willow province 2. All other minor sivil diva. (17).	- 71 - 4	2490, 7200 1.2, 283	1, 872 2	18	757	\$1	1, 143	256, 229 12, 380			145,920 779,930 53,000	24,700 118,330 7,100	15,900 69,520 7,000	5, 550 58, 335 2, 000
Conuning County	789	1, 999, 199	11,091	2, 235	4, 870	5, 970	47,011		1, 349	6, 660	3, 408, 724	549, 918		
Pres. 1, Predenia Pres. 2, Lass Parry	28 1	9, 181 1, 491	新務 48	2159 215	176 20	159	3, 070	4, 117 1, 233	510	212	187,050	88, 850	309, 775 60, 900	196, 884 21, 675
		338, 126 20, 344	223 330	212	245	292	1,645	335, (#5 20, 024		165 323 10	45, 240 764, 700	20, 185 80, 750	18, 485 45, 600	4, 150 8, 045
Pres. 4. Length Pres. 5. Tuba City Pres. 4. Spring Valley Pres. 7. Grand Canyea	840 (12	84, 845 2, 165	1, 622 34)		549 164	346	607	52, 402 514	153	10 771 37	19,480 305,087 31,950	3, 260 21, 580 10, 000	2, 775 12, 235 2, 925	3, 580 12, 073
Proc. 11. Shad Laba	美麗 夕柳	10, 260 881	90 143	5.	49 20	2	****	9,820	48	410 663	142, 500 80, 600	10,000 4,850 13,400	2, 925 3, 200 7, 750	3,790 800 7,350
Pres. 12, Bellemont. Pres. 13, Pittman Vailey	17 : 8 : 11 :	47, 266 3, 226 1, 929	247 382 \$6	\$12 196	488 188	318 	2,477 1,628	43,042 1,079	35	249 13	104, 917 50, 700	6, 180 6, 750	3, 925 3, 155	7,350 12,705 1,450
Proc. 14. Carland Prairie Prog. 15. Doney Park	407	4, 979 5, 898	477 477 1, 968	124 242 10) :	779 346 824	266 266 395	30 208	1,064 3,136		182 304	33, 800 56, 900	10,050	3, 670 3, 850	660 8, 161
Pres. 17, Figure Cak Creek	1.1 標識	1, 2843 144, 351	* 0	14 14	nan 130 885	23 1,975	$238 \\ 117 \\ 25, 238$	1,252 490	113 377	728 364	137, 068 125, 400	41, 298 57, 000	23, 960 34, 150	22,655 6,120
Pres. 18. july Pres. 10. Anderson Canyon Pres. 20. McDonald	湖	818 12, 540	53 363	- 2 54 	265	47810 . 637 : .	20, 208 195	113, 462 258 9, 573	********	767 7 582	449,025	80, 940 800	35, 665 475	17,025 1,500
· Orner and Hunt precipts.	16 ;	3, 616	220	· *****			847	720	********	216	86, 900 34, 372	1, 825 5, 150	1,200 3,350	3,100 4,000
- · · · · · · · · · · · · · · · · · · ·														

AGRICULTURE-ARIZONA

NUMBER OF FARMS, FARM ACREAGE, AND SPECIFIED FARM VALUES, BY COUNTIES AND MINOR CIVIL DIVISIONS: 1930—Continued

		ALL L	AND IN FA	RMS, AP	RIL 1, 193	0, CLASS	FIED ACCO	RDING TO U	JBE IN 19:	29	SPECIFIE	D FARM VAI	UES, APRIL	1, 1930
COUNTY AND MINOR CIVIL DIVISION	Num- ber of farms April	A11.3=//-3	c	rop land			Pasture la		Wood-	All	Farm land	417 6-	- December 1	Farm imple-
DIVISION	1, 1930	All land in farms	Crops har- vested	Crop failure	Idle or fallow	Plow- able	Wood- land	All other	land not used for pasture	other land in farms	and buildings	All farm buildings	Farmers' dwellings	ments and ma- chinery
		(acres)	(acres)	(acres)	(acres)	(acres)	(acres)	(acres)	(acres)	(acres)	(dollars)	(dollars)	(dollars)	(dollars)
Goconino Gounty- Continued. Prec. 21, Greenlaw Mills Prec. 22, Long Valley Prec. 24, Winona Prec. 26, Mormon Lake Prec. 27, Meteor Mountain	11	5, 506 7, 154 2, 121 2, 863 958 420, 469	1, 153 51 681 150 101	138 12 441 25	287 215 153 97	359 6 120 15 145	2,442 7,000 1,061 47 161	940 45 1, 890 102 420, 404	103 10	84 42 32 167 267 65	127, 530 50, 000 48, 000 36, 650 40, 600 436, 305	33, 600 8, 550 17, 745 6, 350 5, 850 13, 555	16, 650 2, 325 11, 835 3, 165 3, 050 5, 580	35, 820 4, 350 6, 780 1, 710 2, 220 6, 615
Gila County	306	120, 142	4, 880	167	1, 986	1,707	7, 357	102, 560	153	1, 332	1, 698, 285	58 6, 3 95	369, 040	193, 710
Globe precinct 1 Globe precinct 2 Globe precinct 6 Globe precinct 7 Globe precinct 10 Globe precinct 12 Miami precinct 4 Miami precinct 5 Miami precinct 7 Payson precinct 1 Payson precinct 2 Pine precinct 2 Roosevelt precinct 3 Young precinct 1 Young precinct 2 All other minor civil divs. (14)	$\begin{array}{c} 4\\ 6\\ 5\\ 9\\ 21\\ 4\\ 100\\ 12\\ 3\\ 4\\ 43\\ 43\\ 17\\ 20\\ 28\\ 25\\ 62\\ 2\\ 13\\ 8\\ 8\end{array}$	20 664 681 84, 787 1, 630 2, 721 721 766 82 5, 620 1, 550 2, 318 3, 059 1, 222 9, 818 2, 810 1, 559	55 2 7 319 14 13 15 7 7 1,070 179 496 443 294 1,520 412 34	55 58 225 21	28 150 5 44 		277 1 1 2,936 619 1,256 1,230 355 682	$\begin{array}{c} 17\\ 246\\ 658\\ 84,670\\ 1,044\\ 2,680\\ 300\\ 110\\ 101\\ 101\\ 691\\ 80\\ 431\\ 469\\ 229\\ 9,389\\ 5,741\\ 2,008\\ 1,411\end{array}$	 27 54 2	3 20 18 12 41 16 30 64 102 133 24 67 61 62 407 76 76	$\begin{array}{c} 565\\ 63,500\\ 52,000\\ 169,350\\ 70,495\\ 32,256\\ 32,350\\ 62,080\\ 7,500\\ 19,000\\ 32,905\\ 62,000\\ 19,000\\ 325,905\\ 62,000\\ 148,600\\ 103,615\\ 129,250\\ 233,725\\ 105,500\\ 80,595\end{array}$	$\begin{array}{c} 450\\ 29, 500\\ 20, 775\\ 36, 000\\ 17, 066\\ 7, 000\\ 20, 576\\ 44, 075\\ 1, 450\\ 9, 000\\ 2, 950\\ 88, 000\\ 21, 800\\ 79, 240\\ 35, 800\\ 45, 185\\ 52, 480\\ 15, 500\\ 39, 550\\ \end{array}$	$\begin{array}{c} 350\\ 16,800\\ 10,800\\ 23,200\\ 11,315\\ 4,200\\ 15,150\\ 22,075\\ 1,100\\ 6,000\\ 2,025\\ 57,900\\ 14,450\\ 62,550\\ 26,025\\ 28,025\\ 26,475\\ 6,550\\ 32,850\\ \end{array}$	$\begin{array}{c} 750\\ 5,550\\ 9,600\\ 18,525\\ 6,355\\ 3,950\\ 4,100\\ 15,150\\ 2,365\\ 8806\\ 38,848\\ 10,000\\ 14,450\\ 12,900\\ 13,145\\ 28,490\\ 13,145\\ 28,490\\ 4,725\\ 3,050\\ \end{array}$
Graham County	749	468, 607	25, 259	3, 483	6, 475	5, 398	44, 540	370, 094	75	13, 283	8, 012, 090	1, 150, 846	782, 561	507, 071
Dist. 1, Safford	$\begin{array}{c ccccccccccccccccccccccccccccccccccc$	$[] \begin{array}{c} 8,073\\ 1,509\\ 3,596\\ 83,758\\ 8,286\\ 5,347\\ 1,530\\ 129,257\\ 2,617\\ 2,507\\ 18,468\\ 1,049\\ 124,022\\ 2,332\\ 1,233\\ 1,306\\ 1,358\\ 3,281\\ 67,667\\ 721\\] \end{array}$	$\begin{array}{c} 3,577\\ 808\\ 2,606\\ 4,401\\ 3,697\\ 1,007\\ 736\\ 333\\ 1,297\\ 1,606\\ 142\\ 632\\ 404\\ 1,444\\ 631\\ 359\\ 176\\ 1,85\\ 176\\ 1,38\\ 188\\ \end{array}$	175 55 212 20 778 94 255 183 168 	705 64 199 1, 321 81 196 119 327 31 124 109 46 1, 190 360 	45 44 384 80 6355 127 104 389 89 135 40 3 3 3 	1,065 35 117 203 198 10 10 10 11 21,250 3 114 245 20,000 57 	834 40 220 77,065 957 1,785 2 106,877 108 350 17,756 	19 	$\begin{array}{c} 1, 642 \\ 463 \\ 134 \\ 608 \\ 2, 040 \\ 1, 864 \\ 376 \\ 356 \\ 356 \\ 841 \\ 295 \\ 213 \\ 371 \\ 323 \\ 243 \\ 136 \\ 902 \\ 672 \\ 857 \\ 546 \\ 402 \end{array}$	$\begin{array}{c} 1, 345, 345\\ 185, 875\\ 770, 100\\ 1, 440, 600\\ 227, 995\\ 164, 880\\ 236, 341\\ 297, 550\\ 3365, 100\\ 114, 280\\ 330, 505\\ 114, 280\\ 261, 289\\ 330, 605\\ 560, 650\\ 261, 289\\ 336, 600\\ 261, 289\\ 336, 600\\ 261, 289\\ 336, 600\\ 261, 289\\ 336, 600\\ 261, 289\\ 336, 600\\ 261, 289\\ 336, 600\\ 261, 289\\ 336, 600\\ 261, 289\\ 336, 600\\ 336, 600\\ 261, 289\\ 336, 600\\ 336, 600\\ 336, 600\\ 34$	$\begin{array}{c} 251,105\\ 16,900\\ 99,000\\ 167,725\\ 136,550\\ 41,440\\ 29,500\\ 441,440\\ 29,500\\ 44,656\\ 59,550\\ 71,600\\ 30,470\\ 7,050\\ 34,850\\ 25,570\\ 12,500\\ 52,870\\ 12,800\\ 52,870\\ 12,800\\ 52,870\\ 12,800\\ 12$	$\begin{array}{c} 159,050\\ 10,760\\ 07,650\\ 101,250\\ 95,850\\ 31,910\\ 19,000\\ 34,111\\ 44,050\\ 22,235\\ 6,100\\ 22,150\\ 18,600\\ 21,150\\ 18,600\\ 10,100\\ 5,110\\ 15,400\\ 27,775\\ 3,550\\ \end{array}$	82,463 82,267 82,227 40,462 30,690 9,850 15,765 16,318 30,300 15,085 20,300 15,831 19,025 23,860 7,850 3,515 16,495 17,010 4,875
Greenlee County 1		55, 158	4, 945	282		1,049	5, 581	36, 693 6, 608		5, 955 232	1, 272, 197	270, 300 25, 150	185, 360	95, 875 2, 200
Proc. 1, Clifton Prec. 3, Duncan Prec. 4, Eagle. Prec. 5, York-Sheldon Prec. 6, Franklin Prec. 7, Metcalf. Prec. 8, Blue.	84 19 50 45 8	20, 470 3, 204 18, 278 2, 114	$\begin{array}{r} 30\\ 2,267\\ 232\\ 901\\ 1,256\\ 24\\ 235\end{array}$	33 114 69 11	120 122 128 28 34		3, 920 1, 234 30 231 	12, 626 1, 414 13, 530 40 156 2, 319	53 61	1, 428 40 3, 410 486 6 347	570,910 67,800 247,490 219,450 6,615 93,900	101,965	74, 660 8, 750 31, 400 33, 200 425	40, 600 4, 100 22, 455 15, 155 275 11, 090
Maricopa County		578, 850	270, 031	9, 655			2, 232	176, 634		43, 372	104, 900, 930			4, 887, 930
Allambra precinct	$\begin{array}{c ccccccccccccccccccccccccccccccccccc$	$\begin{array}{c} 207\\ 6, 943\\ 10, 536\\ 1, 977\\ 7, 510\\ 19, 558\\ 10, 558\\ 10, 558\\ 10, 377\\ 27, 279\\ 384\\ 43, 504\\ 43, 504\\ 43, 504\\ 43, 504\\ 10, 377\\ 27, 279\\ 10, 556\\ 16, 526\\ 16, 526\\ 16, 526\\ 10, 025\\ 2, 233\\ 4, 921\\ 2, 444\\ 9, 644\\ \end{array}$	5,267	$\begin{array}{c} 1\\52\\-4\\75\\-240\\-240\\-240\\-239\\8\\-239\\-239\\-239\\-250\\-3\\-250\\-20\\-250\\-20\\-20\\-20\\-20\\-20\\-20\\-20\\-20\\-20\\-2$	$\begin{array}{c ccccccccccccccccccccccccccccccccccc$	$\begin{array}{c ccccccccccccccccccccccccccccccccccc$	78 5 305 475 153	124 334 1,342 655 1,400 	4 29 	- 250 - 1,651 - 20 - 20 - 5,709 - 1,267 - 612 - 612 - 303 - 612 - 5,727 - 1,456 - 203 - 243 - 112 2,326 - 2,224 - 2,224	1, 462, 029 501, 750 2, 130, 025 839, 280	22,800 311,500 324,50 228,702 402,295 224,500 204,630 140,470 10,100 276,450 85,050 384,400 46,844 274,122 145,945 113,977 113,977 113,977 113,977 113,977 137,555 132,450 47,450	$ \begin{array}{c} 16,200\\ 237,550\\ 10,040\\ 277,570\\ 100,277\\ 273,700\\ 124,500\\ 151,530\\ 80,385\\ 6,100\\ 20,700\\ 20,500\\ 20,555\\ 139,507\\ 98,760\\ 24,585\\ 149,760\\ 24,585\\ 24$	64, 585 13, 760 233, 282 121, 945 34, 775 133, 600 27, 958 70, 908 37, 860 114, 513 38, 300

¹No farms in precinct 2, Morenci.

AGRICULTURE-ARIZONA

NUMBER OF FARMS, FARM ACREAGE, AND SPECIFIED FARM VALUES, BY COUNTIES AND MINOR CIVIL DIVISIONS: 1930-Continued

endleringen soferligen och finden ströneren fran eren efenligte konner (* * * * * * * * * * * * * * * * * * *		h1.1. 1	.1 M D I M F I	ARMU, AP	AIL 1, 193	o, classi	MED ACCO	RDING TO U	SE IN 192	19	Specifie	D FARM VAL	UES, APRIL	1, 1930
untal states and states	Nam ber of larms		··· ('rep land			Pasture la		Wood-	All	Farm land	1 11 6	Formers	Farm imple-
11萬50條0 戶	A prii - 1, 1938	All land In farme	Crops bar- vested	Crop failure	Idle or fallow	Plow- able	Wood- land	All other	land not used for pusture		and buildings	All farm buildings	Farmers' dwellings	ments and ma- chinery
		(42728)	(acres)	(acres)	(acres)	(Bettes)	(86768)	(acres)	(acres)	(acres)	(dollars)	(dollars)	(dollars)	(dollars)
Marice pa C enaty Continued.					6 									
giny provinsi	務1	27, 015 3, 045	17, 367 3, 599	- 8, 805 46	20) 465	888	18	912 969	i	2,036 856	2, 892, 780 1, 358, 725	117, 400 166, 475	66,000 114,225	162, 50 54, 63
roan preciaci	68 1.21	12, 273 10, 170	11, 728 5, 734 8, 149	108	82) 873	21	24	426 2, 536	7	499 1,167	2,764,800	255,060 117,465	148, 875 68, 465 107, 255	177,8 77,9 82,3
Annua president Asi president herty procilect as Offres president 2 	128) 115	4, 856 26, 828 23	2.199 12.860 17	103 370	129 9, 101	6.59 1, 092	$\begin{array}{c} 60\\ 225\end{array}$	35 420	16	403 1,760 4	1, 148, 930 6, 356, 450 59, 000	139, 875 178, 129 27, 200	114, 565	190, 5
a Olivea president 3. • Olivea president 4	4	70 3, 610	68 3, 214		307			***********	*******	2 12	90, 000 530, 000	29,900	12, 200	47,5
a Oilvas precinct 4 Dowell precinct Adiaon precinct	\$ 128	11, 942 2, 624	64 2.791	8	12		34	11, 819 37		1 430	22,000 5,601,700	1, 565 573, 250	1, 065 455, 950	1,0
ariaette procinst	感	1, 211 8, 977	287 7, 068	4 224	276 146			81 21		463 786	110, 750 2, 926, 076	6,750 279,525	3,000 215, 395	3, 1 108, 1
see prestant 4 and prestant 4 orristown president une president bern president bern president 3 bern president 4 do Verde president 4 of Verde president ark View president orde president	134	9, 875	8, 224	142	282	166		228		551 3	2, 413, 900 6, 015	370, 895 2, 700	259, 630 1, 800	163, 5
urphy prediact	948 845	3, 002 11, 395	2, 528 10, 066	39 10	87 182		410		10 77	41 61	1, 529, 275 2, 366, 350	220, 250 145, 000	161, 350 92, 400	70, 8 145, 4
born procinct 2	140	2, 673 2, 451	2, 562 2, 564	4	125	281		420 124	5	349 227	3, 576, 300 4, 183, 250	796, 600 863, 995	542, 250 755, 400	122, 9 115, 4
born pracinet 4. lo Verda precinct	10 95	74 9, 347	1. 1. 1. 1. 1. 1. 1. 1. 1. 1. 1. 1. 1. 1		20 163	3	(1, 324	68	16 1,110	76,900	20, 700 75, 270	18,725 48,420	1,8
rk View precinct orta precinct versida precinct	18 18	365 8. 803	\$8 7, 515	36	55 145	226				15 640	149,000 1,931,875	14, 500 255, 050	9, 130 151, 975	128, 5
stradala persolar	8063	4, 639 14, 136	2, 242	8 65	2008	830 1,008	25 118	1,408 616	82 437	34 1.030	958,600	83, 575 567, 630	45,075	88,8 134,6
nape preciset 1 mpe preciset 2 mpe preciset 3	84 82	6, 776 7, 718	3, 984 3, 942	64 78		1,812	89 208	984 2,036	4 400	509 219	1, 556, 050 1, 466, 245 75, 700	206, 600 170, 875	232,780 128,217 114,875	76.0
mpe presinct 1 mps presidet 4 ashington predact	13 12	275	97 139	1	22	9時 3時		1	*******	92 10	75,700 113,785	18, 475 21, 685	10, 350 13, 750	86, 2 2, 7 6, 4
est Chandler precinct	齫	7, 928 14, 749	6, 332 13, 054	175 310	102 854		5	145 117	10	873 391	3, 854, 341 3, 290, 635	400, 325 280, 000	307,500	176, 2
isheaburg presinct Boon presinct	総務	9, 934 1, 631	約 1, 顧將	àð	\$2	易		8, 567 266	8	123 179	177, 200 559, 950 224, 685	84, 100	22,625	11, 2
l other minor civil dive. (40) Nohare County		192, 197	270		12	17		101, 767		121			8, 900	
ist. 1, Rackberry	34	581, 499 78, 805	3	88 1	8, 282	2, 809	23, 864 19, 200	488, 696 53, 561	9, 079	4, 490 41	1, 910, 420	248, 526	_{	161, 5
st 4, Kingsaan st 5, Whitney	12	62, 780 1, 567	30 78	11	1, 397 84	1, 281	2, 102	59, 734 820	268	319 184	85, 915 165, 745 43, 500	89, 425 7, 350	32,550	20, 3 3, 3
at. 6, Owene. at. 7, Agnet.	. %	25, 845	57 	33	32 6	9 6	163	643		8	100, 750 3, 665	19, 525 400	14, 680	7,0
st 8, Peach Springs st 9, Littisfield st 10, Maccasin	- 31 - 19 - 31	19, 000	85 85	1.38	83	15		1. 235		158	158, 860 27, 800		8 225	12,5
as. 11, Chioride at. 11, Toposk	4	136, 436 1, 161 4	132 15	10	20	10		638		322	472, 275 10, 000	3,050	2,600	20,0
st. 13, Yussa. at. 14, Short Crask	47	2, 24) 34, 368					*********	2 240	·	1	345 7,005	2, 100	2,050	
at 17, Pland. at 18, McCracken	. 11	2, 721	60 65	12	120 54 219		850	84, 005 914	769	76	170, 482 34, 505	13, 875 8, 400	6,950	14,0
st. 19. Treest Orack	. 20	4,288	82 42	24	165	85 5	540	2, 777		804	24, 000 74, 700	14.065	11, 210	
st. 22, Truston at. 28, Mount Tramball	. 4 . 19	91, 759 11, 866	14	4	35 195	9		91.624		73	36, 450 136, 520	12,100	8,000	5,0
at 25, Glenward. at 26, Allen	. 16	4, 922	1.52				195	4, 231	348	.) 179	29,400 131,255	17, 120	11,070	2,
st. 27, Maia. st. 29, Streat Lake	. 11	7, 274		. 99	150	********		7, 134			9, 500 19, 500		2,825	
st. 30. Beaver Dam	. 7 . 11	795 2, 560	106 5	3	29	25	001	165	7	625	5, 250 28, 500	1, 700 8, 100 2, 500	1,150 4,200	2, 1
 33. Greenwood 34. Piter Valley 	. 6 14	1, 648 12, 749	31	15 112	125 17		20	2, 334	660	220 5 21	28, 500 21, 500 17, 200	2, 500 2, 850	2,450 1,800	2, 2, 1,
st. 35. Long Star lother minor civil divi. (8)	4	678) 704	68 5		42 66	312	*********	368	******	190 321	59, 692 23, 000 13, 100	1,950	1,925	5,4
Baraje County	. 1, 287	982, 696	13, 020	1. 211	2, 798	7, 874	18, 101	912, 490	95	1, 087	2, 861, 828	628,052		
ne. 1. Rethronic. we. 2. Window	229	683, 272 7, 921	2, 490 3, 174	259	488 244	1, 374	1	688, 488 3, 515	1	181	1,064,968	145, 700	102.455	192, 8
196. 3. Huowflake 196. 4. Standard	66	156,6225 28,573	2. 686 1. 613 2. 717	88 171	284 1, 500	2,154 3,422	\$10 7, 923	151, 188		73	146, 060 730, 340	158, 200	123, 500	27, 6
too. 5. Show Low		57, 205	a 717	54.3	1, 152	1, 009	4, 667	23, 388 45, 903	29 65	317 149	239, 405 681, 057	71, 575 185, 802	43.375	42, 1 26, 0 58, 4
Plans Granty	- with the second secon	949, 409	18, 439	8, 180	10, 889	4, 348	138, 834	760, 691	8, 327	11, 236	7, 740, 995	1, 530, 981	753, 542	630, 2
io president filmen president ominal Pauline president		309, 703	736	85 21 28	89 301	111	126	1, 165 307, 883		465	61, 319 510, 395	84, 460 87, 360	10, 525 47, 090	18, 0 31, 4
	1 10	180, 478 & 478	140 1, 340		246 5, 176	284	528	9, 353 169, 685		1, 363 5, 447	510, 395 872, 260 1, 171, 600 414, 350	242,025	119,950	72.
เสียวีเป็นหมัดสมส์ครั้ง ครองสาวเกิดและส		14 14. 1883	177	370	238 109	125 42	3, 195	01		562	414, 350 272, 000	84, 100 39, 950 94, 356	48, 200 25, 750 61, 206	27, 14,
At installal province Place present Place present Place province Place Place Contractory and pres-	27	(second	2			1	1]]	}	1 000	
arianatai presint ortana presint ri Lawell presint restor ylle Cottonwood pre-	(13)	80, 603	466	: 7 Bart		178)	80, 267			241, 235	40, 850	12 650	0
ati asala preside atao preside ri Lawel preside malar alle Cottonwood pre-	(13)	80, 603 7, 972 7, 232	68 6, 616	I, 007 147	533 40	176 380 76	830	S, 056	*******	100	85, 298 930, 815	40, 350 37, 881 58, 100	21, 820	8, 25, 0 102
ortizated presince, ortizer presince, restorville Contonwood pre- silient	(13)	80, 903 7, 972	68	I, 0817 147 1485 2, 318 200		1990		\$, 056 85 \$8, 568 4, 945	******	189 71 141	241, 235 85, 298 930, 815 845, 208 160, 754 167, 780 304, 795	37, 881 58, 100 88, 350 72, 304	21, 820 45, 800 50, 140	8, 25, 102, 12, 38, 26, 37, 9,

AGRICULTURE—ARIZONA

NUMBER OF FARMS, FARM ACREAGE, AND SPECIFIED FARM VALUES, BY COUNTIES AND MINOR CIVIL DIVISIONS: 1930—Continued

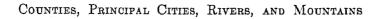
	ALL	LAND IN F	ARMS, AI	PRIL 1, 19	30, CLAS:	SIFIED ACC	CORDING TO	USE IN 19)29	SPECIFIE	ed farm va	LUES, APRIL	. 1, 1930
Num- ber of farms April 1, 1930	All land in farms	Crops har- vested	Crop land Crop failure	l Idle or fallow	Plow-	Pasture I Wood- land	All other	used for	land in	Farm land and buildings	All farm buildings	Farmers' dwellings	Farm imple- ments and ma- chinery
	(acres)	(acres)	(acres)	(acres)	(acres)	(acres)	(acres)	(acres)	((dollare)	(3-11		
49 27	8, 280 3, 104	465 1, 048	357 50	399	255	747	5, 405		652	510, 936	82, 475	44, 600	(dollars)
40 7 11 11	· 16 42 433	7 10 4	227	745 10 2	301 	130, 381	24, 441 	8	411 9 22 113	761, 100 34, 700 81, 950 41, 780	118, 600 156, 025 19, 750 48, 400 17, 850	41, 150 38, 041 15, 825 2 3 , 500 10, 085	28, 474 52, 200 44, 187 2, 075 2, 400 507
4	18, 574 52, 841 25	6 2	4	1 15	26	106	18, 226 52, 840	157	48 1 8	103, 705 125, 005 47, 000	16, 150 45, 000 30, 000	14, 900 10, 500 19, 800	7, 703 30, 900 600
	385, 560	34, 001	ð, 076	35, 752	5, 858	96, 477	180, 153	3, 743	24, 500	13, 698, 912	1, 199, 545	683, 148	1, 008, 16 3
8 507 13 12 31 122 15 7 15 47	918 37, 024 6, 687 7, 750 5, 783 10, 457 193, 148 1, 604 1, 60, 119	3, 335 125 8, 342 924 397 2, 679 749 13 104 545 3, 162	555 19 2,899 345 349 2 2 88 88	2, 929 10 15, 753 71 40 2, 479 1, 055 40 133 2, 559	180 467 256 1,007 50 75 73 847 265	60 88 66 874 3,953 91,049 48	58 597 3,098 1,600 1,517 101,680 856 58,039 924	1, 265 2, 324 130 	2,006 151 8,787 238 1,710 201 7,053 18 110 1,535	1, 180, 480 35, 005 5, 112, 250 229, 600 124, 900 615, 850 561, 400 549, 700 35, 800 377, 932	86, 125 6, 700 455, 195 52, 850 13, 250 53, 750 25, 400 194, 125 9, 400 23, 200	59, 450 4, 500 255, 133 6, 200 7, 600 46, 650 21, 260 63, 850 1, 500 9, 750	69, 568 1, 000 268, 044 16, 300 10, 775 42, 750 25, 094 70, 750 4, 975 32, 982
42 23 4 9 10 12	9, 879 5, 679 2, 840 3, 674 4, 060 1, 849	40 2, 485 3, 501 	7 50 288 45	150 6, 857 228 75 1, 550 102	2, 457 20 499 10 23	14 95 	2 2, 200 2, 315		98 467 1, 660 640 128 640	46, 330 1, 231, 100 722, 400 6, 500 1 74, 205 564, 100	13, 925 50, 500 51, 800 3, 350 15, 275 46, 300	4, 360 34, 130 17, 750 2, 750 9, 550 9, 500	56, 325 3, 750 66, 950 121, 800 350 15, 800 132, 200 7, 750
29 4	7, 649 1, 282	5, 138 1	, 349	1, 721			137		304	879, 200 3, 360	35, 850 1, 200	28, 475 1, 000	60, 700 300
220	253, 637	3, 675	633	1, 636	7, 391	18, 857	223, 154	105	3, 186	1, 837, 427	391, 446	216, 150	108, 703
15 45 17 6 19 14 13 16 22 17 16 17 3	$\begin{array}{c} 5,482\\62,527\\17,994\\743\\11,990\\6,551\\2,543\\49,386\\38,257\\26,154\\11,130\\16,304\\4,516\end{array}$	$114 \\ 582 \\ 110 \\ 68 \\ 426 \\ 270 \\ 265 \\ 278 \\ 893 \\ 236 \\ 274 \\ 1 \\ 1$	30 108 68 42 95 100 10 10 98 62 20	134 241 10 48 65 360 450 70 50 208	944 918 20 1,740 202 125 1,300 457 190 1,495	717 357 30 8, 554 110 373 1, 872 1, 710 134	613 1,386 5,124	5	28 578 91 529 105 28 15 1,574 99 50	107, 140 417, 260 190, 539 23, 200 160, 997 83, 000 86, 100 217, 538 147, 790 183, 415 80, 708 103, 995 35, 745	27, 500 60, 415 103, 191 12, 700 38, 500 17, 776 21, 660 23, 125 15, 065 24, 900 19, 250 20, 875 6, 500	$\begin{array}{c} 21,000\\ 33,850\\ 25,750\\ 9,100\\ 25,285\\ 9,625\\ 15,050\\ 16,350\\ 11,540\\ 16,050\\ 12,600\\ 14,950\\ 8,5,000\\ \end{array}$	$\begin{array}{c} 12, 634\\ 18, 129\\ 12, 823\\ 1, 750\\ 14, 987\\ 4, 550\\ 5, 740\\ 7, 560\\ 7, 300\\ 6, 500\\ 10, 650\\ 1, 530\\ \end{array}$
675	2, 105, 833	11, 985	2, 318	4, 132	9, 182	162, 515	1, 907, 164	324	8, 263	10, 126, 071	1, 527, 239	841, 870	474, 376
8 84 135 71 5 37 5 51 204	17, 678 12, 283 14, 467 126, 545 82 16, 399 35, 623 19, 052 700, 138	80 50 2, 622 1, 678 281 33 314 26 677 5, 934 240	20 35 45 314 86 250 2 175 1, 391	40 50 138 579 24 344 80 221 2, 636 20	918 2, 202 105 333 3, 605	134 793 34 8 5, 159 16, 112	143,900 17,375 8,177 8,307 121,471 13 14,284 35,397 12,197 668,240 877,803	16 129 42 137	$\begin{array}{c} 1\\ 65\\ 324\\ 2,537\\ 1,559\\ 2\\ 1,052\\ 118\\ 290\\ 2,088\\ 232\\ \end{array}$	219, 545 169, 760 748, 844 619, 000 774, 375 11, 300 171, 750 133, 950 415, 565 3, 906, 993 2, 894, 999	13,940 64,350 152,305 132,095 159,839 3,850 41,825 6,750 64,061 844,724 43,500	11, 400 14, 300 99, 945 84, 445 80, 109 2, 000 24, 700 1, 700 37, 966 459, 455 25, 650	5, 750 12, 625 42, 836 54, 368 62, 955 925 17, 840 3, 160 26, 836 204, 208 42, 873
773	91, 476	53, 439	702	5, 145	2, 818	527	8, 091	469	22, 790	14, 968, 981	1, 312, 400	892, 935	997, 314
7 52 5 7 115 81 29 8 114 42 79 5 18 169 29 6 7	940 4, 351 1, 200 1, 273 8, 225 8, 997 4, 843 1, 170 7, 954 9, 461 11, 035 1, 000 3, 460 17, 449 0, 679 6, 679 4, 44	23 2, 523 3 10 6, 989 7, 362 2, 453 139 5, 228 2, 242 9, 061 5, 2996 13, 339 9, 962 31	$ \begin{array}{c} 1 \\ 75 \\ 11 \\ 93 \\ 57 \\ 4 \\ 4 \\ 14 \\ 13 \\ 68 \\ 116 \\ 242 \\ 5 \\ \end{array} $	181 176 40 387 789 739 941 117 472 27 640 627 3	2 54 30 270 135 704 189 417 63 37 196 129	2 75 202 10 10 70 156	69 953 15 57 352 380 189 426 780 20 317 700	38 38 1 	845 1, 518 841 650 597 516 458 1, 162 6, 819 971 169 211 2, 742 3, 654 2	52,000 1,146,200 22,850 39,700 1,550,600 1,773,875 580,500 127,800 843,100 944,276 964,276 964,276 964,276 964,276 964,276 964,276 964,276 964,276 964,276 964,260 24,000	$\begin{array}{c} 10,950\\ 129,100\\ 6,900\\ 3,250\\ 286,745\\ 120,950\\ 28,825\\ 11,200\\ 52,550\\ 42,030\\ 153,820\\ 2,200\\ 40,550\\ 358,200\\ 58,950\\ 4,700\end{array}$	7,400 97,475 5,200 3,100 190,750 78,450 24,600 6,700 36,925 25,940 90,200 90,200 1,150 33,850 246,125 41,750 2,700	$\begin{array}{c} 2,775\\ 66,604\\ 900\\ 750\\ 122,480\\ 140,750\\ 55,805\\ 6,350\\ 87,837\\ 49,741\\ 138,733\\ 2,120\\ 35,410\\ 245,400\\ 38,719\\ 500\\ 1,350\\ \end{array}$
	ber of arms April 1, 1980 499 27 1980 499 27 49 27 40 7 11 11 26 6 4 4 1,008 8 507 11 11 12 23 4 4 9 10 21 22 13 12 22 115 7 15 5 7 7 115 7 8 11 20 20 20 20 20 20 20 20 20 20 20 20 20	Num- ber of farms All land 1 in farms 49 8,280 27 3,104 40 157,335 7 3,104 40 157,335 7 11 42 13 6 52,841 6 52,841 6 52,841 7 10,330 8 918 507 37,024 13 6,857 12 7,750 31 6,877 12 10,457 15 60,119 47 6,340 9 3,674 10 4,060 12 1,849 20 7,649 4 2,263,637 15 5,482 46 743 10 11,300 17 17,17,994 17 17,678 38,257 16,399 53,562	Num- ber of farms All land in farms Crops har- vested 49 8, 280 (acres) 49 8, 280 (acres) 49 8, 280 (acres) 11 427 3, 104 1, 048 40 157, 335 823 7 11 423 4 2 20 18, 574 6 6 6 52, 841	Num- ber of farms Crop land April All land in farms Crops har- vested Crops failure (acres) (acres) (acres) 49 8,280 (acres) (acres) 49 8,280 (acres) (acres) 40 157,335 823 227 7 14 42 10 11 423 4 11 423 4 26 18,674 6 4 26 18,674 6 4 40 25 2 13 6,687 924 345 15 10,330 3,385 555 12 7,750 397 13 6,687 924 345 15 10,457 749 2 14 8,480 15 60,119 545 16 10,457 550	Num- ber of Iarms Crop land April 1930 All land in farms Crops har- vested Crop land 49 8.280 (acres) (acres) (acres) 49 8.280 465 357 309 27 3.104 1.045 50 222 40 1.7,335 823 227 745 11 433 4 2 26 18,574 6 4 1 4 25 2 15 10 31 5,678 345 16 1 40 25 2 15 16 11 433 4 2 15 1003 355, 560 34,001 5,076 35,759 299 11 433 1,42 2,899 15,752 2,479 122 10,457 746 2 1,055 16 122 10,477	Num, bar of Aprin 1950 Crop land In farms Crops har- sources Crop land fallow fal	Num. April Crop land Pasture April In farms Crops har- failure Idje or failure Plow- failure Vood- failure 40 8,280 (acres) (acres) (acres) (acres) (acres) 40 8,280 (acres) (acres) (acres) (acres) (acres) 40 8,280 (acres) (acres) (acres) (acres) (acres) 41 42 10 10 301 130,381 11 433 4 15 26 18,574 6 4 1 26 106 4 25 15 1,008 885,680 34,001 5,076 35,782 5,858 96,477 87 10,330 3,835 555 2,920 1807 85 13 6,687 0307 470 73 14 6,441	Num- farms $Crop land$ Pasture land All land in farms Crop solution Plow- falline Wood- falline All other 40 8, 280 (acres) (acres) <t< td=""><td>$\begin{array}{ c c c c c c c c c c c c c c c c c c c$</td><td>bar of April 118700 (arres) Crop land Pasture land Month Mark mail basi (arres) All land (arres) All land (arres) All land (arres) All land (arres) All land (arres) All land (arres) Month (arres) All land (arres) Month (arres) All land (arres) Month (arres) All land (arres) All larres All land (arres)<td>Nume Immuni Information Informa</td><td>Nume harden harden in dermi 1800 Crop hand besture vested Crop hand hallor Parture hand besture hand besture hand besture hand besture seture hand besture seture hand besture hand hand hand hand hand hand hand hand</td><td>Nume Applial Applial biolo Crop land Parture land Wood All status biol biol biol biol biol biol biol biol</td></td></t<>	$ \begin{array}{ c c c c c c c c c c c c c c c c c c c$	bar of April 118700 (arres) Crop land Pasture land Month Mark mail basi (arres) All land (arres) All land (arres) All land (arres) All land (arres) All land (arres) All land (arres) Month (arres) All land (arres) Month (arres) All land (arres) Month (arres) All land (arres) All larres All land (arres) <td>Nume Immuni Information Informa</td> <td>Nume harden harden in dermi 1800 Crop hand besture vested Crop hand hallor Parture hand besture hand besture hand besture hand besture seture hand besture seture hand besture hand hand hand hand hand hand hand hand</td> <td>Nume Applial Applial biolo Crop land Parture land Wood All status biol biol biol biol biol biol biol biol</td>	Nume Immuni Information Informa	Nume harden harden in dermi 1800 Crop hand besture vested Crop hand hallor Parture hand besture hand besture hand besture hand besture seture hand besture seture hand besture hand hand hand hand hand hand hand hand	Nume Applial Applial biolo Crop land Parture land Wood All status biol biol biol biol biol biol biol biol

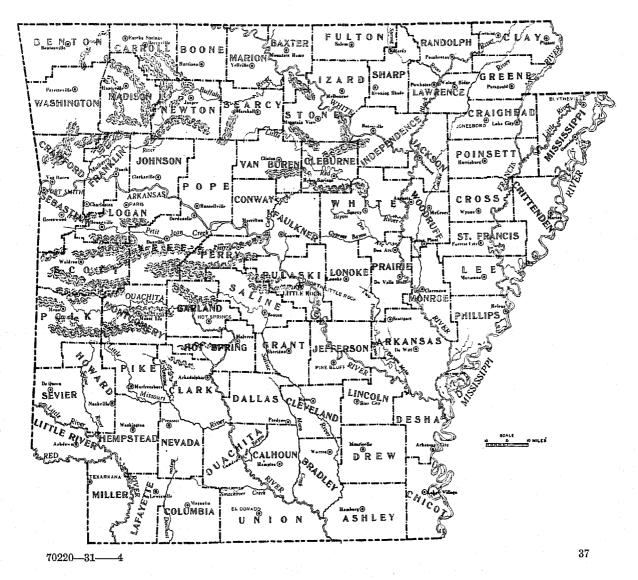
.

¹ Precincts: 13, Copper Creek; and 20, Youngsberg.

¹ Precincts: 1, Nogales; and 9, Montana Camp.

ARKANSAS





NUMBER OF FARMS, FARM ACREAGE, AND SPECIFIED FARM VALUES, BY COUNTIES AND MINOR CIVIL DIVISIONS: 1930

						13711/14		U						
· · · · · · · · · · ·			IND IN FAI) USE IN 1		SPECIFIEL	FARM VAL	UES, APRIL	1, 1930
COUNTY AND MINOR CIVIZ TURNSON	N am- ber of farms Ayril 1, 1,90	Ali land in fams		rop land Crop			ssture ian Wood- lan-l		Wood- land not used for pasture	All other land in farms	Farm land and buildings	All farm buildings	Farmers' dwellings	Farm imple- ments and ma- chinery
		(4.998)	(@c7 c #)	(acres)	(@07e8)	(geres)	(acres)	(ecres)	(acres)	(acres)	(dollars)	(dollars)	(dollars)	(dollars)
THE STATE	242, 334	16, 042, 962	8, 981, 834	282, 250	1,003,944	1,169,961	2,064,268	558, 167	3, 378, 967	974, 251	547, 828, 250	139,908,452	94, 841, 462	33, 116, 340
APERSON COUNTY	2, 301	215, 722	148, 775	8, 449	64, 178	19, 194	18, 986	4, 820	50, 631	13, 195	12, 156, 369	2, 699, 067	1, 522, 700	1, 460, 987
Arkanasa townahip Barton townahip Bayon Meto townahip Thewer townahip Chester townahip Creater townahip Creater townahip Contant townahip	118 82 151 65	14, 551 5, 370 21, 250 4, 603 15, 875 11, 106 16, 054	4, 917 3, 851 11, 016 1, 148 4, 678 4, 753 9, 932	228 5 230 21 282 177 1, 025	2, 212 194 4, 673 839 4, 126 1, 174 3, 920	709 200 1, 369 44 789 228 367	1, 103 175 1, 242 1, 274 2, 534 1, 131 2, 225	123 25 54 200 73 160	4,970 865 3,940 1,738 2,391 1,925 1,006 683	289 55 732 129 705 1,650 399 387	477,890 135,500 845,775 97,650 482,650 438,470 722,490 1,221,700	117, 620 44, 880 193, 100 30, 610 124, 660 79, 850 162, 150 261, 565	62,040 34,575 97,150 20,540 81,700 40,475 89,100 129,720	92, 005 11, 080 102, 138 6, 720 57, 807 43, 525 85, 028 157, 622
(Jum Pond township Henton township, Keaton township, La Grue township, McFail township, Mill Bayou township, Merris township, Praint de Lase township, Fraint de Lase township, Frainte township,	116 306 149 74 100 105 122	20, 104 7, 464 29, 223 27, 223 28, 379 20, 139 20, 818 14, 228 43, 236 12, 071	$\begin{array}{c} 10,065\\ 4,550\\ 12,262\\ 12,413\\ 0,650\\ 18,254\\ 10,553\\ 5,728\\ 18,229\\ 4,662\\ \end{array}$	1440 433 1, 269 473 1, 079 758 139 1, 204 605	6, 309 113 1, 433 4, 446 4, 235 4, 246 4, 246 2, 542 5, 105 2, 446], 364 153 1, 492 2, 856 1, 030 1, 046 1, 243 712 4, 216 1, 179	608 412 1, 226 3, 515 289 444 843 209 1, 636 1, 636	295 49 536 533 426 160 135 322 634 505	1, 695 9, 455 720 1, 903 1, 598 2, 215 4, 054 9, 466 2, 007	272 2,206 949 370 714 521 591 2,716 510	8,7,935 680,510 1,138,550 880,649 1,643,225 1,115,825 373,990 1,115,560 412,000	88, 350 143, 150 235, 800 209, 410 372, 800 191, 730 105, 000 255, 586 83, 206	64, 675 97, 240 153, 450 90, 900 202, 700 99, 875 66, 740 146, 520 45, 300	21, 680 75, 210 126, 820 141, 015 221, 265 97, 085 51, 090 113, 553 56, 744
Asiley County	8, 641	164, 207	90, 069	1, 181	8, 481	7, 696	14, 799	8, 042	82, 667	6, 342	8, 508, 157	1, 541, 724	1, 183, 738	440, 633
Babmer township. Bayon township. Beerhouse township. Beerhouse township. Carter township. Le Bastrop township. Legynt township. Ertra township. Ertra township. Marke Salma township. Marke Salma township. Marke Salma township. Perthand township. Prairis township. Union township. Union township. White township.	68. 37. 755 1233 4451 775 1681 775 1682 2128 2422 2422 2422 1383	9, 416 9, 272 2, 957 3, 811 7, 194 8, 873 4, 369 8, 873 2, 103 4, 369 4, 369 2, 103 1, 948 5, 733 1, 948 5, 733 1, 948 5, 767 1, 2, 812 2, 812 1, 2, 812 1, 2, 812 1, 2, 813 1, 2, 813 2, 813 1, 2,	2, 868 1, 276 6155 1, 682 1, 961 13, 664 2, 493 1, 343 1, 345 4, 753 2, 252 4, 259 4, 078 3, 257 6, 259 4, 078 2, 259 4, 259 2,	3 27 12 19 38 184 106 27 76 265 14 14 78 31 50 21 230	229 331 89 6655 859 1,019 1,222 415 253 254 207 195 51 40 1,848 163 414 711	$\begin{array}{c} & b1 \\ & 117 \\ & 289 \\ & 43 \\ & 571 \\ & 3, 374 \\ & 441 \\ & 244 \\ & 372 \\ & 190 \\ & 94 \\ & 559 \\ & 18 \\ & 532 \\ & 1, 623 \\ & 65 \\ & 1, 615 \\ & 528 \\ & 528 \end{array}$	878 117 624 153 2,298 729 1,351 565 565 172 941 249 1,190 89 423 821 69 1,916 1,265	3 5 8 608 142 95 108 72 80 30 514 15 40 851 461 10	5,153 1,345 1,151 995 142 508 3,081 1,638 2,050 3,439 735 4,177 195 185 3,975 3,975 3,302 570	241 80 117 272 243 454 231 636 636 163 97 160 372 36 470 1,011 185 348 1,226	403,290 94,900 61,286 118,995 221,970 1,077,415 311,334 94,280 94,280 86,729 60,100 334,670 334,670 334,670 334,610 234,164 216,1410 234,165	59, 125 21, 280 16, 175 24, 735 102, 535 172, 970 131, 370 33, 275 60, 885 16, 055 89, 813 66, 040 161, 030 77, 105 56, 175 78, 900 338, 826	42, 139 15, 095 11, 695 18, 170 76, 620 95, 350 95, 35	22, 048 4, 345 6, 940 12, 035 16, 470 47, 470 33, 640 10, 115 5, 082 23, 887 21, 173 38, 360 38, 620 11, 863 19, 483 10, 481
Baxtor County	1, 447	177, 707	82,787	631	8, 283	15, 512	52, 874	9,041						
Bay on township Big Flat township Restort township Green wood township Green wood township Independence township Logan township Long Lock township Mail township Mail township Mail township Mail township Mail township Mail township Pigeon township Pigeon township Union township Union township	1288 811 218 218 218 218 218 218 218 218	28, 898 8, 972 6, 534 14, 131 7, 753 3, 725 4, 916 5, 899 13, 576 15, 599 13, 576 15, 599 15, 492 16, 492 16, 492	3, 832 1, 458 825 2, 203 1, 682 840 2, 113 1, 195 1, 195 1, 270 3, 679 2, 466 1, 779 2, 466 1, 779 2, 482	18 51 65 65 65 65 61 21 24 29 85 85 85 85 85 81 21 21 21 21 7 7	283 671 328 1, 132 342 15 244 842 101 280 617 1. 497 353 755 426 426	1,916 207 141 1,242 64 472 230 581 8,785 581 8,230 581 8,230 581 8,230 581 8,230 581 8,230 581	61, 87 6, 187 734 666 3, 739 798 309 2, 004 2, 890 676 339 2, 592 8, 074 8, 088 1, 647 11, 006 2, 125	2, 841 2, 881 452 2500 191 227 666 666 808 40 27 414 359 184 924 140 1, 726	58,074 5,282 4,303 4,205 5,043 4,595 1,735 1,036 6,525 2,525 2,525 2,525 2,525 2,525 2,525 2,629 6,141 1,224 4,278 7,960	6,465 691 196 107 207 119 1,261 1379 110 121 632 783 188 124 113 205	8, 284, 114 845, 615 106, 170 114, 575 263, 842 107, 475 220, 380 107, 475 220, 185 107, 475 453, 407 107, 855 453, 407 107, 855 142, 315 199, 000 406, 045	919,800 95,825 38,160 77,075 18,435 48,025 19,000 17,800 63,125 122,435 53,225 53,225 53,225 190,075	581, 320 55, 510 21, 715 18, 850 46, 475 12, 295 28, 080 11, 375 36, 425 78, 140 38, 010 38, 010 38, 900 12, 215	$ \begin{array}{c ccccccccccccccccccccccccccccccccccc$
Benton County		417,008	181, 147	7,009	81, 776	63, 664	112, 421	26, 939	\$8, \$45	20, 855	20, 816, 860	6, 815, 336	4, 220, 838	1, 115, 096
A more down low motif and township Ball township Ball township Ball township Brightwark township Brightware township Convile township Convile township Dickness township Electrade township Flast township Flast township First township First township Confinal townshi	1211 111 885 114 180 600 229 185 455 455 455 455 455 455 455 455 455 4	11, 622 11, 822 11, 873 1, 400 12, 603 13, 984 15, 935 15, 888 15, 888 15, 7, 712 8, 265 14, 168 14, 168 14	5, 7683 5, 7683 5, 777 4, 7832 1, 9787 5, 4, 9857 5, 4, 9857 5, 4, 9857 5, 4, 9857 5, 4, 9857 5, 4, 9857 5, 5, 6, 985 5, 5, 5, 5, 5, 5, 5, 5, 5, 5, 5, 5, 5, 5	174 818 2200 121 270 127 127 127 122 122 122 122 122	$\begin{array}{c} 786\\ 1,076\\ 467\\ 294\\ 3007\\ 1,221\\ 465\\ 1,281\\ 1,281\\ 1,281\\ 628\\ 829\\ 2,401\\ 603\\ 616\\ 1,929\\ 616\\ 1,616\\ 1,929\\ 1,616\\ 1,616\\ 1,412\\ 2,528\\ 386\\ 1,432\\ 2,528\\ 386\\ 1,432\\ 2,528\\ 886\\ 1,432\\ 2,528\\ 886\\ 1,432\\ 2,528\\ 886\\ 1,432\\ 2,528\\ 886\\ 1,432\\ 2,528\\ 886\\ 1,432\\ 2,528\\ 1,432\\ 2,528\\ 1,432\\ 2,528\\ 1,432\\ 2,528\\ 1,432\\ 2,528\\ 1,432\\ 1,432\\ 2,528\\ 1,432\\ $	1,891 2,041 3,555 1,832 1,670 1,663 2,927 2,927 2,923 2,923 2,923 2,923 2,923 2,923 2,923 2,923 2,923 2,923 2,924 2,924 2,924 2,924 1,917 2,944 1,047 2,844 1,047 2,844 1,057 8,1917 2,844 1,057 8,1917 2,844 1,057 8,1917 2,844 1,057 8,1917 2,844 1,057 2,944 1,057 1,057 1,057 2,944 1,057 1,	$\begin{array}{c} 1, 104\\ 2, 650\\ 7, 201\\ 4, 410\\ 1, 279\\ 4, 210\\ 1, 279\\ 4, 210\\ 1, 279\\ 4, 210\\ 1, 279\\ 4, 210\\ 1, 279\\ 4, 210\\ 1, 279\\ 4, 210\\ 1, 279\\ 4, 210\\ 1, 279\\ 4, 210\\ 1, 279\\$	1,940 940 337 173 561 818 429 576 433 484 2,583 576 685 576 685 576 685 576 926 452 289 713 852 1,284 1,056 3,179 941 560 1,244	933 632 7694 1, 822 7745 973 9745 973 9745 973 9745 973 9745 973 9745 973 9745 973 9745 973 9745 973 9745 973 9745 973 9745 975 975 975 975 975 975 975 975 975 97	597 623 639 998 299 469 469 4224 224 783 620 1,427 877 1,71 324 402 390 417 1,137 402 417 1,137 1,904 1,137 1,904	761, 970 445, 700 356, 550 435, 060 578, 315 164, 425 860, 835 783, 960 283, 730 182, 550 280, 205 379, 140 880, 420 776, 980 1, 806, 140 880, 420 776, 980 1, 806, 140 822, 920 776, 980 1, 806, 140 802, 920 776, 980 1, 806, 140 802, 920 776, 980 1, 806, 140 802, 920 776, 980 1, 806, 140 802, 920 775, 988 461, 033 755, 968 2, 325, 835 73, 250 144, 715 498, 900	72,400 124,000 118,950 179,005 263,175 176,925 176,925 176,925 176,925 176,925 176,925 178,980 70,750 85,735 118,255 234,705 234,754 244,754 245,785 244,754 245,785 244,754 245,785 244,754 245,785 244,754 245,785 244,754 245,785 244,754 245,785 244,754 245,785 244,754 245,785 244,754 245,785 244,7555 244,7555 244,7555 244,7555555555555555555555555555555555	$\begin{array}{c} 129, 585\\ 62, 500\\ 43, 750\\ 62, 000\\ 80, 025\\ 123, 715\\ 27, 575\\ 163, 400\\ 123, 965\\ 27, 950\\ 612, 550\\ 612, 550\\ 612, 550\\ 612, 550\\ 612, 550\\ 193, 545\\ 513, 285\\ 60, 565\\ 48, 200\\ 74, 770\\ 193, 545\\ 410, 240\\ 11, 750\\ 24, 400\\ 87, 965\\ \end{array}$	$\begin{array}{c} 52, 630\\ 31, 726\\ 17, 620\\ 17, 620\\ 17, 620\\ 17, 620\\ 12, 410\\ 12, 410\\ 58, 647\\ 41, 360\\ 34, 796\\ 8, 230\\ 122, 950\\ 14, 225\\ 12, 395\\ 22, 855\\ 25, 821\\ 25, 8$

NUMBER OF FARMS, FARM ACREAGE, AND SPECIFIED FARM VALUES, BY COUNTIES AND MINOR CIVIL DIVISIONS: 1930-Continued

		ALL L	AND IN FAI	MS, APR	IL 1, 1930.	, CLASSIFI	ED ACCOR	DING TO	USE IN 1	929	SPECIFIEL	FARM VAL	UES, APRIL	1, 1930
COUNTY AND MINOR CIVIL DIVISION	Num- ber of farms April 1, 1930	All land in farms		rop land			sture lan		Wood- land not used for	All other land in	Farm land and buildings	All farm buildings	Farmers' dwellings	Farm imple- ments and ma-
	1930		Crops harvested	Crop failure	Idle or fallow	Plow- able	Wood- land	All other (acres)	pasture (acres)	farms (acres)	(dollars)	(dollars)	(dollars)	chinery (dollars)
Benton County- Continued. Sugar Creek township Wager township Walkace township Walut township War Eagle township Washington township Yell township.	94 102 05 153 88 268 67	8, 443 8, 036 6, 030 15, 118 13, 450 9, 992 15, 589 9, 825	(acres) 2, 430 2, 183 1, 933 4, 262 2, 047 2, 671 7, 629 2, 512	(acres) 144 105 138 426 95 66 257 531	(acres) 691 435 382 1,043 734 344 1,343 572	(acres) 1, 476 1, 073 334 1, 597 1, 995 1, 533 2, 648 910	(acres) 1, 416 4, 474 1, 645 5, 443 8, 418 4, 475 2, 319 3, 478	207 68 851 657 762 77 516 189	1, 286 31 397 1, 101 2, 981 527 265 1, 151	793 267 350 529 1,418 299 612 482	305, 866 428, 880 230, 100 660, 835 245, 700 268, 100 1, 410, 600 299, 500	95, 680 136, 225 74, 825 194, 020 71, 800 78, 020 862, 600 64, 000	66, 840 92, 015 88, 190 132, 870 48, 270 50, 110 227, 758 34, 275	13, 665 12, 615 17, 313 39, 288 11, 545 15, 580 80, 440 12, 155
Boone County	1, 923	249, 713	50, 856	1, 395	14, 032	54, 789	64, 943	15, 902	36, 023	11, 793	5, 754, 180	1, 685, 577	1, 019, 940	304, 785
Batavia township	50 64 96 26	$\begin{array}{c} \$, 013\\ 21, 465\\ 6, 032\\ 6, 577\\ 8, 252\\ 12, 778\\ 2, 764\\ 13, 151\\ 3, 358\\ 4, 395\\ 7, 724\\ 17, 870\\ 10, 616\\ 9, 051\\ 15, 819\\ 7, 732\\ 11, 438\\ 8, 845\\ 27, 983\\ 7, 732\\ 12, 762\\ 12, 5, 622\\ 4, 488\\ \end{array}$	$\begin{array}{c} 1,227\\ 2,106\\ 2,303\\ 1,177\\ 1,602\\ 2,704\\ 2,155\\ 1,266\\ 1,085\\ 1,370\\ 2,467\\ 1,085\\ 2,100\\ 2,113\\ 5,876\\ 1,576\\ 2,100\\ 2,113\\ 5,836\\ 1,180\\ 2,000\\ 2,113\\ 5,836\\ 1,180\\ 2,000\\ 2,113\\ 5,836\\ 1,180\\ 2,000\\ 2,113\\ 5,836\\ 1,180\\ 2,000\\ 2,113\\ 5,836\\ 1,180\\ 2,000\\ 2,113\\ 5,836\\ 1,180\\ 2,000\\ 2,113\\ 5,836\\ 1,180\\ 2,000\\ 2,113\\ 5,836\\ 1,180\\ 2,000\\ 2,000\\ 2,113\\ 1,180\\ 2,000\\ 2,$	329 500 13 129 78 19 33 10 238 84 10 238 84 30 20 20 40 40 40 40 40 40 41 41 41 41 41 41 41 41 41 41	673 622 207 783 135 229 411 744 557 658 676 206 1,165 275 1,165 275 1,406 273 1,043 273 3,376 367	$1,925 \\ 3,311 \\ 930 \\ 3,832 \\ 402 \\ 1,558 \\ 3,832 \\ 402 \\ 1,558 \\ 7,960 \\ 1,558 \\ 7,960 \\ 1,558 \\ 7,960 \\ 2,463 \\ 1,558 \\ 7,702 \\ 2,463 \\ 1,558 \\ 3,855 \\ 2,090 \\ 3,628 \\ 535 \\ 2,508 \\ 1,50$	$\begin{array}{c} 1,844\\ 10,596\\ 3229\\ 1,746\\ 2,096\\ 2,096\\ 2,086\\ 4461\\ 3,538\\ 4461\\ 3,538\\ 4,781\\ 3,600\\ 3,74\\ 2,207\\ 2,105\\ 2,781\\ 4,130\\ 1,558\\ 2,955\\ 2,955\\ 2,955\\ 2,955\\ 2,955\\ 2,955\\ 2,955\\ 2,955\\ 2,663\\ 2,837\\ 1,561\\ 1,185$	$\begin{array}{c} 650\\ 1, 910\\ 5, 55\\ 143\\ 606\\ 1, 174\\ 466\\ 72\\ 268\\ 1, 059\\ 651\\ 011\\ 1, 273\\ 648\\ 619\\ 418\\ 1, 221\\ 833\\ 854\\ 148\\ 264 \end{array}$	773 2,422 248 581 1,946 3166 3,705 198 363 383 391 3,069 648 3,786 6415 471 4,115 4,715 3,400 2,596 1,925 3,500 1,940 1,	$\begin{array}{c} 593\\ 418\\ 247\\ 363\\ 268\\ 85\\ 85\\ 161\\ 1,161\\ 172\\ 196\\ 614\\ 404\\ 404\\ 404\\ 404\\ 404\\ 406\\ 278\\ 278\\ 205\\ 212\\ 2406\\ 2,713\\ 148\\ 1,75\\ 22\\ 467\\ \end{array}$	$\begin{array}{c} 247, 350\\ 274, 050\\ 321, 440\\ 100, 080\\ 215, 825\\ 415, 450\\ 85, 150\\ 223, 850\\ 146, 500\\ 146, 500\\ 192, 100\\ 856, 710\\ 174, 360\\ 280, 110\\ 220, 025\\ 175, 055\\ 208, 050\\ 217, 000\\ 212, 896\\ 554, 435\\ 100, 470\\ 235, 600\\ 147, 000\\ 147, 000\\ 66, 075\\ \end{array}$	$\begin{array}{c} 53, 350\\ 80, 075\\ 80, 075\\ 112, 900\\ 80, 130\\ 62, 225\\ 124, 400\\ 23, 412\\ 87, 600\\ 52, 800\\ 88, 600\\ 50, 775\\ 246, 100\\ 19, 870\\ 85, 875\\ 65, 010\\ 29, 100\\ 68, 250\\ 88, 685\\ 65, 015\\ 246, 100\\ 29, 100\\ 68, 250\\ 88, 685\\ 65, 015\\ 245, 010\\ 29, 100\\ 68, 250\\ 88, 685\\ 65, 015\\ 245, 010\\ 29, 100\\ 68, 250\\ 88, 685\\ 65, 015\\ 29, 100\\ 68, 250\\ 88, 685\\ 65, 015\\ 20, 100\\ 10, 100\\$	20, 800 (5, 500 (2, 950 18, 245 142, 620 (67, 235 15, 555 15, 555 15, 555 15, 555 16, 725 35, 600 22, 800 123, 150 12, 756 153, 150 12, 756 55, 890 42, 335 18, 540 46, 525 57, 495 40, 400 73, 350 19, 085 38, 110 22, 875 11, 200	$\begin{array}{c} 11, 246\\ 22, 040\\ 15, 250\\ 3, 527\\ 12, 810\\ 25, 610\\ 3, 605\\ 12, 655\\ 5, 545\\ 3, 700\\ 10, 015\\ 37, 966\\ 7, 645\\ 17, 505\\ 8, 550\\ 13, 035\\ 12, 675\\ 17, 505\\ 8, 550\\ 13, 035\\ 12, 675\\ 8, 250\\ 420\\ 11, 885\\ 2, 195\\ \end{array}$
Bradley County	2,000	124, 709	50, 485	489	7, 315	4, 924	7, 848	1, 394	48, 278	4,476	2, 956, 417	1, 019, 677	761, 715	254, 418
Clay township Eagle township Marion township Ouachita township Palestine township Pennington township River township Sumpter township Washington township	142 816 96 118	15, 761 3, 361 6, 712 6, 536 5, 864 7, 979 52, 543 7, 019 6, 953 11, 981	6, 604 1, 257 2, 969 2, 214 2, 496 3, 869 20, 069 2, 047 2, 712 6, 248	125 6 29 6 16 45 143 31 30 57	935 261 111 434 435 157 2,904 771 651 656	847 36 26 217 99 195 2,905 72 206 321	571 132 224 429 528 334 3,793 220 626 491	90 14 38 18 63 901 47 105 114	6,250 1,530 2,974 1,993 3,044 19,980 3,072 2,223 3,518	338 125 221 244 293 272 1,848 159 400 576	302,888 65,575 134,035 120,745 149,202 146,680 1,389,360 110,407 216,340 815,180	90, 795 18, 895 37, 875 41, 850 53, 047 42, 945 485, 395 29, 430 100, 860 118, 585	59, 885 15, 085 30, 125 29, 600 39, 275 35, 470 359, 715 22, 530 78, 055 91, 975	24, 057 8, 180 10, 900 12, 285 10, 827 12, 898 125, 121 8, 587 10, 763 30, 800
Calhoun County		119, 617	43, 474	889	4, 751	2, 677	7, 542	1, 792	50, 404	8, 108	2, 489, 436	769, 303	564, 090	159,038
Casewell township Champagnolle township Fayette township Franklin township Huey township Jackson township Locust Bayou township Moro township Polk township River township	126 27 215 33 162 75	$\begin{array}{c} 11, 261\\ 10, 195\\ 11, 944\\ 2, 348\\ 14, 635\\ 2, 876\\ 10, 830\\ 7, 457\\ 7, 228\\ 14, 992\\ 12, 786\\ 13, 065\\ \end{array}$	766 6, 411 798 4, 758 2, 072 2, 851 4, 416	21 10 47 184 128 49 56	50 373 136 261 311 398 916	236 44 280 201 66 173 436 151 717 191 182	1,144 574 473 58 743 221 570 483 717 984 714 861	192 67 414 82 118 81 190 312 98 238	5, 151 4, 278 5, 580 1, 375 6, 479 1, 594 4, 547 2, 543 2, 562 3, 594 6, 633 6, 068	285 262 478 99 325 51 356 1,347 231 4,004 312 358	221,900 201,325 382,437 33,730 898,700 48,250 252,830 117,539 166,000 344,445 280,425 241,855	36, 795 04, 325	61,750 26,710 32,765 3,825 141,810 8,200 39,925 22,055 47,455 76,065 52,600 50,930	12,880 14,964 7,560 7,500 2,955 7,588 9,482 12,883 19,795 23,237 16,205
Carroll County	1	278, 120				58, 848	78, 051	17, 764	40, 979	16,734	7, 127, 660	2, 390, 992	1, 491, 292	405, 940
Beaver township Cabanal township Carrollton township Cedar township Clifty township Cross township Dry Fork township Dry Fork township Franklin township Hickory township Liberty township Long Creek township Omega township Omega township Packard Spring township Finey township Piney township Prairie township Prairie township Yoeum township	- 88 - 26 - 51 - 20 - 371 - 86 - 86 - 207 - 112 - 112 - 80	12,665 16,924 9,031 6,021 8,031 8,524 3,700 33,913 7,744 12,544 22,995 12,037 10,032 12,037 10,032 14,058 31,388 7,255	$\begin{array}{c} 2, 722\\ 1, 733\\ 1, 220\\ 2, 820\\ 777\\ 1, 096\\ 9, 385\\ 1, 606\\ 9, 385\\ 1, 006\\ 2, 038\\ 1, 006\\ 2, 038\\ 1, 006\\ 2, 038\\ 1, 006\\ 2, 038\\ 1, 006\\ 1, 208\\ 1, 006\\ 1,$	57 100 2 58 92 2 2 12 113 526 600 222 314 526	374 5633 135 575 2575 2773 2773 2773 2773 2773 277	3,440 1,068 301 650 638 8,456 1,567 1,713 8,622 1,389 1,044 1,044 1,044 1,044 1,044 1,044 1,044 1,068	2,473 066 1,109 1,693 8,272 1,915 3,325 4,937 4,768 4,528 4,528 4,261 2,178 7,818 2,2,561	208 572 372 709 1,789 085 2,415 229 199 71 255 72 2,994	5, 528 4, 435 2255 1, 288 1, 473 1, 473 1, 473 1, 473 1, 473 1, 473 802 1, 411 1, 031 2, 332 444 4, 2, 333 1, 884 1, 203 3, 093 5, 2, 064	683 232 841 311 300 1,847 2,960 163 2,218 478 681 478 1,186 681 270 842 478	862,580 317,195 144,000 72,680 98,355 49,720 1,324,845 218,030 222,475 531,300 183,315 191,250 62,600 116,490 1,373,300 1472,155	65, 200 130, 210 63, 100 63, 100 45, 550 45, 550 10, 355 23, 815 17, 625 56, 577 181, 007 56, 577 138, 955 148, 805 148, 805	10,600 10,600 15,410 10,420 206,550 42,125 33,445 126,200 5,35,350 5,24,200 0,8,555 23,363 24,200 0,8,555 23,363 24,200 0,8,555 23,363 24,200 0,8,555 23,363 24,200 0,8,555 23,345 24,200 0,8,555 23,345 24,200 0,8,555 24,200 0,8,555 24,200 0,8,555 24,200 0,8,555 24,200 0,8,555 24,200 0,8,555 24,200 0,8,555 24,200 0,8,555 126,200 127,200 128,555 126,200 128,555 126,200 128,555 126,200 128,555 126,200 128,555 126,200 128,555 126,200 128,555 126,200 128,555 126,200 128,555 126,200 128,555 126,200 128,555	7,680 1,960 93,770 11,420 13,008 19,775 11,212 13,255 2,800 6,037 31,113

NUMBER OF FARMS, FARM ACREAGE, AND SPECIFIED FARM VALUES, BY COUNTIES AND MINOR CIVIL DIVISIONS: 1930-Continued

and a second second second second and an an an and a second second second second second second second second s			ALI LAND IN FARMS, APRIL 1, 1998, CLASSIFIED ACCORDING TO USE IN 1929								SPECIFIED FARM VALUES, APRIL 1, 1030					
COUNTY AND MINOR CIVIL STYLROOM	Num- ber of Jareas	4.7 (m. 1997) J. (rop land		a a b'a manana a baara 1990 a sana af	sture lan		Wood- land not	All	Farm land	All farm	Farmers'	Farm imple-		
and F acebook	April 1. 1930	Ali Isadi In farms	Crops barvested	Crop failure	Idle or failor	Plow- able	Wood- land	All other	used for pasture	land in farms	and buildings	buildings	dwellings	ments and ma- chinery		
ana any amin'ny amin'ny fisiana amin'ny fisiana amin'ny fanisa amin'ny fanisa amin'ny fisiana amin' amin' amin'	Val - Milang, Course	(467.08)	(acres)	(acres)	(acres)	(186768)	(acres)	(acres)	(acres)	(acres)	(dollars)	(dollars)	(dollars)	(dollars)		
Chiest County		148, 567	89, 842	1, 725	13, 469	2, 839	6, 890	2,251	22, 089	9,468	8, 646, 165	2, 068, 792	1, 597, 224	589, 010 27, 785		
Alexander tewnship Bayou Maaen tewnship Cartlan towaship Cartlan towaship Lake township Lake township Lake township McConnell township McConnell township Maneona tewnship Oden township Planters township Rasiroad township	179 447 458 138 138 824 147 281 281 281	12,799 11,200 13,327 6,260 7,648 11,202 24,564 11,202 24,56 11,202 24,57,7188	5, 554 8, 717 10, 265 12, 861 2, 825 12, 796 3, 775 6, 840 4, 384 11, 381 8, £84	280 34 160 144 77 419 176 62 62 127 134	2,562 485 1694 18 3,676 2,513 602 602 528 1,617	394 196 296 43 255 245 255 248 317 116 439	100 812 1, 547 853 202 295 57 648 607 30 731 1, 218	20 182 89 202 43 50 220 201 24 475 742	2, 123 745 724 1, 437 2, 667 2, 346 1, 601 2, 540 3, 336 1, 772 2, 106	757 294 687 649 172 583 1,961 80 1,697 2,335 253	714, 640 589, 876 937, 330 1, 208, 930 299, 086 677, 300 1, 262, 231 390, 728 375, 110 687, 640 820, 195 682, 499	$\begin{array}{c} 106, 550\\ 132, 597\\ 266, 790\\ 331, 848\\ 56, 756\\ 137, 985\\ 355, 280\\ 85, 150\\ 104, 155\\ 173, 050\\ 188, 325\\ 130, 306 \end{array}$	$\begin{array}{c} 85,760\\ 113,757\\ 227,920\\ 238,320\\ 44,050\\ 107,870\\ 247,425\\ 70,750\\ 80,605\\ 146,805\\ 139,700\\ 94,262\\ \end{array}$	27, 763 39, 978 45, 484 127, 175 9, 345 70, 879 35, 023 49, 181 33, 009 41, 537 52, 179 52, 179 57, 435		
Clark County	THE OWNER AND ADDRESS OF	884, 307	78, 354	8, 254	13, 964	14, 184	30, 719	14, 988	55, 256	20, 688	5, 403, 533	1, 339, 697	961, 842	320, 030		
Alpine township Anderson township Anderson township Anderson township Meeta Creek township Berne township Cadde township Ekkus township Creek rownship Leng Creek township Manchester township Manchester township Betth Fork township South Fork township	238 111 202 419 49 783 53 149 39 12 250 287 287 92	14, 093 28, 327 8, 191 16, 642 25, 618 4, 405 55, 432 3, 534 16, 378 3, 132 1, 635 22, 775 14, 254 18, 582 8, 717	$\begin{array}{c} 3, 498\\ 8, 579\\ 2, 405\\ 5, 961\\ 8, 285\\ 1, 9961\\ 21, 381\\ 1, 479\\ 28, 877\\ 2, 877\\ 2, 877\\ 2, 879\\ 21.8\\ 10, 21.8\\ 10, 21.8\\ 10, 2.4\\ 3, 277\\ 2, 461\\ 5, 277\\ 2, 461\\ \end{array}$	34 147 251 359 50 157 73 31 233 1 233 1 235 11 515 515 515 515	776 2, 159 305 476 2, 277 299 555 385 12 316 1, 430 2, 867 844	$\begin{array}{c} 718\\ 1,682\\ 143\\ 3,291\\ 619\\ 144\\ 5,616\\ 145\\ 480\\ 150\\ 138\\ 1,024\\ 825\\ 732\\ 427\\ \end{array}$	$\begin{array}{c} 1,853\\ 3,819\\ 302\\ 2,621\\ 1,776\\ 522\\ 10,0866\\ 127\\ 1,567\\ 271\\ 123\\ 2,849\\ 1,628\\ 1,635\\ 1,665\\ 1,665\\ \end{array}$	943 481 181 1,597 2,552 153 4,504 150 378 73 54 878 367 1,508 1,169	$\begin{array}{c} 5,219\\ 6,840\\ 3,593\\ 2,536\\ 2,993\\ 1,744\\ 11,384\\ 1,039\\ 3,902\\ 1,506\\ 452\\ 5,827\\ 5,752\\ 4,727\\ 2,742 \end{array}$	$1,654 \\1,620 \\460 \\2,022 \\6,281 \\319 \\3,406 \\222 \\588 \\102 \\57 \\1,270 \\1,690 \\1,301 \\296 \\$	$\begin{array}{c} 161,835\\ 456,655\\ 139,995\\ 402,061\\ 422,539\\ 82,680\\ 1,878,220\\ 67,290\\ 186,420\\ 30,380\\ 12,100\\ 661,573\\ 349,380\\ 429,035\\ 123,370\\ \end{array}$	42, 045 140, 755 38, 120 65, 390 85, 825 23, 895 449, 685 18, 975 49, 890 8, 750 4, 135 174, 592 92, 325 98, 875 33, 840	$\begin{array}{c} 29,075\\ 116,000\\ 26,445\\ 52,360\\ 68,760\\ 17,300\\ 17,300\\ 314,035\\ 14,725\\ 39,020\\ 6,450\\ 3,300\\ 118,581\\ 61,835\\ 72,275\\ 21,685\end{array}$	$\begin{array}{c} 3,416\\ 34,918\\ 8,000\\ 15,267\\ 2,945\\ 109,221\\ 2,725\\ 11,767\\ 1,170\\ 0,655\\ 39,897\\ 15,789\\ 22,173\\ 9,105\\ \end{array}$		
Clasy County	8, 485	234, 411	181, 519	4, 979	17, 097	17, 883	23, 402	8, 021	26, 476	15, 034	8, 614, 858	2, 025, 882	1,278, 320	409, 856		
Beenreit township Bitas Cabe township Bradeshaw township Bradeshaw township Caste township Caste township Charte Staff township Charte Staff township Charteshaw nship Chartesh township Cheveland township Cheveland township Cheveland township Cheveland township Cheveland township Rispore township Kispore township Kispore township Kispore township Neisson township Payre township Fayre township Fayre township Forked township Forked township Forked township Forked township Forked township Forked township Forked township Forked township Wilson township	257 169 223 119 24 182 406	9,000 11,2200 16,425 8,172 8,575 8,4002 15,515 8,6494 4,877 17,7000 13,4405 222,265 7,555 23,7050 13,1594 23,1594 23,1094 13,1594 7,2001 3,2007 3,2007 3,2007 3,2007	$\begin{array}{c} 4, 122\\ 4, 036\\ 5, 490\\ 3, 256\\ 4, 249\\ 5, 549\\ 5, 544\\ 4, 905\\ 5, 544\\ 4, 907\\ 5, 648\\ 9, 1, 357\\ 8, 903\\ 5, 648\\ 9, 1, 357\\ 8, 907\\ 1, 367\\ 8, 496\\ 1, 367\\ 1, 368\\ 1, 367\\ 1, 367\\ 1, 368\\ 1, 367\\ 1, 367\\ 1, 368\\ 1, 367\\ 1, 368\\ 1, 367\\ 1, 367\\ 1, 368\\ 1, 367\\ 1, 368\\ 1, 367\\ 1, 368\\ 1, 367\\ 1, 368\\ 1, 367\\ 1, 368\\ 1$	52 331 80 143 361 165 361 37 262 273 200 273 200 273 200 273 200 275 275 276 376 2576 2576 2576 2576 2576 2570 82	1, 632 337 349 326 488 488 795 322 488 488 795 322 438 488 488 392 123 683 419 51 565 5999 162 2 419 251 565 999 162 2 43 284 284 243	$\begin{array}{c} 16i\\ 247\\ 606\\ 108\\ 474\\ 194\\ 2, 604\\ 109\\ 313\\ 178\\ 74\\ 2, 518\\ 74\\ 2, 518\\ 644\\ 3, 027\\ 325\\ 404\\ 202\\ 404\\ 3, 027\\ 372\\ 2, 419\\ 402\\ 45\\ \end{array}$	$\begin{array}{c} 476\\ 437\\ 717\\ 861\\ 674\\ 810\\ 1, 224\\ 1, 661\\ 1, 224\\ 433\\ 1, 661\\ 1, 224\\ 433\\ 1, 604\\ 333\\ 1, 442\\ 1, 891\\ 330\\ 310\\ 310\\ 310\\ 310\\ 255\\ 255\\ \end{array}$	$\begin{array}{c} 45\\ 94\\ 488\\ 6\\ 176\\ 8\\ 48\\ 53\\ 50\\ 19\\ 80\\ 125\\ 1,408\\ 125\\ 1,534\\ 1,534\\ 1,534\\ 17\\ 200\\ 2,108\\ 786\\ 286\\ 10\\ \end{array}$	$\begin{array}{c} 3,281\\ 518\\ 533\\ 144\\ 430\\ 627\\ 4559\\ 401\\ 1646\\ 938\\ 2,416\\ 1,410\\ 2,039\\ \hline \\ 361\\ 969\\ 496\\ 496\\ 496\\ 3,74\\ 1,653\\ 3,74\\ 1,110\\ \end{array}$	$\begin{array}{c} 506\\ 488\\ 1, 191\\ 910\\ 910\\ 260\\ 933\\ 266\\ 494\\ 78\\ 347\\ 1, 491\\ 1, 586\\ 469\\ 722\\ 1, 491\\ 1, 586\\ 375\\ 1, 000\\ 375\\ 1, 078\\ 1, 399\\ 550\\ 143\\ \end{array}$	$\begin{array}{c} 277, 160\\ 602, 080\\ 132, 435\\ 304, 130\\ 207, 645\\ 349, 600\\ 4409, 844\\ 351, 660\\ 124, 545\\ 662, 380\\ 223, 795\\ 834, 580\\ 223, 795\\ 834, 580\\ 172, 259\\ 72, 950\\ 11, 184, 855\\ 292, 230\\ 11, 184, 855\\ 292, 230\\ 332, 055\\ 647, 005\\ 296, 005\\ 77, 755\\ \end{array}$	$\begin{array}{c} 60,085\\ 116,855\\ 38,250\\ 43,677\\ 62,535\\ 77,250\\ 114,49,15\\ 30,050\\ 28,800\\ 28,800\\ 28,800\\ 28,800\\ 181,015\\ 61,065\\ 108,105\\ 47,780\\ 21,600\\ 145,850\\ 247,030\\ 64,025\\ 105,640\\ 169,025\\ 54,130\\ 54,130\\ 18,875\end{array}$	$\begin{array}{c} 35, 665\\ 67, 740\\ 22, 660\\ 27, 780\\ 38, 625\\ 49, 430\\ 65, 710\\ 65, 710\\ 65, 710\\ 17, 160\\ 17, 160\\ 17, 160\\ 17, 160\\ 17, 160\\ 131, 215\\ 100, 850\\ 101, 300\\ 101, 300\\ 102, 300\\ 102, 300\\ 101, 300\\ 100, 300\\ 100, 300\\ 100, 300\\ 100$	$\begin{array}{c} 17,062\\ 19,135\\ 11,191\\ 6,212\\ 10,817\\ 17,730\\ 25,323\\ 16,885\\ 17,460\\ 6,305\\ 4,885\\ 26,930\\ 12,231\\ 20,060\\ 11,715\\ 3,580\\ 26,350\\ 26,350\\ 26,350\\ 26,350\\ 14,090\\ 26,350\\ 26,350\\ 14,090\\ 26,350\\ 26,350\\ 3,580\\ 26,350\\ 26,350\\ 3,580\\ 26,350\\ 3,580\\ 26,350\\ 3,580\\ 26,350\\ 3,580\\ 26,350\\ 3,285\\ 3,295\\ 3,$		
Clebarne County	1, 778	100, 084	64, 700	859	6, 168	8, 454	81, 557	7,450	44, 765	7, 731	3, 052, 588	953, 910	606, 982	227, 800		
Big Creek township, Cadron township, California township Center Post township Frances township Grassy township Grassy township Malasir township Malasir township Margan township Margan township Margan township Pine township Pine township Fine township Fine township Fine township Fine township Malasir township Fine township Fine township Malasi township Fine township Malasi township Mala township Mala township Mala township	34 159 333 124 87 363 160 366 366 37 140 37 32 386 37 32 385 367 32 385 367 32 385 367 32 385 367 32 385 367 385 367 385 367 385 367 385 386 386 386 386 386 386 386 386 386 386	$\begin{array}{c} 3, \ 8833\\ 1.5, \ 3.32\\ 4, \ 7.12\\ 6, \ 4.20\\ 9, \ 2.14\\ 7, \ 8.47\\ 1.2, \ 9696\\ 1.62, \ 8.16\\ 1.32, \ 7.841\\ 2. \ 9696\\ 2. \ 4.325\\ 1. \ 9696\\ 4. \ 7.8097\\ 2. \ 9697\\ 4. \ 7096\\ 4. \ 7096\\ 4. \ 7096\\ 4. \ 7096\\ 5. \ 7.8097\\ 5. \ 8.37\\ 7. \ 8.37\\$	883 6, 763 1, 724 5, 867 7, 668 915 925 1, 455 3, 112 1, 455 3, 112 3, 1	23 95 30 40 2 129 48 8 7 48 8 7 14 60 60 60 60 60 10 22 15 10 10 10 10 10 10 10 10 10 10	71 906 153 546 550 460 460 470 66 571 66 212 255 29 222 255 29 2222 124 377 82	$\begin{array}{c} 127\\ 1,441\\ 10\\ 1,107\\ 105\\ 359\\ 423\\ 433\\ 433\\ 381\\ 1,466\\ 64\\ 66\\ 127\\ 433\\ 282\\ 65\\ 561\\ 245\\ 561\\ 245\\ 66\\ 147\\ 387\\ 137\\ \end{array}$	2009 2, 317 2, 243 1, 759 4, 332 2, 349 2, 529 2, 669 611 217 207 207 207 207 207 207 207 207 207 20	394 576 234 402 64 139 208 8 90 76 76 17 154 135 282 299 2,307 100 121	$\begin{array}{c} 2,336\\ 3,046\\ 3,046\\ 2,551\\ 1,621\\ 2,548\\ 2,021\\ 3,980\\ 6,648\\ 2,021\\ 3,980\\ 6,648\\ 4,674\\ 1,961\\ 3,966\\ 6,74\\ 1,961\\ 3,666\\ 6,67\\ 1,280\\ 1,287\\ 1,214\\ \end{array}$	147 442 89 275 378 420 272 6060 416 297 99 99 129 884 704 522 334 502 92 65 113 125 346 114	$\begin{array}{c} 39, 850\\ 365, 920\\ 61, 900\\ 060, 830\\ 282, 015\\ 341, 200\\ 111, 625\\ 119, 810\\ 175, 760\\ 47, 715\\ 55, 175\\ 55, 175\\ 84, 358\\ 131, 025\\ 160, 540\\ 59, 255\\ 229, 935\\ 81, 350\\ 97, 500\\ 97, 550\\ 97, 500\\ 97, $	13, 875 96, 950 28, 200 17, 750 75, 075 40, 225 88, 950 38, 340 38, 340 38, 340 38, 340 38, 340 38, 355 61, 505 14, 505 14, 505 14, 505 14, 505 14, 505 16, 775 90, 760 37, 875 32, 950 23, 500 27, 885 40, 825 40, 82	$\begin{array}{c} 0,550\\ 67,105\\ 10,360\\ 12,200\\ 48,875\\ 24,070\\ 26,420\\ 30,825\\ 41,600\\ 9,800\\ 11,7645\\ 30,125\\ 82,570\\ 32,257\\ 32,257\\ 14,450\\ 22,950\\ 11,425\\ 16,950\\ 27,340\\ 7,515\\ \end{array}$	$\begin{array}{c} 3,395\\ 21,990\\ 3,869\\ 5,203\\ 16,753\\ 7,915\\ 29,430\\ 12,965\\ 3,945\\ 10,145\\ 4,035\\ 3,945\\ 10,145\\ 10,475\\ 13,970\\ 13,970\\ 13,970\\ 13,970\\ 13,970\\ 2,330\\ 14,952\\ 3,256\\ 2,200\\ 12,005\\ 3,550\\ 3,520\\ 3,$		
Cleveland County	2, 346	189, 717	50, 300	450	7, 619	9, 045	16, 154	4, 686	52, 413	10, 148	2, 886, 714	1, 051, 835	779, 384	253, 079		
Earper township Harden township Harden township Jacknee township Jacknee township Kingsland township	148 184 55 117 30 221	9, 631 11, 690 4, 379 10, 139 2, 442 17, 133	2, 918 5, 816 1, 893 2, 982 614 5, 127	13 15 5 81 7	775 809 100 158 207 1, 273	311 356 258 1, 105 31 606	616 774 761 249 1, 240 1, 180	219 286 180 176 372	4, 211 2, 979 740 4, 344 12 8, 085	570 970 632 346 131 423	$\begin{array}{c} 131, 735\\ 217, 500\\ 59, 750\\ 172, 135\\ 43, 250\\ 324, 649 \end{array}$	44, 390 79, 095 24, 750 77, 850 15, 650 97, 595	81, 850 57, 675 17, 075 59, 275 11, 615 72, 135	10, 085 21, 155 9, 275 22, 820 2, 525 19, 260		

NUMBER OF FARMS, FARM ACREAGE, AND SPECIFIED FARM VALUES, BY COUNTIES AND MINOR CIVIL DIVISIONS: 1930-Continued

		ALL L	AND IN FA	RMS, AP	RIL 1, 193	0, CLASSIF	TED ACCO	BDING T	O USE IN	1929	SPECIFIE	D FARM VA	LUES, APRIL	1. 1930
COUNTY AND MINOR CIVIL	Num- ber of farms			Crop land		1	asture la	·····		1		1		Farm
DIVISION	April 1, 1930	All land in farms	Crops har vested		Idle or fallow	Plow- able	Wood- land	All other	Wood- land not used for pasture	All other land in farms	Farm land and buildings	All farm buildings	Farmers' dwellings	imple- ments and ma- chinery
Cleveland County-		(acres)	(acres)	(acres)	(астев)	(acres)	(acres)	(acres)	(acres)	(acres)	(dollars)	(dollars)	(dollars)	(dollars)
Continued, Continued, Lee township	204 219 58 440 192 84 204 61 131	$12. 185 \\ 15, 551 \\ 3, 939 \\ 23, 610 \\ 9, 676 \\ 7, 400 \\ 15, 154 \\ 5, 148 \\ 11, 580 \\$	5, 398 6, 108 1, 479 9, 246 4, 172 2, 320 5, 540 1, 527 3, 352	22 10 35 57 25 12 8 121 98	230 596 284 1, 122 429 229 771 201 628	1, 240 1, 496 209 1, 607 252 18 300 117 1, 679	475 1,093 1,070 604 638 4,099 663 1,898 794	146 402 418 305 613 386 80 807 298	3, 876 3, 792 343 9, 257 2, 438 263 6, 980 366 4, 727	798 1, 994 101 1, 412 1, 109 133 812 111 604	235, 580 234, 850 105, 550 489, 665 234, 790 116, 960 230, 710 101, 545 188, 045	95, 455 102, 300 33, 745 177, 525 74, 875 39, 375 79, 860 42, 150 67, 220	73, 425 78, 120 23, 195 139, 575 50, 105 27, 445 55, 630 27, 184 49, 030	27, 740 27, 668 9, 845 43, 110 1, 635 8, 695 17, 816 8, 490 22, 960
Columbia County	4, 800	305, 101	135, 451	616	17, 914	12, 255	80, 247	10, 485	86, 509	11, 624	9, 161, 650	2, 604, 598	1, 995, 157	571, 707
Bonne township Brister township Brown township Buena Vista township Calhoun township Clay township Clay township Clay township Cornie township Dorcheat township Harrison township Harrison township Magnolia township Mississipi township Missispi township Wasren township	307 158 288 327 251 200 201 200 251 174 422 204 451 362 272 264	21, 277 9, 382 36, 975 21, 841 19, 407 11, 422 11, 418 16, 260 11, 420 13, 794 13, 355 20, 538 9, 971 33, 048 28, 109 18, 508 14, 386	7,905 3,948 8,982 9,607 7,024 6,400 6,840 6,840 6,840 6,840 4,750 11,180 4,581 20,244 9,925 7,419 7,422	21 43 29 49 134 72 26 25 20 41 112 26 8 10	1, 915 546 2, 571 976 692 73 371 1, 779 817 254 671 1, 962 761 660 1, 421 1, 766 649	694 635 1, 844 1, 220 1, 281 759 875 961 464 62 123 886 167 1, 367 1, 367 1, 367 360 2222 335	2, 156 395 2, 874 2, 556 1, 047 3, 272 7992 1, 510 1, 471 1, 627 1, 266 1, 508 1, 274 3, 308 3, 119 703 1, 279	1, 139 220 639 495 5 109 433 596 773 290 431 1, 173 1, 790 1, 676 667	$\begin{array}{c} \ell, 371\\ 3, 441\\ 13, 861\\ 5, 847\\ 7, 414\\ 5, 46\\ 2, 913\\ 4, 498\\ 1, 450\\ 3, 744\\ 5, 143\\ 3, 991\\ 2, 336\\ 4, 614\\ 11, 082\\ 6, 095\\ 3, 163\\ \end{array}$	1, 076 374 594 947 720 255 1, 081 563 485 528 604 701 380 1, 480 386 386 589 861	565, 945 190, 180 400, 000 647, 315 406, 130 378, 850 270, 810 405, 235 478, 769 405, 235 334, 140 867, 620 377, 555 532, 670 346, 190	169, 770 85, 525 125, 225 165, 705 163, 705 130, 005 71, 890 172, 629 108, 840 129, 725 72, 795 261, 210 84, 715 439, 016 172, 675 159, 655 169, 855	119,100 71,050 92,820 92,820 98,465 98,465 13,965 133,879 87,620 100,330 55,835 210,405 65,835 68,417 321,216 137,955 118,730 68,850	43, 627 13, 823 31, 455 64, 470 29, 579 14, 609 24, 435 27, 675 32, 575 32, 575 32, 575 32, 575 32, 597 39, 390 29, 018 17, 412
Conway County	8, 336	231, 684	105, 596	2, 367	15, 397	24, 555	29, 866	8, 324	32, 452	13, 127	6, 516, 245	1, 781, 519	1, 178, 330	344, 986
Austin township	138 134 196 57 170 170 38 387 238 79 68 237 28 98 155 234 230 656 23	$\begin{array}{c} 11,644\\ 6,725\\ 12,690\\ 6,218\\ 12,400\\ 11,706\\ 2,781\\ 23,334\\ 19,420\\ 6,708\\ 3,089\\ 17,612\\ 2,837\\ 10,172\\ 2,837\\ 10,172\\ 10,352\\ 18,638\\ 17,300\\ 33,701\\ 3,307\\ \end{array}$	$\begin{array}{c} 4,\ 932\\ 4,\ 219\\ 5,\ 951\\ 1,\ 866\\ 4,\ 438\\ 4,\ 443\\ 1,\ 250\\ 12,\ 067\\ 8,\ 561\\ 2,\ 934\\ 2,\ 043\\ 6,\ 014\\ 952\\ 4,\ 070\\ 5,\ 105\\ 7,\ 239\\ 7,\ 186\\ 21,\ 474\\ 852\\ \end{array}$	65 47 78 115 228 127 34 347 82 82 63 69 67 129 207 494 30	905 460 1, 273 324 471 1, 236 1, 152 1, 727 1, 727 1, 727 1, 727 4, 727 1, 727 1, 727 245 456 831 2, 020 231 1, 818 491	868 196 553 3,286 1,262 1,262 1,262 1,262 1,262 1,262 246 603 1,401- 724 628 603 1,207 1,973 2,027 2,027 2,247 224	2, 257 7600 1, 215 1, 099 1, 018 1, 128 1, 128 1, 128 1, 128 1, 128 2, 561 1, 561 1, 561 2, 117 2, 117 2, 117 2, 215 3, 809 2, 745 2, 745 2, 745 2, 745 3, 039 3, 343	60 420 225 438 438 25 409 273 206 175 1,345 152 586 34 430 839 1,804 43	$\begin{array}{c} 2,099\\ 320\\ 320\\ 1,805\\ 1,455\\ 4,394\\ 170\\ 4,155\\ 4,691\\ 114\\ 1,726\\ 722\\ 1,238\\ 1,903\\ 3,756\\ 1,223\\ 1,903\\ 3,756\\ 1,223\\ 1,000\\ 1,100\\ 901\\ \end{array}$	458 303 805 338 443 740 221 1,077 650 543 327 504 160 650 300 340 3414 1,725 423	$\begin{array}{c} 213, 792\\ 286, 500\\ 263, 770\\ 118, 145\\ 315, 580\\ 172, 810\\ 42, 715\\ 1, 073, 925\\ 398, 035\\ 150, 908\\ 156, 270\\ 204, 295\\ 156, 270\\ 204, 295\\ 204, 295\\ 218, 075\\ 332, 294\\ 345, 985\\ 1, 880, 575\\ 42, 600\end{array}$	69, 095 79, 780 53, 887 27, 380 120, 125 56, 953 131, 350 47, 460 36, 250 69, 565 8, 250 69, 565 8, 250 64, 550 66, 355 97, 705 87, 805 510, 420 9, 165	$\begin{array}{c} 38,485\\ 58,675\\ 57,525\\ 17,630\\ 90,300\\ 90,300\\ 90,300\\ 90,300\\ 8,750\\ 83,670\\ 83,684\\ 86,075\\ 31,700\\ 24,540\\ 42,521\\ 4,715\\ 60,690\\ 37,446\\ 72,415\\ 53,855\\ 316,185\\ 4,470\\ \end{array}$	$\begin{array}{c} 12,805\\ 21,408\\ 21,500\\ 5,735\\ 15,315\\ 16,715\\ 1,960\\ 36,553\\ 26,385\\ 11,710\\ 8,845\\ 7,773\\ 2,660\\ 22,840\\ 12,926\\ 17,105\\ 13,722\\ 85,050\\ 3,890 \end{array}$
Craighead County	4, 757	260, 148	156, 088	4, 289	16, 784	18, 553	17, 353	2, 072	30, 709	14, 300	15, 977, 233	3, 502, 663	2, 207, 728	989, 080
Big Creek township Black Oak township Brookland township Brookland township Greenfield township Herndon township Leaker township Lake City township Lester township Little Texas township Little Texas township Maumelle township Maumelle township Poell township Preirie township Promised Land township Taylor township Texas township	274 796 215 761 190 93 538 172 303 54 395 250 146 92 84 99 96 99	$\begin{array}{c} 18,310\\ 31,500\\ 12,223\\ 31,958\\ 18,830\\ 7,853\\ 7,208\\ 34,372\\ 7,531\\ 17,183\\ 6,261\\ 18,226\\ 11,095\\ 12,246\\ 5,292\\ 6,022\\ 5,521\\ 7,c55\\ \end{array}$	$\begin{array}{c} 8,095\\ 27,088\\ 6,025\\ 27,922\\ 6,976\\ 4,329\\ 2,317\\ 13,609\\ 6,805\\ 9,404\\ 3,415\\ 12,900\\ 3,415\\ 12,900\\ 3,608\\ 4,540\\ 3,839\\ 3,608\\ 4,685\\ 3,606\\ \end{array}$	$\begin{array}{c} 74\\ 644\\ 45\\ 91\\ 269\\ 107\\ 322\\ 372\\ 140\\ 369\\ 82\\ 698\\ 543\\ 56\\ 322\\ 264\\ 106\\ 75\\ \end{array}$	$\begin{array}{c} 285\\ 707\\ 2,279\\ 772\\ 2,701\\ 960\\ 4,276\\ 2\\ 2\\ 300\\ 161\\ 1,092\\ 1,201\\ 1,092\\ 442\\ 79\\ 666\end{array}$	2, 730 922 965 795 3, 463 467 5, 387 124 252 178 506 720 1, 016 135 169 81	1, 502 525 1, 401 484 1, 400 814 4, 041 1, 244 836 376 1, 111 1, 802 963 282 420 203 1, 173	212 153 158 52 221 263 168 31 32 90 90 47 432 3 3 22 14 116	8, 281 678 837 1, 116 1, 947 1, 293 5, 275 5, 275 1, 567 2, 281 3, 667 2, 281 3, 667 3, 677 3, 6773, 677 3, 677 4, 6777 4, 6777 4, 6777 4, 6777 4, 677777777777777777777777777777777777	$\begin{array}{c} 2, 131 \\ 794 \\ 794 \\ 526 \\ 1, 226 \\ 1, 859 \\ 389 \\ 1, 209 \\ 2, 276 \\ 120 \\ 833 \\ 341 \\ 479 \\ 9973 \\ 1499 \\ 973 \\ 1497 \\ 146 \\ 167 \end{array}$	612, 836 2, 993, 900 420, 224 3, 050, 310 744, 190 876, 560 219, 490 1, 970, 176 601, 700 948, 080 282, 000 1, 182, 865 629, 650 330, 770 266, 762 286, 260 592, 020 874, 950	$\begin{array}{c} 153, 578\\ 531, 310\\ 111, 495\\ 636, 900\\ 170, 325\\ 95, 850\\ 66, 150\\ 578, 853\\ 154, 100\\ 174, 375\\ 50, 635\\ 202, 135\\ 50, 635\\ 202, 135\\ 189, 535\\ 189, 535\\ 111, 425\\ 49, 275\\ 67, 300\\ 92, 080\\ 67, 305\\ \end{array}$	105, 220 262, 140 79, 368 402, 890 104, 745 73, 150 48, 025 356, 230 111, 850 108, 700 133, 355 121, 350 81, 425 38, 295 43, 400 57, 316 47, 850	41,002 133,884 26(,257 136,120 29,309 9,908 125,837 41,005 48,305 9,788 9,788 50,740 43,069 14,192 11,244 17,990 25,048 20,957
Crawford County	2, 429	200, 382	60, 616	5, 072	18, 944	21, 988	23, 778	12, 912	41, 000	16,072	5, 889, 625	1, 794, 170	1, 200, 175	294, 711
Alma township	176 55 58 84 51 51 32 140 107 116 58 41 120 101 96 22	$\begin{array}{c} 9, 926\\ 7, 730\\ 6, 556\\ 7, 900\\ 4, 506\\ 7, 114\\ 3, 441\\ 9, 820\\ 10, 358\\ 7, 786\\ 5, 959\\ 4, 944\\ 9, 812\\ 8, 816\\ 8, 618\\ 2, 497\\ \end{array}$	$\begin{array}{c} 4,886\\ 1,276\\ 1,779\\ 802\\ 1,779\\ 802\\ 1,779\\ 807\\ 2,037\\ 1,785\\ 1,476\\ 1,251\\ 4,885\\ 1,678\\ 2,203\\ 307 \end{array}$	51 101 61 84 231 630 62 214 82 23 261 289 219 38	397 420 613 1, 055 202 374 446 2, 506 1, 757 1, 257 577 131 625 466 1, 147 91	1, 337 330 294 1, 405 145 235 166 1, 176 1, 591 668 924 635 1, 855 697 1, 166 46	2,108 700 766 781 487 578 624 1,069 1,369 1,065 553 498 1,087 1,245 865 322	598 103 251 165 353 248 398 22 620 1, 620 355 521 1, 174 224 27	121 4,543 3,228 2,452 2,275 1,751 848 848 848 815 1,952 1,313 277 3,107 2,578 1,579	428 846 227 202 158 2, 229 269 269 168 166 738 801 160 216 87	447, 800 74, 888 65, 350 119, 500 96, 735 81, 978 75, 105 147, 600 109, 025 141, 500 107, 300 1450, 220 218, 855 163, 300 35, 700	$\begin{array}{c} 198, 225\\ 19, 335\\ 24, 125\\ 44, 000\\ 28, 875\\ 24, 875\\ 25, 550\\ 97, 475\\ 66, 450\\ 82, 775\\ 39, 850\\ 82, 575\\ 107, 600\\ 77, 215\\ 58, 275\\ 13, 700\\ \end{array}$	$\begin{matrix} 140,675\\ 12,965\\ 17,025\\ 28,750\\ 18,485\\ 16,425\\ 17,875\\ 63,450\\ 47,885\\ 51,276\\ 27,255\\ 51,276\\ 27,255\\ 76,325\\ 50,810\\ 40,100\\ 10,400 \end{matrix}$	$\begin{array}{c} 30,355\\ 4,272\\ 5,440\\ 7,810\\ 5,775\\ 5,120\\ 2,420\\ 13,706\\ 10,172\\ 10,059\\ 8,195\\ 3,370\\ 17,525\\ 7,427\\ 7,475\\ 5,795\\ 1,515\\ \end{array}$

NUMBER OF FARMS, FARM ACREAGE, AND SPECIFIED FARM VALUES, BY COUNTIES AND MINOR CIVIL DIVISIONS: 1930—Continued

		ALL LA	ALL LANIS IN FARME, ATELL 1, 1830, CLASSIFIED ACCORDING TO USE IN 1929										SPECIFIED FARM VALUES, APRIL 1, 1930				
out, Myy and Minch Civil Division	Num- tor of farms April 1. 1930	All land in farms	Croja	rop lan: Crop	l Idle or	P: Phow-	ssture lan Wood-	d All	Wood- land not used for pasture	All other land in farms	Farm land and buildings	All farm buildings	Farmers' dwellings	Farm imple- ments and ma- chinery			
	* 38(0)	(QCTES)	barvested (acres)	fallure (gerss)	fallow (acres)	able (acres)	land (acres)	other (acres)	(acres)	(acres)	(dollars)	(dollars)	(dollars)	(dollars)			
Crawford County- Continued Riedsland bownship Rady township Sand Point township Shepherd township Union township Upper township Yan Buren township What Buren township What Prairie township Whitley township	142 98 42 72 45 434 834 83 123 24	11, 154 6, 666 3, 964 3, 111 8, 607 5, 182 27, 923 6, 991 11, 941 2, 925	3, 847 2, 828 475 681 1, 184 1, 184 773 12, 382 2, 210 2, 193 2, 193 2, 193	880 204 174 2 36 120 868 388 56 1	954 346 303 184 323 373 2,637 514 1,625 71	1, 107 612 514 222 716 203 3, 199 1, 086 1, 980 185	687 859 746 75 1, 219 517 2, 857 546 1, 805 300	687 189 141 25 695 120 2,238 579 1,068	188 664 1,603 1,951 776 1,057 299 461 2,512 1,638	804 757 38 82 1,699 2,019 3,427 217 382 104	473, 825 343, 950 52, 640 33, 150 106, 100 55, 150 1, 344, 034 802, 450 175, 600 40, 450	94, 635 105, 100 12, 725 10, 460 34, 610 21, 600 442, 190 64, 015 64, 005 17, 875	53, 135 76, 575 7, 590 5, 855 24, 250 294, 810 40, 500 39, 705 4, 525	29, 240 18, 575 2, 419 1, 985 3, 637 4, 985 60, 605 24, 700 7, 820 1, 790			
Crissenden County	8, 644	245, 588	192, 473	5, 127	8,655	3, 432	10, 131	1, 118	19, 063	5, 583	18, 122, 834	3, 424, 904	2, 256, 518	651, 285			
Black Oak township Back Ward township Brandy wine township Paghensan township Jakaon township Jakaon township Masadiropi township Masadiropi township Old River township Tyronza township Wappanceza township	841 279 290 372 616 1, 204	17, 009 20, 782 13, 692 23, 719 19, 333 27, 963 4, 566 10, 732 13, 671 13, 653 29, 271 34, 795	12, 457 14, 1798 12, 862 29, 478 36, 356 17, 249 4, 366 5, 868 5, 868 28, 869 27, 169	418 418 145 2981 2981 2981 2981 2788 498 2788 448 513	539 273 402 1, 308 748 1, 607 2530 183 122 38 122 38 135 3, 051	68 634 170 235 794 50 27 364 64 126 212 698	953 428 153 593 167 4,018 54 54 2,352 70 30 1,267	25 68 34 524 204 5 124 6 128	2, 420 3, 675 653 998 512 753 2, 975 798 3, 073 897 1, 001 24 1, 289	1374685185510691,3491795151,1203295653	$\begin{matrix} 1, 316, 660\\ 2, 655, 695\\ 29, 520\\ 1, 005, 300\\ 2, 121, 215\\ 1, 995, 900\\ 1, 864, 974\\ 721, 635\\ 622, 015\\ 1, 800, 345\\ 1, 430, 025\\ 1, 518, 380\\ 2, 654, 510 \end{matrix}$	$\begin{array}{c} 222,100\\ 341,787\\ 4,500\\ 226,790\\ 420,557\\ 335,475\\ 506,302\\ 82,841\\ 117,780\\ 193,425\\ 177,887\\ 267,575\\ 467,885\\ \end{array}$	186, 250 252, 758 3, 500 98, 450 331, 731 232, 241 372, 510 67, 595 89, 500 117, 800 1158, 135 58, 325 287, 723	$\begin{array}{c} 39,255\\ 48,970\\ 500\\ 50,455\\ 80,745\\ 81,970\\ 145,174\\ 11,129\\ 4,480\\ 61,787\\ 40,486\\ 10,190\\ 75,988 \end{array}$			
Cross County		182, 613	112, 909	3, 011	7, 727	6, 940	15, 768	3, 146	27, 666	6, 255	9, 968, 316	2, 008, 437	1, 339, 620	690, 863			
Beddord township Brushy Lake township Coddwater township Edits township Rair Oake township Hitchery Eldge township Hitcher Eldwinship Bearty township Bearty township Tyronna township Wynne township	90 397 79 1.5 112	9, 062 7, 370 25, 877 7, 374 968 14, 670 10, 535 26, 645 25, 347 37, 112 18, 253	$\begin{array}{c} 4, 333\\ 1, 728\\ 12, 021\\ 1, 672\\ ., 131\\ ., 170\\ 7, 330\\ 16, 132\\ 17, 184\\ 34, 869\\ 12, 130\\ 12, 130\\ \end{array}$	944 183 903* 82 187 180 363 79 199 43	345 708 570 476 103 3,336 121 326 931 24 587	528 294 819 354 532 666 711 227 1, 832	777 1, 140 3, 654 1, 658 109 740 550 4, 422 649 1, 592 1, 677	130 62 871 134 483 35 325 758 64 284	$\begin{array}{c} 1,556\\ 3,239\\ 5,149\\ 3,576\\ 303\\ 3,443\\ 1,546\\ 3,225\\ 3,819\\ 113\\ 1,697\end{array}$	549 66 1, 890 343 1, 087 91 386 1, 216 24 603	$\begin{array}{c} 246, 600\\ 122, 025\\ 1, 494, 095\\ 145, 935\\ 17, 200\\ 453, 275\\ 431, 410\\ 829, 710\\ 1, 319, 639\\ 3, 914, 305\\ 993, 922 \end{array}$	$\begin{array}{c} 77, 205\\ 45, 680\\ 241, 805\\ 48, 370\\ 6, 300\\ 60, 700\\ 138, 800\\ 225, 210\\ 326, 985\\ 001, 870\\ 235, 512 \end{array}$	48, 165 25, 555 123, 020 35, 500 50, 350 87, 720 171, 435 207, 725 474, 300 112, 000	$\begin{array}{c} 15, 156\\ 12, 850\\ 103, 200\\ 21, 375\\ 2, 290\\ 88, 487\\ 31, 617\\ 88, 530\\ 72, 501\\ 203, 588\\ 51, 269\\ \end{array}$			
Ballas County		128, 134	39, 686	718	6, 827	5, 082	8, 164	1, 337	57, 616	8, 725	2, 632, 790	805, 245	680, 620	177, 932			
Runn township Chester township Try Run township Fordyce township Hally Springs township Assessed township Manufaster township Mix township Owen township Prinessen township Benilt township Benilt township Benilt township Wilsow township	183 174 184 187 71 278 185 185 185 185 185 185 185 185 185 18	732 6, 783 1, 931 7, 487 9, 790 4, 624 9, 790 5, 745 19, 928 13, 173 12, 669 2, 355 9, 140	$\begin{array}{c} 271\\ 2, 912\\ 336\\ 1, 798\\ 4, 539\\ 2, 112\\ 1, 336\\ 5, 636\\ 5, 218\\ 8, 218\\ 3, 437\\ 3, 761\\ 3, 838\\ 2, 838\\ 2, 808\\ \end{array}$	88 33 46 5 9 9 156 13 107 112 37 38 60	149 438 278 713 448 297 206 1,058 343 730 983 579 127 418	28 773 129 672 438 523 96 526 96 764 311 396 135 178	27 959 264 1, 170 282 399 277 1, 555 184 1, 120 353 771 143 460	18 360 6 35 75 98 124 2 102 179 218 80 40	$\begin{array}{c} 221\\ 1, 188\\ 647\\ 2, 893\\ 9, 862\\ 5, 849\\ 3, 806\\ 7, 771\\ 3, 151\\ 6, 333\\ 7, 302\\ 4, 324\\ 1, 893\\ 2, 876\end{array}$	$\begin{array}{c} 21\\ 365\\ 58\\ 230\\ 339\\ 236\\ 139\\ 392\\ 168\\ 1,954\\ 496\\ 1,983\\ 104\\ 2,240\\ \end{array}$	$\begin{array}{c} 14,290\\ 134,840\\ 86,790\\ 284,470\\ 240,075\\ 178,030\\ 00,350\\ 283,215\\ 87,610\\ 521,590\\ 215,200\\ 259,280\\ 69,760\\ 167,290 \end{array}$	4, 975 49, 870 32, 700 94, 085 73, 035 67, 450 23, 175 85, 975 29, 965 193, 400 69, 860 94, 650 27, 080 59, 025	4, 280 41, 680 26, 500 68, 355 56, 730 46, 850 18, 175 130, 360 53, 755 130, 360 53, 755 19, 230 48, 340	$\begin{array}{c} 1,521\\ 5,810\\ 4,497\\ 14,098\\ 14,164\\ 8,772\\ 10,645\\ 15,375\\ 4,760\\ 33,490\\ 18,635\\ 19,960\\ 10,240\\ 16,020\\ \end{array}$			
Dasha County		115, 778	08, 958	2, 571	13, 875	1, 042	5, 153	864	18, 046	4, 868	5, 793, 870	1, 339, 767	991, 259	458, 114			
Bowie township Chayten township Franklin township Balley township Manisaipat township Randelph township Randelph township Red Fork township Rightand township Silver Lake township Walnut Lake township	418 243 1978 3830 4708 1384 1384 1384	$11, 6038 \\ 13, 583 \\ 14, 683 \\ 4, 778 \\ 16, 676 \\ 6, 827 \\ 15, 648 \\ 12, 840 \\ 3, 943 \\ 8, 606 \\ 16, 361$	6, 794 9, 361 3, 261 4, 104 7, 915 124 14, 176 7, 729 2, 370 4, 533 11, 981	21 1, 039 92 824 320 45 16 106	563 559 2,036 841 2,796 741 2,892 850 1,004 1,117	203 125 63 98 283 170 330 46 55 151 125	2, 878 60 287 70 309 244 16 439 259	5 336 3 57 54 1 18 68 122	644 2, 317 4, 997 1, 125 2, 676 1, 231 642 497 1, 202 2, 715	38 320 207 15 76 157 887 1,247 131 1,443 342	689,655 735,570 400,601 193,128 422,425 368,780 680,313 1,006,868 153,735 406,575 735,720	$\begin{array}{c} 132,810\\ 183,640\\ 73,895\\ 55,281\\ 110,206\\ 74,400\\ 159,715\\ 242,330\\ 33,665\\ 86,150\\ 184,675\\ \end{array}$	88, 720 134, 210 59, 775 46, 225 86, 509 39, 750 119, 185 196, 840 26, 030 64, 340 129, 675	40, 596 34, 110 24, 570 21, 665 24, 733 17, 830 53, 570 71, 503 14, 410 50, 278 104, 849			
Brew Quanty Bartholomew township	11292	207, 578 92 009	78, 999	783	14, 622	11, 278	23, 484	8, 694	61, 651	8,087	5, 679, 068	1, 679, 495	1, 291, 424	400, 207			
Barhonne township. Clear Creek township. Collins township. Constants township. Creek township. Fraskin township. Live Oak township. Tatris township. Tatris township. Salise township. Salise township. Statise township. Statise township. Statise township. Statise township. Statise township. Statise township.	72 32 92 92 93 94 94 94 94 94 94 94 94 94 94 94 94 94	22, 029 5, 289 9, 841 9, 841 9, 841 22, 569 26, 292 4, 192 19, 413 13, 239 35, 233	1.5, 722 2, 4584 5, 547 3, 2599 2, 6631 34, 5592 7, 5592 5, 3991 1, 559 5, 3991 1, 559 5, 3991 1, 559 5, 5913 1, 559 5, 5919 1, 6697	47 198 220 99 110 276 121 64 44	332 496 974 685 887 484 605 2,169 1,723 368 1,391 2,214 2,345	657 421 426 293 595 403 587 1, 279 2, 559 179 616 1, 655 1, 580	629 699 1, 197 2, 535 1, 086 2, 945 1, 398 6, 285 107 2, 998 1, 509 1, 745	54 112 3, 480 310 30 137 198 142 2, 777 148 830 117 359	4, 134 2, 395 7, 142 2, 615 2, 951 3, 276 680 8, 435 4, 760 2, 160 7, 170 3, 677 12, 256	454 149 1, 148 159 192 359 1, 167 1, 308 1, 052 548 875 420 256	1, 303, 050 76, 195 273, 880 107, 748 134, 350 224, 830 788, 040 631, 300 1, 080, 235 88, 000 335, 270 267, 133 419, 037	304, 145 23, 405 97, 835 33, 170 43, 850 91, 555 189, 600 131, 235 361, 025 30, 960 103, 545 110, 395 138, 775	256, 435 14, 305 59, 780 21, 140 31, 640 61, 415 133, 098 89, 516 333, 325 23, 825 76, 545 81, 445 109, 955	40, 541 8, 060 23, 449 12, 061 11, 961 24, 385 53, 929 50, 727 70, 181 10, 642 22, 707 34, 679 35, 895			

NUMBER OF FARMS, FARM ACREAGE, AND SPECIFIED FARM VALUES, BY COUNTIES AND MINOR CIVIL DIVISIONS: 1930—Continued

Entration consultip 1 0		1	1							-					
COUNTY ANY MINON CATE, By Arrival And By Ar		Num-	ALL I	AND IN FA	RMS, API	RIL 1, 193	0, CLASSI	MED ACCO	RDING T	O USE IN 1	929	SPECIFIE	D FARM VAL	UES, APRIL	1, 1930
Burrouted, Bullow Bullow Bullow Bullow Bullow Burlow B		ber of farms April			1	1		1	1	land not	other	and			imple-
Faulkart Ovanju 4.94 804, 85 149, 80 14, 98 17, 60 9, 001 11, 149 14, 159, 98 14, 44, 66 140, 98 65, 98 65, 99 65, 98 65, 99 65, 98 65, 99 65, 98 65, 99 65, 98 65, 99 65, 98 65, 99 65, 98 65, 99		1930	(admas)	harvested	failure	fallow	able	land	other	pasture	farms	_			and ma-
Dancel to variable 118 1.64 5.79 610 200	Faulkner County	4, 204													
Calcient provening	Benedict township	182	11,694	5,799	901		285	592	669	331	3, 027	662, 325	57, 250	36, 830	46.910
Tardit forwardip. 131 1/2 (a)	Bristol township	76 658	6,980 41,383	2,714	17	698 2,146	651	817	1 90	1,425	638	115, 637	30,085	21,425	19, 275 7, 740 199, 292
Tardit forwardip. 131 1/2 (a)	California township	254 152	18,085 13,016	5,667	61	1,030	2,094	2,251 1,787	104 244	1, 585 1, 591	1,626 1,108	479, 250	152, 950	91, 990	25, 130 35, 420
Tardit forwardip. 131 1/2 (a)	Danley township	80 129	6, 563	1,774		463	254	2,209	713	485	315	555.780	217, 045 41, 325	151,960 27,850	60, 023 13, 415
Barchis Loverskip 210 1.7.00 7.077 61 1.501 1.67 7.521 1.57 265, 652 1.17 265, 655 1.55, 555 Mountellip 107 116, 645 7.526 57 1.511 107 256, 555 1.55, 555 1.57 1.55, 555			7,912 11.640	3, 615 4, 755	60 114	479	739	1,001	375	1,133	510	203, 135	66, 110	45, 190	17, 565
Staturent townamp 27 10.432 7.265 17 660 730 2.51 737 30.77 <th< td=""><td>Hardin township Harve township</td><td>212 183</td><td>17,219 10,251</td><td>7, 367 5, 617</td><td>81 25</td><td>1, 266 45</td><td>1,442 2,023</td><td>1,861 703</td><td>104</td><td>4,728</td><td>370</td><td>439, 985</td><td>143, 635</td><td>111,420 73,925</td><td>39.845</td></th<>	Hardin township Harve township	212 183	17,219 10,251	7, 367 5, 617	81 25	1, 266 45	1,442 2,023	1,861 703	104	4,728	370	439, 985	143, 635	111,420 73,925	39.845
Stavron bergenhip	Mountain township	157	16,454	4,365	19	919	848	2,063	730 87	2, 331 1, 514	787 2,003	390, 750 211, 115	125,850	89,300	29, 422
Person Lower Low manifight 188 5,710 5,720 5,723 111 5,727 5,721 112,727 5,721 112,727 5,721 112,727 5,721 112,727 5,723 112,727 5,723 112,723 5,725 5,726	Newton township	116	8,952	3,789	85 28 197	463	711	1, 434	34	738 2,002	491	238, 455	85, 929 76, 805	49, 720 50, 150	9, 880 12, 609
$ \begin{array}{ c c c c c c c c c c c c c c c c c c c$	Pierce Creek township	111	8,310 7,559	3, 129	83	320	1, 475	961	118	1,867	357	121.678	34, 209	23,950	8, 178
Franklin Ounty	Union township Walker township	145	13,904 12,694	5, 925 4, 983	88 66	958 994	944 1.042	1, 524 1, 504	645	2, 103 3, 312	1,717	289,620	94, 300	57,445	19,040
$ \begin{array}{c c c c c c c c c c c c c c c c c c c $			10,647	3, 678	71	560	1, 233	2, 308	155	2, 070	572	179, 910	73, 200	57, 780	26, 506
$ \begin{array}{c c c c c c c c c c c c c c c c c c c $	-														
$ \begin{array}{c ccccccccccccccccccccccccccccccccccc$	Black Oak township	41 20	5,342 1,754	1,537 302	26 : 39	626 83	1,110	1,478	310	56	199	90,000	32,250	21.525	5, 325
	Boston township	14	1,703	183	7	578 186	229 40	125 88	301 2	1,966 1,151	170 46	62, 850 8, 660	16,825 1,945	11,840 1,250	2, 105
	Donald township	126	6,940	1,497 2,541 2,612	67	1,582	992	491	291	337	689	248,070	98,660	72,060	9, 890
$ \begin{array}{c} yry (omsnip) \\ (produmsnip) $	Hogan township Hurricane township	144	8,010	3,928	254 34	944	1,021	629	700	120	414	365, 125	98, 430	69,665	18, 357
$ \begin{array}{c c c c c c c c c c c c c c c c c c c $	Limestone township	18	7,787	379	193	912 202	1, 101 40	1,478 38	398	613 1,497	259 110	30.800 I	56, 610 5, 525	39,700	13, 020
$ \begin{array}{c c c c c c c c c c c c c c c c c c c $	Mildle township	116	12,499	4,352	39 33	1,278	1.850	2,794	1,172	1,121 147	873	323,200	8,010 87,260	5, 610 63, 390	845 10, 118
$ \begin{array}{c} \begin{array}{c} \begin{array}{c} \begin{array}{c} \begin{array}{c} \begin{array}{c} \begin{array}{c} \begin{array}{c}$	Miller township	26	2.536	554	21	257	192]	531	35	644	302	25,440	7, 710	5,500	1,425
$ \begin{array}{c} \begin{array}{c} \begin{array}{c} \begin{array}{c} \begin{array}{c} \begin{array}{c} \begin{array}{c} \begin{array}{c}$	Mountain township Mulberry township	66	3,890 8,429	829	19 62	285 2,236	170	254	208	1,993	132	39, 550	12,700	7,840	1,700
$\begin{array}{c} 1000000000000000000000000000000000000$	Shores township	10	$23,088 \\ 1,910$	8,954 280	9	1,738 204	1,242	69	6, 711	914 1, 275	1, 205 20	736, 815 14, 800	4.800 1	187.415	31, 893 715
$\begin{array}{c} 1000000000000000000000000000000000000$	Walker township	34	3, 692	956	30 23 01	879	320	633	90	727	64	51, 950	38,650 16,760	12,550	3, 415
Fulton County1,863253,24348,16549718,94027,16344,21912,73380,79522,7413,813,0921,060,722628,502242,195Afton township	Watalula township Weaver township	55 81	6,291	1,253 4,272	73	838 231	731	696	380	2,109	211	74,800	19,500	13,300	2,460
Fulton County1,863253,24348,16549718,94027,16344,21912,73380,79522,7413,813,0921,060,722628,502242,195Afton township	White Oak township White Rock township	30	28, 327 3, 396	7,792	44	4,156 702	3, 421 439	5, 673 889	2, 236 9	3, 176 582	1,607	676, 330 44, 700	260, 795	191,505	80, 999
$ \begin{array}{c ccccccccccccccccccccccccccccccccccc$			13,894	5, 031	134	1,730	1,940	1,875	1, 657	578	949	365, 200	103, 930	75, 900	14, 525
$ \begin{array}{c c c c c c c c c c c c c c c c c c c $															
$\begin{array}{c c c c c c c c c c c c c c c c c c c $	Bennett Bayou township	68	23,421	2,086		193	973 2,579	2,673	198	1 601 1	248	103, 780	33, 715 111 432	19,597	8,003 10,907 33,435
Antimotic bpings town- hip	Big Creek township Cleveland township	105 128	16, 197 17, 701	2, 610 4, 271	65 4	780 719	1,488 2,237	4,785	175 761	2,775	5, 193	149,960 1	53, 675 74, 025	29,450 51,620	17, 110
100 12, 77.0 12, 77.1 10 1, 839 1, 800 1, 803 402 4, 940 925 142, 000 46, 37.5 27, 77.0 10, 745 101 0100 10, 173 1, 940 1, 203 1, 205 402 4, 940 925 142, 000 46, 37.5 27, 700 16, 931 Vidette township 00 10, 173 1, 946 238 1, 206 4, 205 587 1, 850 139 115, 200 27, 900 15, 250 10, 455 Washingtom township 134 17, 977 8, 312 12 547 2, 792 2, 180 1, 867 6, 633 634 200, 600 52, 435 30, 665 14, 252 Wild Cherry township 134 17, 977 8, 312 12 547 1, 095 1, 953 1, 495 249 4, 785 408 106, 245 36, 450 14, 252 Wild Cherry township 64 9, 225 1, 319 2 911 583 1, 495 249 4, 785 498 106, 245 36, 350 17, 680 6, 887	Mammoth Springs town-				· 1		1,623	1.1	1, 132	1	11		74, 175	50,420	9, 760
100 12, 77.0 12, 77.1 10 1, 839 1, 800 1, 803 402 4, 940 925 142, 000 46, 37.5 27, 77.0 10, 745 101 0100 10, 173 1, 940 1, 203 1, 205 402 4, 940 925 142, 000 46, 37.5 27, 700 16, 931 Vidette township 00 10, 173 1, 946 238 1, 206 4, 205 587 1, 850 139 115, 200 27, 900 15, 250 10, 455 Washingtom township 134 17, 977 8, 312 12 547 2, 792 2, 180 1, 867 6, 633 634 200, 600 52, 435 30, 665 14, 252 Wild Cherry township 134 17, 977 8, 312 12 547 1, 095 1, 953 1, 495 249 4, 785 408 106, 245 36, 450 14, 252 Wild Cherry township 64 9, 225 1, 319 2 911 583 1, 495 249 4, 785 498 106, 245 36, 350 17, 680 6, 887	Mount Calm township Myatt township	70	11 509	2, 428 2, 259	51 68	628 1, 324	1,545	2,394	1, 113	2,537	812	443, 520 142, 670 155, 575	42, 185	24,970 26,425	24, 937 13, 510 9, 630
100 12, 77.0 12, 77.1 10 1, 839 1, 800 1, 803 402 4, 940 925 142, 000 46, 37.5 27, 77.0 10, 745 101 0100 10, 173 1, 940 1, 203 1, 205 402 4, 940 925 142, 000 46, 37.5 27, 700 16, 931 Vidette township 00 10, 173 1, 946 238 1, 206 4, 205 587 1, 850 139 115, 200 27, 900 15, 250 10, 455 Washingtom township 134 17, 977 8, 312 12 547 2, 792 2, 180 1, 867 6, 633 634 200, 600 52, 435 30, 665 14, 252 Wild Cherry township 134 17, 977 8, 312 12 547 1, 095 1, 953 1, 495 249 4, 785 408 106, 245 36, 450 14, 252 Wild Cherry township 64 9, 225 1, 319 2 911 583 1, 495 249 4, 785 498 106, 245 36, 350 17, 680 6, 887		185 123	22,993 17,519	4, 394 4, 070	14	1,355 1,630	2,915	4,201	636	8,944 6,136	534 317	266, 480 1	79,005 70,975	54, 198 42, 530	21, 420 17, 617
$ \begin{array}{c ccccccccccccccccccccccccccccccccccc$	Union township	102	12,777 12,101 10,172	2,560	13 [1,839	1.366	1,903	483	4,076	925 497	142,000 189,400	46, 375 71, 350	27,770 41,960	16, 931
Garland County 1,508 126,759 24,787 1,718 14,930 12,012 16,740 8,617 42,198 9,857 3,960,268 1,945,772 807,744 227,465 Antioch township 100 6.368 1,205 71 344 1,165 1,220 238 2,116 419 238,460 62,700 62,700 62,700 62,700 69,857 5,960,268 1,945,772 50,744 227,455	Washington township	134	17,977	8,312		547	1,200 2,792 1,055	4, 200 2, 180 1, 736	1,867	6 633	634	200, 600 107, 225	27,900	15,250 30,065	14,252
Antioch township 117 8,029 2,053 166 642 1,165 1,230 238 2,116 419 238,460 62,700 44,175 Bain township 100 6 346 1,295 73 344 1,565 1,432 368 700 631 216 255 65 25 47 550 65 550 65 47 550 650 6	Wilson township	67	9,842	1, 319	2	911	583	1, 495	249	4, 785	498	106, 245	35, 830	17, 680	6, 887
Anuoch township 117 8,029 2,053 166 642 1,165 1,230 238 2,116 419 238,460 62,700 44,175 11,175 Bain township 100 6,366 1,295 71 304 1,565 1,432 308 700 631 918 350 60,995 49,550 14,565 1,432 308 700 631 918 350 60,995 49,550 14,565 1,432 308 700 631 918 350 60,995 49,550 14,565 1,432 308 700 631 918 350 60,995 49,550 14,565 1,432 308 700 631 918 350 60,995 49,550 14,565 1,432 308 700 631 918 350 60,995 49,550 14,565 1,432 308 700 631 918 350 60,995 49,550 14,565 1,432 308 700 631 918 350 60,995 49,550 14,565 1,432 308 700 631 918 350 60,995 49,550 14,565 1,432 308 700 631 918 350 60,995 49,550 14,565 1,432 308 700 631 918 350 60,995 49,550 14,565 1,56		·····											······································	<u> </u>	·····
Barter township 20 0,000 4,000 0,000 0,000 0,000 0,000 0,000 0,000 0,000	Bain township	100	6, 366	2, 053 1, 295 927	166 71	304	1,565	1,432	238 308	2, 116 700	631	238, 460 218, 350	62,700 69,825	44, 175 42, 550	11, 175 6, 592 2, 655
$\begin{array}{c c c c c c c c c c c c c c c c c c c $	Baxter township Bear township Buckville township	89 7 63	680 5 463	203	4	162 38 599	155 28 294	121		1, 013 269 9 391	17 1	88, 455 12, 950	23, 650	16 975 1	· 1.500
$ \begin{array}{c c c c c c c c c c c c c c c c c c c $	Cedar Glades township Crystal township	38 7	3, 133 1, 378	1,124 181		6	89 29	166 90	72 84	1,091 691	90 297	91, 600 25, 000	34. (KK) I	10,475	5, 265
$ \begin{array}{c c c c c c c c c c c c c c c c c c c $	Bear township Buckville township Cedar Glades township Crystal township Davis township Farmer township	53 29	3, 255 2, 789	1,039	4	465	204	198	83 50	1,086	176	94, 870 66, 300	34, 740 27, 600	20,190	2, 620

NUMBER OF FARMS, FARM ACREAGE, AND SPECIFIED FARM VALUES, BY COUNTIES AND MINOR CIVIL DIVISIONS: 1930—Continued

		ALL LA	NI) IN PAR	ims, APR	an 1, 1930	, CLASSIVI	ed accor	ding to	USE IN 1	29	SPECIFIED FARM VALUES, APRIL 1, 1930				
COUNTY AND MINUR CIVIL DIVISION	Num- ber of farms April 1,	All land in farms		rop land			sture lan	a a di pangalan kanan	Wood- land not used for	All other land in	Farm land and buildings	All farm buildings	Farmers' dwellings	Farm imple- ments and ma-	
	1920		Crops harvested (acres)	Crop failure (acres)	Iclie or fallow (acres)	Plow- able (acres)	Wood- Iand (acres)	All other (acres)	pasture (acres)	farms (acres)	(dollars)	(dollars)	(dollars)	chinery (dollars)	
Garland County- Continued. Hale township. .ce township. .de township. .de township. Marite township. Marite township. Mill township. Mountain township. Mountain township. Duschila township. Phillips township. Shiphur township. Shiphur township. Unich township. Wilty township. Whittington township.	\$1 34 26 97 56 45	4, 502 9, 114 2, 670 7, 198 4, 236 7, 137 8, 486 4, 475 4, 475 4, 475 4, 475 4, 475 4, 475 4, 475 4, 475 4, 480 5, 623 7, 6, 823 6, 22, 183 2, 186 2, 183	1, 449 1, 195 2, 683 1, 299 1, 451 863 863 863 863 864 863 864 863 874 863 874 863 874 863 875 864 864 863 875 864 864 875 875 875 875 875 875 875 875 875 875	666 422 933 116 79 73 89 17 136 266 137 5 61 137 5 47 12	407 1, 353 439 817 142 990 1, 777 862 461 612 990 225 1, 296 676 249 148	4485 1, 722 313 416 215 404 453 408 453 408 453 408 453 512 107 422 902 298 164	322 2, 523 564 192 531 2, 640 941 337 895 7384 336 283 336 283 336 283 1, 398 523 258 144	$\begin{array}{c} 147\\ 332\\ 95\\ 151\\ 368\\ 141\\ 192\\ 106\\ 190\\ 75\\ 108\\ 83\\ 122\\ 6\\ 141\\ 157\\ 64\end{array}$	$\begin{array}{c} 1,079\\ 867\\ 791\\ 3,173\\ 2,152\\ 3,389\\ 939\\ 1,195\\ 1,822\\ 3,421\\ 1,521\\ 2,651\\ 534\\ 4,030\\ 1,639\\ 1,197\\ \end{array}$	627 690 886 799 147 304 768 226 410 95 228 333 63 429 1,007 69 96	219, 550 1, 025, 450 72, 300 78, 335 76, 080 107, 920 245, 400 114, 200 85, 128 64, 700 97, 200 131, 850 289, 135 147, 500 83, 250 34, 500	55, 550 351, 350 25, 150 23, 215 20, 760 33, 565 67, 400 35, 695 45, 582 24, 725 40, 100 48, 350 18, 800 84, 700 9, 085	$\begin{array}{c} 31,400\\ 208,435\\ 13,505\\ 14,630\\ 12,380\\ 23,035\\ 44,925\\ 25,450\\ 33,444\\ 13,400\\ 33,800\\ 32,525\\ 13,600\\ 57,050\\ 22,200\\ 28,800\\ 5,600\\ 5,600\\ \end{array}$	$\begin{array}{c} 7, 365\\ 68, 525\\ 9, 030\\ 5, 800\\ 5, 607\\ 4, 735\\ 11, 255\\ 5, 398\\ 1, 744\\ 5, 461\\ 4, 065\\ 12, 970\\ 8, 800\\ 9, 945\\ 14, 365\\ 14, 365\\ 2, 825\\ \end{array}$	
Grast County	3.88	108, 869 14, 542	36, 226 4, 724	863	8, 220 607	3, 625 361	7 , 209 739	2, 910 37	42, 294	9, 222	2, 146, 406	678, 123 76, 520	481,080	158, 372 14, 455	
Darysaw township Darysaw township Darin township Penter township Franklin township Madison township Madison township River township River township Tennessee township Tennessee township	136 87 168 85 36 167 142 144 125 168	$\begin{array}{c} 11, 617\\ 7, 049\\ 8, 904\\ 4, 723\\ 3, 156\\ 21, 152\\ 6, 202\\ 10, 202\\ 9, 124\\ 7, 815\\ 2, 972\\ \end{array}$	3,010 2, 864 2, 864 1, 898 4, 601 4, 310 4, 792 2, 396 3, 339 1, 029	52 13 153 96 239 239 100 125 102 48 2	1, 019 383 881 351 450 807 155 330 928 278 61	194 141 337 67 549 693 400 258 472 65	$\begin{array}{c} 561 \\ 715 \\ 312 \\ 313 \\ 157 \\ 2,072 \\ 45 \\ 969 \\ 448 \\ 725 \\ 153 \end{array}$	168 216 56 74 33 1, 826 215 150 96 33	6, 259 2, 558 4, 039 2, 319 1, 574 6, 304 791 3, 191 4, 588 2, 593 377	354 189 326 607 102 4, 864 192 280 334 264 1, 249	166, 385 194, 085 168, 540 137, 465 59, 790 193, 109 208, 550 296, 040 150, 025 295, 100 30, 662	36, 469 36, 469 72, 320 47, 150 48, 850 20, 045 55, 499 78, 050 104, 075 49, 630 75, 675 13, 840	$\begin{array}{c} 51,760\\ 25,327\\ 51,100\\ 30,880\\ 30,640\\ 14,785\\ 42,328\\ 62,100\\ 72,880\\ 34,200\\ 54,000\\ 11,000 \end{array}$	10, 822 13, 875 15, 740 14, 570 6, 672 7, 405 22, 803 11, 962 14, 125 2, 288	
Greens Countymannes. Blue Came termulain	Langerman	205, 141	105, 074	4, 226	19, 615	22, 100	17, 989	4, 299	\$5, 820	15, 018	8, 798, 920	2, 442, 680	1, 585, 515	487, 938	
Blue Cane township Brockenridge township Cache township. Cache township. Caliet township. Collier township. Evening Shade township. Friendskip township. Hopewell township. Harricase township. Farricase township. Lake township. Rain Shoce township. St. Francis township. Sheat township. Walnut Corner township	- 190 - 200 - 01 - 01 - 187 - 187 - 188 - 194 - 188 - 194 - 188 - 194 - 188 - 194 - 188 - 194 - 188 - 194 - 188 - 198 - 188 -	5,703 1,5,049 5,145 19,902 14,012 7,281 9,899 4,903 14,933 3,228 11,340 8,612 12,398 14,333 12,086 8,103 7,913 12,086 8,103 7,913 12,086 8,103 7,913 12,086 8,13,372 14,425 13,372	$\begin{array}{c} 4, 871\\ 5, 606\\ 8, 800\\ 6, 800\\ 4, 326\\ 4, 326\\ 4, 326\\ 4, 1894\\ 6, 871\\ 1, 894\\ 6, 871\\ 1, 981\\ 5, 378\\ 4, 192\\ 4, 192\\ 4, 192\\ 4, 192\\ 2, 946\\ 8, 300\\ 2, 946\\ 4, 294\\ 2, 361\\ 3, 975\\ 3, 975\\ 3, 975\\ 3, 975\\ 8, 975$	29 88 441 13 22 762 762 762 256 276 276 276 276 276 276 276 276 276 27	11 526 504 604 1,957 229 696 765 1,492 230 1,338 563 765 2,166 563 765 1,442 648 648 646 188 636 906 1,905 	$\begin{matrix} 143\\ 1,579\\ 151\\ 881\\ 2,353\\ 449\\ 724\\ 177\\ 1,513\\ 977\\ 1,513\\ 977\\ 1,513\\ 977\\ 1,513\\ 977\\ 1,513\\ 917\\ 1,612\\ 375\\ 1,617\\ 1,612\\ 375\\ 1,813\\ 943\\ 1,880\\ \hline \end{matrix}$	225 962 249 1,509 425 947 1,367 246 1,884 1,115 835 835 836 836 836 830 831 81 81 81 81 81 81 81 82 83 83 83 83 83 83 83 84 83 80 80 80 80 80 80 80 80 80 80 80 80 80	78 197 90 65 53 44 197 2022 517 2022 517 2022 517 202 517 202 517 202 517 60 339 184 145 55 91 359 64 50 110 0 1,228	$\begin{array}{c} 271\\ 3, 874\\ 1, 186\\ 1, 961\\ 1, 147\\ 1, 254\\ 2, 082\\ 3, 600\\ 1, 582\\ 3, 600\\ 1, 582\\ 3, 600\\ 1, 582\\ 3, 566\\ 2, 695\\ 3, 600\\ 1, 582\\ 3, 600\\ 1, 273\\ 3, 600\\ 1, 582\\ 3, 282\\ 2, 566\\ 1, 742\\ 2, 205\\ 2, 518\\ 1, 742\\ 2, 205\\ 2, 518\\ 1, 742\\ 2, 205\\ 2, 518\\ 1, 255\\ 2, 518\\ 1, 255\\ 2, 518\\ 2,$	$145 \\ 2,106 \\ 154 \\ 770 \\ 1,165 \\ 284 \\ 280 \\ 182 \\ 7714 \\ 280 \\ 639 \\ 231 \\ 360 \\ 831 \\ 360 \\ 831 \\ 360 \\ 831 \\ 566 \\ 822 \\ 801 \\ 822 \\ 801 \\ 822 \\ 801 \\ 1,02 \\ 11 \\ 37 \\ 37 \\ 37 \\ 37 \\ 37 \\ 37 \\ 37$	881, 360 448, 375 202, 725 422, 510 762, 770 251, 460 425, 500 163, 475 494, 020 308, 650 324, 640 355, 610 739, 255 622, 050 179, 080 488, 550 179, 080 488, 550 150, 515 130, 515 306, 000 497, 375 70, 610	63, 490 137, 090 45, 876 129, 900 323, 500 64, 985 106, 700 30, 205 35, 350 109, 475 77, 490 104, 550 109, 475 77, 490 104, 550 102, 675 104, 255 104, 255 105, 255 105, 255 106, 255 107, 255 100, 255 100, 255 100, 255 100, 255 100, 255 100, 255 100, 255 1	$\begin{array}{c} 45, 455, \\ 45, 455, \\ 901, 405, \\ 200, 636, \\ 809, 340, \\ 211, 325, \\ 43, 985, \\ 72, 845, \\ 21, 350, \\ 89, 416, \\ 25, 750, \\ 89, 416, \\ 25, 750, \\ 70, 775, \\ 50, 020, \\ 87, 075, \\ 70, 775, \\ 70, 075, \\ 74, 825, \\ 87, 075, \\ 74, 825, \\ 57, 075, \\ 74, 825, \\ 57, 075, \\ 74, 825, \\ 57, 075, \\ 74, 825, \\ 57, 075, \\ 74, 825, \\ 57, 075, \\ 74, 825, \\ 77, 075, \\ $	$\begin{array}{c} 28,740\\ 24,610\\ 12,214\\ 26,431\\ 153,740\\ 15,235\\ 18,595\\ 18,595\\ 18,595\\ 22,200\\ 22,200\\ 22,260\\ 20,520\\ 37,175\\ 21,950\\ 6,210\\ 28,390\\ 5,210\\ 28,390\\ 5,915\\ 30,515\\ 35,508\\ 8,250\\ 8,250\\ 3,610\\ \end{array}$	
Rempstoud County Bodeaw township		289, 607 22, 328	181, 082 10.044	3, 260 221	14, 571	21, 624	39, 456	18, 623	47, 944	18, 047	8, 942, 687	2, 368, 175	1, 729, 955	511, 418	
Hois d'Are township De Bonne township Garland township Name Creek township Towiand township Casa township Redland township Saline township Saline township Walkseaburg township Walkseaburg township Waker Creek township	444 700 172 509 195 795	19, 145 43, 123 14, 277 32, 960 11, 371 46, 136 21, 748 16, 384 28, 589 23, 614 6, 922	9, 513 18, 912 6, 055 15, 612 5, 968 21, 996 9, 930 8, 869 12, 583 9, 141 2, 228	221 547 285 48 195 58 865 468 468 42 135	$\begin{array}{c} 1,682\\ 1,423\\ 3,013\\ 1,577\\ 1,627\\ 148\\ 970\\ 514\\ 654\\ 1,772\\ 641\\ 550\\ \end{array}$	1, 916 883 5, 695 618 3, 515 4, 282 1, 078 1, 530 974 98 335	$\begin{array}{c} 1,229\\ 3,366\\ 7,273\\ 1,540\\ 2,948\\ 1,876\\ 6,189\\ 4,474\\ 1,441\\ 3,974\\ 4,497\\ 649\end{array}$	1424661,4461,1451,1216243,8044701421,6922,537134	6,445 1,469 4,845 2,337 5,152 1,842 3,892 4,740 2,488 6,082 5,821 2,841	649 1, 114 1, 899 2, 700 168 4, 808 4, 808 4, 808 4, 808 4, 808 2, 964 2, 144 837 50	505,035 618,990 2,053,528 382,305 942,430 1,027,106 570,503 474,058 795,043 957,714 194,125	145, 360 104, 400 516, 385 100, 345 313, 770 114, 275 305, 450 156, 770 119, 785 213, 760 249, 660 28, 215	113, 270 64, 735 376, 575 68, 470 240, 250 83, 300 239, 055 102, 250 93, 825 150, 240 175, 560 18, 425	48, 983 28, 620 92, 097 23, 197 54, 674 36, 628 60, 284 25, 528 15, 209 45, 955 67, 725 3, 428	
Het Spring Coupty		145, 190	41, 503	2, 118	12, 517	7, 863	16, 025	4, 521	52, 968	7, 596	8, 131, 680	1, 081, 362	781, 165	235, 225	
Allord township Antioah township Rig Creek township Biomarsk township Brown Springs township Deterfinid township De Roche township De Roche township Perter township Perter township Harrison township Harrison township Harrison township Lone Hill township Lone Hill township	107 09 39 30 123 45 202 35 205	1,236 7,114 6,429 14,553 2,241 3,548 8,659 8,655 8,655 8,128 16,319 4,584 7,318	263 1,403 1,291 3,782 2,255 2,485 953 2,308 479 2,484 3,344 1,323 1,787	3 66 141 163 76 41 121 117 89 76 14 121 117 89 76 14 145 25	189 746 798 1,454 456 317 406 722 260 903 396 395 441 560 504	49 871 188 817 809 23 126 805 55 276 97 83 604 395 692	59 784 334 1, 295 204 367 295 1, 932 724 927 186 656 860 833 657	270 222 38 255 354 369 4 198 119 5 306 418 147	372 3, 265 3, 553 6, 557 769 2, 117 1, 565 1, 309 1, 643 1, 469 4, 274 4, 914 4, 914 753 8, 079	29 199 146 648 286 624 61 508 82 153 843 157 897	$\begin{array}{c} 15, 650\\ 102, 745\\ 151, 250\\ 200, 045\\ 179, 100\\ 48, 000\\ 142, 100\\ 107, 400\\ 801, 290\\ 80, 370\\ 801, 290\\ 80, 270\\ 149, 600\\ 142, 390\\ 115, 725\\ 150, 250\end{array}$	5,000 28,451 40,650 60,720 50,030 14,295 76,100 33,710 29,850 189,990 24,150 85,650 29,541 30,635	4,025 17,690 28,475 43,420 9,790 54,575 28,635 22,700 159,840 16,125 57,140 22,355 19,185	805 6,207 8,040 22,680 7,240 7,982 11,240 8,112 4,745 25,716 5,380 10,445 7,005 7,357	

NUMBER OF FARMS, FARM ACREAGE, AND SPECIFIED FARM VALUES, BY COUNTIES AND MINOR CIVIL DIVISIONS: 1930--Continued

		ALL L	AND IN FAI	RMS, API	RIL 1, 1930), CLASSIF	IED ACCOR	RDING TO	O USE IN 1	929	SPECIFIEI) FARM VAL	UES, APRIL	1, 1930
COUNTY AND MINOR CIVIL	Num- ber of farms		c	rop land	L	P	sture lan	đ	Wood-	All				Farm
DIVISION	April 1, 1930	All land in farms	Crops harvested	Crop failure	Idle or fallow	Plow- able	Wood- land	All	land not used for pasture	other land in farms	Farm land and buildings	All farm buildings	Farmers' dwellings	imple- ments and ma-
		(acres)	(acres)	(acres)	(acres)	(acres)	(acres)	(acres)	(acres)	(acres)	(dollars)	(dollars)	(dollars)	chinery (dollars)
Hot Spring County— Continued. Midway township Montgomery township	64	4, 453	1, 516	199	323	244	436	67	1,614	54	123, 300	46, 275	81, 940	9, 570
Ouachita township	102 68 166	8,640 5,885 11,666	1, 516 2, 616 2, 028 4, 433	215 127 257	205 410 1,307	1,251 143 506	2,015 269 1,796	372 552 475	1, 153 2, 141 2, 346	813 215 546	119, 380 205, 950 377, 930	41,675 55,040 124,405	25, 115 43, 400 93, 600	12,065 11,700 38,825
Saline township Valley township	86 129	7,419 10,445	1, 949 2, 918	45 116	668 1,047	257 572	425 940	152 130	3, 645 3, 577	278 1, 145	118, 690 140, 385	31, 965 34, 845	20, 495 25, 955	9,685 11,734
Howard County		134, 308	66, 854	1, 969	9, 224	8,492	8, 986	3, 927	20, 727	14, 129	4, 488, 099	1, 171, 758	908, 781	251, 303
Baker township Blackland township Blue Bayou township Blue Ridge township	21 286 62	2, 357 9, 732 2, 967	$ \begin{array}{r} 166 \\ 6, 126 \\ 1, 302 \end{array} $	8 368 26	425 505 355	398 1,046 178	140 470 504	81 404 55 285	715 322 469	424 491 78	24,960 382,510 68,760	7,565 79,285 17,650	4, 195 61, 590 11, 450	3,670 19,571 5,435
Brewer township	42 108 147	2, 660 8, 349 5, 770	1, 047 4, 597 3, 825 277	7 45 166	279 600 209 20	96 457 11	193 1,039 403	285 53 593	499 1,370 115	254 188 448	33, 270 431, 490	7,750 95,825 62,670 2,750	7, 325 62, 595 50, 545	1,580 33,795 16,280
Burg township Center Point township Clay township	13 348 50	$1,112 \\ 14,256 \\ 5,628 \\$	9, 544 1, 459	8 47 52 42	502 538	$^{41}_{1,222}$ $^{269}_{269}$	48 423 174	134 350	2, 197 662	85 187 2, 124	235, 775 11, 110 682, 775 47, 375	198, 570 5, 820	1, 950 161, 175 5, 800	620 24,838 1,753
County Line township Dillard township Duckett township Franklin township	155 150 32 107	7, 676 6, 033 4, 014	4, 192 3, 116 594	29 45	313 578 346	450 401 190	857 514 176	251 222 233 7	1, 321 922 2, 208	250 251 222	274, 825 175, 370 42, 245	73, 661 45, 895 8, 865	59, 575 35, 095 7, 965	12, 464 15, 125 3, 970
Holly Creek township Madison township	57 148	3, 896 4, 430 7, 758	2, 469 1, 242 2, 988 2, 133	261 299	418 344 178	212 263 109	99 253 428	80 128	146 118 2, 254 210	284 1,831 1,673	134, 580 73, 575 169, 625	25,400 12,677 54,375	20, 300 9, 727 39, 165	7, 515 2, 407 7, 542
Mineral Springs township Mountain township Muddy Fork township	91 76 69	3, 476 4, 255 5, 273	1,365	94 8 29	177 606 354	65 385	187 489 383	342 25 40	395 1,961	333 1, 302 353 223	134, 580 45, 060 80, 860	47, 200 15, 990 22, 705	38, 305 10, 694 18, 275	7, 530 6, 148 8, 050
Nashville township Saline township Saratoga township	388 100 142	15, 152 6, 288 6, 005	11, 117 2, 593 2, 990	50 60 300	267 643 488	1,456 196 767	908 896 125	72 251 268	1,059 1,404 124	245 943	916, 324 149, 855 288, 850	293, 865 35, 110 39, 700	232, 525 28, 935 27, 575	45, 237 8, 210 11, 480
Sulphur Springs township Umpire township	20 69	2, 090 5, 131	452 1, 492	18 7	80 999	106 174	83 244	53	1, 166 457	235 1, 705	16, 580 67, 745	3, 425 15, 000	3, 425 10, 595	1, 538 6, 545
Independence County_ Ashley township	3, 182 91	256, 628 9, 886	95, 509	2, 676 140	17,935 435	20, 991 601	33, 345 1, 359	6, 292 62	68, 057 5, 222	11, 825 249	6, 673, 745 123, 990	1, 837, 728 33, 900	1, 262, 498 24, 485	425, 411 7, 117
Barren township Big Bottom township Black River township	158 134 81	20, 660 7, 636 5, 449	4, 949 5, 907 2, 097	17 117 64	1, 333 21 522	$1,353 \\ 1,128 \\ 735$	3, 748 295 601	708 2 299	8,030 18 575	522 148 556	256, 545 454, 645 117, 440	67, 575 129, 620 45, 125	43, 595 105, 925	22, 420 27, 055 13, 285
Craig township Craig township	88 56 79	5, 356 3, 831 6, 549	4, 309 2, 222 1, 480	189 81	319 205 218	32 325 515	221 845 1,601	12 36 263	185 100 2,298	89 17 174	336, 500 323, 250 93, 550	53, 430 79, 650 29, 525	28, 860 31, 700 51, 450 21, 660	20, 495 7, 725 5, 291
Departee township Dota township Fairview township	70 213 149	4, 107 23, 278 11, 518	2, 280 6, 365 3, 734	57 69 59	498 2, 022 863	5 3, 090 868	786 2,399 1,241	25 971 300	455 7, 229 3, 922	1 1, 133 531	161, 350 347, 150 193, 955	34,650 111,925 68,500	23, 725 76, 070 45, 975	6, 835 44, 215 19, 608
Gainsboro township	135 166 51	12, 590 10, 739 3, 766	3, 824 4, 995 1, 492	121 79 26	$456 \\ 521 \\ 216$	2, 226 545 102	1, 883 2, 489 563	190 175 132	3, 106 1, 303 1, 190	784 632 45	222, 475 377, 390 65 980	67, 610 119, 830 22, 200	43, 017 89, 515 15, 150	14, 865 15, 440 6, 120
Huff township Jefferson township	48 108	3, 895 10, 789 11, 207	1, 174 2, 045 3, 734	13 47 34	216 770 694	101 801 845	109 906 718	23 142	2, 215 5, 761 3, 312	44 459 1,728	52, 842 89, 770 138, 850	16, 955 35, 570 50, 300	12, 255 26, 625 28, 765	2, 421 7, 426 10, 960
Logan township McHue township Magness township Marshell township Moorefield township Oll Trough township Relief township	67 80 94	4, 031 6, 344 5, 369	1, 893 2, 138 3, 570	48 82	622 765 377	244 478 186	459 919 874	114 5 256	524 1,788 19	127 169 49	104, 170 183, 810 389, 250	35, 390 46, 250 103, 375	22, 910 29, 640 72, 350	9, 395 13, 075 12, 260
Marshell township Moorefield township Oil Trough township	87 120 110	7, 621 8, 372 6, 274	2, 618 3, 019 4, 868	38 95 68 453	589 505 514	062 1,580 25	1,591 1,680 225	216 206	1, 161 683 186	689 631 2	140, 350 323, 010 302, 000	42, 525 99, 525 55, 600	26, 750 63, 062 33, 800	13, 310 24, 145 17, 025
Relief township Rosie township Buddell township	60 110 150	7, 613 5, 875 9, 207	1,334	435 3 65 19	477 539 320	693 232 511	809 1,032 1,939	171 195 716	3, 057 271 1, 659	1,069 121	76,600 248,775 470,294	26, 300 46, 335 138, 652	12,825 31,687 103,222	5,745
Salado township Union township	66 96 87	3, 947 8, 583	2, 106 2, 182 3, 037	14 49	231 485	108 974	$263 \\ 1,025$	4	1, 054 3, 697	587 171 171	158, 365 94, 235	29,110	21, 665 19, 785	25, 795 6, 885 6, 340
Relief township Rosie township Ruddell township Salado township Union township Yaughan township Washington township White River township Wycough township	185 56 78	5, 858 17, 264 4, 264 4, 750	5, 514 1, 521 2, 408	316 184 81 48	475 2, 082 446 197	$77 \\ 1,266 \\ 454 \\ 229$	356 888 819 702	241 301 526	1, 467 6, 757 573 240	126 332 69 400	213, 090 352, 784 127, 020 134, 310	37, 750 82, 341 52, 175 45, 750	21, 945 56, 950 42, 235 34, 900	13, 080 19, 713 5, 600 9, 690
Izard County		249, 499	62, 155	961	21, 102	30, 341	32, 358	6, 572	69, 508	26, 506	3, 536, 070	1, 225, 244	850, 272	267, 246
Athens township Baker township Barren Fork township	82 90	9,071 8,025	1, 804 2, 438	20 41	912 392	487 584	537 2, 110	52 197	5,070 2,004	189 259	92, 720 121, 470	29,040 45,770	21, 450 31, 400	6, 505 12, 076
Big Spring township Bryan township	85 86 100	6, 561 6, 680 12, 606	1,891 1,887 2,699	64 109 33	945 688 1, 253	1, 364 1, 233 522	390 138 1,796	107 160 323	1, 527 2, 119 5, 077 4, 043	337 391 827	121, 040 78, 965 152, 850 107, 850	78,950 47,740 61,225	63, 450 38, 115 48, 815	13, 615 5, 755 5, 351
Drytown township Franklin township	84 61 79	8, 125 7, 322 9, 717	1, 906 1, 403 2, 329	164 10	741 1, 207 465	449 1,071 1,098	562 516 2,054	323 151 180 230	488	240 2, 293 3, 177	60,900 156,150	27, 225 19, 900 43, 790	18, 967 11, 600 30, 400	5,056 1,910 10,585
Guion township Guthrie township	71 37 116	8, 349 5, 729 13, 835	1, 563 745 3, 984	61 20 4	687 452 926	454 273 1, 308	296 365 6, 261	585 150 40	4, 292 3, 603 1, 187	411 121 125	57, 770 43, 000 145, 570	20, 550 14, 050 56, 140	15,000 8,915 44,200	4. 220 2. 080 8, 925
Lacrosse township Lacrosse township Lafferty township	09 125 50	11,747 11,098	2, 732 3, 804 1, 084	75	514 748 472	1, 488 2, 843 225	1, 311 1, 537 494	364 489 14	1, 137 1, 266 100	4, 201 336 3, 102	165, 430 197, 260 45, 100	51, 925 65, 475 15, 925 31, 750 101, 300	83, 850 47, 230 9, 805	13, 500 18, 825 1, 792
Mill Creek township	74 113 20	5, 491 8, 854 10, 461 2, 476 19, 419	1, 595 3, 351 455	84 76 8	831 1,093 243	703 2, 228 173	760 941 423	146 143 50	4, 375 2, 230 1, 081	410 899 43	77,875 255,300 35,875	10,000	23, 355 61, 840	6, 135 15, 970 2, 160 15, 440
Barren Fork township Big Spring township Claiborne township Claiborne township Franklin township Guton township Guton township Guthrie township Jefferson township Lafferty township Hunenburg township Mill Creek township Newburg township Newburg township Newburg township Newburg township Newburg township Newship	199 178 100	15, 313	4, 388 4, 044 3, 246	8 60 15 7	1, 817 778 1, 326	2,610 2,512 1,472	1,732 2,326 822	488 621 256	8,049 4,600 4,122	775 417 1,075	209,455 259,150	64, 500 86, 425 64, 650	9, 400 44, 700 60, 455 46, 310	13, 247
Sage township Strawberry township Union township Violet Itill township White River township	91 73 195	8, 557 9, 665	3, 117 2, 322 4, 729	26	603	1,601	944	582 467 263 422	1, 354 3, 297 2, 181 2, 260	330	219, 325 181, 050 147, 250 340, 200	54, 325 37, 300 106, 825	34, 950 24, 650	16, 610 10, 650 18, 697
Violet Hill township White River township	128 41	20, 266 12, 164 5, 642	1 3.911	78 36 20	2, 516 1, 057 506	1, 575 2, 149 175	425 3, 360 1, 907 349	422 92	2, 260 3, 690	5, 564 422 82	191, 475 73, 040	69, 539 17, 925	65, 875 47, 425 8, 615	26, 042 3, 455

NUMBER OF FARMS, FARM ACREAGE, AND SPECIFIED FARM VALUES, BY COUNTIES AND MINOR CIVIL DIVISIONS: 1930-Continued

	1122212322000		ala ta panging ang kang ang kang kang kang kang kang	¥ 7,4		riv a start B	(PD 1000)	IDING TO	USE IN 1	929	SPECIFIEI	FARM VAL	UES, APRIL	1, 1930
COUNTY AND MINOR CIVIL DIVISION	Num- ber of farms April	All Inci	AND IN FAI	ims, app rop land	1		isture lan	d	Wood- land not used for	All other land in	Farm land and buildings	All farm buildings	Farmers' dwellings	Farm imple- ments and ma-
End Y Solution	1930	in farms	Crops harvested (acres)	Crop failure (acres)	Idle or fallow (acres)	Plow- able (acres)	Wood- land (acres)	All other (acres)	pasture (acres)	farms (acres)	(dollars)	(dollars)	(dollars)	(dollars)
Jackson County	9,768	230, 843	196, 019	7, 597	7, 886	5, 574	87, 995	2, 023	28, 008	6, 420	11, 147, 785	2, 478, 870	1, 638, 910	634, 825
Bactenia township Bastenia township Batenia township Barekan township Barekan township Cown Lake township Claus township Claus township Claus township Claus township Batenia township Crutos township Chastownship Chastownship Chastownship Chastownship Chastownship Chastownship Kichwoods township Vilage township	197 85 634 499 155 2386 2392 158 411 199 194 202 259 249	13, 824 8, 556 34, 186 22, 580 7, 905 15, 411 18, 985 15, 411 18, 985 12, 514 12, 514 12, 514 13, 167 9, 322 13, 764 12, 734	3, 857 4, 339 25, 583 14, 768 4, 768 4, 768 3, 77, 758 7, 485 3, 829 21, 650 8, 732 8, 799 4, 984 16, 256 9, 417	49 1, 161 384 918 971 904 25 809 163 261 666 238 326 622	689 533 985 421 62 738 1, 486 254 422 473 481 616 570 174	449 362 194 408 77 537 422 461 1,096 336 208 247 107 655	$\begin{array}{c} 3, 342\\ & 800\\ 6, 433\\ 2, 377\\ 1, 884\\ 2, 322\\ 1, 408\\ 5, 591\\ 1, 336\\ 2, 738\\ 1, 696\\ 1, 943\\ 1, 474 \end{array}$	118 40 49 120 106 188 880 463 301 87 90 13 68	4,859 1,277 130 3,356 6,618 4,318 4,318 4,318 4,318 173 179 59 82	481 44 418 217 242 94 1,453 40 997 877 547 272 272 272 272 272 242	$\begin{array}{c} 220,900\\ 403,560\\ 2,005,015\\ 1,444,015\\ 5848,610\\ 560,400\\ 571,760\\ 220,658\\ 1,539,105\\ 608,116\\ 756,985\\ 347,401\\ 1,130,040\\ 921,700\\ \end{array}$	74, 755 95, 500 459, 150 903, 530 60, 875 127, 730 155, 890 115, 290 343, 000 125, 390 132, 725 83, 620 222, 115 177, 300	48, 915 52, 500 205, 065 38, 175 82, 880 101, 790 70, 105 218, 860 55, 885 142, 7940 55, 885 142, 720	$\begin{array}{c} 19, 640\\ 22, 560\\ 104, 140\\ 87, 198\\ 26, 625\\ 40, 295\\ 48, 510\\ 23, 509\\ 56, 921\\ 34, 085\\ 43, 885\\ 34, 905\\ 71, 620\\ 20, 937\\ \end{array}$
Jefferson County	6, 099	279, 729	18 1, 069	4, 008	14, 172	6, 896	21, 685	3, 694	38, 769	9, 996	15, 600, 152	3, 358, 337	2, 299, 790	827, 758
Berraque tewnship Begy township Dedivat (ownship Denningtan tewnship Denningtan tewnship Helterson tewnship Melten tewnship Nives: township Nives: township Phras Bayeu tewnship Phras Bayeu tewnship Phras Bayeu tewnship Roberts township Roberts township Taladega tewnship Taladega tewnship Vanging tewnship Vanging tewnship Villemont tewnship Willemont tewnship White ville tewnship	870 115 312 594 1, 270 770 137 114 20 601 505 238	3, 444 12, 529 23, 510 28, 549 19, 455 6, 356 10, 673 4, 463 17, 256 37, 359 18, 691 3, 7, 356 37, 416 1, 291 22, 257 17, 302 25, 257 17, 303 9, 889	$\begin{array}{c} 845\\ 9,744\\ 16,528\\ 22,242\\ 17,926\\ 1,018\\ 7,211\\ 1,553\\ 6,863\\ 12,638\\ 25,607\\ 17,126\\ 25,607\\ 11,386\\ 6,963\\ 2,913\\ 1,665\\ 1,665\\ \end{array}$	67 100 145 267 113 205 89 87 411 178 87 89 87 411 178 277 205 63 641 213 707 11 82	$\begin{array}{c} 265\\ 1, 869\\ 1, 376\\ 917\\ 941\\ 737\\ 462\\ 1.23\\ 421\\ 737\\ 3, 202\\ 763\\ 550\\ 99\\ 204\\ 1, 101\\ 457\\ 224\\ 776\\ \end{array}$	278 232 885 152 84 354 149 582 145 284 310 209 13 310 70 6 1,096 70 01175 409 582	566 60 2,369 902 292 1,910 606 479 15 2,911 2,395 55 686 686 2,385 2,385 1,078 2,005 1,032	142 891 21 7 372 19 481 150 821 66 	$\begin{array}{c} 1,152\\ 206\\ 878\\ 3,400\\ 481\\ 706\\ 1,412\\ 745\\ 6,515\\ 483\\ 4,441\\ 231\\ 3,685\\ 703\\ 2,486\\ 2,083\\ 1,701\\ 1,888\\ 5,276\end{array}$	$\begin{array}{c} 129\\ 318\\ 435\\ 619\\ 96\\ 125\\ 432\\ 1, 214\\ 796\\ 335\\ 408\\ 103\\ 276\\ 657\\ 926\\ 1, 371\\ 1, 558\\ 1, 558\\ 1, 574\\ 407\\ \end{array}$	$\begin{array}{c} 77, 251\\ 838, 076\\ 1, 550, 826\\ 1, 707, 380\\ 1, 400, 380\\ 184, 635\\ 330, 010\\ 417, 440\\ 740, 315\\ 1, 062, 481\\ 1, 725, 815\\ 1, 149, 003\\ 224, 440\\ 100, 825\\ 29, 700\\ 1, 495, 150\\ 1, 224, 910\\ 771, 410\\ 249, 480\\ 200, 625\\ \end{array}$	$\begin{array}{c} 26, 740\\ 71, 256\\ 275, 275\\ 260, 825\\ 162, 670\\ 64, 925\\ 94, 115\\ 182, 000\\ 147, 785\\ 330, 435\\ 330, 435\\ 330, 435\\ 330, 435\\ 315, 900\\ 36, 365\\ 70, 685\\ 70, 685\\ 11, 400\\ 520, 215\\ 240, 665\\ 150, 911\\ 96, 800\\ 61, 905\\ \end{array}$	$\begin{array}{c} 20, 145\\ 57, 511\\ 102, 222\\ 1190, 015\\ 42, 775\\ 78, 017\\ 132, 400\\ 100, 820\\ 271, 675\\ 248, 115\\ 248, 816\\ 248, 115\\ 248, 850\\ 42, 525\\ 8, 550\\ 206, 220\\ 153, 340\\ 65, 760\\ 44, 400\\ 65, 760\\ 40, 325\\ \end{array}$	$\begin{array}{c} 7,650\\ 80,041\\ 77,252\\ 103,115\\ 50,057\\ 10,305\\ 24,970\\ 17,893\\ 40,890\\ 44,485\\ 104,325\\ 55,734\\ 6,929\\ 11,792\\ 87,810\\ 70,656\\ 53,197\\ 15,270\\ 14,540\\ \end{array}$
Johnson County	2, 387	901, 598	68, 927	2, 999	20, 214	17, 669	23, 129	6, 586	50, 697	11, 347	5, 635, 339	1, 676, 134	1, 152, 979	283, 233
Rataon township Diskerson township Grant township Hill township Konselson township Househead township Househead township Lee township Lee township McKennon township McKennon township McKennon township Pary township Piket Rock township Piket Rock township Piket Rock township Piket Rock township Piket township Parist township Parist township Red Lick township Shorman township Stonewall township	28 252 87 141 844 186 255 265 265 275 861 196 211 95 861 161	$\begin{array}{c} 3, 528\\ 4, 141\\ 10, 110\\ 9, 486\\ 6, 465\\ 15, 046\\ 7, 212\\ 8, 857\\ 4, 696\\ 18, 393\\ 5, 394\\ 2, 757\\ 4, 696\\ 18, 393\\ 5, 877\\ 4, 696\\ 18, 283\\ 5, 877\\ 4, 696\\ 18, 283\\ 5, 877\\ 4, 696\\ 18, 283\\ 5, 877\\ 1, 588\\ 8, 538\\ 23, 926\\ 7, 545\\ 16, 040\\ \end{array}$	$\begin{array}{c} \textbf{i}, 301\\ \textbf{g}, 301\\ \textbf{g}, 974\\ \textbf{g}, 007\\ \textbf{g}, 290\\ \textbf{g}, 210\\ \textbf{g}$	$\begin{array}{c} 74\\ 39\\ 215\\ 55\\ 41\\ 119\\ 145\\ 149\\ 118\\ 32\\ 100\\ 100\\ 100\\ 100\\ 100\\ 100\\ 100\\ 10$	903 153 405 851 145 2,051 145 258 1,493 854 854 854 854 854 854 854 1,351 497 497 1,256 1,990	375 55 1,165 841 1,296 737 890 711 11 96 42 42 40 1,853 87 87 87 87 87 1,520 404 796 437 796 437 736 748 1,340 820	337 90 846 1, 363 555 2, 267 974 1, 001 1, 449 206 1, 709 2016 2, 242 725 910 0, 686 4, 031 1, 121 1, 071	77 23 519 246 422 899 906 354 450 249 246 87 246 87 246 87 246 87 246 87 246 87 246 87 246 87 246 87 246 87 246 87 246 87 246 87 90 90 8 246 87 90 90 90 8 90 90 8 90 90 90 8 90 90 90 8 90 90 90 8 90 90 90 8 90 90 90 8 90 90 90 8 90 90 90 8 90 90 90 8 90 90 90 8 90 90 90 8 90 90 90 8 90 90 90 8 90 90 90 8 90 90 90 8 90 90 90 8 90 90 90 8 90 90 8 90 90 90 8 90 90 8 90 90 90 8 90 90 90 8 90 90 8 90 90 8 90 90 90 8 90 90 8 90 90 90 8 90 90 8 90 90 90 8 90 90 8 90 90 8 90 90 8 90 90 8 90 90 8 90 90 8 90 90 8 90 90 8 90 90 8 90 90 8 90 8 90 90 8 90 90 8 90 90 8 90 90 8 90 90 8 90 90 8 90 90 8 90 90 8 97 90 8 90 90 8 90 90 8 90 90 8 90 90 8 90 90 8 90 90 8 90 90 8 90 90 8 90 90 8 90 8 90 90 8 90 90 8 90 90 8 90 90 8 90 90 90 8 90 90 8 90 90 8 90 90 8 90 90 90 8 90 90 90 90 90 90 8 90 90 8 90 90 90 90 90 90 90 90 90 90 90 90 90	$\begin{array}{c} 1,091\\ 2,592\\ 3/28\\ 3,108\\ 4,052\\ 2,002\\ 7,08\\ 1,432\\ 2836\\ 2,836\\ 2,836\\ 2,838\\ 2,224\\ 4,830\\ 3,866\\ 6,117\\ 4,648\\ 3609\\ 3,866\\ 6,117\\ 4,648\\ 2,669\\ 1,011\\ 4,646\\ 2,669\\ 115\\ 175\\ \end{array}$	$\begin{array}{c} 370\\ 215\\ 612\\ 153\\ 278\\ 403\\ 403\\ 179\\ 166\\ 179\\ 166\\ 179\\ 166\\ 179\\ 166\\ 179\\ 162\\ 900\\ 105\\ 227\\ 542\\ 900\\ 304\\ 222\\ 900\\ 304\\ 222\\ \end{array}$	$\begin{array}{c} 72,045\\ 49,140\\ 311,614\\ 130,480\\ 61,800\\ 182,150\\ 188,640\\ 123,720\\ 53,300\\ 60,000\\ 70,100\\ 85,300\\ 60,000\\ 77,000\\ 85,300\\ 103,7400\\ 856,140\\ 214,000\\ 127,570\\ 126,020\\ 137,400\\ 856,140\\ 214,000\\ 100,900\\ 127,570\\ 100,900\\ 127,570\\ 100,900\\ 125,50,210\\ 101,800\\ 531,900\\ \end{array}$	24, 850 16, 940 102, 059 46, 215 18, 276 133, 895 56, 725 72, 750 34, 230 18, 700 23, 900 24, 800 23, 625 45, 850 213, 725 60, 215 61, 350 44, 085 61, 350 44, 085 41, 250 119, 740	$\begin{array}{c} 15, 400\\ 9, 250\\ 73, 489\\ 26, 555\\ 10, 650\\ 88, 476\\ 38, 800\\ 49, 900\\ 22, 395\\ 11, 925\\ 10, 126\\ 14, 800\\ 17, 800\\ 17, 800\\ 15, 685\\ 28, 800\\ 161, 050\\ 42, 005\\ 29, 485\\ 20, 550\\ 20, 940\\ 89, 485\\ \end{array}$	$\begin{array}{c} 3, 110\\ 1, 965\\ 15, 321\\ 6, 270\\ 1, 760\\ 8, 245\\ 16, 394\\ 6, 618\\ 3, 165\\ 3, 255\\ 2, 158\\ 18, 140\\ 7, 395\\ 7, 528\\ 30, 615\\ 16, 130\\ 0, 11, 265\\ 8, 565\\ 63, 157\\ 8, 208\\ 22, 519\\ \end{array}$
Lafayetts County		129,039	77,408	1, 122	2, 978	8, 076	14, 540	3, 991	19, 343	3, 583	5, 159, 529	1, 139, 409	862, 185	265, 149
Bakar township. French township. La Grange township. Aars Hit hownship. Rease township. Ensest township. Stasset township. Steel township. Waiker Creek township.	25 477 123 251 1,153 197 423	9, 394 2, 578 25, 785 10, 339 9, 570 37, 339 8, 807 17, 017 8, 301	5, 907 725 13, 912 2, 831 5, 220 28, 248 4, 555 11, 745 4, 255	6 52 105 351 108 202 140	81 578 214 452 542 417 194 43	502 15 733 988 258 1, 824 316 592 848	1, 882 164 3, 486 1, 087 809 4, 549 582 874 1, 157	465 111 1,538 699 545 174 130 144 185	297 1, 503 4, 481 4, 295 1, 673 1, 572 2, 178 1, 577 1, 772	$\begin{array}{r} 304 \\ 60 \\ 1,039 \\ 173 \\ 508 \\ 79 \\ 222 \\ 1,099 \\ 99 \end{array}$	302, 310 36, 450 732, 655 233, 190 292, 355 2, 097, 000 290, 610 929, 094 245, 865	$\begin{array}{c} 90,477\\ 10,150\\ 247,295\\ 72,175\\ 93,735\\ 380,810\\ 53,226\\ 147,322\\ 44,220\\ \end{array}$	$\begin{array}{c} 68,955\\ 8,560\\ 186,285\\ 47,125\\ 73,665\\ 291,655\\ 39,465\\ 105,800\\ 40,675\\ \end{array}$	16, 785 828 54, 487 15, 135 25, 402 90, 073 18, 915 35, 558 7, 966
Lawrence County		235, 849	103, 631	3, 671	11, 541	16, 180	85, 482	5, 427	34, 317	15, 019	9, 069, 386	1, 851, 290	1, 191, 854	531, 946
A moville township	120) 144 234 234 234 233 1009	6, 629 5, 710 11, 2043 5, 645 13, 065 13, 065 13, 816 14, 927 6, 927	$\begin{array}{c} 1, 692\\ 1, 531\\ 3, 530\\ 3, 838\\ 3, 190\\ 3, 242\\ 26, 490\\ 4, 569\\ 6, 652\\ 1, 822\end{array}$	20 189 278 83 59 167 118 45 111 84 7	79 64 1, 608 565 566 97 1, 317 116 295 865 865 334	235 132 618 2, 311 238 417 343 2, 227 89 271 862	1,656 1,464 888 1,239 1,277 984 700 3,077 975 1,277 709	88 11 769 798 89 233 46 110 49 22 343	$\begin{array}{c} 1,727\\ 2,102\\ 2,420\\ 560\\ 250\\ 1,257\\ 364\\ 3,359\\ 622\\ 170\\ 2,121\end{array}$	$\begin{array}{c} 532\\ 217\\ 1, 128\\ 1, 629\\ 126\\ 698\\ 438\\ 624\\ 533\\ 256\\ 669\end{array}$	93, 380 142, 700 256, 230 300, 740 319, 910 702, 780 906, 280 404, 555 442, 930 633, 639	24,900 28,075 74,410 89,300 70,775 136,150 168,700 116,750 78,340 97,400	$\begin{array}{c} 15,450\\ 19,650\\ 41,350\\ 55,875\\ 44,695\\ 96,710\\ 116,325\\ 63,125\\ 55,605\\ 64,050\\ \end{array}$	920 4, 840 22, 714 23, 342 18, 658 47, 550 39, 572 26, 630 30, 764 24, 865

.

NUMBER OF FARMS, FARM ACREAGE, AND SPECIFIED FARM VALUES, BY COUNTIES AND MINOR CIVIL DIVISIONS: 1930-Continued

		ALL L	AND IN FAI	MS, API	RIL 1, 1930), CLASSIFI	IED ACCOR	DING TO) USE IN I	929	SPECIFIEI) FARM VAI	UES, APRIL	1, 1930
COUNTY AND MINOR CIVIL	Num- ber of farms		c	rop land		Pa	asture lan	đ				1		Farm
DIVISION	April 1, 1930	All land in farms	Crops harvested	Crop failure	Idle or fallow	Plow- able	Wood- land	All other	Wood- land not used for pasture	All other land in farms	Farm land and buildings	All farm buildings	Farmers' dwellings	imple- ments and ma- chinery
·		(acres)	<u>(acres)</u>	(acres)	(acres)	(acres)	(acres)	(acres)	(acres)	(acres)	(dollars)	(dollars)	(dollars)	(dollars)
Lawrence County- Continued. Jesup township Marion township Yromised Land township Reeds Creek township Richwoods township Spring River township Strawberry township Thacker township	- 73 249 227 197 107 190 135 101 146 24	8,071 16,480 15,749 16,250 8,345 18,662 7,189 11,625 18,045 1,217	3, 116 9, 744 9, 598 5, 734 3, 419 6, 903 6, 374 2, 525 5, 337 561	$110 \\ 210 \\ 99 \\ 1,556 \\ 30 \\ 101 \\ 149 \\ 5 \\ 266 \\ 15$	169 1, 480 372 653 570 1, 276 430 841 44	982 305 364 1, 266 202 1, 840 139 650 2, 619 20	2, 340 3, 667 2, 234 2, 019 922 2, 501 326 1, 867 5, 134 146	117 168 462 271 325 729 344 453	\$52 402 2, 201 3, 873 2, 290 2, 488 55 4, 891 1, 991 262	385 444 419 878 587 2, 824 146 913 1, 404 169	219,935 1,265,381 801,350 389,720 462,365 390,940 568,100 191,550 425,241 53,470	40,900 168,100 147,830 111,070 78,025 110,825 99,300 53,890 124,580 7,715	$\begin{array}{c} 21,750\\ 106,630\\ 94,720\\ 70,930\\ 52,503\\ 67,890\\ 63,475\\ 31,630\\ 81,591\\ 6,050\end{array}$	15, 873 58, 298 35, 225 32, 809 23, 310 32, 075 33, 976 13, 915 86, 337 1, 428
Lee County	5, 569	224, 432	133, 429	10, 298	14, 552	7, 285	11,454	3, 768	38, 380	5, 266	9, 948, 648	2, 686, 434	1, 772, 802	652, 677
Bear Creek township Big Creek township Council township Fieener township Hardy township Independence township Liberty township Oak Forest township Oak Forest township St. Francis township Epring Creek township Union township Wainut township	$113 \\ 221 \\ 272 \\ 244 \\ 695 \\ 24 \\ 627 \\ 222 \\ 613 \\ 530 \\ 529 \\ 449 \\ 497 \\ 407 \\ 126 \\ 126 \\ 126 \\ 128 \\$	12, 833 8, 719 12, 922 18, 578 27, 091 2, 007 21, 118 15, 172 16, 848 13, 176 10, 137 24, 414 12, 148 7, 801	$\begin{array}{c} 2,320\\ 4,252\\ 7,691\\ 8,751\\ 15,855\\ 5,986\\ 6,310\\ 11,795\\ 13,301\\ 11,795\\ 13,301\\ 14,717\\ 9,142\\ 1,792\\ 1,792\\ \end{array}$	2,056 356 1,332 405 344 1,044 1,588 1 152 813 92 199 322 1,558	1, 436 493 1, 212 2, 901 823 896 100 88 781 753 592 1, 894 1, 332 1, 098	100 126 852 1,098 701 1,201 463 35 545 69 1,251 704 140	$\begin{array}{c} 688\\ 366\\ 838\\ 1, 491\\ 1, 371\\ 726\\ 70\\ 932\\ 1, 364\\ 123\\ 1, 373\\ 1, 622\\ 448\\ 5\end{array}$	2,003 57 76 143 81 77 61 33 9 175 917 122 14	$\begin{array}{c} 3,928\\ 2,938\\ 540\\ 3,216\\ 7,194\\ 1,253\\ 906\\ 3,881\\ 1,991\\ 422\\ 2,367\\ 2,679\\ 3,615\\ 458\\ 2,992 \end{array}$	$\begin{array}{c} 302\\ 131\\ 483\\ 1,032\\ 57\\ 282\\ 50\\ 269\\ 250\\ 355\\ 402\\ 746\\ 184\\ 342\end{array}$	$\begin{array}{c} 344,400\\ 266,165\\ 860,273\\ 570,935\\ 842,125\\ 44,550\\ 1,337,135\\ 875,500\\ 592,375\\ 817,254\\ 1,160,024\\ 486,786\\ 895,966\\ 897,510\\ 315,650\end{array}$	62, 270 63, 455 210, 340 131, 415 252, 015 8, 185 371, 682 113, 948 193, 600 201, 625 450, 868 198, 750 221, 570 125, 311 76, 400	29, 950 46, 800 133, 215 88, 425 170, 855 5, 810 244, 785 149, 520 101, 190 296, 535 157, 855 151, 902 94, 040 40, 785	$\begin{array}{c} 18, 135\\ 11, 720\\ 15, 442\\ 85, 993\\ 56, 571\\ 1, 980\\ 75, 901\\ 11, 635\\ 39, 845\\ 39, 845\\ 30, 426\\ 146, 225\\ 51, 195\\ 55, 449\\ 34, 430\\ 11, 730\\ \end{array}$
Lincoln County	4, 720	187, 442	104, 619	874	13, 133	7, 198	14, 655	4, 999	\$5, 325	6, 639	6, 942, 221	1, 541, 995	1, 164, 385	471, 926
Auburn township Bartholomew township Cane Creek township Choctaw township Kimbrough township Lone Pine township Mill Creek township Owen township Smith township Spring township Wells Bayou township	217 821 351 457 345 145 149 131 279 298 612	19, 473 21, 114 20, 911 22, 108 9, 905 8, 842 15, 064 15, 013 15, 880 10, 775 12, 170 16, 181	$\begin{array}{c} 7,590\\ 17,107\\ 8,780\\ 16,671\\ 8,029\\ 7,465\\ 4,695\\ 4,695\\ 4,467\\ 4,553\\ 6,037\\ 5,723\\ 12,902 \end{array}$	116 83 5 252 44 25 35 95 132 51 36	3, 980 389 1, 204 2, 247 113 341 498 1, 349 1, 406 509 671 426	94 356 867 316 88 224 1, 660 1, 527 849 375 485 357	5, 164 490 1, 506 1, 203 421 397 844 1, 052 1, 489 397 736 956	2, 105 103 397 255 1 353 352 1, 304 10 99 20	284 1,686 6,575 729 373 389 6,515 5,853 5,186 3,033 3,678 1,024	$140 \\900 \\1, 577 \\435 \\236 \\1 \\499 \\378 \\1, 004 \\282 \\727 \\460$	760,014 1,198,760 485,655 1,082,795 653,600 201,070 205,370 207,350 267,344 313,690 706,923	106, 290 331, 825 125, 725 196, 605 108, 070 76, 660 70, 385 83, 170 68, 950 81, 680 86, 210 146, 425	100, 220 250, 525 97, 315 146, 230 99, 225 62, 830 63, 275 63, 665 64, 785 106, 700	$\begin{array}{c} 16,238\\ 63,142\\ 52,563\\ 80,623\\ 35,772\\ 34,900\\ 22,777\\ 24,223\\ 31,081\\ 28,335\\ 31,095\\ 51,177\\ \end{array}$
Little River County	2, 625	140, 370	68,479	2, 515	10, 786	10, 080	14, 683	4, 351	18, 798	10, 778	4, 335, 716	921, 547	600, 452	273, 262
Arden township Arkinda township Ganey township Cleveland township Franklin township Jackson township Jeff Davis township Jeff Davis township Litke Creek township Lick Creek township Red River township Richiand township Wallace township	142 78 82 138 128 214 99 206 217 94 77 397 523 155	6, 217 5, 939 4, 226 7, 303 8, 334 8, 606 10, 236 7, 752 11, 89 14, 412 6, 237 7, 462 16, 408 17, 900 7, 381	$\begin{array}{c} 3,426\\ 1,065\\ 1,368\\ 2,160\\ 3,914\\ 4,704\\ 5,470\\ 1,726\\ 5,262\\ 6,422\\ 2,681\\ 1,878\\ 10,708\\ 13,432\\ 4,173\end{array}$	160 72 96 86 13 112 45 373 507 167 320 395 169	592 868 350 461 284 107 813 1,589 1,648 709 82 915 1,187 600 531	145 1, 120 267 317 642 649 1, 339 683 985 730 434 4703 1, 254 440 322	$\begin{array}{c} \textbf{1, 177} \\ 456 \\ 611 \\ \textbf{1, 190} \\ \textbf{1, 764} \\ 672 \\ 919 \\ 706 \\ \textbf{1, 062} \\ \textbf{1, 263} \\ 791 \\ \textbf{1, 075} \\ \textbf{1, 108} \\ \textbf{1, 428} \\ 461 \end{array}$	23 246 55 82 571 158 496 490 316 499 351 110 446 378	$\begin{array}{c} 560\\ 1,108\\ 355\\ 1,355\\ 355\\ 951\\ 330\\ 659\\ 1,978\\ 3,553\\ 1,573\\ 1,844\\ 1,844\\ 950\\ 551\\ 950\\ \end{array}$	$134 \\ 1,004 \\ 184 \\ 1,635 \\ 262 \\ 1,163 \\ 824 \\ 1,949 \\ 406 \\ 912 \\ 177 \\ 532 \\ 591 \\ 608 \\ 397 \\ 1000 \\ $	$\begin{array}{c} 152,090\\ 58,745\\ 79,603\\ 118,412\\ 237,735\\ 214,840\\ 383,350\\ 93,540\\ 374,565\\ 533,180\\ 108,861\\ 132,900\\ 614,770\\ 878,710\\ 309,415 \end{array}$	39, 805 19, 635 27, 540 30, 285 58, 795 41, 100 185, 630 67, 650 42, 700 25, 525 130, 931 88, 226 44, 625	83, 510 11, 065 12, 795 43, 645 27, 285 90, 455 21, 270 76, 810 27, 056 31, 810 16, 780 91, 790 65, 940 32, 675	$\begin{array}{c} 10, 367\\ 6, 020\\ 5, 906\\ 9, 405\\ 7, 985\\ 14, 251\\ 129, 520\\ 12, 853\\ 17, 220\\ 24, 148\\ 4, 030\\ 4, 152\\ 38, 640\\ 61, 040\\ 27, 645 \end{array}$
Logan County	3, 074	.281, 770	95, 880	4,746	19, 280	32, 188	59, 770	19, 479	38, 523	11, 904	7, 537, 395	2, 192, 158	1, 415, 116	841, 790
Barber township Bear Wallow township Bue Mountain township Cane Creek township Cane township Catk township Clark township Delaware township Driggs township Logan township Mountain township Mountain township Petit Jean township River township River township Shoat Creek township Shoat Creek township Sugar Creek township Sugar Creek township Tisworth township Washburn township Washburn township	138 186 115 40 149 306 121 150 87 109	$\begin{array}{c} 8, 565\\ 8, 802\\ 4, 159\\ 22, 378\\ 12, 422\\ 17, 803\\ 16, 278\\ 16, 278\\ 11, 814\\ 11, 765\\ 5, 679\\ 11, 765\\ 5, 679\\ 11, 765\\ 3, 809\\ 11, 476\\ 8, 837\\ 3, 809\\ 11, 476\\ 8, 871\\ 6, 352\\ 15, 448\\ 21, 282\\ 9, 856\\ 14, 217\\ 5, 072\\ 11, 009\\ 15, 949\\ 15, 949\\ \end{array}$	$\begin{array}{c} 2, 205\\ 1, 512\\ 1, 029\\ 8, 186\\ 4, 709\\ 6, 112\\ 6, 340\\ 3, 854\\ 3, 656\\ 1, 325\\ 4, 055\\ 878\\ 3, 966\\ 1, 325\\ 4, 055\\ 8, 878\\ 3, 968\\ 3, 443\\ 3, 6968\\ 3, 443\\ 3, 682\\ 2, 228\\ 4, 182\\ 5, 067\\ 4, 226\\ 5, 067\\ 4, 226\\ 3, 192\\ 4, 105\\ \end{array}$	$\begin{array}{c} 135\\ 366\\ 130\\ 144\\ 592\\ 220\\ 182\\ 68\\ 11\\ 126\\ 57\\ 365\\ 365\\ 365\\ 190\\ 170\\ 484\\ 275\\ 59\\ 443\\ 59\\ 13\end{array}$	$\begin{array}{c} 658\\ 442\\ 442\\ 375\\ 1, 915\\ 385\\ 1, 126\\ 681\\ 1, 411\\ 235\\ 4411\\ 115\\ 203\\ 685\\ 2, 211\\ 192\\ 203\\ 685\\ 2, 211\\ 192\\ 203\\ 685\\ 2, 192\\ 1192\\ 427\\ 778\\ 189\\ 1, 574\\ \end{array}$	$1,564\\1,078\\3,810\\7,788\\1,021\\2,080\\642\\5,575\\5,575\\1,2058\\1,002\\2,183\\1,002\\2,183\\5,578\\5,578\\7,782\\2,246\\7,764\\1,075\\1,188\\1,2,270$	$\begin{array}{c} \mathbf{i}, 967\\ \mathbf{i}, 718\\ 643\\ 6, 6401\\ 6, 401\\ 3, 776\\ 1, 654\\ 2, 310\\ 1, 057\\ 2, 310\\ 2, 310\\ 2, 563\\ 2, 696\\ 2, 103\\ 3, 996\\ 1, 806\\ 2, 433\\ 3, 996\\ 1, 806\\ 2, 453\\ 3, 200\\ 3, 621\\ 3, $	$\begin{array}{c} 303\\ 305\\ 258\\ 1, 247\\ 450\\ 766\\ 1, 863\\ 1, 612\\ 1, 780\\ 323\\ 374\\ 1, 104\\ 757\\ 428\\ 398\\ 1, 636\\ 1, 676\\ 33\\ 1\\ 1\\ 120\\ 1, 788\\ \end{array}$	$\begin{matrix} 1,404\\ 3,157\\ 1,077\\ 1,566\\ 1,754\\ 1,586\\ 3,417\\ 1,388\\ 3,417\\ 1,366\\ 1,478\\ 3,417\\ 1,966\\ 1,478\\ 615\\ 460\\ 3,971\\ 1,834\\ 4,177\\$	$\begin{array}{c} 329\\ 97\\ 795\\ 283\\ 491\\ 793\\ 621\\ 103\\ 1,364\\ 185\\ 442\\ 107\\ 347\\ 862\\ 1,031\\ 1,031\\ 150\\ 777\\ 785\\ 522\\ 525\\ 522\\ 572\\ 10\\ 541\\ 1473 \end{array}$	$\begin{array}{c} 142,100\\ 88,282\\ 86,485\\ 731,765\\ 292,730\\ 412,300\\ 548,080\\ 248,080\\ 172,545\\ 234,140\\ 103,150\\ 313,030\\ 51,300\\ 287,105\\ 404,450\\ 325,698\\ 355,698\\ 968,405\\ 2254,140\\ 225,950\\ 254,140\\ 225,950\\ 243,550\\ 243,550\\ 226,420\\ \end{array}$	$\begin{array}{c} 38, 725\\ 36, 580\\ 17, 830\\ 1229, 295\\ 72, 785\\ 100, 760\\ 216, 925\\ 77, 120\\ 43, 785\\ 76, 200\\ 41, 080\\ 102, 675\\ 14, 950\\ 102, 675\\ 14, 950\\ 80, 208\\ 128, 640\\ 150, 135\\ 301, 725\\ 76, 075\\ 14, 705\\ 301, 725\\ 76, 075\\ 560, 625\\ 40, 500\\ 75, 550\\ 70, 305\\ \end{array}$	$\begin{array}{c} 23,095\\ 23,065\\ 24,065\\ 11,715\\ 138,690\\ 42,655\\ 66,606\\ 146,540\\ 50,800\\ 27,540\\ 67,205\\ 9,050\\ 83,325\\ 70,550\\ 99,440\\ 21,125\\ 78,835\\ 78,835\\ 78,835\\ 78,835\\ 228,080\\ 44,540\\ 45,560\\ 45,56$	6,800 4,985 2,843 40,201 13,820 23,645 40,507 13,804 40,507 13,804 40,505 14,805 11,955 14,805 11,955 14,805 11,955 14,805 12,533 14,530 26,756 9,725 14,825 10,285

NUMBER OF FARMS, FARM ACREAGE, AND SPECIFIED FARM VALUES, BY COUNTIES AND MINOR CIVIL DIVISIONS: 1930—Continued

		ATE 7	AND IN FAI	ems, api	11. 1, 193	0, CLASSIE	MED ACCO	RDING TO) USE IN 1	929	SPECIFIEI	D FARM VAL	UES, APRIL	1, 1930
COUNTY AND MISSOR CIVIL INTERSIN	Num- ber of farms April	All land		Trop land	1	P	asture lan	dl	Wood- land not used for	All other land in	Farm land and buildings	All farm buildings	Farmers' dwellings	Farm imple- ments and ma-
	1. 1930	in farms	Crops harvested		Idle or fallow	Plow- able (acres)	Wood- land (acres)	All other (acres)	pasture (acres)	farms (acres)	(dollars)	(dollars)	(dollars)	chinery (dollars)
		(ecres)	(4CTE8)	(acres)	(acres) 25, 449	(acres) 27, 891	81, 582	8, 581	37, 496	14, 182	15, 846, 057	3, 479, 014	2, 295, 765	1, 051, 204
Lanske County Butlet township	6, 199 178	821, 873 15, 675	178, 280 5, 125	9, 812 112	1.042	1. 598	2, 546	424	4,052	776	296, 200	133, 915	97, 600	22, 715
Carlisie township Cardine township	180 180 128	22,201	8, 605	183 163	4, 430	2,889 1,210	3, 211 814	256 308	1,885	742 206	761, 535 246, 905	166, 295 85, 200 116, 010	100, 560 60, 520	73,780
Cleveland township Crooked Creek township	102	9,921 7,947 9,603	2,798	17 254	689 475	1,443 310	782 947	217 165	774 219	327 58	317,250 482,270	86,615	82,050 68,835	26,040 22,215
Dortch township Eagle township	197	8,428 6, <i>0</i> 72	5, 112 2, 509	142 67	47 199	693 1,156	701 1,108	152 388	1,299 326	282 328	705,425 130,235	192, 310 46, 850	141,160 37,690	74, 175 19, 785
Fletcher township	105	5, 224	2, 739). Ji	403 499	80 630	923 829	21 49	912 301	115 184	161, 480 173, 330	24,060 74,450	14,810 57,350	9,755 21,145
Parlow township	100 111	5, 339 8, 348	3, 313	74	1,014	920	1,203	291 236	$1,113 \\ 1,162$	420 193	211, 950 167, 875	80, 600 59, 440	59, 800 46, 955	24,085 12,280
Gray township Oum Woods township	88 642	6, 315 20, 090	1, 833 18, 939	85 20	573 86	$529 \\ 259$	1,704 160	90	117	409	2,051,535 244,050	316, 880	242, 930	112,840
Hamilton tewnship Indian Bayon township	78 630	8, 835 21, 132	3,082 18,122	52 159	1,291	1, 339 184	933 671	42 39	1,908 223	188 1, 730	1,885,250	44,025 321,410	26, 250 120, 400	19,175 111,420
Isbell township Lafayette township	155	8, 148 8, 962	3, 909 8, 167	118 約5	427 64	320 18	1,403 317	13	1, 734 230	224 70	219, 995 500, 960	48, 950 95, 280	36, 400 77, 050	14, 180 38, 395
Loucke township. Magness township	296 127	27, 206 9, 125	11, 297 3, 059	338 68	6, 094 493	2, 898 835	1, 731 984	1,016 113	1,710 3,301	2, 212 272	959, 100 157, 920	278, 355 50, 300	171, 990 38, 430	102,285 13,402
Oak Greve township	【编辑】	10,469	3, 985	74	381	1,953	1,630 1,259	1,151	597 984	798 308	230, 360 1, 337, 663	97, 205 155, 754	71,150 118,690	24, 665 30, 124
Pettus township. Prairie township	3583 1611	15, 141 5, 312	12, 334 2, 028	34	67 318	1,301	545	372	602	112 427	155, 165	63, 550	43, 505 82, 185	16,307
Pulaski township Richwoods township	262 481	10, 275 16, 094	6, 054 11, 371	$\frac{208}{224}$	825 378	374 112	$204 \\ 2,275$	474 76	2,009 799	659	711, 380 883, 595	113,985 177,630	127, 380	25, 570 49, 413
Scott township Tottes township Walls township.	湖8 146	10, 734 9, 849	3, 368 3, 126	246 109	2, 203 526	2,319	787 332	1,005 364	555 2, 313	$251 \\ 1,169$	529,060 234,290	101, 980 78, 850	35,365 54,815	43,460 17,825
Walls township Ward township	187 132	5, 354 9, 833	4, 291 4, 543	$\frac{337}{215}$	271	93 824	387 850	27 830	130 2,020	89 280	240, 695 269, 735	49,200 85,915	41,160 56,275	20, 248 8, 305
Williams township York township	241 171	8, 977 12, 198	8, 861 3, 955	46 39	$1,064 \\ 1,099$	182 1,317	256 2, 040	40 419	1, 051 2, 777	777 520	632, 700 448, 149	176, 725 151, 275	84, 575 99, 885	55, 980 23, 565
Madison County	8, 484	322, 726	69, 178	1, 471	18, 009	21, 482	44, 690	25, 619	120, 202	81, 377	4, 877, 474	1, 138, 580	696, 302	260, 373
Alabam township Baldwin township	126 29	15, 646 3, 796	8, 515 404	83 54	1, 000 195	1, 779 70	1, 050 156	444 190	7, 417 2, 563	358 164	244, 235 29, 850	54, 535 7, 320	83, 410	18, 736
Then I manual tenan reside to a	62	8, 448 6, 554	799	3	365	143	736	530	5, 573	308	54,250	11, 315	4,625	1, 337 2, 398
Bohaman township Boston township Bowen township	64 60	9.609	1, 251 848	8	443 647	855 534	672 565	1, 681 704	1, 372 110	272 6, 193	69, 210 69, 650	18, 155 25, 325	10,632 14,600	4, 093 4, 105
Cathorna town Donato	97 191	15, 362 27, 166	2, 580 4, 520	75 58	1,290 1,100	962 3, 223	2, 953 4, 060	1, 156 681	5, 660 12, 399	686 1, 123	203, 395 416, 250	32, 955 101, 390	19, 560 58, 375	7, 540 26, 619
Goodwill township Hilburn township Independence township	81 57	4, 278 6, 129	509 868	71	$162 \\ 225$	172 109	145 413	104 308	3, 091 3, 954	95 241	24, 725 95, 225	6, 740 22, 950	3, 630 13, 840	1,725 3,644
才發展地發展 化环境 经动力计算)	4前 126	6, 676 12, 216 7, 661	799 2, 460	25 54	277 631	245 301	212 1,658	319 1,315	3, 028 5, 360	180 437	• 42, 450 124, 978	16, 475 33, 490	10, 595 20, 785	2,670 9,419
Kentucky township Kings River township	76 176	22. 427	843 5, 990	35 113	700 894	469 1,001	751 2,690	535 655	8, 116 1, 759	546 10, 315	70, 360 374, 205	25, 925 79, 835	17,700	3, 240
Lamar township	142	17, 716	4, 319 876	56 53	1, 511 412	841 158	2, 426 747	3, 162 195	4,827	574 270	412, 560	97,860	46, 845 58, 340	25, 300 27, 602
Marbie township. Mill Creek township	772 946	10, 279 11, 553	2, 275 1, 598	13	826	931	1,065	178	4, 656 4, 731	260	92, 785 173, 600	20, 310 36, 605	12, 100 22, 605	3, 991 7, 450
Mulberry township Piney township.	23	2, 984 7, 883	396	94 14	1617 90	190 87	475 188	451 235	7, 729 1, 684	489 180	119, 250 21, 850	36, 165 7, 025	26,095 3,865	7,339
Propries to be we man to	44 229	27. 469	1, 068 8, 116	3 41	263 956	879 2, 822	1, 769 7, 441	4,022	3, 788 2, 681	113 1,420	82, 575 625, 500	20,000 164,500	11, 260 95, 410	4, 610 32, 464
Purdy township Richland township	48 121	5, 699 14, 578	1, 465 2, 778	170 15	395 851	252 172	548 2, 307	182 2, 643	71 5, 104	2, 613 708	85, 725 190, 370	21,850	14,455 25,805	5, 990 10, 627
Union township Valley township	26 165	4, 456 7, 999	725 1, 467		256 474	137 528	342 1, 384	533 30	2, 246 3, 879	217	- 32, 550	40, 570 7, 330	4,020	1, 625
Venus township War Ragie township	51 253	7, 875 27, 989	924 5, 097	36 206	351 2, 725	160 2, 546	802 5, 217	333	5, 125	214 144	135, 050 51, 465	45, 820 15, 455	31, 275 8, 380	5, 715 2, 955
Wharton Creek township	79	11, 739 12, 336	2, 287 1, 507	10	507	887	3, 041	2, 508 867	7, 501 3, 555	2, 189 585	606, 910 116, 591	126, 700 26, 875	85,050 16,655	26, 505 5, 362
Marian County		186, 675	36, 559	85 (942)	467 8, 490	1, 042 24, 042	41, 053	1, 658 7, 991	7, 223	477	111, 910	35, 045	19, 320	5, 730
Bearden township	24	2, 145	562	9	208	129	129		18, 871	28,727	8, 051, 777	967, 296	618, 889	183, 763
Big Creek township Big Springs township	14 47	2, 324 6, 856	877 1, 171	4 20	161 307	30 1, 208	145	87 7	69 418	952 1, 182	34, 250 37, 450	10, 475 5, 350	6, 550 2, 910	2, 100 2, 500 10, 950
Blythe township Buffalo township	112 17	6, 856 13, 227 1, 592	3, 558 398	4	657	1, 305	1, 598 7, 244	651 275	1,630 129	271 55	100, 100 198, 825	5, 350 44, 250 98, 600	2, 910 27, 920 69, 175	10,950 12,950
Cedar Creek township Creekett township	44 22	5, 740	1, 385	27	40 245	26 449	156 1, 753	425	62	390 1,908	52, 400 93, 600	8,900 13,550	5,055	2,905
Creaked Creek township De Sote township	49	3, 426 5, 802	663 1, 251	- 30. (192 288	278 276	769	387 96	116	994 111	52, 200 100, 300	14,550	9,825 7,575	4, 795 2, 400
Dodd City sourcedain	34 18	4, 308) 2, 524	874 337	10 21	$163 \\ 162$	272 107	808 585	622 220	2, 181 237 410	1,814	64,900	20, 380 18, 695	12, 175 11, 915	4, 305 6, 070
Franklin township. Hampton township. Independence township	45 86	4, 822 9, 813	1, 234 2, 674	100	159 630	500 2, 570	376	149	94	682 2,310	40, 425 93, 700	14, 896 23, 025 59, 550	9, 199 13, 675	2, 426 2, 965
小学校的复数形式,不能把你们在我们的你的问题。 1	555 718	8, 504 6, 345	1, 250 1, 797	55	327 552	2, 152	1, 878 749	570 346	1, 643 2, 551	440	155, 050 91, 625	28,900 1	37, 100 18, 015	8, 295 5, 675
Jefferson township	14 63	555 8,347	256 1, 958	18	53	201	3, 765	20	21	10 187	111,000 26,100	50, 825 9, 650	36, 450 3, 200	8, 300 1, 445
Keeves township Keeter township Liberty township North Fork township	20) 102	2, 294 3, 482	534 771	2	124 118	1, 543 273	4, 472 264	120 109	75 15	55 1,980	163 000	68, 100	51. 700 L	8,040
Liberty township	48 107	4, 083	787	33	128 515	247 985	727 310	75		1,609 197	65, 450 82, 400 49, 075 177, 850	20, 450 12, 750	10, 600 7, 800	2, 137 4, 230
Prairie township	124	12, 132 13, 565 7, 727	2, 298 2, 941	11 71 75	439	1, 280 4, 136	2, 286 3, 108	369	1, 213	5,095 1	49, 075 177, 850	18, 750 37, 025	11, 450 23, 325 40, 875	3, 975 11, 120
SAMATAN TANK TANAN TANÀNA	84 38	4,606	1, 407 868	3]	133 407	1, 164	913	886 204 453	1, 758 825	2,015 3,006	135, 500	69, 985	40, 875 25, 660	18, 170 3, 190
Onion township Water Creek township	81 44	10, 084 6, 929	2, 795 1, 559	314 122	465 266	1, 489 1, 507	2, 026 2, 276 739	952	24 725	164 1, 068	92, 050 292, 700 96, 900	48, 450 48, 600 81, 950	35, 930 49, 990	5, 045 19, 335
White River township	调。	12, 241	3, 724		601	1, 314	2, 341	773 695	1, 372 2, 999	591 567	96, 900 412, 250	35, 500	24, 935	9. 535
									,		*14, 20U	104, 140	65, 885	20, 905

00, 880

NUMBER OF FARMS, FARM ACREAGE, AND SPECIFIED FARM VALUES, BY COUNTIES AND MINOR CIVIL DIVISIONS: 1930—Continued

		ALL L	AND IN FAI	RMS, APR	ull 1, 1930	, CLASSIFI	ED ACCOR	RDING TO) USE IN 1	929	SPECIFIEI) FARM VAL	.UES, AFRIL	1, 1930
COUNTY AND MINOR CIVIL	Num- ber of farms		I.	rop land	······		sture lan							Farm
DIVISION	April 1, 1930	All land in farms	Crops harvested	Crop failure	Idle or fallow	Plow- able	Wood- land	All other	Wood- land not used for pasture	All other land in farms	Farm land and buildings	All farm buildings	Farmers' dwellings	imple- ments and ma- chinery
		(acres)	(acres)	(acres)	(acres)	(acres)	(астев)	(acres)	(acres)	acres)	(dollars)	(dollars)	(dollars)	(dollars)
Miller County		180, 508	88, 970	3, 750	11, 419	9, 439	20, 796	3,799	33, 678	8,657	7, 943, 930	1, 965, 170	1,453,090	603, 050
Beech township Cloveland township Cut_Off township Days Creek township Garland township Homan township Lost Prairie township Rad River township Sulphur township	409 155 383 80 607 311 575 284 752	$\begin{array}{c} 25,977\\ 11,804\\ 13,594\\ 5,582\\ 32,020\\ 12,079\\ 17,241\\ 12,037\\ 50,084 \end{array}$	12,5363,5589,0341,92613,5109,27113,4927,37418,269	80 92 402 25 628 426 1,238 465 394	$1, 673 \\ 1, 267 \\ 284 \\ 447 \\ 2, 028 \\ 537 \\ 90 \\ 268 \\ 4, 825 \\ 1, 673 \\$	1, 320 703 249 203 2, 877 458 203 59 3, 367	845 945 1, 646 533 4, 566 775 810 2, 434 8, 242	688 246 119 329 1,349 293 60 715	6, 914 4, 830 984 1, 975 5, 173 192 1, 405 303 11, 902	1,921 253 876 144 1,889 127 3 1,074 2,370	$\begin{array}{c} 672, 165\\ 237, 190\\ 859, 835\\ 128, 740\\ 1, 263, 265\\ 637, 170\\ 861, 765\\ 905, 320\\ 1, 678, 480\end{array}$	224, 500 68, 485 124, 475 565, 455 137, 250 116, 610 113, 640 567, 485	175, 160 53, 465 101, 200 34, 840 101, 645 82, 175 85, 875 401, 110	$\begin{array}{c} 27,306\\ 23,352\\ 37,896\\ 15,890\\ 117,914\\ 48,570\\ 50,650\\ 50,775\\ 224,697\end{array}$
Mississippi County	10, 588	335, 034	287, 342	10, 273	9, 397	3, 887	5, 848	548	9, 485	8, 254	32, 526, 116	5, 409, 315	3, 608, 420	1, 340, 028
Big Lake township Bowen township Canadian township Carson Lake township Chickasawba township Chickasawba township Chickasawba township Chickasawba township Chickasawba township Golden Lake township Haif Moon Lake township Haif Moon Lake township Hickman township Hickman township Neal township Pecan township Scott township Swayne township Troy township Whitton township	461 253 369 288 520 475 262 213 649 553 428 303 861 857 165 780 166 303 8602	$\begin{array}{c} 19, 307\\ 7, 533\\ 8, 671\\ 7, 7471\\ 18, 410\\ 140, 049\\ 12, 046\\ 16, 851\\ 12, 534\\ 7, 321\\ 13, 082\\ 12, 157\\ 13, 082\\ 12, 157\\ 32, 009\\ 7, 575\\ 32, 009\\ 7, 575\\ 225, 537\\ 4, 455\\ 12, 434\\ 13, 935\\ \end{array}$	$\begin{array}{c} 16,761\\ 7,012\\ 7,762\\ 6,328\\ 17,778\\ 37,313\\ 11,321\\ 11,768\\ 9,008\\ 6,647\\ 15,604\\ 12,403\\ 10,573\\ 9,907\\ 26,615\\ 27,885\\ 5,900\\ 21,069\\ 4,320\\ 9,218\\ 12,170\\ \end{array}$	175 199 234 45 219 49 2,006 563 445 563 445 26 295 2,321 173 91,254 60 604 109	$\begin{array}{c} 236\\ 9.8\\ 170\\ 163\\ 3.5\\ 463\\ 105\\ 1.872\\ 1,412\\ 561\\ 2255\\ 744\\ 2,161\\ 621\\ 162\\ 162\\ 50\\ 50\\ 88\\ 380\\ 380\\ \end{array}$	313 88 49 22 700 739 221 331 331 135 105 225 32 42 42 635 625 226 42 206 3 855 625 226 42 206 42 206 42 206 42 206 42 206 42 206 42 206 43 206 49 207 200 200 200 200 200 200 200 200 200	$\begin{array}{c} 394\\ 22\\ 53\\ 2\\ 140\\ 376\\ 40\\ 395\\ 395\\ 395\\ 391\\ 556\\ 91\\ 984\\ 22\\ 59\\ 478\\ 478\\ \end{array}$	95 45 12 11 2 137 103 49 40 6	407 9 190 267 348 40 334 40 334 200 16 67 702 824 665 704 1,064 110 1,402 1,976 63	926 110 178 4 75 523 229 131 6 6 229 131 6 3 55 9 59 8 318 646 646 493 1,308 8 1,218 364 687	$\begin{array}{c} 1,914,707\\ 669,850\\ 986,090\\ 740,910\\ 1,821,000\\ 4,770,435\\ 1,275,332\\ 776,320\\ 2,076,560\\ 1,155,865\\ 1,270,400\\ 849,280\\ 3,164,400\\ 3,375,273\\ 679,875\\ 679,875\\ 8590,120\\ \end{array}$	$\begin{array}{c} 286, 925\\ 121, 900\\ 150, 945\\ 116, 620\\ 296, 280\\ 741, 145\\ 267, 970\\ 267, 242\\ 174, 396\\ 115, 415\\ 195, 425\\ 145, 455\\ 195, 425\\ 145, 405\\ 532, 040\\ 533, 405\\ 108, 625\\$	$\begin{array}{c} 182, 900\\ 84, 250\\ 103, 970\\ 77, 445\\ 185, 620\\ 530, 815\\ 197, 465\\ 182, 190\\ 104, 425\\ 79, 745\\ 201, 625\\ 123, 190\\ 160, 075\\ 80, 495\\ 360, 366\\ 440, 005\\ 364, 055\\ 60, 240\\ 051, 184\\ 106, 980\\ \end{array}$	$\begin{array}{c} 129,877\\ 229,776\\ 33,845\\ 54,537\\ 54,980\\ 41,085\\ 24,41,085\\ 24,41,085\\ 24,416\\ 52,639\\ 21,080\\ 78,921\\ 10,676\\ 95,375\\ 44,140\\ 56,989\\ 153,584\\ 32,200\\ 122,195\\ 26,495\\ 63,347\\ 50,880\\ \end{array}$
Monroe County	3, 415	153, 166	90, 264	5, 419	7, 761	5, 059	15, 500	2, 015	22, 818	4, 330	6, 766, 380	1, 579, 418	1, 140, 405	451, 646
Brinkley township Brown township Cache township Cleburne township Cypress Ridge township Dixon township Dixon township Greenfield township Hindman township Jackson township Montgomery township Pine Ridge township Raymond township Raymond township Roc Roc township Smalley township	286 31 306 178 207 168 504 115 211 262 160 159 184 116 268 268 70 42	$\begin{array}{c} 15,669\\ 2,008\\ 14,261\\ 9,569\\ 11,587\\ 6,241\\ 19,479\\ 4,414\\ 9,258\\ 7,697\\ 8,032\\ 10,025\\ 8,046\\ 4,980\\ 11,280\\ 6,969\\ 2,145\\ \end{array}$	$\begin{array}{c} 7,707\\ 1,100\\ 10,187\\ 4,116\\ 5,875\\ 3,920\\ 13,592\\ 2,338\\ 4,897\\ 5,427\\ 5,495\\ 2,622\\ 2,622\\ 2,495\\ 3,399\\ 1,264 \end{array}$	678 25 344 301 195 299 886 870 188 956 116 60 418 155 41	1, 304 1, 304 151 024 491 357 825 533 20 248 987 624 64 246 41 735	$\begin{array}{c} 766\\ 57\\ 225\\ 221\\ 658\\ 116\\ 417\\ 103\\ 245\\ 25\\ 464\\ 81\\ 328\\ 35\\ 313\\ 917\\ 88\end{array}$	$\begin{matrix} 1,088\\621\\1,136\\2,400\\880\\579\\2,629\\266\\1,583\\485\\627\\577\\234\\812\\717\\854\\12\end{matrix}$	20 707 138 64 20 10 82 9 60 312 54 337 91 10 	3, 954 645 1, 789 3, 356 635 1, 021 849 2, 241 551 2, 157 3, 016 705 1, 014 173 592 120	64 54 393 113 138 309 99 95 203 203 25 330 360 767 94 459 317 419	$\begin{array}{c} 620,760\\ 68,350\\ 970,825\\ 284,884\\ 400,309\\ 175,351\\ 1,162,452\\ 116,585\\ 323,665\\ 321,346\\ 320,194\\ 392,535\\ 310,950\\ 143,045\\ 812,560\\ 267,920\\ 84,660\\ \end{array}$	$\begin{array}{c} 230, 250\\ 20, 956\\ 134, 280\\ 55, 825\\ 167, 450\\ 50, 375\\ 224, 455\\ 38, 170\\ 76, 900\\ 55, 695\\ 84, 565\\ 56, 020\\ 108, 380\\ 225, 140\\ 204, 133\\ 68, 195\\ 14, 635\\ \end{array}$	$\begin{array}{c} 154,225\\12,540\\110,715\\34,600\\79,700\\45,950\\45,950\\45,340\\54,340\\$	$\begin{array}{c} 56,336\\ 6,258\\ 52,721\\ 28,727\\ 16,810\\ 14,045\\ 71,680\\ 7,493\\ 29,441\\ 10,947\\ 23,086\\ 29,846\\ 14,16\\ 6,480\\ 43,675\\ 26,647\\ 5,270\\ \end{array}$
Montgomery County	1, 479	131, 611	38, 040	2, 466	8, 962	6, 377	13, 417	4, 049	50, 444	7, 856	2, 331, 732	706, 161	445, 227	181, 853
Big Fork township. Caddo township. Caney township. Geneter township. Geneter township. Gagton township. Hazel township. Lawrence township. Lawrence township. Missouri township. Missouri township. Outchita township. Polk township. Polk township. Bouth fork township. South Fork township. South Fork township. South Fork township. South Fork township. South Fork township. South township. South township. South township. South township. South township. South township. South township. South township.	$\begin{array}{c} 56\\ 61\\ 102\\ 55\\ 47\\ 163\\ 18\\ 21\\ 68\\ 93\\ 90\\ 10\\ 93\\ 60\\ 109\\ 80\\ 04\\ 155\\ 75\\ 115\\ 80\\ 66\\ 75\\ 113\\ 82\\ 44\\ 44\\ \end{array}$	$\begin{array}{c} 4,773\\ 4,941\\ 8,370\\ 6,538\\ 3,600\\ 14,303\\ 2,395\\ 2,414\\ 6,434\\ 6,040\\ 7,551\\ 1,967\\ 7,222\\ 5,472\\ 1,967\\ 7,222\\ 5,472\\ 3,094\\ 6,403\\ 7,789\\ 8,212\\ 7,235\\ 2,764\end{array}$	$\begin{array}{c} 1,274\\ 1,530\\ 2,673\\ 1,633\\ 1,582\\ 3,973\\ 3,973\\ 3,973\\ 4,75\\ 2,044\\ 2,356\\ 1,064\\ 1,064\\ 1,529\\ 2,807\\ 1,581\\ 4,773\\ 1,581\\ 4,773\\ 1,581\\ 1,22\\ 775\\ 1,523\\ 2,396\\ 1,367\\ 1,658\\ 2,396\\ 1,367\\ 1,658\\ 1,367\\ 1,658\\ 1,367\\ 1,658\\ 1,367\\ 1,658\\ 1,367\\ 1,658\\ 1,367\\ 1,658\\ 1,367\\ 1,658\\ 1,367\\ 1,658\\ 1,367\\ 1,658\\ 1,367\\ 1,658\\ 1,367\\ 1,658\\ 1,367\\ 1,658\\ 1,367\\ 1,658\\ 1,367\\ 1,658\\ 1,367\\ 1,658\\ 1,367\\ 1,658\\ 1,367\\ 1,658\\ 1,367\\ 1,658\\ 1,367\\ 1,658\\ 1,367\\ 1,558\\ 1,367\\ 1,658\\ 1,367\\ 1,658\\ 1,367\\ 1,658\\ 1,367\\ 1,558\\ 1,367\\ 1,558\\ 1,367\\ 1,558\\ 1,367\\ 1,558\\ 1,367\\ 1,558\\ 1,367\\ 1,558\\ 1,367\\ 1,558\\ 1,367\\ 1,558\\ 1,367\\ 1,558\\ 1,367\\ 1,558\\ 1,367\\ 1,558\\ 1,367\\ 1,558\\ 1,367\\ 1,558\\ 1,367\\ 1,558\\ 1,367\\ 1,558\\ 1,367\\ 1,558\\$	47 242 234 107 6 285 46 30 102 100 25 20 20 20 20 20 24 34 216 34 83 87	$\begin{array}{c} 342\\ 581\\ 1,064\\ 457\\ 159\\ 879\\ 117\\ 273\\ 152\\ 288\\ 424\\ 56\\ 120\\ 308\\ 968\\ 96\\ 201\\ 379\\ 332\\ 661\\ 598\\ 423\\ \end{array}$	$108 \\ 531 \\ 203 \\ 407 \\ 116 \\ 350 \\ 350 \\ 31 \\ 215 \\ 381 \\ 218 \\ 1, 590 \\ 84 \\ 90 \\ 340 \\ 25 \\ 69 \\ 340 \\ 25 \\ 69 \\ 340 \\ 473 \\ 360 \\ 473 \\ 360 \\ 207 \\ 100 \\ 10$	$\begin{array}{c} 164\\ 189\\ 485\\ 327\\ 1, 434\\ 486\\ 277\\ 449\\ 455\\ 515\\ 515\\ 515\\ 515\\ 515\\ 515\\ 515$	68 64 688 290 118 16 471 311 140 30 175 46 467 	$\begin{array}{c} 2,422\\ 1,459\\ 2,559\\ 1,933\\ 1,146\\ 7,046\\ 836\\ 1,956\\ 2,744\\ 2,553\\ 3,526\\ 1,140\\ 2,276\\ 1,956\\ 2,764\\ 2,653\\ 3,526\\ 3,563\\ 2,771\\ 1,607\\ 2,563\\ 3,563\\ 2,771\\ 3,563\\ 3,563\\ 2,573\\ 3,563\\ 3,563\\ 2,563\\ 3,563\\ 2,563\\ 3,56$	$\begin{array}{c} 198\\ 363\\ 364\\ 1, 171\\ 152\\ 282\\ 39\\ 102\\ 142\\ 316\\ 391\\ 536\\ 654\\ 182\\ 233\\ 123\\ 123\\ 123\\ 123\\ 123\\ 855\\ \end{array}$	$\begin{array}{c} 79, 125\\ 71, 450\\ 107, 540\\ 183, 065\\ 205, 975\\ 205, 975\\ 205, 975\\ 207, 600\\ 33, 560\\ 106, 190\\ 97, 575\\ 102, 400\\ 20, 743\\ 134, 710\\ 247, 535\\ 10, 770\\ 44, 800\\ 93, 500\\ 175, 288\\ 172, 605\\ 112, 245\\ 44, 575\\ \end{array}$	$\begin{array}{c} 18, 350\\ 26, 925\\ 32, 995\\ 27, 200\\ 17, 100\\ 66, 390\\ 26, 800\\ 26, 800\\ 26, 800\\ 26, 800\\ 26, 800\\ 26, 800\\ 21, 550\\ 53, 795\\ 8, 929\\ 36, 050\\ 11, 575\\ 18, 850\\ 31, 600\\ 11, 575\\ 18, 285\\ 54, 765\\ 37, 575\\ 65, 500\\ 22, 495\\ \end{array}$	$\begin{array}{c} 12,365\\ 13,190\\ 22,520\\ 17,300\\ 9,731\\ 45,730\\ 6,300\\ 17,700\\ 13,820\\ 30,515\\ 8,750\\ 23,775\\ 51,600\\ 2,000\\ 6,175\\ 10,455\\ 10,455\\ 36,690\\ 23,930\\ 37,450\\ 14,956\\ 14,956\end{array}$	$\begin{array}{c} 9,280\\ 9,140\\ 8,070\\ 14,355\\ 2,490\\ 1,600\\ 6,463\\ 12,835\\ 4,567\\ 1,555\\ 13,369\\ 11,809\\ 11,809\\ 20,420\\ 20,420\\ 3,505\\ 3,560\\ 21,610\\ 14,930\\ 4,260\\ 2,960\\ 1,2,960\\ 1,2,960\\ 1,2,960\\ 1,1,2,1,2,1,2,1,2,1,2,1,2,1,2,1,2,1,2,1$
Nevada County	3, 313	248, 785	94, 329	2, 404	18, 682	12, 444	39, 621	12, 010	57, 177	12, 118	5, 403, 794	1, 580, 794	1, 191, 961	379, 693
Alabama township Albany township Boughton township Caney township Emmet township Georgia township Jackson township Leake township Missouri township Parker township Redland township Taylor township Union township	361 378 209 172 145 138 172 140 438 379 225 397 159	$\begin{array}{c} 17,087\\ 26,112\\ 14,679\\ 16,264\\ 9,587\\ 13,686\\ 17,142\\ 9,936\\ 35,729\\ 22,370\\ 20,751\\ 25,965\\ 19,477\end{array}$	$\begin{array}{c} 7,671\\ 9,700\\ 7,063\\ 6,298\\ 3,812\\ 3,778\\ 4,314\\ 4,069\\ 12,022\\ 10,774\\ 6,671\\ 11,662\\ 6,495\end{array}$	$\begin{array}{c} 172\\ 87\\ 239\\ 134\\ 226\\ 270\\ 621\\ 74\\ 297\\ 11\\ 145\\ 87\\ 41\end{array}$	$\begin{array}{c} 2, 495\\ 2, 199\\ 406\\ 686\\ 716\\ 1, 424\\ 1, 919\\ 398\\ 2, 721\\ 1, 115\\ 1, 396\\ 1, 212\\ 1, 995 \end{array}$	$\begin{array}{c} 418\\ 096\\ 1,416\\ 1,393\\ 557\\ 287\\ 1,409\\ 270\\ 2,760\\ 579\\ 835\\ 542\\ 1,222\\ \end{array}$	$\begin{array}{c} 1,910\\ 2,804\\ 2,443\\ 861\\ 2,016\\ 2,296\\ 1,480\\ 2,614\\ 11,348\\ 3,558\\ 4,279\\ 2,421\\ 1,591\\ \end{array}$	$\begin{array}{c} 619\\ 3,567\\ 306\\ 1,493\\ 227\\ 1,018\\ 170\\ 581\\ 1,102\\ 1,898\\ 187\\ 672\\ 170\\ \end{array}$	$\begin{array}{c} 2, 468\\ 5, 928\\ 2, 424\\ 4, 253\\ 1, 623\\ 4, 091\\ 6, 659\\ 1, 549\\ 4, 399\\ 3, 611\\ 6, 593\\ 8, 331\\ 5, 248\end{array}$	$\begin{array}{c} 1,334\\ 1,131\\ 382\\ 1,146\\ 410\\ 522\\ 510\\ 381\\ 1,080\\ 824\\ 645\\ 1,038\\ 2,715\\ \end{array}$	$\begin{array}{c} 323, 435\\ 499, 819\\ 277, 420\\ 311, 450\\ 228, 900\\ 226, 900\\ 226, 500\\ 109, 435\\ 1, 242, 585\\ 424, 540\\ 406, 940\\ 603, 145\\ 307, 165\\ \end{array}$	$\begin{array}{c} 126, 225\\ 158, 059\\ 80, 680\\ 102, 905\\ 55, 550\\ 69, 800\\ 35, 695\\ 308, 020\\ 144, 260\\ 125, 485\\ 202, 690\\ 85, 275 \end{array}$	$\begin{array}{c} 106, 040\\ 106, 812\\ 67, 765\\ 84, 840\\ 41, 210\\ 61, 975\\ 25, 912\\ 230, 140\\ 106, 065\\ 89, 327\\ 151, 350\\ 64, 430\\ \end{array}$	$\begin{array}{c} 32,783\\ 19,614\\ 21,277\\ 25,502\\ 13,140\\ 31,040\\ 11,589\\ 6,905\\ 50,158\\ 60,898\\ 28,200\\ 54,302\\ 18,235\\ \end{array}$

NUMBER OF FARMS, FARM ACREAGE, AND SPECIFIED FARM VALUES, BY COUNTIES AND MINOR CIVIL DIVISIONS: 1930—Continued

		ALL 1	AND IN F				FIED ACC	ORDING T	TO USE IN	1929	SPECIFII	ED FARM VA	LUES, APRIL	1, 1930
COUNTY AND MINOR CIVIL	N uni- ber of farms	1 	aan ahayaa ah aa ah ma	Стор Ізля	و مع الله المراجع مع ويون المقام الم	i	'asture la	مروم المرجم	Wood-	All	Farm land	4 11 60000		Farm imple-
Division	A pril 1, 1930	Ali land in farms	Crops harveste	Crop d failure	ldle or fallow	Piow- able	Wood- Iand	All other	land not used for pasture	land in	and buildings	All farm buildings	farmers' dwellings	
		(acres)	(sctes)	(0.5768)	(acres)	(ucres)	(acres)	- Cardina and 199	(acres)	(acres)	(dollars)	(dollars)	(dollars)	(dollars)
Newton County Big Creek township	1, 864 131	190, 919 12, 468	58, 110		9,859 158	12, 514	19,633		87,849	19,429	2, 529, 813		477,462	155, 187
Beston township. Grant township. Grove township. Husty forvachip. Hinkorg forve township. Hadson township. Jones township. Jones township. Jones township. Lingsha township. Lingsha township.	80 50 61 47 52 61 135 87 87 84 86	7,802 6,610 10,967 7,609 4,708 5,130 14,154 7,305 3,152 7,984 2,290 5,172	2, 781 927 1, 679 2, 327 1, 110 719 1, 325 2, 236 1, 365 563 725 466 702	38 98 70 147 22 101 7 5 5 5 5	690 390 319 285 745 224 689 345 253 806 253 253	208 208 2, 242 436 306 1.56 808 216 350 400 68 1.50	192 570 2, 898 276 305 157 1, 149 241 371 557 93 109	300 107 240 149 181 24 213 26 255 34 108	1, 653 4, 055 2, 729	3,772 104 114 82 611 2,778 186 383 337 233 100 80		20, 435 81, 400 20, 270 16, 850 20, 190 74, 370 31, 690 13, 350	$\begin{array}{c} 11,850\\ 11,905\\ 45,615\\ 12,095\\ 11,225\\ 12,600\\ 46,640\\ 22,030\\ 9,150\\ 10,780\\ 9,490\\ 8,570\\ \end{array}$	5, 175 6, 257 12, 63 3, 576 2, 335 4, 925 3, 085 2, 926 3, 180 1, 070
Marble City township. Mill Creek bownship. New Hope township. New Hope township. Plannies township. Plannies township. Praint township. Praint township. Praint township. Van Burea township. Van Burea township. Wainut township.	38 29 49 36 45 83 126 38 126 38 42 81	4,109 3,937 3,937 3,206 5,811 10,927 3,856 10,927 3,852 4,945 5,945 5,945 5,945 5,945 5,945 5,945 5,945 5,945 5,945	710 527 1. 053 804 1. 052 1. 359 1. 359 1. 554 1. 715 1. 673 1. 564 1. 1. 354 1. 1. 354 1. 250	2 53 15 7 3 98 91 40 101 25 77 36	$\begin{array}{c} 491\\ 589\\ 122\\ 287\\ 127\\ 512\\ 73\\ 297\\ 242\\ 124\\ 131\\ 281\\ 374\\ 486\\ 320\\ \end{array}$	255 201 187 110 252 488 1, 247 457 214 472 440 529 638 200 640	345 163 167 100 1, 969 141 1, 448 617 670 964 449 2, 315 1, 370 389 724		2, 214 2, 371 135 1, 729 1, 021 3, 662 3, 582 6, 309 1, 099 2, 378 4, 133 1, 820 3, 850 4, 133 1, 820 3, 850 5, 845	83 53 1, 660 63 1, 191 345 1, 729 746 104 234 240 136 2, 908 563	72, 300 41, 650 41, 650 65, 335 133, 870 153, 780 43, 950 72, 275 81, 675 102, 980 137, 830 02, 450 126, 009	20, 425 11, 375 11, 375 12, 975 13, 500 25, 155 42, 247 36, 515 15, 660 20, 150 35, 800 21, 380 42, 550 17, 500	11, 265 7, 425 7, 425 7, 255 7, 239 7, 520 17, 074 17, 074 19, 097 22, 415 10, 400 19, 095 23, 270 13, 060 19, 600 10, 345 28, 115	2,072 4,830 3,200 2,290 4,413 2,016 5,911 5,423 13,946 4,835 3,201 8,807 3,794 8,425 3,130
Ouachita Coenty	2, 322	188, 256	59, 300	2, 050	12, 691	7, 225	13, 817	4, 881	60, 626	22, 966	4, 863, 385	1, 626, 308	1, 165, 750	8, 400 3 <i>55</i> , 028
Behastian township Bragi township Bragi township Bragi Creek township Cleveland township Cleveland township Eccer Fakre township Eccer Fakre township Prece township Lubayette township Lubayette township Lubayette township Bed Hill township Eccer Hill township Smackover township Smackover township Valley township Valley township	124 67 95 94 60 103 113 154 179 165 167 195 278 140 132 99	$\begin{array}{c} 11, 641\\ 5, 221\\ 8, 667\\ 11, 858\\ 6, 613\\ 4, 042\\ 4, 752\\ 6, 621\\ 13, 722\\ 16, 561\\ 13, 722\\ 16, 569\\ 14, 999\\ 21, 448\\ 4, 564\\ 18, 136\\ 6, 559\\ 8, 598\\ 7, 375\\ \end{array}$	2, 805 2, 160 2, 739 2, 739 1, 883 1, 486 4, 410 4, 787 4, 207 5, 684 872 7, 506 7, 507 5, 874 8, 277 3, 872 8, 278 8, 20	34	725 142 235 1,588 408 140 1,10 1,171 1,255 208 1,542 1,447 1,447 2,134 208 2,134 2,427 209 304	184 138 112 546 138 139 310 197 1,055 830 992 551 21 21 720 149 208 873	1, 115 228 853 176 450 924 714 990 368 854 721 1, 178 1, 168 613 1, 216 601	74 47 79 81 12 55 253 201 176 618 618 110 1,514 249	$\begin{array}{c} 5, 640\\ 2, 212\\ 4, 096\\ 5, 407\\ 2, 311\\ 1, 408\\ 6, 18\\ 6, 284\\ 7, 319\\ 6, 18\\ 8, 625\\ 5, 265\\ 5, 265\\ 5, 265\\ 1, 877\\ 4, 264\\ 1, 968\\ 3, 589\\ 4, 106\\ \end{array}$	788 223 187 925 330 107 594 526 502 707 707 4,495 4,684 6,921 303 703 232 229 550	$\begin{array}{c} 170, 040\\ 200, 710\\ 187, 980\\ 211, 060\\ 183, 488\\ 138, 795\\ 449, 825\\ 224, 000\\ 277, 930\\ 430, 211\\ 176, 497\\ 312, 325\\ 467, 700\\ 58, 364\\ 4539, 230\\ 411, 100\\ 324, 250\\ 169, 880\\ \end{array}$	34, 965 52, 725 37, 475 62, 830 51, 658 35, 650 196, 920 107, 100 81, 472 152, 440 56, 400 73, 755 155, 965 18, 310 177, 875 207, 175 74, 483 55, 110	24, 538 20, 290 23, 375 47, 110 34, 555 26, 425 133, 600 60, 284 110, 960 37, 880 64, 070 108, 625 10, 856 181, 445 161, 225 51, 392 44, 320	10, 664 12, 635 12, 973 16, 300 15, 510 10, 175 27, 957 27, 957 27, 957 27, 957 27, 957 27, 957 27, 957 27, 957 27, 957 27, 957 22, 855
Perry County	1, 218	87, 281	82, 758	2, 045	4, 506	7, 294	12, 403	3, 286	18, 641	5, 403	2, 103, 075	545, 469	581 665	118 898
A piin township Belleview township Cherry Hill township Dry Fork township Forest township Fourts township Fourts township Howell township Lake township Lake township Mattriat township Mattriat township Mattriat township Mattriat township Mattriat township New Teincase township Perty township Rese trees township Rose township Rose township Rose township Rose township Rose township Ther township There township	47 40 76 9 5 61 163 16 16 16 16 16 16 16 16 16 16 16 16 16	2, 459 2, 353 5, 502 2, 166 629 2, 166 4, 458 1, 367 1, 576 1, 576 2, 194 511 3, 580 1, 626 1, 596 1, 626 1, 596 1, 624 1, 964 4, 4, 581 1, 209 2, 194 4, 581 2, 581 2, 581 2, 581 2, 583 2, 666 2, 724 8, 559 2, 724 3, 581 2, 593 2, 666 2, 724 3, 559 2, 553 2, 666 2, 724 3, 559 2, 55	1, 391 1, 156 2, 438 921 171 120 1, 683 3, 515 458 3, 515 458 6 61 1, 241 1, 676 6 1, 241 1, 513 8, 515 8, 516 8, 504 8,	51 40 57 56 22 102 59 30 79 55 17 30 30 30 46 214 30 46 214 30 30 46 214 30 59 30 46 214 30 55 56 17 56 17 56 18 50 56 10 50 56 10 50 56 56 10 50 56 56 56 56 56 56 56 56 56 56 56 56 56	'44 BO '14 BO '10 58 '10 58 '10 58 '10 58 '10 58 '10 58 '10 58 '10 58 '10 58 '10 58 '10 58 '10 58 '10 58 '10 58 '10 58 '10 58 '10 58 '10 58 '10 50 '10 50 '11 50 '10 50 '10 208 '10 21 '11 13, 941	8 100 207 32 19 12 201 1,947 2097 200 201 11 201 201 11 201 202 82 862 399 28 862 399 28 862 399 28 862 399 28 241 250 241 877 141 490 198 2422 76	260 371 505 327 14 80 1, 221 12 204 165 165 165 165 165 165 165 204 204 165 165 165 165 165 165 165 165 165 165	5, 200 155 26 142 10 9 78 404 4 	893 423 1, 102 601 855 857 421 1, 403 865 652 421 1, 403 803 750 200 750 200 201 1, 11 1, 99 753 755 200 1, 111 1, 99 755 203 750 200 100 100 100 100 100 100 100 100 10	137 97 521 43 18 354 45 200 101 101 101 101 101 101 101 101 101	$\begin{array}{c} 75,905\\ 60,050\\ 127,700\\ 43,415\\ 8,200\\ 10,000\\ 142,550\\ 225,650\\ 225,650\\ 20,900\\ 16,450\\ 20,900\\ 16,200\\ 35,850\\ 35,450\\ 35,450\\ 35,450\\ 35,450\\ 35,450\\ 25,200\\ 47,500\\ 25,200\\ 47,500\\ 325,480\\ 35,480\\ 35,480\\ 35,480\\ 35,480\\ 35,480\\ 35,480\\ 35,480\\ 35,480\\ 35,480\\ 35,480\\ 35,80\\ 45,525\\ \end{array}$	545,489 28,900 10,500 10,500 2,015 2,400 5,500 7,225 24,450 7,225 24,450 7,225 24,450 7,225 24,450 7,200 8,475 15,140 28,400 14,875 4,400 10,450 10,635 7,875 8,125 61,850 9,365 17,400 15,625 8,000 15,625 1,600 15,625 1,600 15,625 1,600 15,625 1,600 15,625 1,600 15,625 1,600 15,625 1,600 15,625 1,600 15,625 1,600 15,625 1,600 15,625 1,600 15,625 1,600 15,625 1,600 15,625 1,600 15,625 1,600 15,625 1,740 15,625 1,600 15,625 1,600 15,625 1,600 15,625 1,600 15,625 1,740 15,625 1,600 15,625 17,400 15,625 1,600 15,625 1,740 15,625 15,600 15,625 14,850 15,600 10,600 10,	381, 665 22, 200 13, 275 25, 650 7, 840 1, 550 1, 650 1, 650 1, 650 24, 400 35, 175 4, 300 16, 400 4, 868 6, 625 17, 650 13, 765 8, 276 3, 250 13, 315 6, 625 17, 650 8, 276 8, 250 6, 676 6, 676 6, 580 8, 740 44, 475 6, 500 10, 675 11, 175	118, 886 2, 438 5, 900 4, 965 600 6, 623 12, 490 1, 110 2, 120 7, 680 1, 22 2, 120 3, 270 5, 558 2, 350 3, 764 6, 8, 621 4, 965 1, 620 3, 764 6, 8, 621 1, 280 2, 120 2, 1
Big Creek township Seburns township	447 223	14, 161 8, 554	10, 354 8, 216	98 244	820	588	1,457	1,761	16, 300	18,405	10, 450, 998		1, 419, 202	644, 089
leveland terraship Typesa terraship Rekary Ridge terraship Rickawille terraship Ietawille terraship Iernar terraship	266 178 445 182 473	8, 964 6, 464 12, 291 5, 862 16, 699	6, 955 5, 959 5, 961 4, 472 10, 970	244 18 670	304 10 225 936	1, 120 403 303 920 142 845	363 951 614 299 439	114 15 15 25 60	224 635 854 325 744 1,223 115	567 558 291 157 49 2,658	498, 700 486, 250 310, 799 256, 275 536, 103 240, 152 839, 844	156, 410 113, 909 87, 205 65, 195 165, 970 55, 636 204, 755	113, 335 82, 708 66, 225 53, 920 130, 175 41, 550 159, 730	30, 235 31, 661 14, 368 29, 835 45, 291 4, 675 21, 886

NUMBER OF FARMS, FARM ACREAGE, AND SPECIFIED FARM VALUES, BY COUNTIES AND MINOR CIVIL DIVISIONS: 1930—Continued

		ALL LA	ND IN FAR	MS, AFR	L 1, 1930,	CLASSIFI		DING TO	USE 1N 10	29	SPECIFIED	FARM VAL	UES, APRIL	1, 1930
	Num- ber of			rop land	1	Am	sture lan	. 1						Farm
COUNTY AND MINOR CIVIL DIVISION	farms April 1, 1930	All land in farms	Crops harvested	Crop	Idle or fallow	Plow- able	Wood- land	All other	Wood- land not used for pasture	All other land in farms	Farm land and buildings	All farm buildings	Farmers' dwellings	imple- ments and ma- chinery
		(acres)	(acres)	(actes)	(acres)	(acres)	(acres)	(acres)	(acres)	(acres)	(dollars)	(dollars)	(dollars)	(dollars)
Phillips County Continued. James R. Bush township Lake township Marion township Mooney township St. Francis township Searoy township Spring Creek township Tappan township	438 618 548 211 331 480 620 411	20, 228 24, 806 1, 080 19, 608 17, 735 13, 738 14, 543 16, 383 23, 020	10, 837 19, 355 73 11, 612 3, 050 8, 172 9, 796 12, 786 12, 302	600 458 266 98 5, 542 383 1, 016 197 6, 529	2, 255 213 203 1, 489 4, 054 270 988 675 799	226 360 981 260 182 66 667 341	969 527 9 1, 384 2, 376 1, 703 125 465 173	893 66 194 27 265 10 19	3, 361 1, 274 1, 542 1, 891 554 2, 065 1, 251 752	1, 087 2, 553 499 2, 308 535 2, 209 487 323 2, 124	881, 840 1, 700, 100 24, 600 719, 095 605, 865 614, 165 896, 713 753, 100 1, 087, 835	202, 915 224, 555 1, 550 168, 470 120, 945 163, 530 164, 055 163, 135 181, 542	147, 385 87, 215 1, 450 130, 960 10, 650 128, 650 120, 315 108, 034 37, 500	74, 795 118, 845 610 27, 391 26, 436 57, 037 64, 231 47, 862 48, 924
Pike County	1, 654	120, 068	43, 550	1, 288	7, 526	5, 423	18, 190	2, 840	39, 461	6, 790	2, 585, 931	708, 303	507, 651	162, 513
Antoine township Brewer township Caney Fork township Clark township Eagle township Missouri township Mountain township Muddy Fork township Pike City township Saline township Saline township Saline township Thompson township White township White township	$138 \\ 76 \\ 24 \\ 180 \\ 58 \\ 111 \\ 90 \\ 87 \\ 68 \\ 178 \\ 85 \\ 253 \\ 138 \\ 102 \\$	$\begin{array}{c} 10,801\\ 5,073\\ 2,582\\ 14,288\\ 3,298\\ 7,542\\ 7,772\\ 8,189\\ 7,918\\ 11,026\\ 8,061\\ 10,342\\ 7,641\\ 9,485\\ \end{array}$	$\begin{array}{c} \textbf{4, 109} \\ \textbf{2, 905} \\ \textbf{695} \\ \textbf{4, 307} \\ \textbf{1, 210} \\ \textbf{2, 700} \\ \textbf{1, 925} \\ \textbf{2, 767} \\ \textbf{2, 209} \\ \textbf{3, 915} \\ \textbf{2, 021} \\ \textbf{7, 289} \\ \textbf{3, 234} \\ \textbf{4, 244} \end{array}$	89 37 45 248 62 72 20 57 44 251 52 173	887 157 295 917 391 769 1, 243 207 256 477 647 561 431 288	575 104 106 1,003 178 272 689 113 256 124 353 759 444 447	925 566 214 1, 974 165 947 555 978 663 1, 955 730 1, 490 585 1, 443	67 122 29 666 5 216 162 77 453 313 450 50 165	$\begin{array}{c} 4,028\\ 197\\ 1,144\\ 2,932\\ 1,038\\ 2,229\\ 2,602\\ 3,721\\ 4,160\\ 3,595\\ 3,484\\ 5,025\\ 2,803\\ 2,505\end{array}$	183 975 54 2, 241 173 498 470 221 277 450 469 517 42 220	167, 925 275, 725 265, 795 264, 900 35, 775 176, 650 89, 125 131, 373 160, 726 243, 135 550, 672 129, 240 243, 495	57, 020 53, 055 4, 955 86, 365 83, 366 28, 570 42, 610 33, 700 81, 850 29, 870 114, 095 41, 923 57, 755	42, 265 36, 530 3, 145 60, 776 9, 085 46, 326 19, 900 32, 460 21, 625 57, 875 22, 185 22, 185 22, 680 47, 850	$\begin{array}{c} 13,212\\ 26,100\\ 2,020\\ 15,147\\ 2,341\\ 7,875\\ 6,332\\ 7,395\\ 9,960\\ 16,045\\ 5,165\\ 83,410\\ 9,506\\ 8,015\\ \end{array}$
Poinsett County	3, 676	182, 761	104, 528	5, 571	14, 478	10, 916	10, 927	4, 621	25, 062	8, 658	10, 255, 995	1, 632, 641	1, 118, 085	742, 671
Bolivar township Dobson township Greenfield township Greenwood township Little River township Owen township Scott township Tyronza township West Prairie township Willis township	333 76 219 597 301 243 109 315 828 95 560	19, 669 6, 167 14, 897 19, 507 11, 232 10, 971 21, 031 19, 753 23, 463 14, 277 21, 794	9,757 2,475 5,935 16,472 7,416 6,585 6,801 8,383 19,584 5,047 16,073	$\begin{array}{c} 422\\ 251\\ 20\\ 575\\ 1,115\\ 227\\ 197\\ 117\\ 2,240\\ 255\\ 152\\ \end{array}$	1, 596 341 1, 969 813 1, 388 574 2, 667 1, 178 128 2, 808 1, 016	3,005 249 870 46 135 136 2,272 1,426 178 2,289 310	$\begin{array}{c} 1,565\\ 655\\ 1,337\\ 304\\ 152\\ 1,012\\ 1,630\\ 2,036\\ 270\\ 462\\ 1,504 \end{array}$	$\begin{array}{c} 169\\ 153\\ 526\\ 12\\ 500\\ 2,063\\ 637\\ 574\\ 200\\ 200\\ 197\end{array}$	2,544 1,810 3,619 621 969 59 6,349 3,916 438 2,905 1,832	611 233 621 664 7 315 478 2, 123 425 425 471 710	779, 740 138, 440 490, 275 1, 585, 050 820, 890 765, 050 761, 970 501, 225 2, 111, 620 623, 720 1, 687, 375	205, 900 35, 235 119, 100 232, 640 143, 090 133, 250 98, 060 114, 355 227, 031 95, 250 228, 730	136, 025 19, 715 78, 625 161, 275 99, 700 108, 325 57, 770 71, 890 106, 710 60, 775 167, 275	64, 904 9, 510 38, 010 116, 625 27, 457 51, 260 102, 395 42, 803 75, 142 116, 695 97, 820
Polk County		168, 509	\$9, 829	1, 846	12, 922	10, 198	30, 859	9, 845	49, 059	14, 151	3, 028, 747	1, 058, 289	683, 875	179, 487
Acorn township Big Fork township Cedar township Core township Core township Eagle township Faulkner township Freedom township Fulton township Gap Springs township Mill Creek township Ouachita township Ouachita township Ouachita township Ouachita township Ouachita township Rich Mountain township. White township	$ \begin{array}{r} 41 \\ 160 \\ 150 \\ 68 \\ 19 \\ 84 \\ 101 \\ 23 \\ 82 \\ 160 \\ \end{array} $	$\begin{array}{c} 9,040\\ 6,720\\ 4,815\\ 12,101\\ 15,925\\ 5,434\\ 1,904\\ 9,548\\ 12,359\\ 2,261\\ 2,261\\ 2,261\\ 8,173\\ 16,188\\ 10,400\\ 22,613\\ 6,907\\ 1,508\\ 23,583\\ \end{array}$	$\begin{array}{c} 2,047\\ 1,248\\ 3,539\\ 3,276\\ 1,421\\ 401\\ 1,949\\ 3,077\\ 2,220\\ 4,642\\ 2,220\\ 4,677\\ 3,771\\ 1,579\\ 1,579\\ 1,579\\ 1,579\end{array}$	106 79 8 102 29 57 111 87 35 199 149 112 350 	$\begin{array}{c} 689\\ 443\\ 255\\ 961\\ 1,855\\ 88\\ 184\\ 876\\ 714\\ 200\\ 327\\ 1,180\\ 716\\ 2,430\\ 434\\ 61\\ 1,209\\ \end{array}$	$\begin{array}{c} 674\\753\\20\\1,224\\730\\62\\311\\860\\118\\1,064\\738\\567\\757\\140\\67\\2,092\end{array}$	$\begin{array}{c} 2,515\\ 313\\ 1,600\\ 2,996\\ 3,233\\ 1,200\\ 2866\\ 1,832\\ 2,981\\ 2,876\\ 1,559\\ 3,352\\ 2,418\\ 366\\ 1,949 \end{array}$	585 463 166 562 638 277 51 319 649 827 1,193 627 407 235 26 2,738	2, 159 3, 177 1, 698 1, 836 5, 212 1, 932 1, 932 1, 932 3, 860 3, 299 1, 199 843 3, 734 3, 419 10, 922 2, 341	265 244 1501 850 290 692 49 1,742 643 723 662 267 41 6,333	266,000 70,675 47,200 403,367 1250,970 101,530 138,800 238,985 27,750 115,920 115,925 352,960 155,325 352,960 155,325 36,000 36,000 370,725	94, 315 25, 200 14, 840 128, 975 85, 525 35, 885 6, 450 57, 500 67, 600 15, 100 33, 600 90, 225 58, 750 122, 609 96, 675 17, 550 135, 190	63,508 15,810 8,825 76,435 57,250 20,800 3,630 37,000 40,475 11,740 18,050 57,950 37,825 85,152 42,850 12,750 93,725	$\begin{array}{c} 21, 525\\ 2, 567\\ 3, 730\\ 22, 210\\ 11, 883\\ 8, 245\\ 1, 850\\ 10, 725\\ 12, 210\\ 4, 205\\ 16, 103\\ 8, 307\\ 17, 569\\ 13, 610\\ 1, 880\\ 21, 638\\ \end{array}$
Pope County		258, 500	104, 874	2, 528	22, 021	17, 094	35, 311	10, 279	49, 590	14, 803	7, 426, 055	1, 939, 751	1, 327, 780	369, 472
Allen township Bayliss township Center township Center township Cark township Convenience township Dover township Guine township Guine township Guine township Hogan township Hogan township Hola Bend township Independence township Liberty township Liberty township Martin township North Fork township Phoenix township Sand Spring township Suphur township Suphur township Suphur township Suphur township Valey township Suphur township Suphur township Wilson township Wilson township	$\begin{array}{c} 14\\ 140\\ 117\\ 124\\ 13\\ 32\\ 129\\ 336\\ 311\\ 186\\ 192\\ 100\\ 184\\ 79\\ 200\\ 184\\ 26\\ 26\\ 47\\ 10\end{array}$	$\begin{array}{c} 2,383\\ 13,216\\ 7,498\\ 6,191\\ 17,788\\ 8,352\\ 10,131\\ 1,007\\ 9,808\\ 11,051\\ 11,252\\ 1,638\\ 3,833\\ 11,036\\ 21,440\\ 3,872\\ 16,318\\ 10,888\\ 7,116\\ 8,803\\ 10,488\\ 7,116\\ 8,888\\ 7,116\\ 4,403\\ 10,888\\ 7,116\\ 2,075\\ 4,816\\ 2,874\\ 5,472\\ 1,008\\ 20,196\\ 20,196\\ \end{array}$	688 3, 256 1, 229 7, 245 3, 174 8, 420 5, 134 3, 435 4, 859 6, 840 11, 319 6, 840 11, 319 2, 950 2, 912 5, 000 1, 558 987 900 1, 558 4, 10, 655	101 15 25 86 63 47	$\begin{array}{c} 195\\ 1, 389\\ 436\\ 789\\ 2, 106\\ 616\\ 1, 901\\ 176\\ 451\\ 1, 628\\ 1, 239\\ 1, 530\\ 1, 551\\ 417\\ 310\\ 1, 475\\ 403\\ 1, 551\\ 1, 530\\ 1, 628\\ 547\\ 1, 530\\ 1, 042\\ 126\\ 547\\ 189\\ 120\\ 100\\ 1, 056\\ 628\\ 120\\ 100\\ 100\\ 100\\ 100\\ 100\\ 100\\ 100$	129 1,648 544 509 049 838 2,199 256 7055 1025 7055 1025	$\begin{smallmatrix} 142\\1,802\\773\\2,176\\1,333\\2,632\\11\\1,557\\1,344\\2,329\\455\\1,046\\2,628\\1,832\\2,422\\2,428\\2,628\\1,832\\2,422\\2,628\\1,832$	129 635 49 467 505 293 20 40 543 1,647 73 625 875 686 2000 106 191 1533 77 25 403	471 1,339 2,238 3,715 5,269 1,219 965 1,421 863 2,096 667	37 354 1,092 2,078 55 704 232 186 722 42 310 92 79 153 18 506	$\begin{array}{c} 43,060\\ 530,110\\ 1,074,175\\ 27,180\\ 377,250\\ 601,280\\ 203,200\\ 3667,825\\ 122,340\\ 30,670\\ 72,625\\ 40,400\\ 39,250\\ 9,250\\ 303,200\\ \end{array}$	30, 015 115, 425 37, 600 196, 230 2, 725 115, 285 87, 435 87, 435 312, 195 8, 575 140, 750 50, 165 40, 700 100, 805 34, 305 5, 535 16, 600 11, 806 2, 200 9, 970	29, 323 2, 400 7, 545 190, 545 6, 250 103, 075 37, 670 33, 550 70, 065 21, 385 4, 065 12, 1385 12, 135	18, 565 9, 318 20, 225 2, 330 34, 550 63, 008 1, 745 17, 779 17, 577 13, 740 17, 545 6, 935 690 4, 565

NUMBER OF FARMS, FARM ACREAGE, AND SPECIFIED FARM VALUES, BY COUNTIES AND MINOR CIVIL DIVISIONS: 1930—Continued

		ALL L	AND IN FAI	RMS, APR	IL 1, 1930	, CLASSIFI	ED ACCOR	DING TO	USE IN 10	29	SPECIFIEI) FARM VAI	UES, APRIL	1, 1930
COUNTY AND MINOR CIVIL	Num- ber of farms			rop land			asture lan		Wood-	All	Farm land			Farm imple-
DIVISION	April 1, 1930	All land in farms	Crops harvested	Crop failure	Idle or fallow	Plow- able	Wood- land	All other	land not used for pasture	other land in farms	and buildings	All farm buildings	Farmers' dwellings	ments and ma- chinery
		(acres)	(acres)	(acres)	(acres)	(acres)	(acres)	(acres)	(acres)	(acres)	(dollars)	(dollars)	(dollars)	(dollars)
Prairie County		213, 743	94, 665	3, 401	27, 244	20, 216	15, 104	11, 767	29, 733 272	11, 610 437	6, 334, 878	1, 547, 008	924, 825 69, 150	757, 542
Belcher township Bullard township Calicoun township Center township Des Are township Hazen township Hickory Plain township Lower Surrounded Hill	$ \begin{array}{r} 82 \\ 68 \\ 218 \\ 115 \\ 64 \\ 297 \\ 210 \\ \end{array} $	$\begin{array}{c} 14,117\\ 6,089\\ 12,893\\ 11,456\\ 4,794\\ 36,492\\ 15,622\\ \end{array}$	$\begin{array}{c} 7,975\\ 1,645\\ 7,460\\ 3,553\\ 1,993\\ 16,552\\ 5,502 \end{array}$	$50 \\ 239 \\ 48 \\ 15 \\ 35 \\ 344 \\ 186$	$egin{array}{c} 3,369\ 632\ 2,038\ 797\ 255\ 3,771\ 1,258\ \end{array}$	1,425 637 21 2,569 73 5,025 1,639	257 255 727 955 340 2, 586 1, 209	332 220 201 4 2, 206 485	$\begin{array}{c} 272\\ 1,704\\ 1,125\\ 2,961\\ 1,994\\ 3,772\\ 4,489\end{array}$	$\begin{array}{r} 437\\ 757\\ 1,474\\ 405\\ 100\\ 2,236\\ 804 \end{array}$	608, 945 76, 300 375, 740 169, 950 99, 460 1, 106, 183 277, 370	$\begin{array}{c} 129,350\\ 23,705\\ 105,165\\ 72,850\\ 41,050\\ 279,977\\ 104,886\end{array}$	13, 250 70, 990 48, 095 29, 300 151, 275 68, 010	$\begin{array}{r} 6,887\\ 42,590\\ 17,610\\ 10,203\\ 213,231\\ 15,288\end{array}$
township Roe Roe township Tyler township Union township	$202 \\ 144 \\ 104 \\ 67$	$\begin{array}{r} 8,333\\ 22,122\\ 24,743\\ 7,621 \end{array}$	$\begin{array}{r} 6,216\\ 9,626\\ 13,914\\ 2,103\end{array}$	$618 \\ 816 \\ 418 \\ 40$	847 3, 970 4, 381 134	$71 \\ 1, 627 \\ 2, 781 \\ 1, 114$	$\begin{array}{r} 228\\ 1,680\\ 1,427\\ 589\end{array}$	535 295 905	$\begin{array}{c} 330\\ 3,240\\ 1,663\\ 2,241 \end{array}$	23 628 764 495	471, 590 758, 750 873, 755 104, 560	74, 475 149, 820 164, 670 85, 755	$54,490 \\77,700 \\81,725 \\18,220$	22, 327 140, 389 116, 970 7, 840
Upper Surrounded Hill township. Watensaw township. White River township	99 250 211	$\begin{array}{c} 3,405\\ 23,046\\ 23,910 \end{array}$	2, 880 9, 759 6, 390	50 218 324	168 2, 859 2, 765	15 2, 289 880	205 3, 368 1, 278	464 6, 120	84 2, 381 3, 477	3 1, 708 1, 776	$\begin{array}{c} 201,100\\ 632,570\\ 578,605 \end{array}$	35, 505 179, 355 150, 385	26, 655 106, 945 109, 020	6, 629 55, 128 25, 220
Pulaski County	4, 290	230, 550	101, 240	4, 696	20, 446	15, 428	28, 772	6, 283	43, 766	9, 921	15, 043, 112	3, 371, 137	2, 188, 025	783, 080
Ashley township. Badgett township. Bayon Meto township. Hig Nock township. Campbell township. Campbell township. Eastman township. Eastman township. Fourche township. Gray township. Manmelle township. Manmelle township. Manmelle township. Nineral township. Perkins township. Pysatte township. Roland township. Worthen township. Young township.	$ \begin{array}{r} 113 \\ 171 \\ 328 \\ 560 \\ 459 \\ 69 \end{array} $	$\begin{array}{c} 7,625\\ 12,864\\ 12,491\\ 5,657\\ 17,335\\ 10,749\\ 30,126\\ 16,930\\ 16,930\\ 16,930\\ 16,930\\ 16,930\\ 16,930\\ 16,930\\ 16,930\\ 16,930\\ 16,930\\ 13,750\\ 11,210\\ 8,585\\ 6,383\\ 8,401\\ 8,585\\ \end{array}$	$\begin{array}{c} 5,549\\ 9,552\\ 9,571\\ 1,739\\ 1,372\\ 6,101\\ 22,720\\ 10,978\\ 1,245\\ 10,978\\ 1,245\\ 21,109\\ 10,978\\ 1,245\\ 21,109\\ 21,100\\ $	$\begin{array}{c} 64\\ 349\\ 309\\ 309\\ 132\\ 51\\ 89\\ 791\\ 131\\ 20\\ 172\\ 20\\ 172\\ 20\\ 229\\ 229\\ 229\\ 229\\ 233\\ 272\\ 139\\ 139\\ 574\\ 100\\ 410\\ 59\end{array}$	213 854 2,255 342 299 908 539 908 1,115 555 2,213 513 513 430 1,197 1,032 800 1,632 800 1,632 803 1,165 3,116	$\begin{array}{c} 77\\ 294\\ 1, 907\\ 1, 048\\ 511\\ 207\\ 935\\ 378\\ 1, 010\\ 2, 422\\ 711\\ 220\\ 1, 052\\ 570\\ 5570\\ 534\\ 49\\ 662\\ 1, 455\\ 445\\ 445\\ \end{array}$	$\begin{array}{c} 1, 133\\ 400\\ 4, 494\\ 888\\ 1, 927\\ 789\\ 1, 455\\ 2, 157\\ 3, 278\\ 2, 157\\ 3, 278\\ 3, 222\\ 1, 117\\ 1, 851\\ 1, 001\\ 335\\ 200\\ 1, 827\\ 1, 461\\ 335\\ 200\\ 1, 827\\ 1, 601\\ 335\\ 200\\ 1, 827\\ 1, 601\\ 335\\ 200\\ 1, 827\\ 1, 601\\ 335\\ 200\\ 1, 827\\ 1, 601\\ 335\\ 200\\ 1, 827\\ 1, 601\\ 335\\ 200\\ 1, 827\\ 1, 601\\ 335\\ 200\\ 1, 827\\ 1, 601\\ 200\\ 1, 827\\ 1, 601\\ 200\\ 1, 827\\ 1, 601\\ 200\\ 1, 827\\ 1, 601\\ 200\\ 1, 827\\ 1, 8$	$\begin{array}{c} 20\\ 216\\ 909\\ 503\\ 555\\ 33\\ 424\\ 343\\ 223\\ 117\\ 445\\ 62\\ 249\\ 840\\ 10\\ 343\\ 319\\ 233\\ 77\\ \end{array}$	$\begin{array}{c} 395\\825\\4\\953\\444\\1,540\\2,170\\1,398\\2,496\\1,978\\3,406\\3,288\\4,060\\3,888\\4,060\\3,888\\4,060\\3,888\\5,060\\8,294\\1,87\\1,568\\8,800\\8,800\\9,708\\8,800\\$	$\begin{array}{c} 174\\ 3100\\ 1, 547\\ 551\\ 518\\ 517\\ 2, 154\\ 442\\ 420\\ 2266\\ 253\\ 415\\ 461\\ 283\\ 84\\ 206\\ 44\\ 286\\ 550\\ \end{array}$	$\begin{array}{c} 605, 306\\ 1, 594, 9035\\ 645, 908\\ 954, 322\\ 1, 013, 000\\ 7772, 855\\ 1, 909, 965\\ 1, 909, 965\\ 1, 708, 940\\ 247, 495\\ 623, 485\\ 810, 291\\ 102, 250\\ 241, 800\\ 221, 800\\ 221, 800\\ 221, 800\\ 396, 655\\ 561, 655\\ 56$	$\begin{array}{c} 215,293\\ 331,835\\ 200,485\\ 332,113\\ 332,22\\ 13\\ 332,425\\ 74,915\\ 293,341\\ 318,810\\ 62,360\\ 192,435\\ 209,885\\ 41,250\\ 52,025\\ 52,025\\ 122,475\\ 122,475\\ 122,475\\ 122,475\\ 122,475\\ 122,475\\ 122,475\\ 122,475\\ 20,355\\ 120,355\\$	$\begin{array}{c} 128, 854\\ 246, 644\\ 133, 950\\ 165, 825\\ 241, 440\\ 42, 433\\ 196, 725\\ 105, 715\\ 42, 700\\ 150, 497\\ 133, 525\\ 20, 150\\ 38, 080\\ 94, 215\\ 24, 240\\ 38, 080\\ 94, 215\\ 24, 240\\ 15, 160\\ 15, 100\\ 5, 100\\ 5, 100\\ 15, 100\\ 5, 100\\ 15, 100\\ 5, 100\\ 15, 100\\ 5, 100\\ 100\\ 15, 100\\ 100\\ 100\\ 100\\ 100\\ 100\\ 100\\ 100$	43, 475 119, 066 38, 106 48, 574 50, 497 71, 960 96, 179 60, 147 13, 538 20, 818 56, 754 4, 820 10, 175 18, 805 21, 400 17, 570
Randolph County	2, 682	266, 831	92, 987	1, 796	14, 808	27, 126	38, 887	7, 108	63, 438	20, 681	7, 666, 122	1, 699, 959	1, 061, 308	387, 755
Baker township. Bristow township. Columbia township. Columbia township. Davidson township. Demun township. Eleven Points township. Fin store township. Ingram township. Jackson township. Little Black township. Highar township. Highar township. Highar township. Highar township. Highar township. Highar township. Highar township. Shioan township. Shioan township. Shioan township. Spring River township. Warm Springs township Warter Valley township Wiley township.	$\begin{array}{c} 49\\ 113\\ 33\\ 120\\ 150\\ 73\\ 245\\ 61\\ 17\\ 77\\ 77\\ 77\\ 77\\ 77\\ 77\\ 77\\ 156\\ 121\\ 129\\ 158\\ 116\\ 160\\ 38\\ 87\\ 156\\ 50\\ 103\\ 84\\ 66\\ 174\\ \end{array}$	$\begin{array}{c} 6,453\\ 6,387\\ 5,384\\ 12,413\\ 10,190\\ 19,619\\ 8,579\\ 4,889\\ 7,248\\ 8,569\\ 5,566\\ 17,613\\ 12,064\\ 8,748\\ 9,057\\ 15,546\\ 15,546\\ 4,202\\ 8,630\\ 15,663\\ 17,427\\ 10,556\\ 10,666\\ 9,270\\ 10,556\\ \end{array}$	$\begin{array}{c} 1, 616\\ 5, 016\\ 1, 410\\ 3, 953\\ 6, 014\\ 3, 662\\ 2, 028\\ 1, 106\\ 2, 028\\ 1, 986\\ 4, 054\\ 5, 240\\ 5, 240\\ 5, 240\\ 5, 240\\ 5, 240\\ 5, 240\\ 5, 240\\ 5, 240\\ 5, 240\\ 5, 240\\ 5, 150\\ 1, 806\\ 5, 994\\ 4, 054\\ 5, 240\\ 5, 150\\ 1, 806\\ 5, 240\\ 5, 150\\ 1, 806\\ 5, 240\\ 5, 150\\ 1, 806\\ 5, 240\\ 5, 150\\ 1, 806\\ 5, 240\\ 5, 150\\ 1, 806\\ 5, 240\\ 5, 150\\ 1, 806\\ 5, 240\\ 5, 150\\ 1, 806\\ 5, 240\\ 5, 150\\ 1, 806\\ 5, 200\\ 1, 806\\ 1, 100\\$	55 70 200 707 121 168 8 10 8 10 8 10 27 40 27 150 6 27 40 22 150 163 41 324 120 41 324 120 31 81	$\begin{array}{c} 612\\ 210\\ 258\\ 620\\ 1, 272\\ 497\\ 1, 803\\ 626\\ 99\\ 345\\ 1, 025\\ 808\\ 410\\ 472\\ 666\\ 666\\ 832\\ 32\\ 881\\ 102\\ 704\\ 472\\ 616\\ 598\\ 644\\ 644\\ 349\\ \end{array}$	$\begin{matrix} 1, 034\\ 235\\ 894\\ 1, 605\\ 458\\ 1, 185\\ 1, 836\\ 1, 073\\ 541\\ 742\\ 1, 374\\ 1, 374\\ 1, 374\\ 1, 374\\ 1, 374\\ 1, 080\\ 1, 455\\ 1$	$\begin{array}{c} 547\\ 662\\ 443\\ 2, 052\\ 2, 174\\ 4, 101\\ 1, 895\\ 1, 173\\ 878\\ 2, 174\\ 1, 878\\ 2, 174\\ 1, 470\\ 1, 878\\ 2, 174\\ 1, 495\\ 2, 225\\ 149\\ 95, 672\\ 2, 216\\ 1, 301\\ 1, 7016\\ 3, 216\\ 1, 214\\ 1, 977\\ 977\\ \end{array}$	$\begin{array}{c} 230\\ 2\\ 67\\ 152\\ 46\\ 428\\ 329\\ 245\\ 109\\ 384\\ 29\\ 491\\ 1,499\\ 491\\ 1,499\\ 491\\ 1,499\\ 491\\ 1,499\\ 491\\ 11\\ 36\\ 515\\ 565\\ 722\\ 227\\ 121\\ 131\\ 205\\ 177\\ 158\\ 39\end{array}$	$\begin{array}{c} 2,052\\ 3,1,907\\ 2,893\\ 3,778\\ 2,207\\ 2,515\\ 1,392\\ 2,233\\ 1,286\\ 2,450\\ 2,453\\ 2,78\\ 9,696\\ 1,453\\ 274\\ 9,696\\ 1,453\\ 274\\ 9,16\\ 1,588\\ 9,696\\ 1,312\\ 2,055\\ 1,312\\ 2,958\\ 9,318\\ 4,825\\ 3,352\\ 43\end{array}$	$\begin{array}{c} 307\\ 186\\ 375\\ 224\\ 224\\ 1, 455\\ 74\\ 780\\ 1, 555\\ 1, 978\\ 405\\ 1, 017\\ 18\\ 819\\ 1, 148\\ 804\\ 280\\ 706\\ 3, 815\\ 172\\ 294\\ 474\\ 474\\ 609\\ 182 \end{array}$	$\begin{array}{c} 76,880\\ 493,470\\ 161,140\\ 233,610\\ 232,900\\ 786,982\\ 134,112\\ 87,590\\ 104,515\\ 134,941\\ 105,445\\ 256,168\\ 281,700\\ 417,965\\ 718,700\\ 245,760\\ 417,965\\ 718,700\\ 133,330\\ 146,575\\ 292,265\\ 176,920\\ 150,740\\ 99,750\\ 99,750\\ 149,950\\ 860,414 \end{array}$	$\begin{array}{c} 20, 200\\ 75, 800\\ 20, 854\\ 68, 190\\ 78, 950\\ 76, 575\\ 181, 595\\ 25, 975\\ 19, 400\\ 30, 575\\ 38, 145\\ 29, 195\\ 66, 200\\ 123, 975\\ 63, 090\\ 123, 975\\ 63, 090\\ 123, 975\\ 63, 090\\ 133, 450\\ 64, 500\\ 64, 500\\ 64, 500\\ 64, 500\\ 64, 500\\ 34, 375\\ 41, 475\\ 95, 750\\ 44, 600\\ 35, 250\\ 27, 300\\ 46, 660\\ 149, 575\\ \end{array}$	$\begin{array}{c} 10,715\\ 46,140\\ 14,150\\ 88,850\\ 48,425\\ 41,835\\ 117,870\\ 15,125\\ 11,810\\ 21,100\\ 24,100\\ 18,305\\ 46,990\\ 72,725\\ 38,125\\ 97,875\\ 43,225\\ 58,100\\ 19,850\\ 27,545\\ 60,338\\ 27,160\\ 21,730\\ 14,790\\ 28,175\\ 96,175\\ \end{array}$	$\begin{array}{c} 4,375\\ 19,485\\ 4,675\\ 15,850\\ 24,840\\ 18,047\\ 36,008\\ 8,214\\ 4,095\\ 8,569\\ 11,960\\ 17,605\\ 8,569\\ 11,960\\ 17,605\\ 22,375\\ 8,120\\ 17,697\\ 31,910\\ 17,605\\ 22,375\\ 8,120\\ 17,690\\ 8,120\\ 17,695\\ 22,375\\ 8,120\\ 17,695\\ 22,375\\ 8,120\\ 17,695\\ 22,375\\ 8,120\\ 17,695\\ 22,375\\ 8,120\\ 17,695\\ 22,375\\ 8,120\\ 17,695\\ 22,375\\ 22,375\\ 23,55\\ 4,685\\ 10,555\\ 40,555\\$
St. Francis County	6, 507	258, 824	154, 385	10, 306	11, 869	13, 040	15, 328	2, 500	39, 102	12, 516	12, 202, 563	3, 007, 892	2, 152, 615	548, 954
Hack Fish township Franks township Garland township Goodwin township Goodwin township Heth township Johnson township L'Anguille township Madison township Prairie township Telico township Telico township Wheatley township	$\begin{array}{c} 394\\ 933\\ 652\\ 265\\ 1, 601\\ 606\\ 360\\ 231\\ 550\\ 220\\ 547\\ 148\\ \end{array}$	$\begin{array}{c} 13,524\\ 34,626\\ 26,803\\ 12,615\\ 41,873\\ 17,654\\ 15,650\\ 14,889\\ 26,263\\ 21,406\\ 15,636\\ 18,655\\ \end{array}$	$\begin{array}{c} 6,380\\ 27,809\\ 15,767\\ 4,944\\ 31,775\\ 12,999\\ 9,034\\ 4,809\\ 17,163\\ 6,318\\ 9,755\\ 7,522 \end{array}$	$3, 380 \\ 129 \\ 168 \\ 38 \\ 3, 096 \\ 243 \\ 569 \\ 50 \\ 2, 416 \\ 96 \\ 121 \\ 121$	56 549 127 1, 836 863 111 2, 048 742 1, 182 493 13 3, 849	$57 \\ 1, 414 \\ 36 \\ 1, 395 \\ 532 \\ 755 \\ 425 \\ 417 \\ 1, 231 \\ 1, 335 \\ 1, 443 \\ 4, 000 \\ 1, 400 \\ 1, 1, 1, 1, 1, 1, 1, 1, 1, 1, 1, 1, 1, $	$\begin{array}{c} 604\\ 1,004\\ 947\\ 613\\ 833\\ 674\\ 1,068\\ 1,631\\ 2,047\\ 4,364\\ 135\\ 1,406\end{array}$	331 6 448 45 352 226 98 190 190 99 595	$\begin{array}{c} 2,833\\ 2,442\\ 9,675\\ 2,669\\ 3,961\\ 2,571\\ 954\\ 5,052\\ 1,540\\ 6,210\\ 110\\ 1,085\end{array}$	$214 \\ 948 \\ 83 \\ 1, 114 \\ 365 \\ 256 \\ 1, 230 \\ 1, 072 \\ 586 \\ 2, 496 \\ 4, 075 \\ 77 \\ 77 \\$	856, 570 1, 873, 820 1, 605, 805 373, 290 2, 463, 360 1, 268, 198 648, 075 282, 870 1, 357, 230 448, 650 548, 600 477, 105	$\begin{bmatrix} 165, 750\\ 360, 627\\ 386, 347\\ 91, 325\\ 545, 806\\ 387, 970\\ 165, 105\\ 96, 250\\ 386, 200\\ 138, 640\\ 164, 613\\ 110, 250\\ \end{bmatrix}$	$\begin{array}{c} 127,885\\ 257,077\\ 312,965\\ 62,775\\ 427,041\\ 271,435\\ 112,595\\ 63,279\\ 258,310\\ 92,080\\ 90,998\\ 76,175\\ \end{array}$	29, 355 75, 737 40, 061 129, 841 124, 755 47, 145 53, 905 23, 727 49, 840 18, 040 10, 118 42, 370
Saline County		132, 108	32, 832	1, 194	14, 855	7, 365	11, 910	3, 642	52, 247	8, 061	8, 031, 335	962, 919	642, 656	218, 527
Banner township Bauxite township Beaver township Bryant township	83 30 66 96	4, 971 2, 704 6, 875 6, 005	1,359 660 1,271 2,496	69 16 61 11	839 391 730 336	240 157 207 258	223 247 1,288 764	92 347 50 254	$1,649 \\ 594 \\ 2,814 \\ 1,267$	500 292 404 619	90, 415 76, 050 101, 260 259, 800	28, 104 20, 675 36, 060 103, 675	20, 753 13, 900 21, 020 78, 450	9, 321 3, 795 10, 218 18, 930

NUMBER OF FARMS, FARM ACREAGE, AND SPECIFIED FARM VALUES, BY COUNTIES AND MINOR CIVIL DIVISIONS: 1930-Continued

		ALL L	AND IN FAI	MS, APR	IL 1, 1930	, CLASSIFI	ED ACCOP	DING TO	USE IN 19	29	SPECIFIE	D FARM VAL	LUES, APRIL	1, 1930
COUNTY AND MINOR CIVIL	Num- ber of farms		1	rop land			asture lar		Wood-	All				Farm
DIVISION	April 1, 1930	All land in farms	Crops	Crop	Idle or	Plow-	Wood-	All	land not used for pasture	other land in farms	Farm land and buildings	All farm buildings	Farmers' dwellings	imple- ments and ma-
		(acres)	harvested (acres)	failure (acres)	fallow (acres)	able (acres)	land (acres)	other (acres)	(acres)	(acres)	(dollars)	(dollars)	(dollars)	(dollars)
Saline County— Continued. Dyer township. Harbley township. Holland township. Hurricane township. Liberty township. Marble township. Newcomb township. Saline township. Saline township. Shaw township. Walnut Bottom township.	$\begin{array}{c} 80\\71\\74\\80\\82\\68\\42\\51\\32\\46\\71\\78\\111\\150\\67\\28\\71\\48\\15\end{array}$	$\begin{array}{c} 9, 643\\ 6, 589\\ 6, 432\\ 8, 476\\ 6, 351\\ 6, 351\\ 6, 510\\ 4, 735\\ 3, 957\\ 5, 421\\ 4, 295\\ 4, 599\\ 5, 605\\ 5, 605\\ 10, 173\\ 8, 100\\ 4, 873\\ 2, 607\\ 4, 752\\ 4, 769\\ 1, 314 \end{array}$	1,923 1,656 1,518 1,559 1,854 1,378 1,185 1,185 1,185 1,385 1,385 2,480 572 2,480 572 1,501 1,219 328	159 76 95 5 38 42 102 102 33 145 138 23 445 138 30 30	846 1, 0/3 892 1, 172 887 1, 102 371 477 477 281 477 545 545 545 545 545 545 381 644 644 644 54 65 135	$\begin{array}{c} 271\\ 3.66\\ 3.63\\ 5.63\\ 5.01\\ 1.20\\ 1.68\\ 2.45\\ 3.41\\ 1.66\\ 3.62\\ 1.061\\ 1.061\\ 1.061\\ 1.65\\ 2.80\\ 1.65\\ 1.6$	$\begin{array}{c} 731\\ 703\\ 235\\ 75\\ 312\\ 173\\ 3341\\ 447\\ 399\\ 591\\ 800\\ 1,516\\ 827\\ 267\\ 313\\ 229\\ 930\\ 4\end{array}$	$\begin{array}{c} 22\\ 46\\ 98\\ 99\\ 134\\ 331\\ \hline 17\\ 145\\ 35\\ 350\\ 650\\ 716\\ 143\\ 41\\ 14\\ 22\\ 12\\ 25\\ \end{array}$	$\begin{array}{c} 5,367\\ 5,701\\ 2,418\\ 4,663\\ 2,503\\ 2,503\\ 2,503\\ 2,503\\ 1,714\\ 2,668\\ 1,763\\ 1,243\\ 1,346\\ 1,400\\ 1,864\\ 1,874\\ 3,758\\ 605\\ 1,366\\ 1,36$	$\begin{array}{c} 314\\ 313\\ 78\\ 313\\ 379\\ 654\\ 517\\ 70\\ 606\\ 606\\ 606\\ 606\\ 707\\ 470\\ 514\\ 442\\ 233\\ 93\\ 263\\ 61\\ 61\\ \end{array}$	$\begin{array}{c} 183,570\\ 118,425\\ 153,275\\ 89,450\\ 122,560\\ 79,765\\ 93,770\\ 85,545\\ 62,980\\ 114,090\\ 262,280\\ 247,140\\ 424,810\\ 32,040\\ 111,350\\ 32,046\\ 113,150\\ 76,760\\ 8,500\\ \end{array}$	49, 465 34, 550 25, 460 21, 46, 310 25, 460 21, 865 30, 920 14, 325 54, 106 75, (80 81, 200 142, 185 36, 550 9, 915 81, 940 25, 500 25, 500 3, 875	31, 145 21, 520 34, 675 17, 670 24, 508 14, 965 22, 300 8, 250 17, 110 41, 965 47, 145 98, 075 7, 515 23, 480 15, 280 2, 350	$\begin{array}{c} 12, 045\\ 6, 037\\ 10, 453\\ 7, 610\\ 9, 859\\ 10, 695\\ 9, 380\\ 7, 785\\ 3, 407\\ 6, 145\\ 11, 755\\ 18, 679\\ 11, 945\\ 21, 728\\ 9, 430\\ 2, 040\\ 10, 970\\ 5, 400\\ 900\\ \end{array}$
Scott County	1, 630	156, 760	49, 812	1, 566	9, 711	14, 406	23, 455	7, 601	\$7, 326	12, 883	3, 345, 445	1,000,745	662, 708	192, 710
Black Fork township	54 54 38 8 42 34 35 57 277 271 58 20 43 52 55 55 55 55 207 22 207 22 20 43 52 55 55 55 55 55 55 55 55 55 55 207	$\begin{array}{c} 5,492\\ 7,933\\ 4,810\\ 1,052\\ 5,602\\ 6,853\\ 1,877\\ 9,058\\ 1,877\\ 9,058\\ 1,877\\ 9,058\\ 1,948\\ 2,781\\ 3,562\\ 1,948\\ 3,236\\ 3,900\\ 4,883\\ 17,925\\ 1,207\\ 1,219\\ 5,803\\ 8,705\\ 3,821\\ 9,569\\ 3,821\\ 9,569\\ 4,258\\ 6,945\\ \end{array}$	$\begin{array}{c} 1,472\\ 1,802\\ 1,243\\ 159\\ 1,422\\ 1,132\\ 2,413\\ 8,749\\ 2,196\\ 1,678\\ 531\\ 1,426\\ 531\\ 1,519\\ 1,519\\ 1,519\\ 1,519\\ 1,519\\ 1,519\\ 1,519\\ 1,519\\ 2,326\\ 2,318\\ 3376\\ 3,376\\ 3,376\\ 2,283\\ 2,283\\ \end{array}$	$15 \\ 12 \\ 12 \\ 37 \\ 42 \\ 140 \\ 17 \\ 28 \\ 90 \\ 80 \\ 9 \\ 405 \\ 80 \\ 80 \\ 9 \\ 27 \\ 15 \\ 193 \\ 26 \\ 193 \\ 27 \\ 15 \\ 193 \\ 15 \\ 12 \\ 16 \\ 10 \\ 107 $	745 403 503 4492 877 450 1,986 50.0 285 145 	623 607 536 82 746 448 492 607 2,938 409 296 296 296 296 297 409 296 296 297 293 293 293 293 294 294 295 294 295 295 207 201 201 201 201 201 201 205 205 205 205 205 205 205 205 205 205	$\begin{array}{c} 655\\ 1,027\\ 47\\ 757\\ 403\\ 3955\\ 1,684\\ 4,390\\ 7555\\ 5555\\ 2222\\ 222\\ 222\\ 145\\ 301\\ 855\\ 555\\ 301\\ 85\\ 301\\ 9552\\ 507\\ 3,779\\ 151\\ 85\\ 864\\ 1,310\\ 0\\ 2,078\\ \end{array}$	$\begin{array}{c} 112\\ 112\\ 41\\ 275\\ 800\\ 1,325\\ 207\\ 456\\ 209\\ 70\\ 221\\ 24\\ 474\\ 425\\ 1,103\\ 5\\ 48\\ 93\\ 384\\ 83\\ 4\\ 60\\ 194\\ 160\\ 238\\ \end{array}$	$\begin{array}{c} 1, 728\\ 3, 020\\ 1, 770\\ 464\\ 4, 640\\ 299\\ 2, 016\\ 2, 468\\ 956\\ 1, 217\\ 1, 860\\ 1, 860\\ 956\\ 803\\ 833\\ 3, 701\\ 141\\ 546\\ 800\\ 3, 370\\ 1, 649\\ 733\\ 3, 701\\ 1, 649\\ 733\\ 1, 420\\ 683\\ 1, 649\\ 733\\ 1, 420\\ 683\\ 1, 649\\ 733\\ 1, 420\\ 683\\ 1, 649\\ 733\\ 1, 649\\ $	$\begin{array}{c} 142\\ 525\\ 403\\ 13\\ 996\\ 51\\ 123\\ 860\\ 1,440\\ 1123\\ 860\\ 1,440\\ 01\\ 1470\\ 117\\ 766\\ 1999\\ 1,120\\ 1999\\ 1,220\\ 120\\ 2,431\\ 201\\ 359\end{array}$	$\begin{array}{c} 86, 250\\ 104, 950\\ 63, 500\\ 13, 370\\ 103, 100\\ 82, 100\\ 47, 210\\ 165, 595\\ 697, 010\\ 169, 750\\ 84, 226\\ 92, 000\\ 84, 876\\ 21, 925\\ 92, 000\\ 80, 905\\ 74, 580\\ 80, 050\\ 522, 535\\ 30, 415\\ 131, 735\\ 132, 650\\ 40, 500\\ 233, 740\\ 42, 275\\ 159, 300\\ \end{array}$	$\begin{array}{c} 25, 975\\ 37, 075\\ 31, 775\\ 1, 700\\ 28, 300\\ 11, 855\\ 11, 760\\ 57, 040\\ 213, 000\\ 10, 535\\ 10, 5$	$\begin{matrix} 14, 585\\ 23, 140\\ 14, 025\\ 1, 250\\ 9, 655\\ 38, 335\\ 148, 705\\ 449, 716\\ 449, 716\\ 49, 716\\ 10, 720\\ 7, 230\\ 7, 230\\ 15, 780\\ 11, 585\\ 13, 585\\ 13, 585\\ 13, 585\\ 13, 585\\ 13, 585\\ 22, 735\\ 22, 735\\ 30, 215\\ 7, 475\\ 27, 250\\ 10, 015\\ 30, 200\\ \end{matrix}$	$\begin{array}{c} 4,690\\ 6,475\\ 2,555\\ 3555\\ 4,522\\ 6,445\\ 1,662\\ 20,710\\ 33,348\\ 19,205\\ 4,278\\ 4,635\\ 1,635\\ 1,100\\ 4,725\\ 2,355\\ 4,745\\ 2,347\\ 2,347\\ 2,347\\ 2,347\\ 5,338\\ 4,755\\ 8500\\ 5,338\\ 8,858\\ 8,858\\ 8,858\\ 8,858\\ 8,858\\ 8,858\\ 1,660\\ 11,271\\ 2,600\\ 11,705\\ \end{array}$
Searcy County	1, 880	200, 651	42, 468	879	13, 134	11, 739	22, 485	5, 056	76, 312	28, 578	3, 182, 329	773, 855	508, 905	165, 932
Bear Creek township Beaver township Big Creek township Calf Creek township Campbell township Moune township Mount Pleasant township Mount Vernon township Red River township Richland township St. Joe township Shady Grove township Shady Grove township Spring township Yormabawk township Wileys Cove township	$196 \\ 42 \\ 151 \\ 237 \\ 109 \\ 61 \\ 28 \\ 112 \\ 31 \\ 88 \\ 70 \\ 125 \\ 58 \\ 70 \\ 125 \\ 58 \\ 60 \\ 131 \\ 125 \\ 56 \\ 103 \\ 170$	$\begin{array}{c} 17, 257\\ 5, 476\\ 16, 233\\ 21, 882\\ 12, 743\\ 5, 769\\ 3, 633\\ 11, 411\\ 4, 056\\ 8, 343\\ 8, 260\\ 14, 328\\ 7, 634\\ 7, 808\\ 2, 987\\ 13, 370\\ 7, 807\\ 8, 116\\ 23, 418\\ \end{array}$	$\begin{array}{c} 3,958\\ 821\\ 3,360\\ 5,446\\ 2,224\\ 1,445\\ 595\\ 1,918\\ 717\\ 1,757\\ 1,757\\ 1,309\\ 3,616\\ 880\\ 1,466\\ 590\\ 3,630\\ 1,585\\ 2,008\\ 5,663\\ 5,663\\ \end{array}$	17 49 35 135 42 14 77 10 6 10 71 11 11 66 33 32 5 101 177	$\begin{array}{c} 1, 308\\ 375\\ 375\\ 633\\ 617\\ 282\\ 220\\ 550\\ 471\\ 815\\ 815\\ 815\\ 815\\ 815\\ 815\\ 809\\ 1, 235\\ 272\\ 1, 130\\ 304\\ 960\\ 1, 356\\ \end{array}$	$\begin{array}{c} 1,000\\ 402\\ 5,428\\ 5,535\\ 308\\ 308\\ 5,535\\ 5,55\\ 5,55\\ 5,55\\ 310\\ 295\\ 1,039\\ 242\\ 530\\ 242\\ 530\\ 216\\ 604\\ 1,264 \end{array}$	2, 665 509, 702 3, 285 376 5900 301 1, 718 416 744 220 1, 788 1, 788 1, 788 1, 788 1, 955 942 4, 736	$\begin{array}{c} 726\\ 25\\ 25\\ 129\\ 133\\ 91\\ 160\\ 233\\ 233\\ 178\\ 303\\ 178\\ 303\\ 74\\ 499\\ 146\\ 669\\ 403\\ 48\\ 603\\ \end{array}$	$\begin{array}{c} 149\\ 3,669\\ 9,900\\ 7,43\\ 7,950\\ 3,142\\ 2,190\\ 7,118\\ 2,066\\ 2,922\\ 4,201\\ 8,506\\ 5,229\\ 1,580\\ 1,415\\ 1,292\\ 8,917\\ 2,643\\ 7,771\\ \end{array}$	$7,434\\71\\5,179\\9,179\\448\\338\\112\\455\\63\\202\\456\\837\\150\\135\\94\\45,033\\457\\730\\1,858$	$\begin{array}{c} 411, 360\\ 53, 620\\ 198, 815\\ 422, 916\\ 118, 327\\ 84, 270\\ 48, 800\\ 93, 950\\ 35, 100\\ 22, 135\\ 71, 200\\ 239, 260\\ 87, 120\\ 162, 600\\ 27, 775\\ 238, 435\\ 74, 136\\ 74, 136\\ 536, 810\\ \end{array}$	$\begin{array}{c} 112, 265\\ 10, 173\\ 52, 700\\ 96, 100\\ 32, 950\\ 34, 165\\ 9, 075\\ 35, 380\\ 21, 550\\ 36, 250\\ 20, 550\\ 20, 550\\ 20, 550\\ 9, 300\\ 49, 095\\ 17, 145\\ 36, 100\\ 104, 720\\ \end{array}$	$\begin{array}{c} 76,555\\ 5,990\\ 34,425\\ 65,235\\ 21,505\\ 14,810\\ 6,725\\ 22,885\\ 6,200\\ 22,135\\ 13,950\\ 25,020\\ 12,140\\ 38,050\\ 12,140\\ 38,050\\ 12,140\\ 38,050\\ 12,347\\ 11,550\\ 23,320\\ 67,605 \end{array}$	$\begin{array}{c} 18,507\\ 3,717\\ 10,550\\ 11,852\\ 5,746\\ 0,493\\ 4,305\\ 10,017\\ 3,235\\ 4,267\\ 3,200\\ 11,047\\ 4,663\\ 8,370\\ 2,330\\ 10,620\\ 10,620\\ 10,825\\ 28,840\\ \end{array}$
Sebastian County	2, 694	198, 825	66, 952	2, 854	17, 778	32, 566	43, 051	15, 791	9, 850	9, 988	B, 759, 160	2, 099, 564	1, 416, 667	332, 297
Bass Little township	$\begin{array}{c} 101\\ 79\\ 86\\ 148\\ 76\\ 107\\ 221\\ 149\\ 170\\ 76\\ 71\\ 111\\ 93\\ 106\\ 49\\ 110\\ 62\\ 139\\ 59\\ \end{array}$	$\begin{array}{c} 7,095\\ 8,631\\ 7,391\\ 8,516\\ 6,192\\ 8,510\\ 14,382\\ 11,163\\ 3,661\\ 7,124\\ 6,685\\ 7,179\\ 5,498\\ 6,698\\ 9,685\\ 7,871\\ 7,607\\ 5,448\\ \end{array}$	$\begin{array}{c} 2, 199\\ 2, 520\\ 3, 000\\ 4, 661\\ 2, 412\\ 3, 082\\ 4, 400\\ 3, 249\\ 5, 057\\ 1, 543\\ 1, 764\\ 1, 804\\ 3, 360\\ 1, 327\\ 1, 767\\ 2, 480\\ 1, 883\\ 2, 502\\ 1, 652\\ \end{array}$	57 129 36 253 108 164 321 135 33 39 134 274 159 56 115 104 59 83	593 434 405 217 382 86 87 1,947 1,344 903 599 142 948 238 633 800 1,702 985 952 551	$\begin{array}{c} 1, 293 \\ 1, 609 \\ 1, 019 \\ 2, 690 \\ 2, 690 \\ 2, 680 \\ 2, 620 \\ 1, 226 \\ 419 \\ 456 \\ 1, 496 \\ 410 \\ 1, 448 \\ 1, 039 \\ 2, 003 \\ 396 \\ 757 \\ 863 \\ 1, 884 \\ 778 \end{array}$	$\begin{array}{c} 2,020\\ 3,100\\ 1,028\\ 2,374\\ 1,028\\ 2,107\\ 3,292\\ 1,932\\ 1,932\\ 1,932\\ 0,107\\ 1,623\\ 0,107\\ 0,2701\\ 0,2701\\ 0,2701\\ 0,2701\\ 1,633\\ 1,331\\ 1,331\\ \end{array}$	$\begin{array}{c} 198\\ 563\\ 2, 295\\ 208\\ 54\\ 155\\ 774\\ 887\\ 128\\ 359\\ 271\\ 1, 186\\ 12\\ 2, 109\\ 896\\ 464\\ 5\\ 99\end{array}$	463 216 98 28 85 137 815 1,042 614 101 497 40 223 248 433 648 961 76 338	272 699 159 52 207 69 669 1,373 139 247 139 247 139 257 318 1,908 257 318 1,9441 616	$\begin{array}{c} 210, 150\\ 160, 250\\ 169, 530\\ 471, 900\\ 241, 350\\ 362, 220\\ 399, 225\\ 130, 000\\ 164, 700\\ 129, 165\\ 316, 655\\ 100, 415\\ 234, 130\\ 250, 100\\ 123, 080\\ 413, 700\\ 137, 780\\ \end{array}$	$\begin{array}{c} 70, 870\\ 52, 650\\ 49, 200\\ 129, 150\\ 62, 775\\ 84, 800\\ 131, 400\\ 131, 400\\ 39, 930\\ 39, 930\\ 39, 930\\ 42, 320\\ 47, 605\\ 55, 840\\ 73, 075\\ 84, 080\\ 36, 800\\ 131, 120\\ 48, 400\\ \end{array}$	$\begin{array}{c} 51,380\\ 37,590\\ 35,475\\ 84,150\\ 42,903\\ 54,705\\ 96,375\\ 46,350\\ 85,800\\ 25,209\\ 38,825\\ 31,750\\ 32,830\\ 45,575\\ 37,475\\ 52,185\\ 21,365\\ 90,100\\ 30,060\\ \end{array}$	$\begin{array}{c} 10,730\\ 10,285\\ 7,168\\ 16,845\\ 10,825\\ 10,010\\ 12,713\\ 24,955\\ 7,707\\ 7,165\\ 9,730\\ 10,035\\ 4,401\\ 10,650\\ 10,920\\ 15,455\\ 6,255\\ \end{array}$

.

NUMBER OF FARMS, FARM ACREAGE, AND SPECIFIED FARM VALUES, BY COUNTIES AND MINOR CIVIL DIVISIONS: 1930-Continued

TRANSPORTATION (IN TRANSPORTATION CONTRACTOR CONTRACT														
	Num-	A LL	land in Fa	RMS, AP	MIL 1, 191	60, CLA981	FIED ACCO	RDING T	O USE IN	1929	SPECIFIE	D FARM VA:	LUES, APRIL	1, 1930
County and Minow Ciait	ter of farms A pril 1, 1930	All land in farms		rop lan. Crop failure	i Idle or fallow	P Plaw- able	Wood- land	nd All other	Wood- land not used for pasture		Farm land and buildings	All farm buildings	Farmers' dwellings	Farm imple- ments and ma- chinery
a a constanta do a como consta que que sugar		(ocres)	(acres)	(acres)	(acres)	(acres)	(acres)	(астев)	(acres)	(acres)	(dollars)	(dollar8)	(dollars)	(dollars)
Sebastian County- Continued. Frairie township. Regers township. Superior township. Upper township. Washbur township. Washburn township. White Oak township.	849 94 107 151 85 47	7, 334 6, 104 7, 088 6, 417 5, 842 9, 377 3, 674	2, 375 1, 683 2, 683 2, 788 1, 913 2, 619 1, 239	82 151 75 130 94 19	457 717 815 637 270 417 555	361 896 333 676 1,607 1,947 671	2, 171 842 1, 683 1, 984 1, 984 1, 984 1, 251 1, 914 1, 488	342 1, 151 677 13 320 899 1, 251	172 335 644 95 47 1, 151 343	384 320 194 149 304 336 117	249, 930 168, 745 244, 475 302, 850 1, 049, 700 204, 050 85, 550	80, 575 54, 780 82, 025 71, 075 833, 125 52, 785 17, 965	53, 900 35, 280 <i>55, 420</i> 44, 700 247, 200 27, 055 12, 500	12, 205 16, 765 11, 307 8, 865 56, 842 6, 909 3, 465
Sevier County	8, 216	157, 092	60, 807	1, 829	16, 190	10, 781	88, 255	6, 541	40, 185	9, 524	4, 182, 872	1, 071, 880	791, 850	223, 088
Bear Creek township Bear Lomond township Beark hort township Chear Creek township Lefferion township Mimeral township Menree township Paraelita township Paraelita township Baline township Saline township Washington township	278 98 42 534 66 213 151 60 151 60 138 220	16,042 5,479 8,520 36,967 6,544 5,632 12,668 17,062 8,159 27,349 10,825 13,382	4,373 3,156 1,052 14,796 1,392 006 1,909 4,738 1,737 7,909 3,465 8,190	94 35 23 394 14 139 100 34 55 216 67 108	1, 812 158 371 3, 543 440 646 1, 955 1, 273 213 3, 410 731 1, 568	1, 887 335 181 3, 143 972 1, 201 597 467 290 1, 224	3, 364 1, 097 416 5, 486 492 1, 026 1, 750 3, 151 335 3, 516 654 1, 968	748 340 412 571 123 681 1,002 124 1,983 81 470	3,071 230 531 7,838 3,971 1,564 3,856 4,000 38 8,873 4,499 1,714	693 122 524 1,256 164 571 1,445 1,633 	$\begin{array}{c} 533,550\\ 179,245\\ 67,550\\ 1,201,511\\ 114,370\\ 44,920\\ 261,586\\ 507,235\\ 104,650\\ 646,390\\ 211,420\\ 310,445\end{array}$	186, 625 42, 630 16, 875 264, 235 27, 250 16, 170 90, 915 109, 420 22, 760 107, 340 49, 645 79, 105	$\begin{array}{c} 132, 900\\ 34, 960\\ 11, 675\\ 185, 770\\ 20, 005\\ 12, 380\\ 69, 335\\ 82, 365\\ 20, 500\\ 130, 915\\ 36, 935\\ 54, 050\\ \end{array}$	$\begin{array}{c} 28, 923\\ 10, 087\\ 8, 110\\ 01, 246\\ 6, 670\\ 2, 721\\ 14, 298\\ 17, 720\\ 6, 285\\ 34, 152\\ 14, 935\\ 22, 041 \end{array}$
Sharp County		£31, 384	62, 738	1, 013	12, 990	20, 164	\$4, 928	7, 860	82, 064	18, 625	8, 270, 238	1, 033, 590	875, 125	266, 780
Big Creek township Big Rock township Cave township Davidson township Highland township Johnson township Johnson township Lave Cresk township Margan township Margan township Margan township Margan township Bichwoods township Sirawberry township Sirawberry township Swillivan township Union township	95 87 114 108 83 45 83 45 87 80 121 145 121 145 179 249 57	$\begin{array}{c} 11, 838\\ 11, 848\\ 8, 309\\ 13, 218\\ 8, 552\\ 8, 340\\ 12, 360\\ 4, 723\\ 7, 847\\ 16, 124\\ 14, 785\\ 16, 785\\ 14, 063\\ 16, 366\\ 23, 665\\ 24, 665\\ 23, 665\\ 23, 665\\ 23, 745\\ 3, 772\\ \end{array}$	$\begin{array}{c} 2,945\\ 3,065\\ 3,065\\ 2,923\\ 1,930\\ 1,210\\ 2,101\\ 1,302\\ 2,245\\ 2,302\\ 2,123\\ 3,626\\ 4,867\\ 5,264\\ 1,936\\ 6,707\\ 2,950\\ 1,473\\ \end{array}$	24 195 2 32 25 62 37 37 29 46 52 64 115 28 207 110 143	802 466 344 689 113 25 569 358 969 588 969 588 969 588 969 588 969 588 969 588 962 899 548 962 899 548 962 899 548 962 899 548 962 899 548 962 899 548 962 899 548 962 899 549 549 549 549 549 549 549 549 549 5	1, 108 1, 132 1, 307 1, 128 201 201 201 205 767 767 767 767 767 767 767 767 767 427 624 429 908 1, 669 2, 459 385 4, 845 905 1, 155	1,092 2,276 1,248 1,524 3,970 1,544 3,970 1,547 3,972 2,111 2,675 2,259 2,111 2,649 1,644 2,311 1,771 1,661	216 375 108 221 151 551 149 23 103 216 682 704 251 710 231 1,031 1,371 1,371 783 32	$\begin{array}{c} 5,255\\ 1,975\\ 1,878\\ 5,166\\ 9511\\ 8,354\\ 788\\ 3,420\\ 4,459\\ 6,856\\ 9,276\\ 5,520\\ 4,699\\ 2,028\\ 4,699\\ 2,028\\ 4,699\\ 2,028\\ 4,932\\ 1,852$	$\begin{array}{c} 333\\ 2,246\\ 337\\ 1,555\\ 1,256\\ 376\\ 376\\ 376\\ 376\\ 376\\ 376\\ 376\\ 37$	$\begin{array}{c} 202,500\\ 150,710\\ 146,345\\ 125,100\\ 215,700\\ 149,450\\ 150,000\\ 52,083\\ 98,610\\ 139,650\\ 164,220\\ 165,255\\ 218,710\\ 331,150\\ 214,415\\ 115,690\\ 214,415\\ 115,690\\ 211,995\\ 80,475\end{array}$	59, 170 48, 725 39, 250 38, 935 75, 575 58, 800 42, 225 19, 875 28, 670 42, 040 44, 150 46, 730 66, 425 93, 525 83, 015 35, 400 142, 400 46, 780 21, 900	$\begin{array}{c} 38,060\\ 30,905\\ 27,060\\ 23,465\\ 45,225\\ 39,150\\ 28,240\\ 13,510\\ 18,335\\ 25,440\\ 28,285\\ 27,690\\ 28,285\\ 27,690\\ 28,285\\ 27,690\\ 24,2050\\ 52,050\\ 60,200\\ 24,575\\ 106,670\\ 30,125\\ 13,915 \end{array}$	$\begin{array}{c} 17,362\\ 15,160\\ 26,746\\ 7,682\\ 9,052\\ 6,605\\ 6,605\\ 6,805\\ 6,805\\ 4,425\\ 14,862$
Stane County		171, 896	81, 062	1, 331	8, 056	7, 843	13, 009	3, 294	67, 302	41, 999	1, 848, 015	580, 152	352, 615	129, 061
Bellmare township Blue Mounfain township Bryan township Chalybeate Springs town- ship	21 109 28 31	2, 871 11, 091 5, 479	674 2, 644 412	14 91 60	214 504 102	200 613 163	434 1, 125 364	212 234 3	677 5, 180 1, 148	386 700 3, 227	42, 850 201, 180 39, 760	13, 485 62, 440 14, 125	10, 325 41, 000 <i>9</i> , 150	1,355 17,080 2,005
Cove township. Faris township. Flag township. Franklin township. Haris township. Haris township. Hirson township. Jones township. Liberty township. Liberty township.	51 68 38 68 55 50 16 7 48 7	4, 447 4, 714 4, 6, 620 7, 290 4, 469 7, 290 4, 469 1, 7, 621 7, 625	026 678 1,759 621 1,425 822 1,174 351 1,060	76 35 34 38 18 20 1	193 303 184 226 299 285 122 101 114 6	242 299 287 113 330 131 240 513 3 347	164 1,066 1,619 241 317 150 309 264 518	240 190 215 290 55 78 10	1,795 1,082 1,937 2,983 4,508 2,149 2,795 3,905 4 358	1, 277 1, 020 586 118 187 2, 984 95 141 1, 272 3, 537	26, 700 57, 490 57, 490 82, 150 88, 660 50, 125 61, 620 35, 080	$\begin{array}{c} 8,225\\ 16,150\\ 14,065\\ 15,025\\ 25,925\\ 24,425\\ 6,060\\ 10,050\\ 4,505\\ 100\end{array}$	$\begin{array}{c} 5,520\\ 10,900\\ 10,930\\ 9,975\\ 17,500\\ 16,515\\ 4,010\\ 5,085\\ 8,226\\ 8,200\\ \end{array}$	1, 170 5, 440 5, 560 2, 170 4, 965 6, 281 2, 030 2, 097 1, 019
Red River township Redstripe township Richwoods township Rossing Ear township Rorie township Smart township Swiamore township	87 59 67 35 15 35	5, 996 7, 131 6, 323 9, 281 4, 910 2, 160 5, 967 9, 772	1, 948 740 1, 108 984 1, 884 793 231 606 1, 677	61 63 215 80 45 42 42 42 42 30 38 26	171 180 397 225 382 68 35 507 88	425 161 376 489 291 106 71 235 879	446 851 388 400 902 414 84 838	192 20 327 191 32 20 20	3, 350 4, 291 2, 585 3, 838 5, 168 3, 378 1, 330 533	1,032 130 1,735 116 577 89 416 3,722	54, 300 69, 990 54, 560 74, 000 176, 600 81, 100 17, 990 38, 450	14, 100 21, 540 19, 800 18, 955 19, 525 44, 080 11, 825 3, 875 13, 825	7,600 16,095 14,100 14,075 12,050 27,335 7,540 2,530 7,475	5, 365 4, 200 8, 449 2, 175 5, 153 16, 887 3, 095 1, 285 1, 560
Timbo township Turkey Creek township Union township Walkace township Washington township Wilson township.	70 63 71 42 32 27	7, 486 8, 818 8, 240 5, 192 4, 494 5, 872	2, 140 1, 131 1, 238 1, 228 648 631	28 7 66 66 77 52	207 92 648 76 293 174	353 503 410 236 51 216	1,008 318 349 281 281 99	11 40 97 11 11 322	6, 148 1, 424 189 8, 022 3, 197 308 20	227 2, 317 6, 538 2, 310 97 2, 825 4, 338	88, 535 86, 120 66, 690 78, 625 79, 365 44, 350 41, 685	26, 947 27, 955 22, 825 22, 165 22, 750 9, 725 15, 900	18, 300 20, 380 12, 875 15, 000 17, 425 5, 975 9, 725	7, <i>350</i> 8, 514 5, 560 <i>5</i> , 217 4, 765 8, 263 1, 400
Daian County Boons township	8, 404 239	233, 182 13, 249	77, 485	1, 683	16, 306	11,400	15, 918	8, 483	94, 370	12, 587	7, 234, 933	2, 403, 160	1, 843, 033	603, 393
Cernie tewnedip RI Dorado tewnship Franklie tewnship Garner tewnship Harrison tewnship Henderson tewnship Jackson tewnship Jackson tewnship Lapite tewnship	242 506 116 205 205 225 214	17, 243 34, 472 11, 682 11, 682 11, 707 14, 163 13, 617 20, 454 22, 476 22, 674	4, 500 11, 263 2, 915 4, 183 4, 183 4, 183 4, 183 6, 705 7, 191 9, 907	51 577 311 112 46 94 31 10 18 237	384 1, 713 2, 047 1, 188 462 684 1, 740 1, 998 1, 145 649	95 514 2, 551 562 491 306 414 730 525 \$, 821	245 391 2, 083 836 2, 174 733 1, 019 1, 223 813 2, 930	909 466 1, 345 191 449 514 1, 219 632 122 1, 031	5,870 6,763 11,491 5,200 3,580 6,927 4,273 8,445 11,700 2,540	446 2,250 1,681 678 412 945 386 621 962 1,039	200, 415 249, 040 1, 790, 520 398, 445 310, 209 310, 650 443, 727 413, 790 608, 365 765, 125	94, 925 77, 965 670, 765 151, 250 90, 132 105, 610 147, 900 106, 285 174, 640 273, 656	76, 475 57, 340 525, 170 111, 200 65, 206 73, 835 115, 530 81, 935 130, 835 208, 800	26, 280 24, 505 126, 985 31, 160 31, 028 30, 763 33, 546 33, 039 45, 385 80, 688

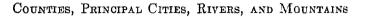
NUMBER OF FARMS, FARM ACREAGE, AND SPECIFIED FARM VALUES, BY COUNTIES AND MINOR CIVIL DIVISIONS: 1930—Continued

		ALL L	AND IN FAI	MS, APR	IL 1, 1930,	, CLASSIFI	ED ACCOR	DING TO	USE IN I	929	SPECIFIED	FARM VAL	UES, APRIL	1, 1930
COUNTY AND MINOR CIVIL	Num: ber of farms		c	rop land	1	Pa	sture lan	1	Wood-	A11		•		Farm
DIVISION	A pril 1, 1930	All land in farms	Crops	Crop	Idle or	Plow-	Wood-	All	land not used for pasture	other land in farms	Farm land and buildings	All farm buildings	Farmers' dwellings	imple- ments and ma-
		(acres)	harvested (acres)	failure (acres)	fallow (acres)	able (acres)	land (acres)	other (acres)	(acres)	(acres)	(dollars)	(dollars)	(dollars)	chinery (dollars)
Union County— Continued. Smackover township Tubal township Van Buren township Wesson township Wilmington township	185 133 236 111 156	12, 153 5, 814 21, 134 6, 481 11, 373	3, 364 2, 999 5, 269 2, 130 3, 268	57 6 116 13 82	578 243 1, 577 284 414	470 64 461 63 273	777 620 683 273 518	393 259 781 158 14	5, 225 1, 437 11, 737 3, 092 6, 090	1, 289 186 510 408 714	525, 155 188, 855 456, 167 135, 975 348, 495	191, 045 67, 255 116, 847 27, 780 107, 125	142,000 54,105 96,192 23,310 81,040	51, 340 19, 655 22, 449 9, 095 37, 475
Van Buren County	2, 184	227, 394	63, 245	1, 338	15, 676	14, 979	28, 431	7, 905	84, 354	11, 466	8, 368, 523	1, 166, 616	791, 540	256, 342
Archey Valley township Barnett township Cadron township Cadron township Cargile township Choctaw township Cleveland township Craig township Craig township Griggs township Griggs township Hartsugg township Holly township Liberty township Liberty township Red River township Red River township Washington township Washington township Washington township White Oak township	87 125	$\begin{array}{c} 6, 451\\ 13, 527\\ 18, 506\\ 10, 282\\ 7, 373\\ 11, 984\\ 20, 601\\ 12, 661\\ 9, 225\\ 18, 971\\ 3, 6824\\ 5, 882\\ 11, 983\\ 6, 824\\ 1, 983\\ 1, 1983\\ 6, 543\\ 11, 143\\ 7, 615\\ 12, 184\\ 5, 306\end{array}$	$\begin{matrix} 1,802\\ 5,337\\ 6,500\\ 2,638\\ 3,687\\ 1,442\\ 5,147\\ 4,158\\ 3,287\\ 4,510\\ 1,624\\ 4,911\\ 1,263\\ 3,214\\ 3,213\\ 3,204\\ 3,214\\ 3,213\\ 1,442\\ 1,708\\ 3,204\\ 3,213\\ 1,442\\ 1,710\\ 858\end{matrix}$	33 96 142 24 7 19 78 188 68 60 50 61 50 61 85 16 2600 31 55 2400 16 16	305 1,638 1,892 1,437 701 827 277 707 1,033 814 341 198 545 347 286 245 347 286 245 301 1,011 802 976 552	207 1, 365 2, 238 1, 238 890 474 830 907 712 90 825 204 111 111 111 111 111 111 111 1	$\begin{array}{c} 460\\ 1, 231\\ 909\\ 930\\ 0\\ 885\\ 061\\ 1, 885\\ 061\\ 3, 048\\ 2, 372\\ 2297\\ 1, 230\\ 1, 230\\ 1, 055\\ 1, 967\\ 1, 055\\ 1, 967\\ 200\\ 1, 141\\ 1, 708\\ 2, 317\\ 354\\ 655\\ 1, 76$	$\begin{array}{c} 42\\ 212\\ 977\\ 365\\ 68\\ 144\\ 477\\ 1,736\\ 289\\ 116\\ 10\\ 55\\ 180\\ 890\\ 55\\ 180\\ 828\\ 448\\ 509\\ 865\\ 168\\ 254\\ 168\\ 254\\ 96\\ 136\end{array}$	$\begin{array}{c} 3, 638\\ 3, 254\\ 3, 254\\ 4, 311\\ 691\\ 9, 074\\ 4, 312\\ 1, 675\\ 1, 691\\ 1, 675\\ 3, 242\\ 1, 675\\ 3, 242\\ 3,$	84 294 1,344 783 257 259 1,044 471 300 864 471 300 869 47 1,470 48 40 285 180 860 860 860 860 860 860 860 860 860 8	$\begin{array}{c} 70,700\\ 257,420\\ 281,280\\ 123,870\\ 115,555\\ 212,793\\ 64,800\\ 303,170\\ 211,090\\ 332,630\\ 25,900\\ 54,208\\ 64,850\\ 161,360\\ 61,450\\ 63,475\\ 226,400\\ 190,700\\ 174,775\\ 81,950\\ 87,475\\ 52,550\\ \end{array}$	21, 025 87, 525 100, 925 46, 800 34, 175 77, 250 10, 529 75, 950 10, 350 10, 350 10, 350 10, 350 16, 890 16, 890 16, 590 15, 755 14, 555 67, 000 80, 800 24, 675 25, 680	$\begin{array}{c} 12,460\\ 59,065\\ 76,375\\ 85,550\\ 24,350\\ 51,820\\ 11,485\\ 51,675\\ 37,1315\\ 51,675\\ 37,135\\ 83,150\\ 5,950\\ 10,105\\ 12,750\\ 13,800\\ 11,300\\ 8,260\\ 48,300\\ 11,300\\ 8,260\\ 42,850\\ 53,125\\ 39,950\\ 15,525\\ 14,950\\ \end{array}$	4, 345 226, 385 10, 670 13, 557 21, 626 3, 300 19, 247 13, 532 19, 547 19, 547 18, 532 19, 540 19, 547 18, 532 14, 180 3, 252 4, 357 4, 940 16, 953 7, 995 4, 940 8, 260 8, 260
Washington County	4, 838	453, 855	141, 133	6, 788	34, 813	32, 561	103, 809	27, 243	86, 912	20, 596	19, 111, 452	5, 794, 173	8, 722, 910	888, 362
Boston township	$\begin{array}{c} 238\\ 136\\ 16\\ 16\\ 109\\ 59\\ 171\\ 146\\ 18\\ 118\\ 135\\ 160\\ 119\\ 95\\ 89\\ 92\\ 92\\ 92\\ 92\\ 92\\ 74\\ 74\\ 126\\ 86\\ 109\\ 92\\ 92\\ 92\\ 128\\ 74\\ 128\\ 86\\ 210\\ 192\\ 92\\ 10\\ 154\\ 77\\ 138\\ 71\\ 138\\ 134\\ 199\\ 919\end{array}$	$\begin{array}{c} 11,010\\ 22,435\\ 16,418\\ 17,370\\ 17,498\\ 8,269\\ 11,367\\ 7,549\\ 11,367\\ 11,367\\ 11,307\\ 18,461\\ 11,109\\ 8,854\\ 10,718\\ 6,429\\ 10,718\\ 6,429\\ 10,410\\ 9,475\\ 36,301\\ 12,797\\ 9,118\\ 13,014\\ 8,759\\ 13,014\\ 8,759\\ 14,541\\ 18,322\\ 11,661\\ 5,139\\ 15,731\\ 7,774\\ 8,638\\ 10,683\\ 33,158\\ 10,683\\ 10,$	2, 635 2, 987 2, 360 3, 131 2, 906	$\begin{array}{c} 37\\ 89\\ 228\\ 105\\ 72\\ 72\\ 72\\ 72\\ 72\\ 72\\ 72\\ 72\\ 72\\ 72$	$\begin{array}{c} 512\\ 2,507\\ 1,378\\ 1,524\\ 679\\ 294\\ 1,003\\ 653\\ 8611\\ 694\\ 954\\ 780\\ 0\\ 1,432\\ 557\\ 780\\ 1,432\\ 587\\ 780\\ 304\\ 584\\ 1,670\\ 804\\ 780\\ 907\\ 1,025\\ 928\\ 928\\ 928\\ 928\\ 928\\ 928\\ 928\\ 928$	$\begin{array}{c} 285\\ 2,834\\ 327\\ 1,304\\ 1,723\\ 121\\ 474\\ 474\\ 380\\ 1,039\\ 1,673\\ 1,123\\ 1,249\\ 5,1,123\\ 1,249\\ 5,1,123\\ 1,249\\ 5,1,123\\ 1,249\\ 5,1,123\\ 1,249\\$	$\begin{array}{c} 2,293\\ 4,536\\ 5,546\\ 3,296\\ 1,287\\ 1,287\\ 3,284\\ 1,287\\ 3,284\\ 1,287\\ 3,284\\ 3,228\\ 1,385\\ 1,287\\ 3,244\\ 3,228\\ 1,385\\ 1,287\\ 3,415\\ 2,317\\ 1,391\\ 1,479\\ 3,415\\ 2,937\\ 3,415\\ 2,937\\ 3,415\\ 2,937\\ 3,415\\ 2,937\\ 3,415\\ 2,937\\ 3,415\\ 2,937\\ 3,415\\ 2,937\\ 3,415\\ 2,937\\ 3,415\\ 2,937\\ 3,415\\ 2,937\\ 3,415\\ 2,937\\ 3,415\\ 2,937\\ 3,557\\ 2,367\\ 1,320\\ 1,320\\ 1,320\\ 2,367\\ 2,367\\ 1,320\\ 1,$	$\begin{array}{c} 640\\ \mathbf{l}, 824\\ \mathbf{l}, 424\\ \mathbf{l}, 424\\ \mathbf{l}, 424\\ \mathbf{l}, 786\\ 661\\ \mathbf{l}, 824\\ \mathbf{l}, 182\\ \mathbf{l},$	682 334 4, 595 2, 305 973 3, 881	756 212 395 248 200 482 151 386	$\begin{array}{c} 143, 555\\ 457, 150\\ 595, 900\\ 1, 416, 222\\ 100, 470\\ 143, 300\\ 328, 810\\ 328, 810\\ 328, 810\\ 328, 810\\ 328, 810\\ 328, 810\\ 328, 810\\ 328, 810\\ 328, 810\\ 328, 810\\ 328, 320\\ 337, 450\\ 655, 900\\ 337, 450\\ 653, 900\\ 337, 450\\ 333, 900\\ 335, 900\\ 335, 900\\ 335, 900\\ 335, 900\\ 335, 900\\ 335, 900\\ 335, 900\\ 335, 900\\ 335, 900\\ 335, 900\\ 335, 900\\ 334, 700\\ 334, 700\\ 334, 750\\ 334, 7$	$\begin{array}{c} 47, 845\\ 121, 125\\ 187, 576\\ 434, 495\\ 54, 355\\ 43, 495\\ 54, 150\\ 219, 450\\ 1107, 035\\ 130, 430\\ 136, 420\\ 130, 430\\ 136, 420\\ 130, 430\\ 13$	63, 025 70, 875 546, 020 162, 279 96, 450 83, 073 30, 345 41, 400 85, 750 39, 495 73, 450 86, 445	$\begin{array}{c} 9, 272\\ 16, 432\\ 41, 210\\ 57, 145\\ 11, 294\\ 6, 875\\ 10, 264\\ 5, 610\\ 45, 765\\ 30, 976\\ 21, 473\\ 20, 440\\ 28, 563\\ 34, 042\\$
White County		368, 583	156, 686	4, 543	26, 329	29, 160	68, 680	9, 183			10, 666, 580	8, 649, 480		782,907
Albion township Antioch township Bald Knob township Big Creek township Cadron township Chrisp township Chrisp township Clay township Clay township Coffey township Coffey township Coddwell township Crosby township Denmark township Des Arc township Des Arc township Des Arc township Carner township Francure township Garner township Garner township Garner township Garner township	$\begin{array}{c} 91\\ 225\\ 171\\ 88\\ 2\\ 122\\ 76\\ 39\\ 39\\ 39\\ 39\\ 39\\ 39\\ 39\\ 39\\ 39\\ 39$	3, 614 8, 206 15, 600 10, 530 6, 313 11, 414 5, 782 3, 604 12, 554 5, 770 4, 529 4, 438 7, 74 10, 491 9, 651 9, 304 2, 210 6, 914 4, 470	$\begin{array}{c} 4, 105\\ 7, 021\\ 5, 834\\ 2, 912\\ 4, 425\\ 2, 358\\ 3, 313\\ 1, 758\\ 5, 584\\ 2, 049\\ 1, 650\\ 1, 650\\ 1, 651\\ 2, 874\\ 5, 091\\ 1, 2, 778\\ 3, 887\\ 1, 088\\ 2, 195\end{array}$	337 59 447 183 10 13 45 10 	935 457 567 1,161 649 735 326 598 416 - 668 219 884 1,173 602 219 884	136 1,100 803 424 683 2,035 667 314 662 1,428 201 606 157 712 805 805 712 866 805 218 2213 160	$ \begin{array}{c} 718\\ 532\\ 4, 397\\ 1, 378\\ 525\\ 251\\ 2, 091\\ 148\\ 1, 455\\ 2, 512\\ 729\\ 991\\ 2, 153\\ 1, 249\\ 2, 121\\ 2, 153\\ 1, 249\\ 2, 121\\ 2, 153\\ 1, 249\\ 3, 124\\ 2, 153\\ 1, 249\\ 3, 124\\ 2, 133\\ 1, 249\\ 3, 124\\ 2, 143\\ 3, 124\\ 3, $	$\begin{array}{c} 47\\ 61\\ 424\\ 395\\ 135\\ 125\\ 222\\ 205\\ 199\\ 100\\ 600\\ 399\\ 225\\ 124\\ 100\\ 367\\ 100\\ 367\\ 100\\ 422\\ 124\\ \end{array}$	$\begin{array}{c} 908\\ 908\\ 1,173\\ 978\\ 873\\ 2,230\\ 942\\ 1,959\\ 347\\ 2,138\\ 971\\ 2,138\\ 971\\ 780\\ 1,050\\ 2,001\\ 2,263\\ 2,263\\ 2,263\\ 4,48\end{array}$	809 727 382 224 165 338 245 1,107 132 138 152 308 321 306 321 306 387 75 5 138	84,775 195,250 707,800 300,010 142,000 248,850 192,445 69,850 221,990 145,125 97,850 159,520 221,710 248,175 239,100 55,800 191,230 74,710	210, 540 80, 235 53, 550 91, 400 81, 200 87, 525 22, 150 87, 525 40, 675 42, 550 32, 800 52, 876 82, 250 70, 055 69, 750 15, 800 559, 250		43, 510 17, 495 9, 815 21, 540 26, 710 26, 710 26, 770 4, 798 28, 696 7, 425 9, 440 6, 025 17, 625 30, 640 18, 176 14, 705 3, 440 9, 615

NUMBER OF FARMS, FARM ACREAGE, AND SPECIFIED FARM VALUES, BY COUNTIES AND MINOR CIVIL DIVISIONS: 1930-Continued

$ \begin{array}{c ccccccccccccccccccccccccccccccccccc$	er and ns buildi es) (dolla: (dolla: 26 781, 03 381, 80 226, 50 761, 13 100, 13 100, 146, 10 131, 77 190, 146, 10 136, 146, 10 4385, 13 234, 1 59, 3 49, 4 49, 4 49, 4 49, 4 49, 5 49	d All fail ings buildin (dollar (dollar (rs) (dollar (1) (dollar (1)	ngs dwelling (s) (dollars) 05 203, 771 25 98, 572 90 235, 775 25 41, 744 50 65, 150 90 16, 175 26 32, 625	s ments and ma- chinery (dollars) 5 29,501 5 28,045 5 15,200 6 62,320 6 18,603 1 11,304 5 770
$ \begin{array}{c c c c c c c c c c c c c c c c c c c $	(dol/a) 26 781, 03 381, 80 226, 50 761, 13 106, 77 190, 141, 77, 90 443, 90 433, 453, 454, 31 234, 323, 323, 324, 59, 349,4 349,4	$\begin{array}{c ccccccccccccccccccccccccccccccccccc$	$\begin{array}{c ccccccccccccccccccccccccccccccccccc$	(dotlars) 28, 501 5 28, 045 5 15, 300 6 2, 320 5 18, 603 11, 304 5 5770
$ \begin{array}{ c c c c c c c c c c c c c c c c c c c$	$\begin{array}{c ccccccccccccccccccccccccccccccccccc$	$\begin{array}{c ccccccccccccccccccccccccccccccccccc$	$\begin{array}{c ccccccccccccccccccccccccccccccccccc$	5 29, 501 5 28, 045 5 15, 300 6 62, 320 5 18, 603 11, 304 11, 304
$ \begin{array}{ c c c c c c c c c c c c c c c c c c c$	$\begin{array}{c c c c c c c c c c c c c c c c c c c $	$\begin{array}{c c c c c c c c c c c c c c c c c c c $	25 98, 57 00 35, 48 90 235, 775 25 41, 745 50 55, 150 90 16, 175 25 32, 625	28,045 15,300 62,320 18,603 11,304 5,770
	$\begin{array}{c c c c c c c c c c c c c c c c c c c $	$\begin{array}{c c c c c c c c c c c c c c c c c c c $	25 98, 57 00 35, 48 90 235, 775 25 41, 745 50 55, 150 90 16, 175 25 32, 625	28, 045 15, 300 62, 320 18, 603 11, 304
$ \begin{array}{c ccccccccccccccccccccccccccccccccccc$	$\begin{array}{c c c c c c c c c c c c c c c c c c c $	$\begin{array}{c c c c c c c c c c c c c c c c c c c $	25 98, 57 00 35, 48 90 235, 775 25 41, 745 50 55, 150 90 16, 175 25 32, 625	28, 045 15, 300 62, 320 18, 603 11, 304
$\begin{array}{c c c c c c c c c c c c c c c c c c c $	$ \begin{array}{c ccccccccccccccccccccccccccccccccccc$	710 321, 8 405 66, 8 230 71, 2 700 26, 0 120 47, 4 200 55, 1 285 102, 5 560 146, 1 095 107, 9	$\begin{array}{c c c c c c c c c c c c c c c c c c c $	15, 300 62, 320 18, 603 11, 304 5, 770
$\begin{array}{ c c c c c c c c c c c c c c c c c c c$	$\begin{array}{c c c c c c c c c c c c c c c c c c c $	$ \begin{array}{c c c c c c c c c c c c c c c c c c c $	$\begin{array}{c ccccccccccccccccccccccccccccccccccc$	18,603 11,304 5,770
$ \begin{array}{c ccccccccccccccccccccccccccccccccccc$	$\begin{array}{c ccccccccccccccccccccccccccccccccccc$	$\begin{array}{c ccccccccccccccccccccccccccccccccccc$	50 55, 150 90 16, 175 25 32, 625	11, 304
$ \begin{array}{c ccccccccccccccccccccccccccccccccccc$	$\begin{array}{c ccccccccccccccccccccccccccccccccccc$	$\begin{array}{c ccccccccccccccccccccccccccccccccccc$	25 32, 625	0 5.770
$ \begin{array}{c ccccccccccccccccccccccccccccccccccc$	99 453, 2 13 454, 4 34 323, 0 76 385, 4 33 90, 7 13 234, 9 71 59, 3 77 349, 4	$\begin{array}{c c c c c c c c c c c c c c c c c c c $		10,290
$ \begin{array}{c ccccccccccccccccccccccccccccccccccc$	13 454, 4 34 323, (56 385, 4 33 90, 7 13 234, 9 14 59, 3 17 349, 4	560 146, 1 095 107, 9		8, 440
$ \begin{array}{c ccccccccccccccccccccccccccccccccccc$	76 385, 4 53 90, 7 18 234, 9 1 59, 3 17 349, 4	095 107, 9	75 99.750	14, 195 30, 740
$ \begin{array}{c ccccccccccccccccccccccccccccccccccc$	3 90,7 8 234,9 1 59,3 7 349,4		76 70,903	10 050
Machine Adverter	1 59,8 7 349,4	745 29, 3	15 17,735	19, 230
$ \begin{array}{c ccccccccccccccccccccccccccccccccccc$	7 349,4		50 55,160	18,009
$ \begin{array}{cccccccccccccccccccccccccccccccccccc$		400 92, 8	66, 355	3, 580 19, 815
Velvet Ridge township	8 252,1 0 257,6	150 80,63 600 93,10	50, 865 64, 300	14, 983
	3 623, 3	350 227, 60	0 169, 305	16, 205 33, 488
3, 680 2, 889 174 735 574 2, 109 67 2, 226 26		280 35,50 225 87,22	0 19,505 5 02,675	8, 230 18, 209
Woodruff County	8, 471, 7	722 1, 631, 64	7 1, 165, 075	510
Angusta township				518, 579
Contrast (of Wisserth)	l 542.4	40 88,72	5 59, 670	109,208
Caney township 131 15,596 4,229 227 2,289 1,125 1,655 387 4,759 73 Cotton Plant township 392 11,651 10,917 73	541,9 401,5	30 153,92 10 88,75	122, 275	23, 818 35, 508
	802, 4	10 168 16	5 190 800	27, 814 48, 960
$\begin{array}{c c c c c c c c c c c c c c c c c c c $	1,074,27	75 167.800	112,615	67, 772
Treeman township 213 7,284 6,130 43 507 65 2,562 222 Parden township 213 7,284 6,530 43 4 337	135,91	10 89, 710	4, 200 23, 130	4,945 14,874
Point township 234 11, 342 4, 514 330 1, 422 89 1, 981 56 5, 473 685		70 109.220	1 00 101	32,620
4 hite River have shipe in the second	650, 77	777 190,350	137,890 (56, 275 35, 765
<i>a</i> , 200 146 59 3, 072 83 2, 183 409	117, 67 733, 05	$\begin{array}{cccccccccccccccccccccccccccccccccccc$	14,065 86,322	35, 765 6, 240 55, 280
Yell Gounty 3, 123 226, 113 102, 203 2, 995 11, 042 23, 595 40, 154 11, 693 31, 266 13, 267 20 Mathican Low raship 105 10, 336 4, 705 77	7, 625, 33	33 1, 787, 223	1, 124, 827	819, 000
STORE WITH BARRING ALL OF THE	337, 71	10 88 175	-l <u></u> !	
$\begin{array}{c ccccccccccccccccccccccccccccccccccc$	1 248,95	50 78,150	56, 300 47, 050	20, 085 8, 320
44 5,082 1,715 303 295 1,275 191	272, 350 47, 840	60 70,225 10 16,300	48.535	10, 990
Tany [16] Tomming and 1, 021 4, 020 45 372 339	179,660	34,080	24,905	3, 635 4, 718
263 17, 257 8, 059 77 1, 151 2, 050 3, 050 454 35 407	105, 17(158, 450	0 44, 325	15, 370 22, 760	7, 495 6, 460
Max wine township 148 994 970 er 1, 102 000	631,400 89,500	0 162,425	108, 585	29, 760
67 4, 309 2, 229 55 146 613 333 12 1, 448 35	88,600	0 24,850	13,170	1,675 4,105
	139,100 470,200	0 40.050	26, 350	4,845
Tawally Hill Low maining. 145 1 400 2 742 22 15 926 982 331 964	515,690	6 75,403	80,450	20, 050 14, 534
71 6 (225 1, 338 126 239 1, 037 075 3, 481 711	146, 885 306, 906	5 60, 525 6 83, 375	41,415	8, 585
Aution 5000 million 40 (94 (11 + 10 + 10 + 10 + 10 + 10 + 10 + 10	118,780	25,425	57, 640 17, 585	26, 405 4, 085
1.342 + 1.343 + 0.000 + 1.000 + 107 + 0.542 = 3.036 + 27 + 116 + 0.000 + 118 + 182 + 233 + 134	20, 600 149, 685	7,125	4,375	095
62 $5,272$ $2,031$ $1,07$ $2,723$ 526 490 150 $2,901$	417,410	105,500	31, 205 46, 090	13,050 8,710
Suntain township 100 2,272 2,001 67 629 330 605 218 733 600 raire fow nship 5,521 2,339 102 666 262 1,099 298 3,119 99 8,421 9,571 102 666 262 1,099 298 3,119	286,070	94, 315 32, 325	71, 215 17, 508	8.352
and Keartin thownship 43 3.601 1.337 72 576 357 2.353 108 311 612	149, 685 417, 410 286, 070 107, 938 107, 515	36,080	23,055	2, 861 7, 465
7,836 2,841 51 109 564 251 1,020 109	199,170 63,500	1 54.175	28, 075 9, 270	14, 530
14 1.030 100 102 1.22 1.216 1.921 1.791 500 104	220, 700	54, 025	36, 015	2, 525 6, 995
	209, 348 25, 500	3 775	81, 137 2, 150	6, 310
360 $3,674$ $3,699$ 10 230 197 607 284 $1,070$ 100	229, 100 74, 820	52,280	34,065	795 10, 866
2400 16, 673 8, 114 166 678 587 1, 892 424 387 167 688	285, 230	24, 170 65, 725	17,075 43,900	4, 795 13, 330
1.14 366 445 555 73 96 358 366	161, 150 1, 155, 400	1 46 805 1	28, 115 72, 800	5, 474

CALIFORNIA





NUMBER OF FARMS, FARM ACREAGE, AND SPECIFIED FARM VALUES, BY COUNTIES AND MINOR CIVIL DIVISIONS: 1930

ggyddy gan a far annan ar far yw yn		LIA	LAND IN F	ARMB, A	.rail 1, 11	an, classi	MED ACCO	BDING TO	USE IN 1	929	SPECIFIE	D FARM VAL	DES, APRIL 1	, 1930
DIVISION COUNTY AND MINOR CIVIL .	Num- ber of farms April 1, 1939	All land in farms	Crops har-	rep land Crop	Idie or	Plow-	Wood-	All other	Wood- land not used for pas-	All other land in farms	Farm land and buildings	All farm buildings	Farmers' dwellings	Farm imple- ments and ma- chinery
:			vested	failure	fallow	able (gcr88)	(acres)	(acres)	ture (acres)	(acres)	(dollars)	(dollars)	(dollars)	(dollars)
FRE STATE	185, 676	(actes) 30, 442, 581	(ocres) 6, 549, 967	(acres) 293, 486	(acres) 1,546,549	3,075,362		12,969,581	556, 749	1,505,081	3,419,470,764	443, 316, 190	257, 042, 770	135,741,36
Alameda County	2, 627	315, 848	86, 884	1, 588	7, 393	02, 941	25, 855	121, 676	1, 718	7, 798	52, 965, 126	9, 268, 273	4, 986, 170	1, 996, 67
lameda township Prosfiya (ownship Eden township durray township Dakland township Peasanton township Washington township	43	232 697 47, 605 160, 002 444 48, 205 58, 663	214 355 18, 560 28, 779 440 12, 822 25, 714	2 3%1 562 415	2 32 758 5,016 742 843	10 80 7, 555 37, 867 10, 244 7, 185	149 4, 203 14, 755 4, 859 1, 889	13, 033 70, 033 18, 388 20, 222	1 1,006 114 37 560	4 77 1, 909 2, 876 4 1, 093 1, 835	284, 550 856, 700 20, 594, 699 6, 389, 988 380, 762 7, 410, 309 17, 048, 118	37, 300 225, 000 4, 979, 345 975, 375 35, 077 689, 150 2, 327, 026	22, 500 47, 800 2, 625, 050 535, 210 5, 500 315, 360 1, 384, 750	3, 9/ 11, 5(760, 84 815, 65 12, 65 170, 2/ 721, 7(
Alpine County	19	11, 539	1, 718	62	50	1, 665	1, 050	8, 714	724	2, 552	428, 855	67, 640	41, 220	23, 10
Pownship 1	19	11, 530	1, 718	62	50	1, 665	1,050	3, 714	724	. 2, 552	428, 855	67, 640	41, 220	23, 10
Amador County		\$18, 719	0, 874	719	9, 512	59, 747	148, 868	80, 946	1, 803	9,050	6, 259, 483	809, 247	426, 184	213, 87
Fwp. 1, Jackson Fwp. 2, Ione Fwp. 3, Velsano Fwp. 4, Sutter Creek Fwp. 5, Flymouth	41	26, 219 108, 304 18, 158 76, 151 84, 686	1, 383 3, 675 493 968 3, 455	72 219 187 223 15	328 477 1,063 410 1,084	13, 394 11, 157 3, 392 7, 770 24, 034	3, 444 78, 382 4, 941 44, 214 17, 887	4, 548 12, 306 4, 300 22, 368 86, 664	233 1, 214 100 256	2, 817 2, 289 2, 508 98 1, 338	508, 239 2, 616, 817 274, 800 1, 129, 722 1, 729, 905	100, 750 286, 352 77, 700 103, 360 241, 085	77, 279 121, 810 39, 850 54, 700 132, 545	16, 17 76, 71 8, 73 26, 84 85, 20
Butte County	2, 603	619, 584	155, 160	8, 208	59, 106	78, 295	95, 767	200, 367	7, 483	20, 248	48, 302, 761	7, 415, 168	4, 385, 675	2, 804, 09
Biggs township Chico township Durham township Cridley township Kimshew township Oroville township	386 556 164	58, 914 207, 562 132, 240 63, 651 13, 765 143, 512	23, 818 49, 124 37, 332 29, 893 1, 764 12, 899	887 970 10 538 126 967	16, 496 10, 973 16, 470 9, 411 625 5, 131	15, 556 16, 000 15, 571 13, 530 427 17, 211	68 26, 376 38, 317 1, 705 3, 367 25, 934	1, 184 96, 859 21, 412 5, 730 3, 387 71, 795	966 409 157 2, 702 3, 199	905 5, 894 2, 719 2, 687 1, 277 6, 760	5,030,110 15,129,517 8,343,060 10,562,411 1,236,540 8,001,123	772, 775 2, 805, 514 1, 101, 236 1, 556, 240 320, 275 1, 359, 123	437, 650 1, 381, 840 621, 210 898, 710 217, 790 828, 475	444, 24 750, 51 616, 61 622, 39 54, 63 315, 68
Calaveras County	481	870, 970	12, 105	801	5, 127	34, 330	158, 484	136, 621	8,072	20, 477	6, 315, 996	1, 162, 645	704, 045	265, 21
Twp. 1, San Andreas Twp. 2, Makelumne Hill Twp. 3, Murphys Twp. 4, Angels Twp. 5, Jenny Lind Twp. 6, West Point	41 76 129	63, 241 51, 145 47, 990 102, 532 79, 736 26, 326	2, 142 1, 716 1, 081 2, 543 3, 359 1, 276	255 150 100 18 217 61	1, 597 61 777 1, 385 1, 266 41	4, 211 5, 065 2, 333 8, 883 11, 211 2, 627	38, 876 21, 303 20, 288 19, 690 37, 990 15, 287	8, 385 19, 343 21, 491 64, 459 20, 522 2, 421	2, 165 699 1, 539 1, 002 405 2, 262	5, 610 2, 808 381 4, 552 4, 775 2, 851	$\begin{array}{r} 1,113,188\\866,410\\754,630\\1,128,610\\1,924,668\\528,490\end{array}$	260, 325 168, 400 118, 100 178, 520 284, 750 152, 550	164, 045 97, 050 65, 000 93, 825 188, 975 95, 150	55, 16 30, 20 40, 45 87, 58 76, 71 25, 10
Colusa County	894	481, 604	151, 689	8, 595	55, 883	99, 710	95, 786	66, 872	983	7, 758	88, 797, 599	3, 977, 160	2, 033, 110	1, 778, 48
Colusa township Williams township	306 588	112, 671 268, 933	66, 570 85, 662	2, 198 1, 337	5, 466 49, 857	28, 524 71, 186	2, 141 93, 645	4, 331 62, 541	610 373	2,831 4,922	14, 028, 890 19, 768, 643	1, 835, 845 2, 141, 315	924, 450 1, 108, 660	790, 52 987, 95
Contra Costa County		379, 338	121, 841	5, 474	17, 403	56, 386	17, 646	145, 972	2, 825	12, 291	49, 590, 350	7, 485, 155	4, 840, 880	2, 391, 51
Township 1	108 38 21 1142 82 142 82 24 34	21, 241 47, 886 62, 820 36, 545 15, 067 23, 236 23, 236 23, 422 11, 412 12, 233 24, 677 55, 021	4, 172 8, 387 19, 777 4, 960 56 6, 860 18, 263 1, 580 1, 338 2, 091 20, 028 20, 028 20, 028	111 247 157 176 1 426 723 148 305 5 1,373	343 764 736 1, 647 1, 230 4 2, 832 2, 015 218 139 285 2, 989	$\begin{array}{c} 3,771\\ 5,135\\ 16,887\\ 3,807\\ 2,425\\ 1,436\\ 2,117\\ 3,410\\ 2,560\\ 4,731\\ 4,518\end{array}$	4, 563 8, 769 3, 644 127 1, 805 1, 111 711 1, 067 620 295	7, 789 26, 971 19, 790 8, 419 5, 881 33 10, 447 11, 546 4, 805 6, 516 15, 344 23, 748	3 1 17	$\begin{array}{c} 473\\ 1,743\\ 1,079\\ 1,464\\ 630\\ 16\\ 429\\ 631\\ 237\\ 295\\ 1,023\\ 2,070\\ \end{array}$	2, 546, 400 7, 248, 400 5, 507, 925 8, 040, 650 2, 282, 570 268, 200 2, 051, 975 4, 672, 070 2, 915, 975 854, 280 904, 092 4, 034, 208	$\begin{array}{c} 558,784\\ 1,308,826\\ 708,005\\ 1,546,600\\ 131,950\\ 138,000\\ 806,575\\ 604,640\\ 288,706\\ 87,000\\ 163,000\\ 437,875\\ 53,300\end{array}$	$\begin{array}{c} 328, 550\\ 848, 060\\ 357, 295\\ 1, 023, 500\\ 86, 040\\ 57, 100\\ 267, 300\\ 290, 150\\ 146, 905\\ 52, 000\\ 116, 080\\ 211, 880\\ \end{array}$	$\begin{array}{c} 137, 46\\ 294, 24\\ 267, 10\\ 405, 01\\ 51, 01\\ 19, 18\\ 120, 48\\ 246, 98\\ 90, 86\\ 21, 67\\ 46, 45\\ 233, 08\end{array}$
Tewnship 15 Tewnship 16 Tewnship 17 All øtber minor sivil filvi-	11 291	2, 429 38, 999	1, 113 26, 589	105 1, 700	386 4, 260	477 3, 984	845	402 1,438	544	943 1, 180	231, 730 222, 000 7, 161, 875	53, 300 32, 700 959, 995	16, 800 15, 700 514, 500	17,60 4,50 423,34
All plater ministr given mivi- sions (2) ¹	5	4, 825	513		80	1, 115	89	2, 803		135	48,000	13, 500	8, 600	2,70
Del Norte County	150	36, 905	4,810	50	207	9, 158	3, 908	7, 578	5, 953	5, 306	3, 701, 740	582, 700	807, 700	197, 07
Creacent township Klamath township Staith River township	. 19 24 28	20, 791 6, 351 9, 825	2, 812 656 1, 392	37 8 10	135 60 12	5, 685 1, 162 2, 341	1, 982 1, 087 839	3, 240 2, 262 2, 071	4, 033 695 1, 225	2, 897 470 1, 933	2, 196, 550 657, 490 847, 700	342,100 98,900 141,700	201,700 35,650 70,350	108, 17 43, 95 44, 95
Eldorada Connty		\$94, 518	14, 038	784	4, 874	30, 445	142,016	110, 747	12, 236	9, 670	10, 608, 289	2, 111, 047	1, 312, 095	550, 60
Colona township Consutances township Diamond Springs town-	1	21, 643 55, 118	1, 643 559	103 11	614 267	2, 814 5, 862	8, 177 41, 960	7, 055 5, 407	212 840	1, 025 212	1, 137, 070 800, 600	245, 225 103, 200	135, 525 56, 175	82, 72 13, 40
ahip Georgetown township Green waad township Kelsey township Lake Valley tewnship Mountain fewnship	117 77 61 29 13	23, M8 15, 499 22, 110 5, 679 16, 899 8, 499	1, 343 843 1, 587 594 218	6 31 130 24	94 153 1, 209 323	3, 481 1, 062 2, 673 435 51	14, 159 7, 008 9, 974 2, 408 16, 656	3, 078 3, 915 5, 005 1, 825	1, 053 1, 563 484 45 98	379 924 448 225 88	593, 210 487, 960 730, 961 156, 660 190, 108	146, 810 139, 710 163, 610 50, 200	86, 810 95, 825 89, 645 33, 700	46, 00 26, 30 37, 20 9, 72 5, 20
Mud Forings township Piacer tile township Salmon Falls township While Oak township ¹ Townships 2 and 12.	. 124 . 214 . 49	58, 998 16, 850 19, 595	1, 736 3, 848 645 1, 624	26 257 151 21 34	305 917 662 70 200	587 7.031 1.277 3.184 1.986	690 28, 183 3, 131 8, 841 829	6, 328 17, 382 744 3, 944 55, 664	305 1, 373 5, 554 509	40 2, 119 1, 488 2, 368 354	204, 520 1, 327, 590	28, 800 34, 600 266, 322 711, 635 02, 885 158, 050	8,400 22,000 160,680 496,825 30,700 89,750	5, 24 8, 9 67, 8 208, 5 9, 2 35, 2

NUMBER OF FARMS, FARM ACREAGE, AND SPECIFIED FARM VALUES, BY COUNTIES AND MINOR CIVIL DIVISIONS: 1930—Continued

				U	11151	JNS: 19	J30C(ontinue	1	1				
		ALL	LAND IN F.	ARMS, A	PRIL 1, 19	80, CLASSIF	HED ACCOR	IDING TO I	USE IN 19	29	8PECIFIEI) FARM VALU	ES, APRIL 1,	1930
COUNTY AND MINOR CIVIL	Num- ber of farms April 1, 1930	All land in farms	Crops har- vested	Crop failure	Idle or fallow	Piow- able	Wood- land	All other	Wood- land not used for pas- ture	All other land in farms	Farm land and buildings	All farm buildings	Farmers' dwellings	Farm imple- ments and ma- chinery
		(acres)	(acres)	(acres)	(acres)	(acres)	(acres)	(acres)	(acres)	(acres)	(dollars)	(dollars)	(dollars)	(dollars)
Fresno County1	10, 334	1, 493, 477	418, 417	34, 194	89, 277	102, 223	70,094	725, 471	3,020	50, 781	142, 982, 077		14, 188, 302	7, 274, 588
Township 1	408 889 2, 131 788 727 84 833 1, 121 305 1, 134 64 275 280 251 198 584 5	252, 977 101, 076 76, 009 31, 780 35, 313 381, 818 97, 401 80, 697 12, 132 140, 430 61, 435 71, 632 71, 632 72, 650 12, 701 48, 488 8, 822 57, 751 395	67, 847 37, 340 45, 305 23, 956 21, 041 22, 307 32, 478 44, 093 9, 068 10, 065 37, 243 3, 312 5, 380 10, 965 23, 109 7, 449 17, 203 16	6,422 1,272 1,364 511 289 15,363 284 1,417 44 812 291 1,84 38 3,518 62 342	16, 055 13, 333 4, 333 2, 656 3, 991 15, 431 2, 788 7, 915 3, 468 3, 373 3, 758 1, 016 3, 909 1, 916	$\begin{array}{c} 7,758\\ 2,435\\ 10,078\\ 1,314\\ 3,185\\ 6,226\\ 18,853\\ 13,565\\ 13,565\\ 13,565\\ 13,565\\ 15,763\\ 3,834\\ 7,957\\ 4,193\\ 4,193\\ 4,5\\ 1,066\\ 82\\ 5,824\\ \hline\end{array}$	8,438 1,213 637 18 18 187 104 20,841 2,448 27 11,980 3,071 463 7 7 196 79 351	$\begin{array}{c} 139, 365\\ 41, 782\\ 7, 801\\ 1, 204\\ 4, 526\\ 321, 595\\ 321, 595\\ 321, 595\\ 321, 595\\ 88, 120\\ 1, 206\\ 88, 120\\ 1, 206\\ 88, 120\\ 1, 206\\ 88, 120\\ 1, 206\\ 88, 120\\ 1, 206\\ 88, 120\\ 1, 206\\ 88, 120\\ 1, 206\\ 88, 120\\ 1, 206\\ 88, 120\\ 1, 206\\ 88, 120\\ 1, 206\\ 1,$	2 105 100 30 22 16 13 4 2,060 131 337 86 26 55 	7,090 3,586 6,296 6,2001 2,072 2,528 3,430 4,445 3,747 2,548 4,445 5,747 5,552 4,428 4,789	$\begin{matrix} 14, 726, 609\\ 10, 816, 224\\ 22, 006, 485\\ 8, 681, 642\\ 7, 902, 106\\ 6, 747, 640\\ 13, 734, 070\\ 15, 739, 490\\ 3, 582, 340\\ 3, 733, 417\\ 14, 169, 890\\ 997, 665\\ 2, 511, 375\\ 4, 622, 438\\ 4, 485, 265\\ 3, 063, 220\\ 5, 425, 230\\ 3, 845\end{matrix}$	891,655 2,063,455 4,199,805 1,888,271 1,842,881 2,875,100 2,375,100 335,048 2,275,160 335,048 2,275,453 151,050 321,485 731,505 604,770 901,095 1,500	$\begin{array}{c} 407, 045\\ 1, 881, 750\\ 2, 767, 112\\ 1, 275, 600\\ 1, 116, 430\\ 70, 220\\ 1, 241, 290\\ 1, 524, 035\\ 634, 322\\ 172, 223\\ 172, 223\\ 1, 398, 845\\ 89, 425\\ 203, 320\\ 564, 356\\ 806, 025\\ 405, 900\\ 569, 195\\ 1, 200\\ \end{array}$	$\begin{array}{c} 614, 248\\ 506, 832\\ 9002, 802\\ 491, 640\\ 422, 901\\ 254, 887\\ 840, 143\\ 785, 700\\ 236, 721\\ 109, 772\\ 804, 688\\ 68, 167\\ 105, 975\\ 336, 244\\ 270, 450\\ 258, 168\\ 259, 805\\ 1, 450\\ \end{array}$
	1, 463	586, 411	154, 918	3, 090	58, 825	140, 289	95, 189	116, 589	7, 222	10, 289	38, 230, 411	5, 337, 254	2, 585, 918	2, 350, 259
Township 1 Township 2 Township 3 Township 4 Township 5 Township 6 Township 7 Township 7	106 607 82 367 182 14 79 26	20, 976 72, 250 120, 973 181, 158 51, 621 18, 982 96, 073 24, 378	14,993 19,792 6,512 53,779 30,698 1,346 26,315 1,483	325 396 969 1,169 77 75 17 62	1, 561 6, 841 5, 485 24, 352 5, 882 823 13, 232 649	1, 705 5, 705 24, 015 56, 115 10, 934 4, 491 34, 684 2, 640	1, 432 16, 004 44, 045 9, 004 587 11, 441 600 12, 076	299 21, 078 38, 982 29, 341 894 640 20, 926 4, 429	4 19 80 4,975 477 1,667	657 2,415 885 2,423 2,072 166 299 1,372	4, 972, 860 8, 871, 320 2, 215, 212 11, 809, 226 5, 808, 709 409, 080 3, 569, 069 574, 935	363, 670 1, 765, 929 216, 030 1, 723, 215 784, 010 45, 600 365, 550 73, 250	188, 473 982, 625 82, 805 746, 665 404, 150 25, 900 124, 800 30, 500	208, 768 483, 690 88, 600 792, 510 494, 246 16, 950 234, 995 30, 500
Humboldt County	2,045	797, 160	37, 804	1,082	7,045	71, 569	220, 200	355, 483	58, 220	45, 757	33, 074, 680	8,011,061	3,078,815	1, 603, 368
Briceland township Bucksport township Klamath township Mad River township Matchlever township Orleans township Pacific township Rohnerville township Scotia township Bouth Fork township Trable Bluft township Trinidad township Van Duzen township	30 108 93 199 69 22 30 371 225 148 54 96 132 296 102	34,453 44,110 4,868 34,450 103,428 82,845 3,212 96,707 19,610 34,828 85,758 18,631 30,725 32,877 170,649	$\begin{array}{c} 337\\ 1, 447\\ 713\\ 2, 260\\ 2, 080\\ 1, 720\\ 241\\ 8, 158\\ 4, 678\\ 2, 135\\ 1, 013\\ 3, 094\\ 1, 924\\ 4, 932\\ 2, 066\\ \end{array}$	$\begin{array}{c} 22\\ 98\\ 50\\ 57\\ 4\\ 12\\ 327\\ 21\\ 122\\ 158\\ 5\\ 40\\ 82\\ \end{array}$	$\begin{array}{c} 407\\ 874\\ 52\\ 501\\ 187\\ 127\\ 124\\ 1,757\\ 570\\ 403\\ 451\\ 518\\ 302\\ 218\\ 454\\ \end{array}$	$\begin{array}{c} 1,516\\ 6,815\\ 1,761\\ 3,771\\ 11,560\\ 4,477\\ 66\\ 12,631\\ 1,63\\ 2,983\\ 1,173\\ 7,815\\ 2,588\\ 4,995\\ 5,936\\ \end{array}$	19, 544 10, 261 942 8, 697 33, 236 12, 593 1, 135 12, 207 4, 243 8, 279 11, 820 798 18, 331 7, 521 70, 593	9, 178 16, 286 817 12, 344 47, 126 46, 127 50, 118 2, 163 16, 104 61, 524 4, 777 2, 989 4, 436 81, 283	1, 388 586 3, 410	172 3, 450 6, 154 5, 470 84 2, 642 3, 351 1, 548 8, 267 885 1, 176	392,977 1,719,710 1,110,928 970,845 1,233,869 1,621,330 1,42,700 8,479,000 3,115,140 1,356,415 1,285,886 3,002,870 1,842,375 4,713,400 2,083,635	26, 650 316, 525 191, 530 200, 761 263, 585 33, 800 1, 224, 680 739, 200 281, 405 194, 150 496, 500 338, 540 994, 900 330, 535	22, 276 186, 500 168, 725 119, 290 85, 080 163, 800 24, 080 662, 675 399, 525 171, 650 76, 600 194, 050 184, 185 510, 400 129, 980	$\begin{array}{c} 15, 125\\ 91, 865\\ 41, 137\\ 69, 325\\ 50, 272\\ 82, 950\\ 10, 525\\ 407, 338\\ 164, 035\\ 90, 966\\ 54, 457\\ 143, 130\\ 98, 678\\ 216, 349\\ 67, 217\\ \end{array}$
Imperial County	3, 176	403, 665	284, 842	5, 674	45, 418	14, 167	657	11,606	1, 475	39, 824	62, 874, 056	3, 970, 818	2, 792, 964	8, 359, 778
Brawley township Calipatia township El Centro township Hanlon township Holtrille township Holtrille township Laguna township Niland township Silsbee township Westmoreland township All other minor evil divisions (2) ¹ .	354 184 473 109 66 522	66, 724 45, 044 58, 911 32, 479 4, 914 8, 133 61, 426 49, 724 8, 236 16, 211 20, 971 27, 945 2, 945	52, 849 28, 336 44, 350 24, 569 3, 740 6, 659 41, 701 33, 209 5, 125 9, 384 13, 132 21, 200 399	465 421 408 58 1 1,241 823 92 657 363 408	$\begin{array}{c} 7, 142 \\ 4, 408 \\ 8, 392 \\ 3, 267 \\ 522 \\ 581 \\ 4, 390 \\ 6, 546 \\ 659 \\ 4, 332 \\ 3, 169 \\ 1, 850 \\ 160 \end{array}$	4, 304 45 1, 634 2, 004 2, 565 40 782 70 850		1, 365 4, 704 9 10 4, 274 25 174 18 160 867	10 76 464 - 2 138 4 771	2, 817 - 5, 703 2, 501 2, 501 2, 501 326 7, 574 6, 462 1, 301 - 1, 056 - 4, 219 - 3, 378	11, 781, 289 7, 399, 855 5, 993, 550 7, 030, 202 623, 022 1, 409, 350 9, 612, 520 8, 625, 153 9, 612, 520 8, 625, 153 9, 612, 520 8, 627, 117 5, 412, 633 114, 000	610, 290 26, 555 78, 320 769, 945 439, 520 135, 485 87, 600 200, 270 214, 756	380, 428 398, 510 154, 825 463, 225 20, 025 46, 130 534, 075 318, 205 83, 230 64, 150 145, 585 156, 626 7, 950	164,404
Inyo County	218	94, 567	12, 350	408	2, 475	3, 699		53, 009	286	22, 342	13, 559, 584			262, 848
Township 1 Township 2 Township 3 Township 4 Township 5	10 25	51, 595 25, 039 6, 693 10, 102 1, 138	8, 404 2, 54 58: 76/ 50	80 8 110 5 54	483 357 423	969 21 8 846		22, 917 17, 504 4, 805 7, 417 355	280	- 3,456 817	9, 122, 454 2, 673, 300 609, 000 1, 086, 180 68, 600	30, 500 79, 150	24,400 41,425	191, 308 28, 705 7, 925 28, 310 6, 600
Kern County		1, 706, 625	149, 50	6, 372	33, 80	50, 256	105, 502							
Township 1 Township 2 Township 3 Township 4 Township 5 Township 5 Township 9 Township 10 Township 11 Township 11 Township 13 Township 15 All other minor civil divi- sions (3) 1		28, 041 39, 281 135, 454 221, 457	7, 90 75 12, 85 37, 61 14 73 53 1, 21 66, 09	$\begin{array}{c ccccccccccccccccccccccccccccccccccc$	5, 02 2, 34 41 10 9, 67 5 1, 84 19	$\begin{array}{c ccccccccccccccccccccccccccccccccccc$	76, 950 2, 970 14, 130 430 63 	49, 72: 52, 40 469, 32 41, 99 1, 11 18, 39 - 37, 37 130, 06	1 164 3	5,570 1,724 1,724 5,570 5,500 </td <td>10, 373, 300 6, 302, 420 6, 302, 421 685, 300 847, 000 9, 027, 900 11, 917, 641 392, 844 578, 800 154, 000 9, 27, 942, 689 801, 311 27, 942, 689 24, 500</td> <td>$\begin{array}{c ccccccccccccccccccccccccccccccccccc$</td> <td>$\begin{array}{cccccccccccccccccccccccccccccccccccc$</td> <td>399,197 221,775 18,045 1,600 73,565 1,019,960 20,550 50,500 7,500 9,200 1,171,274</td>	10, 373, 300 6, 302, 420 6, 302, 421 685, 300 847, 000 9, 027, 900 11, 917, 641 392, 844 578, 800 154, 000 9, 27, 942, 689 801, 311 27, 942, 689 24, 500	$\begin{array}{c ccccccccccccccccccccccccccccccccccc$	$\begin{array}{cccccccccccccccccccccccccccccccccccc$	399,197 221,775 18,045 1,600 73,565 1,019,960 20,550 50,500 7,500 9,200 1,171,274
		· Palo Ver	de and Pic	acho to	wnships.				t t	ownships?	6, 7, and 12,			

50		nu 1911 1914 - A 24	AG	RIC	ULT	URE	L—CA ed fa	LIF RM V	ORN ALUES	1A 3, by (COUNTIE	S AND	MINOR	CIVIL
50 NUMBER OF FAR	MS, F	ARM A	JREAG	е, А.	PRIL 1, 194	SONS:	1930-	Continu	use in 19	29	SPECIFIEI) FARM VALU	JES, APRIL 1	1030
	Num	ALL		arms, a rop land			asture lan		Wood- land		Farm land		Farmers'	Farm imple-
	ber of farms April 1, 1990	All land in farms	Crops har-	Crop failure	Idle or fallow	Plow-	Wood-	All other	not used for pas- ture	All other land in farms	and buildings	All farm buildings	dwellings	ments and ma- chinery
			vested				(acres)	(acres)	(acres)	(acres)	(dollars)	(dollars)	(dollars)	(dollars)
بور مورد و در المراجع		(nerth)	(acres)	(acres)	(scres) 52, 516	(acres) 17, 903	3,078	297, 995	660	16, 917	38, 950, 696	4, 362, 208	2, 612, 275	2, 248, 091
Kings County	2, 156	575, 428 22, 294	175, 829	19, 733 876	1,963	2, 328	234	1, 671	53	2,032 3,741	5, 391, 150 8, 773, 060	859, 895 398, 061 1, 700, 875	574, 030 112, 535	277, 975 525, 552
A rmena township Corceran township Hanford township Lemoore township	92 988 732	150, 01 1 120, 938 281, 253	63, 681 31, 346 60, 335	6 2, 634 7, 217	22,800 5,272 22,481	1, 010 3, 630 10, 935	160 1, 014 1, 665	52, 613 70, 503 173, 208	551 56	6, 008 5, 136	10, 096, 788 14, 680, 698	1, 408, 377	1, 091, 255 834, 455	597, 820 846, 744
Luke County	1, 087	240, 445	21, 69 5	1,009	2,910	19, 569	51, 447	91, 647	13, 223	29,945	18,083,720	2, 654, 690 414, 525	1, 692, 250 219, 900	108, 580
Township 1	174 86	95, 049 46, 1835	6, 250 4, 335	311 355	1, 089 794	5, 472 3, 604	9, 518 12, 611	64, 402 8, 862 8, 958	2,462 3,492 2,300	5, 536 12, 882 730	2, 872, 550 1, 800, 805 3, 045, 840	196, 250 535, 950	125, 400 319, 950	78, 415 132, 625
Township 1 Township 2 Township 3 Township 4 Township 4 Township 5	178 371 246	42, 186 26, 927 29, 157	6, 778 7, 368 6, 964	76 108 159	122 496 409	6, 287 2, 974 1, 232	17, 935 3, 805 7, 578	8, 938 6, 850 2, 575	3, 411 1, 558	1, 915 8, 882	5, 084, 425 5, 280, 100	896, 300 611, 665	639, 850 387, 150	227, 747 226, 019
Lasuen County	478	473, 268	61, 464	8, 514	16, 334	21, 361	63, 492	294, 051	1, 631	6, 421	9, 963, 619	1, 800, 670	918, 920	613, 79
Ris Vailey township	100	105, 255 290, 251	19,009 33,543	276 6,741	6, 913 5, 371	3, 577 14, 326	4, 986 57, 419	68, 868 166, 946	620 1, 011	3, 006 2, 892	1, 935, 310 7, 203, 629	317, 550 1, 373, 650	133, 850 733, 870	138, 61 407, 23
Heney Lake township All other minor civil divi- sions (2)	318 54	77, 762	6, 910	1, 497	4, 050	3, 458	1, 087	60, 237		523	824, 680	109, 470	51, 200	67, 94
Las Angeles County	14 059	527, 124	230, 965	8,041	28, 990	49, 113	10, 054	131, 710	2,016	67, 132	477, 943, 028	49, 654, 932		9, 334, 01
Alamitos Lownship	23	3, 691 70, 243	1, 816 18, 578	575 1, 284	349 3, 695	733 1, 224	14	55 22, 146 1, 488	54 400	$163 \\ 23,248 \\ 1,199$	4,773,840 10,563,405 21,005,148	31, 605 1, 131, 870 2, 461, 068	13, 175 697, 760 1, 750, 041	24, 10 373, 25 465, 24
Azusa township Boverly Hills township	478 4	18,417	7, 235 15 3, 912	180	694 435	555 817	1,661 116	1, 400	30	283	239, 100 3, 773, 700 2, 269, 770	43, 100 212, 600 287, 220	16,000 42,700 178,280	1, 35 75, 50 45, 64
Birby township Burbank township Calabasas township	97	5, 949 849 14, 003	824 4, 100	11	61 190	112 825	125	7, 880	118	141 711 384	2, 269, 770 2, 689, 056 6, 189, 045	339, 945 508, 600	221,000 346,125	74,90
Compton township	235 792	3,010 15,654	2,016 10,268	118	211 952 661	301 2, 147 1, 065	20	51 1,074 15		1,072	25, 979, 297 11, 309, 670	3, 264, 440 246, 405	2, 517, 635 143, 120	698,98 124,20
Domingner township Downsy township	262 583	7,723 8,199 9,073	5, 524 5, 436 7, 100	118	659 734	1,005 394 400	2 36	82 49	49	1, 259 599	16, 798, 755 15, 303, 597	1, 848, 030 1, 757, 141	1, 165, 900 981, 905	412,70 461,27 168,74
El Monte township Fairmant township Cardena township	4 155	45, 434 3, 839	11, 038 2, 502	1, 515	6, 180 222	4, 321 708	5, 125	10, 968	635	5, 652 307	3,906,662 7,081,025	386, 225 590, 550 134, 025	226, 593 289, 345 62, 900	1 103.60
Chendale to waship	31	668 3, 268	283 2,436	29		84		3 70		199 304	1, 610, 100 6, 490, 435 353, 000	584, 680 17, 150	331, 623 600	17, 10 73, 12 13, 50
La Brea township La Crescenta township	3	181 4, 763	174	61		118	60	5 500	233	2, 799 154	3,907,000 6,746,150	583, 840 280, 370	380,770 146,420	53, 2 121, 5
Long Beach township	288	14, 679 558	8, 573 429	14	36	26 38 7,252	7	5, 500 8, 173		10.096	1, 710, 000 114, 308, 228	60, 300 12, 078, 855	36, 250 6, 443, 052	11,6
Los Angeles township Malibu township	. 5	88, 275 18, 317 4, 648	56, 435 1, 420 2, 385	100	10	15, 835	310	763		189 941	17,641,300 9,882,448	116, 175	999,003	21, 2 110, 3
Monrovia township Montebelle township National Home township.	4 111	1, 423 231	1, 130 1, 130 122	80	80	11		8	3	116 5	4, 543, 351 194, 451	669,003 18,950	251,744	99,7
Norwalk township	. 570	14,260	5, 596 2, 985		946	$1,545 \\ 452$	116 3	669	75	1,780	18, 454, 395	1, 672, 610 3, 975, 902	2,745,110	398, 0 350, 5 64, 4
Redoucto township Rewland township	- 1,80 - 5985	23, 293	1, 819 15, 399	265		21 1,894	1, 345	2,607		240 960 498	3, 133, 750 22, 972, 422 13, 305, 005	161, 920 2, 052, 783 514, 475	109, 315 1, 445, 389 280, 275	497, 0 194, 5
San Antonio township	- 268 _ 273	5, 967	2, 401 4, 177 42	1 19	133	78 28 147	1 2	27 577			12, 658, 480	1, 230, 716 141, 800	955, 232	302,1
Ban Pernando township Ban Gabriel township Ban Jose township		4,995	2, 044	1 . 1	1 203	458		1,780 8,066	2	402	9, 808, 930 32, 686, 864	2, 162, 380 4, 518, 080	1, 143, 525 3, 063, 615	682.2
Santa Monica township] 6	49	4.	3						4 2	218, 900 68, 000	6, 550 300	4,950	1 2.0
Soledad township South Pasadena township	- 93 17	22, 670 174	3, 62 12	6 6	i 10			11,678		. 32		289, 450 34, 300 249, 260	22, 350	98, 1 6, 7 149, 8
Venice township Whittier township All other minor ofvil divs. (20, 996	1, 47 15, 79 10	5 8	77 5 1,482 3	14 1,499 3,000	194	. 40 532 47,000	2 20	187 1,329 - 7	4, 689, 000 40, 352, 225 295, 000	3, 584, 689	1 4, 314, 044	1 040,4
Madera County	1, 529	626, 537	107, 81			91, 142	58, 596	231, 05			27, 932, 089	3, 048, 383	1, 704, 437	
Township 2 Township 3 Township 4 Township 5		1 238, 946 1 131, 199	8, 32	7 81 7 49	7 43, 375 4 9, 536	43, 868	5,456	67,02	3	. 2, 773 1, 378	15, 321, 648 2, 796, 238	1, 495, 627	7 883, 207 183, 525	852, 5 104, 5
Fowherstep a											947, 138			
Bolinas township	23	1 21, 785	74	17	9 140	1, 217	1,115	9,06	7 3,97	2 5, 615	710,695	79,850	34,750	
Nicasio township Novato township Point Rayes township San Antonio township Sanashito township Tomalas township	22 4 - 01 9	2 38, 906 7 53, 409 9 27, 260 8 20, 712 1 11, 827	7, 52 3, 22 2, 14 1, 72	14 2 12 13 1 18 0	9 144 17 544 2 166 8 21 19 471 10 471 15 18	9,030 6,143 2,88 2,81 7,48	8,752 8 3,130 9 3,594 1 5,817 8 477	10, 10 34, 74 13, 75 8, 03 2, 89	5 76 2 4,41 0 4,50 5 67 1 22	0 1,545 4 3,580 1 333 9 1,077 2 124	3, 856, 026 1, 867, 500 1, 453, 232 2, 379, 503 1, 123, 046	234, 150 298, 120 566, 772 206, 890	9 413, 510 0 68, 83 0 104, 75 2 252, 96 6 61, 80	$ \begin{array}{c ccccccccccccccccccccccccccccccccccc$

¹ Madeline and Westwood townships.

NUMBER OF FARMS, FARM ACREAGE, AND SPECIFIED FARM VALUES, BY COUNTIES AND MINOR CIVIL DIVISIONS: 1930-Continued

Num. Num. DIVISION Indext in the image of th	n- 11 13 11 14 15 15 15 15 1228, 126 19 14 15 1228, 126 19 14 12 20, 610 12 20, 610 12 20, 637 10 12 20, 637 12 20, 637 10 20, 637 20 10 10 10 10 10 10 10 10 10 1	Crops har- vested (acres) 4, 785 921 1, 150 383 1, 846 45, 209 2, 605 2, 671	rop land Crop failure (acres) 300 46 118 10 126	 I		FIED ACCO asture lan Wood- land (acres) 32, 996	d All other (acres)	Wood- land not used for pas- ture (acres)	All other land in farms (acres)	Farm land and buildings	All farm buildings	ES, APRIL 1, Farmers' dwellings	Farm imple- ments and ma- chinery
COUNTY AND MINOR CIVIL DIVISION ber of farms DIVISION Mariposa County 1 285 Township 1	of 11 All land in farms (acres) 15 228, 126 19 34, 677 77 20, 60, 456 12 20, 456 12 20, 456 12 20, 456 12 20, 456 12 20, 56 21 23, 939, 221 17 12, 300 13 111, 70 109, 56 22 20, 56 23 20 20, 56 23 20 20 20, 56 23 20 20 20, 56 23 20 20 20 20 20 20 20 20 20 20	Crops har- vested (acres) 4, 785 921 1, 150 383 1, 846 45, 209 2, 605 2, 671	Crop failure (acres) 300 46 118 10 126	Idle or fallow (acres) 3, 314 290 1, 447 480	Plow- able (acres) 31, 933 3, 745	Wood- land (acres)	All other (acres)	land not used for pas- ture	other land in farms	and buildings			imple- ments and ma-
Township 1	15 228, 126 19 34, 677 77 20, 600 10 88 10 220, 837 10 73, 546 17 123, 390 18 14, 694 35 19, 304 36 19, 304 36 11, 301 38 11, 304 38 11, 304 38 11, 304 38 11, 305 38 11, 305 38 11, 305 38 11, 205 38 208, 576	(acres) 4, 765 921 1, 150 383 1, 846 45, 209 2, 805 2, 671	800 46 118 10 126	3, 314 290 1, 447 480	81, 933 3, 745				(acres)				
Township 1	15 228, 126 19 34, 677 77 20, 610 10 88 10 220, 837 10 73, 546 17 123, 390 18 14, 694 35 19, 304 36 19, 304 36 11, 301 38 11, 304 38 11, 304 38 11, 304 38 11, 305 38 11, 305 38 11, 305 38 11, 205 38 208, 576	4, 765 921 1, 150 333 1, 846 45, 209 2, 805 2, 671	800 46 118 10 126	3, 314 290 1, 447 480	81, 933 3, 745			(utrea)	(ucres) u	(dollars)	(dollars)	(dollars)	(dollars)
Township 1	9 34,677 77 20,010 98 60,456 12 20,837 99 73,546 72 939,221 77 123,300 88 44,094 35 19,304 36 11,701 38 11,109,536 38 11,109,536 38 11,109,536	485 921 1,150 383 1,846 45,209 2,805 2,671	46 118 10 126	290 1,447 480	3,745		151, 284	1, 598	1, 966	8, 265, 473	542, 390	\$28,080	155, 252
Township 4	88 60,456 42 12 20,837 73,546 72 939,221 77 77 123,390 28 44,694 19,304 44,694 138 111,790 109,536 20 28,758 20,837	1, 150 383 1, 846 45, 209 2, 805 2, 871	10 <u>126</u> -	480	3.436	300	29, 711		100	247, 889	26,875	13.845	8,450
Anderson township	37 123, 390 28 44, 604 35 19, 304 14 37, 311 38 111, 790 31 109, 536 28 208, 756	2,805 2,671		851	12, 607 2, 266 9, 879	6, 323 20, 143 100 6, 130	15, 564 34, 358 17, 751 53, 850	1, 035 563	766 145 91 864	520, 410 1, 096, 604 371, 500 1, 029, 070	130, 500 188, 790 59, 850 136, 375	83, 300 117, 480 38, 000 70, 455	27, 005 47, 225 20, 275 52, 297
Arena township 128 Big River township 88 Cuffey Cove township 88 Little Lake township 16 Long Valley township 10 Round Valley township 10 Round Valley township 10 Wernel River township 134 Ukiah township 546 Merced County 5,830	28 44,694 35 19,304 44 37,311 38 111,790 11 109,536 28 208,758	2,805 2,671	641	5, 687	86, 335	247, 851	475, 278	91, 258	36, 9 67	30, 771, 843	5, 189, 707	2, 821, 435	1, 481, 584
	34 75,811	1,813 1,193 4,848 968 8,581 3,075 1,727 17,528	18 3 53 4 55 42 112 113 112 129	670 631 339 148 842 140 1, 283 236 255 1, 143	4, 284 4, 935 2, 727 2, 478 3, 262 3, 458 4, 489 2, 969 4, 451 3, 302	18,019 7,089 3,685 1,128 53,405 42,907 33,493 16,845 13,247 58,033	82, 201 14, 494 1, 801 16, 094 44, 123 57, 871 152, 654 19, 176 30, 406 56, 453	$\begin{array}{c} 13,210\\ 12,112\\ 2,369\\ 14,016\\ 2,805\\ 1,492\\ 5,546\\ 1,757\\ 23,426\\ 14,525\end{array}$	2,203 2,759 6,517 2,250 2,450 2,658 2,600 1,301 2,187 12,042	$\begin{array}{c} 3,227,270\\ 1,741,950\\ 725,000\\ 769,000\\ 2,140,610\\ 1,425,880\\ 3,159,018\\ 2,369,700\\ 3,806,935\\ 11,406,480\\ \end{array}$	494, 140 414, 925 170, 400 149, 970 413, 525 243, 947 527, 654 417, 450 302, 560 2, 055, 136	287, 275 206, 120 105, 725 70, 550 221, 550 136, 975 223, 565 207, 750 180, 650 1, 181, 275	$\begin{array}{c} 114,966\\90,890\\56,165\\65,293\\99,525\\44,200\\145,217\\152,900\\59,950\\652,428\end{array}$
Township 1	829, 377	238, 160	12, 190	70, 125	100, 108	8, 419	374, 777	814	24, 784	68,013,273	9, 908, 397	5, 286, 415	3, 491, 718
Township 1	52 231, 744 95 210, 551 99 95, 983 42 114, 496 46 71, 553 28 23, 769	13, 140 63, 522 20, 795 29, 901 57, 190 18, 581 15, 104 19, 927	512 4, 148 2, 798 70 2, 977 568 543 574	5, 408 17, 722 5, 350 13, 255 13, 588 8, 578 2, 386 3, 838	$\begin{array}{c} 8, 190 \\ 43, 790 \\ 4, 781 \\ 1, 634 \\ 8, 259 \\ 25, 719 \\ 2, 543 \\ 5, 192 \end{array}$	3, 724 311 976 15 1, 921 781 10 681	16, 199 92, 796 173, 502 49, 515 24, 807 15, 177 1, 393 1, 388	42 339 101 15 301 3 13	736 9,116 2,248 1,578 5,453 2,149 1,787 1,717	2, 769, 990 16, 992, 911 7, 407, 108 7, 502, 230 14, 873, 071 10, 413, 290 2, 759, 199 5, 295, 474	252, 888 2, 013, 336 850, 500 699, 340 2, 702, 032 1, 402, 904 429, 203 958, 106	96, 176 1, 400, 654 391, 895 412, 100 1, 485, 746 675, 000 266, 225 558, 819	125, 690 912, 844 352, 415 315, 880 913, 226 360, 440 223, 926 287, 297
Modoc County	21 450, 139	98, 523	4, 624	15, 885	47, 954	52, 056	216, 980	4, 214	10, 403	11, 443, 086	1, 915, 057	1, 058, 310	729, 329
Alturas township	61 59,004 17 111,656 38 36,884 32 30,259 85 35,033 58 29,962 54 47,771 71 15,354 46 66,758 59 17,458	8, 342 28, 954 5, 874 5, 877 9, 112 9, 341 7, 250 7, 358 11, 546 5, 369	70 510 320 325 192 409 535 431 1,667 165	2, 797 4, 022 549 1, 345 2, 171 441 858 316 2, 396 490	3, 237 3, 680 1, 254 2, 266 3, 242 1, 623 3, 638 155 26, 725 2, 134	16, 576 9, 196 3, 599 4, 901 3, 169 219 12, 050 438 210 1, 698	26, 824 60, 512 25, 080 15, 585 15, 734 17, 010 18, 635 6, 327 24, 210 7, 063	340 2,037 41 240 40 180 1,256 80	818 2,745 167 220 1,373 739 3,549 249 4 539	$\begin{array}{c} 1,088,575\\ 3,119,079\\ 751,513\\ 517,142\\ 1,425,372\\ 1,200,775\\ 997,500\\ 881,200\\ 884,200\\ 627,730\\ \end{array}$	164, 725 448, 240 143, 050 114, 767 200, 300 204, 750 193, 050 83, 150 113, 075	79, 695 227, 100 89, 775 52, 495 154, 545 112, 850 99, 450 118, 500 44, 700 74, 200	84, 110 158, 382 45, 296 37, 199 86, 582 66, 013 55, 821 79, 725 68, 660 49, 541
Mono County7	76 66, 073	4,009	365	1, 127	10, 500	1, 645	41, 042	40	7, 345	2, 603, 638	287, 810	158, 675	99, 887
Benton township 2 Bodie township Bridgeport township	27 21,779 25 26,514 4 2,817 9 9,355 11 5,608	107	7 188 	500 519 3 105	5, 553 4, 732 20 130 65	1, 485 160	13, 451 12, 145 2, 490 8, 043 4, 913	40	530 5, 816 200 689 110	506, 930 1, 622, 033 26, 600 242, 870 205, 205	71, 050 142, 290 2, 400 37, 200 34, 870	38, 850 71, 225 850 24, 300 21, 450	88,750 46,043 1,300 11,074 7,700
Monterey County 1,89	91 1, 305, 001	223, 030	13,082	50, 835	69, 078	365, 080	496, 075	13, 830	74, 491	70, 249, 064	7, 029, 255	3, 382, 991	8, 535, 036
Bradley township	$\begin{array}{c ccccccccccccccccccccccccccccccccccc$	6,084 17,292 10,871 35,534 34,154 3,973 12,731 13,313	600 1, 206 3, 377 144	2,071 5,395 2,599 6,462 4,286 4,621 802 054 6,230 11,017 2,770 3,038	12,050 2,448 6,033 3,559 6,556 7,600 6,214 2 3,379 5,842 9,700 1,258 4,937	16, 685 2, 221 7, 828 64, 995 15, 166 13, 668 80, 373 1, 075 10, 492 143, 120 110 9, 347	45, 331 92, 301 5, 918 57, 602 36, 722 33, 524 34, 517 3, 864 82, 348 23, 173 56, 712 24, 063	3, 246 240 2, 493 516 588 250 3, 113 839 500 1, 576 469	3,586 5,754 3,862 11,781 1,209 4,209 2,614 9 2,047 4,326 21,397 7,701 5,846	16, 710, 447 1, 287, 040 6, 364, 410 1, 800, 711 10, 471, 415 9, 007, 930 5, 346, 770 6, 537, 336 2, 487, 340 2, 891, 825 1, 830, 480 4, 865, 580	1, 554, 505 97, 220 708, 459 123, 795 980, 350 1, 056, 261 695, 300 28, 320 726, 650 289, 790 201, 300 163, 300 404, 005	779, 240 48, 275 378, 410 63, 275 324, 160 449, 150 24, 055 463, 550 113, 150 104, 575 62, 950 178, 550	963, 955 74, 150 349, 300 74, 290 473, 440 438, 976 180, 093 2, 550 331, 587 107, 400 176, 345 91, 750 271, 200
Napa County 1,68	386 323, 963	55, 707	2, 044	6, 877	34, 543	100, 500	83, 730	22, 731	17, 831	36, 518, 495	7, 077, 264	4, 285, 070	1, 597, 794
Knox township 10 Napa township 82 St. Helena township 20	224 29, 940 103 109, 347 329 84, 819 202 35, 724 208 64, 133	9,227 23,069 6,440	558 735 287	158 1, 521 1, 804 969 2, 425	725 5,650 19,236 1,138 7,794	3, 779 49, 207 12, 456 8, 825 26, 233	8, 736 39, 154 17, 410 8, 435 9, 994	6, 459 1, 792 5, 685 6, 305 2, 490	5,079 2,238 4,424 3,324 2,766	8, 881, 650 4, 195, 676 16, 129, 988 4, 468, 133 7, 843, 048	904, 650 425, 500 3, 327, 264 1, 078, 168 1, 341_682	545, 800 237, 250 2, 063, 995 637, 650 800, 375	153,059 212,336 709,469 171,508 351,422
Nevada County 53	539 145, 596	8, 208	474	1, 483	15, 978	81, 503	22, 878	7, 282	7, 790	5, 005, 843	1, 306, 360		263, 342
Bridgeport township	21 2, 762 39 11.480 188 47, 738 167 16, 423 119 65, 240	538 4, 147 894	41 199 20	865	476 1,052 3,832 1,378 9,234	3, 350	9, 119 6, 121 5, 566	3, 348	1, 166	2, 405, 330 800, 400	318,035		1
ship11 All other minor civil divi- sions (4) ²		51	1 100	1 000	1							· · ·	

¹ No farms in township 6, El Portal.

70220-31-5

Eureka, Little York, Meadow Lake, and Washington townships.

NUMBER OF FARMS, FARM ACREAGE, AND SPECIFIED FARM VALUES, BY COUNTIES AND MINOR CIVIL DIVISONS: 1930-Continued

									-			FARM VALU	IFS APDIT 1	1030
		ALL.	LAND IN PA	EM8, AI	PRIL 1, 193	0, CLABSIF	IED ACCOB	DING TO T	USE IN 192		SPECIFIEI	FARM VALU	ES, AFRIL 1	1890
COUNTY AND MINOR CIVIL	Num- ber of farms April 1, 1990	All land in farms	Crops bar-	op land Crop failure	Idle or fallow	Plow- able	Wood- land	d All other	Wood- land not used for pas-	All other land in farms	Farm land and buildings	All farm buildings	Farmers' dwellings	Farm imple- ments and ma- chinery
		(para)	vested	(acres)	(acres)	(acres)	(acres)	(acres)	ture (acres)	(acres)	(dollars)	(dollars)	(dollars)	(dollars)
Orange County	4, 960	<u>(66764)</u> 287, 967	(acres) 157,006	2, 114	9, 576	9, 211	1,047	88, 255	624	25, 134	273, 604, 889	19, 023, 066	18, 235, 936	5, 423, 098
Amheim tewnship Brea tewnship Fullertan tewnship		27, 485 6, 394 24, 799	22, 774 3, 673 14, 781	331 6 39	1, 487 56 1, 078	739 10 65	2 1 5	639 2, 501 7, 045	5 5 10	1, 458 147 1, 776	63, 154, 460 10, 103, 275 47, 541, 251	6, 133, 724 800, 599 3, 095, 799	4, 444, 385 602, 774 2, 045, 667	1, 269, 737 191, 680 981, 589
Huntington Beach town- ship Laguna Beach township. Newport Beach township. Grange township. Ban Juan township. Bean Fact township Tustin township	919 127 363 32	27, 528 1, 549 2, 066 21, 927 52, 259 12, 160 11, 882 99, 968	18, 886 341 1, 669 16, 942 18, 619 9, 588 7, 206 43, 127	821 10 112 161 458 199 825 152	1, 168 32 200 533 1, 559 308 476 2, 679	1, 273 120 21 141 3, 927 655 2, 070 190	31 23 500 300 185	1, 052 717 2 1, 287 23, 677 464 851 45, 020	 577 10 10 12	4, 797 829 02 2, 840 3, 542 636 759 8, 788	18, 054, 290 261, 300 1, 968, 000 40, 642, 130 13, 061, 600 17, 368, 682 4, 382, 795 57, 067, 106	$\begin{array}{c} \mathbf{1, 128, 465}\\ \mathbf{21, 850}\\ \mathbf{330, 875}\\ \mathbf{3, 205, 753}\\ \mathbf{769, 125}\\ \mathbf{1, 555, 976}\\ \mathbf{74, 230}\\ \mathbf{1, 906, 670} \end{array}$	656, 150 16, 000 256, 575 2, 560, 385 353, 000 980, 400 18, 650 1, 296, 000	557, 486 10, 015 80, 728 744, 249 254, 067 418, 784 58, 030 850, 733
Placer County	1, 628	\$50, 718	55, 6 25	1,248	17, 586	42, 064	47, 882	176, 184	2, 709	7,400	25, 088, 134	4, 281, 897	2, 768, 431	1, 142, 006
Tewnship 1 Tewnship 3 Tewnship 4 Tewnship 9 Tewnship 10 Tewnship 10 Tewnship 13 Tewnship 14 All other minor civil divi- sions (2) 1	- 272 - 228 - 98 - 439	47, 612 32, 187 2, 744 14, 772 202, 846 11, 851 30, 819 7, 887	8, 962 6, 698 494 7, 876 16, 612 1, 199 14, 224 160	193 10 54 26 610 38 301 16	4, 018 126 10 445 11, 877 235 689 187	4, 815 956 392 753 29, 827 617 4, 524 200	7, 552 12, 668 832 3, 935 9, 153 262 7, 434 6, 046	20, 904 8, 727 125 847 133, 087 9, 190 2, 047 1, 257	282 549 802 190 440 112 328	886 2,453 35 700 1,834 198 1,273 21	3, 278, 630 4, 430, 350 271, 955 3, 875, 565 4, 474, 420 877, 896 7, 770, 118 109, 200	530, 260 978, 615 115, 450 727, 780 418, 242 328, 645 1, 147, 955 34, 950	352, 590 676, 025 69, 750 519, 255 225, 367 172, 820 741, 024 11, 600	196, 943 180, 001 18, 625 196, 600 229, 517 33, 213 284, 007 3, 100
Plumas County	. 178	167, 446	22, 383	5, 510	2, 032	27, 709	83, 821	66, 775	4, 165	5, 551	3, 738, 229	782, 250	366, 250	167, 335
Besk woarth tawnahly Indian townahly Mineral townahly Piamas townahly Quartz townahly All other manor civil divi- sions (2) ²	- 54 - 22 - 30 - 18	124, 250 19, 971 2, 592 9, 255 7, 591 3, 787	9, 350 8, 955 483 1, 975 1, 540 80	5, 033 20 291 66	1,454 43 12 523	22, 619 2, 410 106 1, 072 1, 392 110	22, 576 2, 796 1, 346 2, 282 3, 419 902	60, 205 2, 509 334 844 288 2, 595	237 713 810	2, 559 1, 287 74 1, 455 78 100	1, 670, 245 1, 030, 064 186, 700 439, 600 278, 420 133, 200	303, 450 201, 600 43, 850 147, 500 61, 450 24, 400	114,050 105,900 24,850 83,050 27,200 11,200	63, 085 57, 060 4, 600 33, 700 6, 940 1, 950
Riverside County	4,746	633, 982	187, 138	10, 995	95, 203	5B, 851	8, 505	150, 651	3 , 588	118, 951	115, 516, 901	13, 830, 054	8, 731, 977	3, 646, 645
Beaumont township Bergman township Onchelis township Diamond township Eisinore township Hemet township Indie township Merens township Merens township Merens township Merens township Paio Verde township Riverside township Riverside township Saa Gorgozie township Saa Jacinte township Thermal township Thermal township	- 74 - 159 - 711 - 125 - 513 - 124 - 124 - 128 - 124 - 128 - 128 - 128 - 240 - 310 - 908 - 210 - 210 - 5422 - 908	37, 321 39, 861 6, 514 37, 345 7, 785 12, 000 13, 404 29, 172 146, 485 55, 923 56, 206 61, 440 12, 843 26, 801 48, 291 7, 474 15, 410	12, 137 2, 049 2, 725 4, 727 3, 225 16, 513 2, 290 4, 040 2, 563 13, 057 15, 468 24, 573 25, 644 12, 866 4, 063 7, 306 17, 966 8, 400	292 315 206 254 119 71 225 1,061 301 509 2,078 586 59 577 1,583 65	1, 725 5, 589 7, 495 913	706 5, 213 207 10 318 324 7, 698 175 3, 102 18, 693 630 5, 792 5, 801 100	124 828 125 411 1, 114	19 1, 526 140 15, 004 601 12 74 74 - 3, 199 24, 186 2, 631 8, 82- - 130	$\begin{array}{c} 60\\ 62\\ 2\\ 488\\ 110\\ 5\\\\ 3\\ 8\\ 4\\ 110\\\\ 3\\ 4\\ 2\\ 3\\ 4\\ 2\\ 3\\ 4\\ 2\\ 3\\ 4\\ 5\\ 1, 584\\ 3\\ 42\\ 3\\ 2\\ 3\\ 2\\ 3\\ 140\\ 0\\ 322\\ 4\\ 51\\ 0\\\\ 0\\\\ 0\\ 10\\ 10\\ 10\\ 10\\ 10\\ 10\\ 10\\ 10\\ 10\\$	4,796 105 6,820 8,567 9,019 18,279 5,927 7,930 7,016 3,248 4,404 5,469 - 2,863	4, 395, 480 690, 710 3, 529, 400 1, 760, 705 2, 451, 150 6, 633, 715 3, 623, 715 3, 623, 715 3, 623, 715 3, 623, 715 3, 623, 715 3, 649, 880 2, 084, 810 2, 084, 810 2, 084, 810 2, 084, 810 2, 084, 810 2, 015, 648 2, 138, 045 7, 901, 766	604, 870 131, 605 336, 907 212, 320 365, 925 1, 708, 400 263, 450 426, 142 250, 763 278, 160 287, 330 228, 945 824, 450 451, 405 451, 405451, 405 451, 405 451, 405 451, 405 451, 405 451, 405 451, 405451, 405 451, 405 451, 405 451, 405451, 405 451, 405 451, 405451, 405 451, 405 451, 405451, 405	255,850 112,095 261,735 1,257,045 193,185 216,489 141,530 146,700 147,620 149,505 408,380 2,561,545 287,900 2,561,545 287,900 2,511,545 287,900 1,137,884 113,385	68, 550 115, 526 552, 265 111, 262
Sacramente County.			-		52, 265	98, 697	21, 387	177, 76	2 1, 961	21, 143	76, 559, 760	13, 556, 817	7, 385, 248	4, 070, 020
A newioan township. Brighton township. Center township. Georgiana township. Granite township. Lee township. Saarameette township. Saa Joaquin township.	252 998 444 112 518	10, 555 45, 915 90, 526 81, 932 207, 468 1, 533	68, 286 7, 473 32, 451 1, 025	8 1, 211 8 81 1 258 2 85	1, 460 8, 247 6, 614 2, 813 12, 039 216	1, 448 4, 088 7, 283 10, 125 36, 555 123	2, 111 876 13, 577 4, 096	- 15 1, 72 1, 90 44, 62 119, 55 4	$ \begin{array}{c cccccccccccccccccccccccccccccccc$	820 5,019 4,092 3,019 2,252 95	9, 278, 027 3, 671, 600 12, 191, 559 23, 105, 565 2, 906, 356 9, 164, 201 1, 363, 866 14, 878, 586	3, 235, 677 2, 795, 593 386, 138 1, 508, 670	$\begin{array}{c ccccccccccccccccccccccccccccccccccc$	131, 953 586, 446 1, 096, 899 199, 565 814, 028 50, 935
San Benilo County.						54, 857	14, 022	482, 73	0 2,41	28, 796	30, 152, 458	4, 104, 03	3 2,001,465	1, 757, 540
Hollister township Paneche township San Benito township San Juan township Tres Pinos township	- 3 - 15 - 23	76, 752 227, 600 26, 133	95 9,39 9,37	7 25 0 61 5 10	1 238 3 2,309 1 1,359	5 11,977 9,335 1 11,808 9 3,585 5 17,660	3, 102 6, 877 1, 504	61, 83 183, 55 9, 32	3 40 5 2,050 4 220	900 9,994 9,994	3, 366, 603 4, 511, 330	81,40 413,53 718,17	0 31,350 5 201,855 5 327,775	22, 610 140, 210 164, 550
Sau Bernardin County		295, 746	126, 51	5 2, 28	9 81,084	12, 393	8, 818	68, 19	1 8, 14	53, 313	170, 909, 580	28.217.24	1 14, 850, 46	4, 471, 876
Baidy Mesa township Basisow township Belioville township Bioomington township Chine township Colton township Cucamonga township	- 91 - 14 - 683 - 765 - 298	12, 586 3, 585 1 9, 521 47, 866 1 10, 436 1 20, 551	1, 39 21 8, 15 26, 10 4, 14	3 94 4 1- 5 12 5 27 7 34 8 14	8 1, 36 4 67 1 54 5 1, 26 5 1, 21	110 7 100 7 100 7 100 9 3, 193 9 24	2(447	2, 21 1, 04 92 7 15, 05	3 9 1 5 2	5 8, 539 - 1, 950 - 604	137, 700 950, 600 300, 000 7, 640, 344 19, 017, 262 5, 536, 350	$\begin{array}{c ccccccccccccccccccccccccccccccccccc$	0 15,40 0 83,85 0 35,10 8 850,91 8 1,262,59 5 441,71	6, 300 64, 695 19, 625 225, 026 629, 277 126, 222

* Goodwin and Seneca townships,

NUMBER OF FARMS, FARM ACREAGE, AND SPECIFIED FARM VALUES, BY COUNTIES AND MINOR CIVIL DIVISIONS: 1930-Continued

		7 C C						ontinue			1			
	Num-							DING TO U		9	SPECIFIE	D FARM VAL	UES, APRIL 1	, 1980
COUNTY AND MINOR CIVIL DIVISION	ber of farms April 1, 1930	All land in farms	Crops har- vested	crop failure	Idle or fallow	Plow- able	Wood- land	All other	Wood- land not used for pas- ture	All other land in farms	Farm land and buildings	All farm buildings	Farmers' dwellings	Farm imple- ments and ma- chinery
		(acres)	(acres)	(acres)	(acres)	(acres)	(acres)	(acres)	(acres)	(acres)	(dollars)	(dollars)	(dollars)	(dollars)
San Bernardino County-Contd.	180	11 505	H 000		500	10		240		0.400	F 987 99F	840 ×10	P4P 100	160.001
Etiwanda township Fontana township Highland township Mission township Ontario township Oro Grande township Redlands township Raita township Ban Bernardino township Upland township Victor township Yermo township Yermo township Yucapa township Yucapa township	$180 \\ 892 \\ 42 \\ 247 \\ 270 \\ 6 \\ 797 \\ 99 \\ 697 \\ 190 \\ 495 \\ 364 \\ 67 \\ 5 \\ 593 \\ 100 \\$	$\begin{array}{c} 11,286\\ 12,787\\ 28,040\\ 9,123\\ 8,942\\ 029\\ 8,458\\ 16,848\\ 16,360\\ 4,251\\ 26,770\\ 4,584\\ 20,770\\ 4,584\\ 20,129\\ 430\\ 17,417\end{array}$	$\begin{array}{c} 7,236\\ 8,072\\ 784\\ 5,165\\ 5,685\\ 1,97\\ 7,566\\ 1,274\\ 10,485\\ 3,864\\ 6,642\\ 4,096\\ 1,605\\ 86\\ 6,441 \end{array}$	72 35 323 5 148 8 93 24 19 168 18 84 	533 780 1, 478 359 830 114 487 2, 464 570 197 1, 255 75 4, 369 1, 342	12 1, 343 1, 822 209 244 47 14 724 47 20 778 30 1, 133 18 1, 484	2,035 243 50 155 12 1,107 4,234	340 1, 050 20, 652 908 493 156	670 2 680 7 52 12 209 62 254 5 1,083	$\begin{array}{c} 2,423\\ 1,505\\ 2,227\\ 1,440\\ 150\\ 308\\ 10,355\\ 3,505\\ 3,505\\ 3,242\\ 359\\ 6,262\\ 105\\ 4,911\\ \end{array}$	$\begin{array}{c} 5, 337, 336\\ 11, 818, 043\\ 1, 456, 250\\ 0, 500\\ 60, 500\\ 16, 425, 680\\ 1, 570, 389\\ 27, 532, 972\\ 6, 403, 583\\ 8, 822, 855\\ 13, 386, 411\\ 1, 666, 953\\ 80, 000\\ 5, 975, 660\\ \end{array}$	$\begin{array}{c} 646, 550\\ 3, 174, 058\\ 135, 300\\ 980, 911\\ 1, 103, 736\\ 8, 700\\ 2, 047, 717\\ 729, 771\\ 3, 856, 110\\ 440, 896\\ 1, 525, 068\\ 1, 535, 722\\ 202, 037\\ 25, 100\\ 973, 555\end{array}$	$\begin{array}{c} 342,100\\ 1,551,986\\ 56,250\\ 644,535\\ 774,525\\ 6,250\\ 1,628,500\\ 149,300\\ 2,927,800\\ 330,841\\ 960,466\\ 1,137,045\\ 81,700\\ 6,250\\ 640,175\end{array}$	160, 981 334, 832 31, 610 298, 738 341, 938 4475 355, 999 94, 222 491, 525 94, 778 264, 123 179, 120 86, 620 4, 350 220, 584
sions (9)	5	1, 365	1	19	90	80	25	615	75	460	37, 500	14, 300	8, 200	10, 300
San Diego County	- <u> </u>	833, 336	98, 780	5, 646	40, 217	63, 525	45, 080	481, 414	9, 177	89, 517	84, 447, 001	12, 870, 461	8, 312, 471	2, 919, 286
El Cajon township Escondido township Jacumba township Oceanside township Ramona township San Diego township	668 773 66 952 319 1, 124	109, 576 118, 278 31, 757 282, 171 179, 182 112, 372	11, 892 27, 676 1, 117 25, 266 9, 873 22, 956	594 773 228 1, 996 742 1, 313	4, 221 11, 850 875 12, 113 3, 924 7, 234	7, 141 6, 826 697 5, 823 21, 298 21, 740	4, 888 3, 843 9, 664 3, 034 21, 832 1, 799	54, 038 42, 982 14, 689 220, 780 111, 245 37, 680	655 4, 689 10 777 1, 875 1, 171	26, 147 19, 639 4, 477 12, 382 8, 393 18, 479	14, 594, 370 17, 252, 968 715, 330 26, 232, 588 6, 567, 044 19, 084, 701	2, 234, 340 2, 327, 476 118, 525 2, 911, 654 1, 327, 054 3, 951, 412	1, 378, 178 1, 524, 865 54, 505 2, 153, 338 670, 945 2, 530, 640	461, 245 618, 074 46, 090 691, 330 309, 360 793, 187
San Francisco City and County	112	1, 272	804	17	70	20		\$13		48	4, 736, 665	\$64, 495	171, 500	80, 500
San Joaquin County 1.	5, 730	697, 740	397, 794	24, 558	7 3, 515	99, 928	11, 121	56, 344	2, 238	32, 244	138, 488, 521	18, 007, 505	10, 479, 736	6, 280, 616
Castoria township Dent township Douglas township Eikhorn township Liberty township O'Neal township Ripon township Tulare township Union township	866 426 393 1,040 489 569	52, 692 57, 582 76, 219 51, 651 109, 404 28, 546 128, 968 27, 251 120, 147 47, 280	29, 291 33, 719 32, 156 33, 414 34, 124 18, 053 91, 349 21, 307 71, 917 32, 464	2, 921 1, 514 1, 850 1, 734 541 28 3, 722 198 11, 464 586	3, 264 11, 406 11, 251 2, 161 7, 301 1, 018 14, 889 895 17, 070 4, 260	7, 073 7, 760 22, 178 7, 784 30, 440 2, 479 8, 639 2, 228 8, 337 3, 008	614 123 773 505 5, 379 1, 697 133 418 1, 381 98	5,939 714 5,935 3,638 29,209 1,064 2,243 689 3,008 3,905	$1,222 \\ 44 \\ 100 \\ 186 \\ 60 \\ 162 \\ 69 \\ 34 \\ 299 \\ 62$	2,368 2,302 1,976 2,229 2,350 2,045 7,924 1,482 6,671 2,897	11, 253, 085 9, 405, 940 12, 178, 638 20, 631, 951 9, 891, 070 10, 254, 540 28, 626, 383 7, 686, 940 19, 810, 906 8, 749, 068	2, 213, 500 1, 475, 390 1, 207, 913 3, 173, 525 1, 311, 385 1, 300, 541 3, 281, 119 1, 362, 300 2, 173, 107 508, 725	1, 223, 755 811, 210 712, 985 2, 176, 400 774, 955 852, 330 1, 823, 885 785, 535 1, 098, 600 221, 181	499, 109 502, 235 525, 468 950, 104 370, 332 387, 789 1, 200, 779 380, 776 1, 070, 030 333, 934
San Luis Obispo County	1, 923	1, 466, 373	159, 545	26, 715	87, 270	106, 191	102, 111	895, 183	13, 354	78, 045	56, 922, 480	6, 416, 710	8, 330, 657	2, 346, 577
Arroyo Grande township Atascadero township Cholame township Norro township Paso Robles township San Luis Obispo township. San Miguel township San Simeon township Santa Margarita township. Templeton township.	84 217 170 324 103 95 90 147	146, 247 16, 467 368, 089 114, 665 94, 180 113, 724 15, 951 116, 005 133, 649 275, 249 72, 147	16, 663 3, 541 21, 165 13, 366 19, 832 35, 376 2, 582 5, 737 4, 794 21, 019 15, 470	195 735 347 18 362 1 15,666	$\begin{array}{c} 1, 363\\ 877\\ 21, 955\\ 948\\ 1, 262\\ 24, 339\\ 131\\ 5, 763\\ 932\\ 23, 040\\ 6, 669\\ \end{array}$	9, 881 1, 654 3, 664 7, 180 1, 771 7, 410 2, 595 19, 632 7, 161 38, 527 6, 716	8, 426 2, 528 200 9, 052 2, 394 17, 891 333 13, 621 4, 915 34, 716 8, 035	87, 135 1, 047 314, 136 76, 220 63, 251 18, 006 8, 911 67, 222 95, 635 135, 821 27, 659	6,067 1,099 	15,006 5,479 711 6,865 4,830 9,702 1,247 1,921 18,836 6,202 5,246	7, 983, 600 2, 152, 300 4, 626, 099 9, 050, 290 5, 514, 486 8, 441, 062 2, 331, 325 2, 659, 255 5, 366, 225 4, 016, 573 4, 781, 265	903, 176 873, 255 264, 020 908, 350 508, 105 896, 710 371, 835 182, 550 481, 000 398, 600 629, 110	552,063 428,169 148,150 415,050 272,352 441,210 93,725 207,150 190,498 348,440	268, 295 80, 435 194, 870 355, 576 310, 094 339, 689 70, 365 88, 885 176, 725 223, 907 231, 736
San Mateo County	841	186, 523	31, 683	827	2, 614	33, 656	6, 207	82, 749	9, 565	19, 692	23, 328, 749	4, 201, 395	1, 750, 090	869, 994
Township 1 Township 2 Township 3 Township 4 Township 5	58 276 195	83, 109 9, 708 21, 089 31, 521 41, 096	4, 379 419 3, 687 11, 872 11, 326	10 165 42	176 45 228 518 1, 647	2, 989 5, 225 3, 874 5, 688 15, 910	300 23 1, 661 2, 672 1, 551	70, 390 2, 321 5, 089 4, 454 495	321 1, 597 5, 051 493 2, 103	4, 484 68 1, 334 5, 782 8, 024	5, 655, 704 3, 581, 800 7, 313, 660 3, 167, 360 3, 610, 225	829, 665 420, 800 2, 222, 270 440, 060 288, 600	207, 970 212, 750 960, 875 236, 370 132, 125	284, 803 64, 345 218, 970 131, 616 170, 260
Santa Barbara County	1, 408	1, 066, 756	180, 251	5, 331	9, 924	51, 414	62, 622	718, 854	29, 808	58, 552	80, 115, 499	7, 295, 496	· · · · · · · · · · · · · · · · · · ·	2, 324, 909
Township 1 Township 2 Township 3 Township 4 Township 5 Township 6 Township 6 Township 7 Township 8 Township 9 Township 10	131 56 267 158 345 345 81 255 7 55 53	14, 152 2, 881 208, 315 156, 328 250, 308 86, 474 313, 481 7, 411 13, 218 14, 128	4, 709 1, 277 16, 569 11, 245 32, 407 16, 049 34, 218 750 7, 405 5, 622	23 1, 351 846 275 2, 018 200 180	382 94 701 3,345 1,540 924 2,179 508 191	2, 699 558 4, 590 21, 310 10, 963 2, 538 6, 212 2, 179 365	349 6 8,028 11,383 10,714 45 31,023 400 674	$\begin{array}{c} 1,286\\ 305\\ 155,447\\ 103,484\\ 172,301\\ 64,036\\ 210,217\\ 4,163\\ 1,904\\ 5,751\end{array}$	461 152 2, 687 7 11, 287 15, 162 40 12	2, 298	13, 138, 658 2, 746, 209 22, 837, 758 8, 560, 770 15, 051, 255 3, 865, 470 8, 775, 839 163, 450 3, 992, 590 983, 500	1, 512, 668 388, 803 1, 924, 421 814, 355 1, 149, 150 335, 100 869, 524 9, 200 178, 525 113, 750	357, 200	328, 326 72, 942 627, 538 196, 295 446, 321 163, 113 295, 259 3, 950 153, 400 37, 765

¹ No farms in Stockton township.

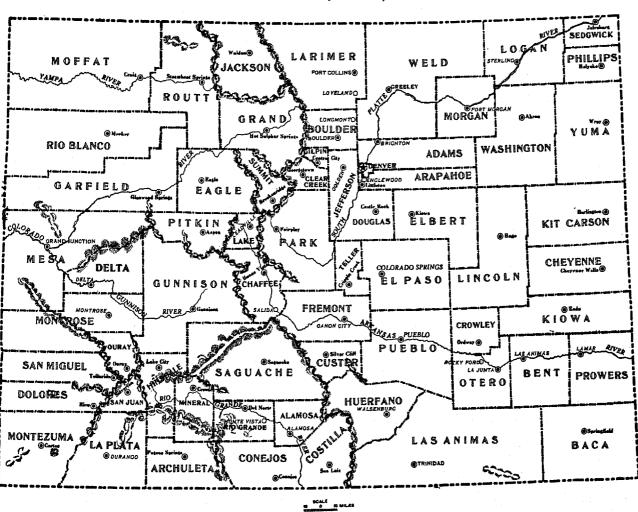
NUMBER OF FARMS, FARM ACREAGE, AND SPECIFIED FARM VALUES, BY COUNTIES AND MINOR CIVIL DIVISIONS: 1930—Continued

neren son der Schniederen von 1942 Stappen gebruchten Schleitigen Marschaften Sie-		ALL	land in P	ARM8, J	PRIL 1, 19	90, CLA85	FIED ACCO	EDING TO	USE IN 1	929	SPECIFIEI	D FARM VALU	, mo, Arstil, 1,	1980
UNTY AND MINOR CIVIL DIVISION	Num ber of farms April	All land	an a	rop land		P	asture lan		Wood- land not used	All other land in	Farm land and buildings	All farm buildings	Farmers' dwellings	Farr impl men and n
	1, 1930	in farms	Crops har- vested	Crop failure	Idle or fallow	Plow- able	Wood- land	All other	for pas- ture	farms		(dellana)	(dollars)	chine
		(acres)	(ucres)	(acres)	(acres)	(acres)	(acres)	(acres)	(acres)	(acres)	(dollars)	(dollars)	(dollars)	(dolla
Santa Clara County	6, 237	516, 974	159,488	2, 208	10, 444	27, 331	67, 245	217,063	13, 178	19,972	154, 966, 325	25, 106, 490	15,831,614	6, 543 612
mett township	551 241	58, 013 3, 697	15, 340 3, 047	364	623 17	1,091 237	10, 408	27, 008 20	926 31	2,254	4, 775, 050	1,003,617 4,379,200	1, 118, 405 724, 217 3, 008, 930	196
mphell township	740	22, 795 136, 725	11, 372 30, 161	220 133	\$28 1, 895	4, 038 5, 062	1, 288 27, 791	662 67, 675	1, 555 1, 847	3, 132 2, 161	18, 639, 655 20, 716, 656	2, 908, 590	3,008,030 1,647,125 238,145	578
roy township lo Alto township	126	8,274	1,676	282 170	183 875	838 643	1,882 2,708	115 266	2, 294 4, 131	298 1, 371	2, 309, 640 9, 925, 107	2,098,410	1.460.675	6 45
dwood township n Jose township	2,007	$17,145 \\ 231,211 \\ 20,227$	56, 451 17, 499	896 169	5, 117 366	14, 064 582	21, 805 360	121, 073 210		7,674 1,041	48, 269, 129 20, 522, 103	6, 341, 947 2, 801, 890	3,965,243 1,721,484	1,98 90
nta Clara township ratoga township nayvale township	202	13, 841 8, 046	8, 495 6, 579	48 18	278 563	337 439	1,003	30 4	2, 386 3	1, 264 440	9, 363, 998 8, 495, 287	1, 845, 775 1, 230, 031	1, 146, 865 800, 525	32 34
Santa Cruz Oventy	1,855	124, 481	87, 235	615	5, 242	13, 448	11, 552	27, 730	17, 880	11, 329	29, 160, 940	5, 375, 263	3, 338, 622	1, 17
nta Cruz township	969	46, 246 78, 235	10, 181 27, 054	303 312	2, 082 3, 160	6, 501 6, 947	4, 517 7, 035	7, 136 20, 594	9, 323 8, 007	6, 203 5, 126	10, 085, 810 19, 075, 130	3, 063, 563 2, 311, 700	1,858,122 1,480,500	48 68
atsonville township							156, 935	295, 982	27, 901	29, 475	14, 734, 346	2, 714, 200	1, 418, 992	69
Shasia County	1,213	607, 833	45, 416	1,977	12, 371 436	87, 826 3, 218 1, 997	6, 588	4,787	791	551	961. 525	198, 735 266, 665	118, 380 156, 100	51 7
wnship 2	97	105,907	1,761 5,120	88 1, 066	286 616		16, 919 61, 129	84, 327 93, 165	67 5, 593	462	1, 352, 880 2, 318, 705	200, 000 340, 105 434, 515	194, 110 228, 167	7
wuship 4.	225	88, 983 113, 366	6, 354 9, 024	173 342	1, 811 2, 857	3, 821 6, 841	27, 264 17, 337	27, 402 66, 183 7, 849	9, 676 6, 767	12, 432 4, 015	1, 945, 695 3, 457, 030	710,705	359, 610	18
wnship 6	94 83	41, 542 36, 260	14, 419 5, 008	15	5,023	5, 714	2, 107 8, 305		860 4, 146	4,372	2, 318, 650 1, 541, 050	320, 650 294, 150	150,025	27
wnship 1 wnship 2 wrnship 3 wrnship 4 wrnship 5 wrship 6 wrship 7 wrship 7	. 69	25, 491	1, 740	85	830	2, 418	17, 286	1, 970	1	1, 661	838, 811	148, 675	90, 675	4
Sierra County	demains to an	118, 579	<u>11, 794</u> 91		2, 229	7, 814	52, 018 214	40, 171	2,794	···]	1, 444, 786	337,400	123,650	8
atte township ownieville township	. 14	1, 556	112	5		151 914	442 7, 125	597 19, 794	2, 100	_ 249	70,000 577,405	16,050 137,450	10, 750 50, 750	3
yaltan township rra township. 1 other minor civi		28, 514 78, 238	6, 015 5, 451		1, 150	6, 400	44, 127	19, 515	653		765, 581	172, 100	55, 500	
li other minor civi divisions. (2):		621	55	17	2	302	105	140			. 12, 300	4, 800	2, 550	
Siskiyon County		627, 704	99, 514		29, 613	42, 213	115, 781	265, 924	28, 216		17,068,175	8, 252, 045 369, 315	1, 458, 470	1, 16
utte township allahan township		7, 774	1, 188	352	80	1, 916	5,492	9, 563 63, 913	3, 851	3, 569	609, 100 2, 849, 240	100, 250		13
dgewood township tna township	. 51	126,075 25,419	14, 469 7, 434 3, 705		1,340	8,458 1,637 2,368	25, 903 7, 439	4, 167	1, 181	1,955	1, 137, 680	241, 350	128, 275	
reenview township appy Camp township.	- 46	18, 410 3, 498 2, 807	a 19	·	43	426	8, 996 729 300	367	1.436	78	325, 950	51,000	25, 200	
ilt township ake township	291	117, 688	294 18, 235	1, 943	9, 148	10,251	24,001	44, 455	560	9,095	96,000 2,091,220	349, 562	199, 155	3
ake township iberty township jacisel township	. 16 . 53	1, 296 20, 179	248 8, 640	1,001	1,045	82 2, 201	287 2, 658	83 15, 540		. 2,094	166,000 278,780	64,975	30,175	
lott township Iountain township	42	932 14, 823	20 1, 634		10 966	63 797	743 588	10, 670		112	89, 250 337, 605	48,850	16, 450 22, 125 33, 360	
ak Bar township aott River township aott Valley township	- <u>28</u> 41	10, 583 3, 998	1, 057 748	61	10	222 264	1, 845 974	5, 600 66	1,284	531	219, 375	38, 090	17,625	
sinss Bat Lownship	. 17	57, 705 574	13, 171 120			1, 695	17, 162 137	21,007 42	254	16	37,900	10, 100	5,625	
quaw Valley township. able Rock township	8		674 19, 397			163 8, 323	3, 573	300 70, 969			324, 900	139, 200	15, 575	
ennant township reka township		1, 712 38, 867	130 6, 741) 25	110	112 2, 791	980 5,207	355 14, 518			39, 500	6, 800 808, 300	1,350	
Solano County		451, 461	137, 282			141, 289	20, 351	78, 599						
enicia township. enverton township	48	15, 197	2, 347	7 2	400	7, 669		4, 559	5	160	659, 555	126 850	62.750	
tenira Learnshire	151	21, 719	6, 640 6, 968	234	989	7,750	5 4	55		6 224 - 331	2, 259, 675	237, 200 401, 200 517, 82) 115, 950 205, 690)
reen Valley township. Jaine Prairie township.	20	12,838	4, 694 4, 600	3 2229	1 516	4, 598 4, 637	4, 183 10	14, 896) (4 289	11 843 597	1 85.944	E 1 35,000	
enteruma township lo Vista township	74		6, 11 27, 44	5 226	5, 483 7, 517	4, 916	20 5	5, 79	5 3	4 3,796	1, 083, 392 5, 555, 956 11, 981, 288	il 133,850	n i 68.600) 4
lveyville township gisun township.	352 275	60, 957	34, 99 12, 41 9, 07	6 804 7 3 97	6, 187 2, 370	39,984	6,631	20, 46	5 2,09 3 12	0 1,910	11, 981, 288	475, 67 1, 929, 47 1, 006, 54	0 964, 050 1 566, 752	
remont township acaville township allejo township	. 292	42, 314	9, 07 18, 08 2, 91	2 4.53 4 275 4	877	5, 965 9, 282 9, 229	384 4, 789 3	15, 46 1, 21 6, 23 3, 17	5 1,24	3 434 7 1,547	2, 183, 950 7, 402, 41	312, 50 1, 131, 06	164,500 5 601,000	$) 1 \\) 3$
Sonoma County			187, 03											
naly township	1. 245	13. 767			1, 427	109, 599	167, 727	240, 90	5 2,23	1 3, 560			3 2. 259. 35	
loverdele township	- 142	73, 548	20, 88 5, 00 4, 74 1, 67	0 404	466	18, 085 1, 433 1, 531	7,982	56, 78	5 1, 22	6 4,109 7 1,562	2, 914, 37	5 584, 20	0 287, 53 261, 70	
eaksburg township	43	14.900	2 I.Z. 364	7 10	357	4, 955	43,854	4,50	9 1,01 8 9,10	4 1,098	1,629,83	688, 85 688, 85 1, 785, 74 2 1, 785, 59	0 289,75	
iealdsburg township nights Valley township cean township etahuma township	. 4	34, 862	8, 23 1, 11	5 64	208	515 2, 314	10.835	11.80	9 2,41 1 6,19	5 2,568	2,063,05	$\begin{array}{c ccccccccccccccccccccccccccccccccccc$	0 212,15	Ď
BUARDAN FRAISSID	- 1 Bi	5 14, 352	1.29	4 71	183	14, 365	1,209	2,50	2 15	7 8, 592	11,956,20	0 4, 482, 06	4 2, 035, 10	0 5 5 0
ussian River township alt Point township	8	89, 400	10,67 1,12 28,08	3 382	8 451 7 161	2, 442	6, 244 40, 723	13,92	5 1,21	0 1,86	7, 227, 54	0 1, 396, 22	$\begin{array}{c c c c c c c c c c c c c c c c c c c $	0
anta Resa tewnship		95, 622	28,08	3 76	1 2,585	13, 811	21.716	16.06	5 4 44	7 1,114 0 8,158	* 1 996, 90 21 915 75	U 195,44	0 109, 47 1 9 200 27	5
onoma township allejo township			13, 22 21, 05	9 8 5 6% 8 2	8 . 929	8,701	7.170	80, 64 5, 92 8, 51	7 2,75	8 5, 19 5 2, 31		0,012,01	1 0, 200, 21	5

¹ Forest and Table Rock townships.

NUMBER OF FARMS, FARM ACREAGE, AND SPECIFIED FARM VALUES, BY COUNTIES AND MINOR CIVIL DIVISIONS: 1930—Continued

		ALI	L LAND IN I	FARMS, A	APRIL 1, 19	30, CLASS	IFIED ACCC	RDING TO	USE IN 1	929	SPECIFIEI	PARM VALU	'ES, APRIL I,	1930
COUNTY AND MINOR CIVIL	Num- ber of farms		c	rop land	1	1	Pasture lar	ıd	Wood- land			-		Farm
DIVISION	April 1, 1930	All land in farms	Crops har- vested	Crop failure	Idle or fallow	Plow- able	Wood- land	All other	not used for pas- ture	All other land in farms	Farm land and buildings	All farm buildings	Farmers' dwellings	imple- ments and ma- chinery
		(acres)	(acres)	(acres)	(acres)	(acres)	(acres)	(acres)	(acres)	(acres)	(dollars)	(dollars)	(dollars)	(dollars)
Stanislaus County Ceres township	5, 743 1, 145	772, 625	269,088	14, 196 522	76, 497	122,078	<u>36, 087</u> 845	227, 318	<u>\$55</u> 48	27,008	97, 699, 528	16, 770, 046	9, 681, 251	5,007,250
La Grange township	37 1,407	37, 110 79, 116	5 100	100 795	1, 804 2, 019 3, 632	9, 392 4, 073	3, 667 4, 583	16, 491 8, 150	145	327 5, 046	1, 828, 742 25, 343, 772	102, 500 4, 795, 932	2, 005, 118 49, 325 2, 966, 090	49, 235
Newman township	276 573	155, 467 137, 057	52, 692 22, 039 32, 051 27, 494 3, 936	542 464	9,853 7,517	23, 757 57, 684	17, 918 3, 955	78, 223 31, 640	65 25	8,070 8,721	7,433,712	1, 091, 642 1, 815, 815	452,040 720,370	345, 825 452, 503
Patterson township	97	127, 693 5, 273	27, 494 3, 936	8,017	21, 652 771	6, 981 274	4, 190	55, 384 4	20	8, 955 191	11, 369, 276	1, 521, 235 224, 170	729, 543	504, 495 48, 310
Turlock township	1, 277 548	5, 273 62, 134 103, 290	36, 671 47, 108	2, 692 967	5, 043 24, 206	3, 973 13, 769	400 529	8, 643 13, 837	23 24	4, 689 2, 850	14, 119, 852 9, 852, 540	3, 059, 865 1, 364, 360	1, 842, 615 706, 050	634, 373 582, 026
Sutter County		343, 654	181, 903	5, 598	34, 192	88, 902	47, 259	25, 119	8,450	12, 233	57, 300, 157	6, 607, 415	8, 692, 958	3, 607, 761
Butte township	317 278 347	83, 507 73, 159	21, 444 32, 593 46, 238	1,480 1,406	4, 163 15, 869 6, 352	6, 748 14, 771	39, 057 1, 868	7, 727 2, 471	539 281	2, 349 8, 900	7, 668, 421 7, 555, 265 12, 515, 462	987, 125 902, 754 1, 345, 600	586, 610 418, 482	496, 946 517, 535
Sutter township Vernon township Yuba township	448 368	83, 162 81, 683 22, 143	40, 238 63, 552 18, 076	090 1, 487 533	6, 352 6, 622 1, 186	8, 422 3, 623 338	5, 012 962 360	13, 814 478 629	576 1, 654 400	2, 058 3, 305 621	12, 515, 462 19, 950, 052 9, 610, 957	1, 345, 600 1, 764, 382 1, 607, 554	782, 850 979, 670 980, 896	820, 431 1, 178, 467 594, 382
Tehama County		1, 195, 798	67, 745	3, 340	28, 971	204, 948	271, 929	594, 159	1, 577	28, 127	30, 07B, 182	4, 500, 599	2, 422, 890	1, 368, 106
Corning township Gerber township Los Molinos township	712 201	325, 304 38, 284 140, 826	26, 973 10, 101	1, 788 174	14, 608 2, 089 1, 123	78, 733 8, 444	46, 977 533	145, 206 14, 761	673 75	10, 346 2, 107 1, 934	12, 114, 793 2, 642, 640 3, 781, 431	1, 812, 525 375, 322	1, 024, 350 219, 550	542,067 145,605
Red Bluff township	270 622	140, 826 691, 382	10, 101 8, 879 21, 792	637 741	1, 123 11, 151	6, 784 111, 037	2, 132 222, 287	119, 097 315, 095	290 539	1, 934 8, 740	3, 781, 431 11, 539, 318	637, 524 1, 675, 228	331, 600 846, 890	207, 695 472, 789
Trinity County	<u>325</u> 88	184, 523	7,357	223	1, 462	10, 641	59, 874	90, 140	10, 216	4, 610	3, 024, 587	661, 103	\$17, 292	173, 894
Hay Fork township Junction City township Mad River township	80 91	28, 807 8, 977 132, 472	2,831 1,068 1,562	63 30 55	520 - 368 213	1, 796 376 7, 482	12, 437 2, 136 38, 513	9,504 720 77,623	815 2, 749 5, 811	841 L, 530 1, 213	678,000 441,280	195, 700 108, 900 136, 253	102,900 56,050	54, 111 22, 950
Trinity Center township Weaverville township	24 42	8, 619 5, 648	934 962	40 35	280 81	771 216	4, 393 2, 395	1,237 1,056	410 431	554 472	1, 265, 287 382, 750 262, 250	124, 050 96, 200	59,992 47,350 51,000	56, 278 20, 275 20, 280
Tulare County		1, 192, 432	374, 607	(68, 072	101, 332	90, 686	498, 418	6, 281	41, 902	151, 032, 619		10, 831, 932	7, 483, 811
Alila township Allensworth township Alpaugh township	390 6 72	53, 356 772 68, 626	34, 701 55 5, 638	1, 260 13 23	4, 633 27	3, 549	1, 263	5,885 663 60,687	14	2,051 14 350	7, 806, 800 56, 750	656, 815 3, 500	482, 895 2, 500 68, 830	877, 464 1, 265
Angiola township Dinuba township	40 1,038	36, 042 54, 413	7,725	1,409 275	1, 922 918 2, 229	6 502 718	7	24,705 15,767	17	783 3, 568	1, 399, 795 1, 319, 325 10, 799, 530	100, 940 88, 770 1, 985, 282	08, 330 25, 750 1, 351, 455	55, 640 87, 875 581, 153
Ducor township	389 380	184, 409 109, 785	50, 207	1, 395 419	14, 823 2, 016	16, 645 10, 177	12,755 4,207	86,485 71,176	3,006	2,099	10, 899, 513 11, 891, 302	961, 464 1, 241, 516	551,945	439, 584 803, 647
Lemon Cove township	323 414	117, 627 26, 457	16, 813 12, 639 16, 102	241 592	1, 359 1, 467 7, 582	7,065 4,759	31,072 15	60, 569 2, 893	1,952	2,730	11, 122, 498	1,032,445 1,518,840	550, 445 1, 023, 385	491,083 796,897
Orosi township Porterville township Springville township	522 767	86, 335 123, 940	23, 905 34, 335	845 1,128	12, 320	8, 883 9, 886	19, 219 8, 415	23, 083 50, 086	165	2,818 7,605	8,062,140 17,245,888 1,429,185 8,985,499	1,058,466 2,081,417	719,285	463, 172 735, 577
Strathmore township	77 337 257	23, 205 48, 960 41, 474	2,068 12,503 23,045	64 195 478	347 794 4, 027	1,108 8,905 736	6, 002 808 68	12,361 29,697 9,614	561 5 151	694 1,053 2,955	1, 429, 185 8, 985, 499 5, 389, 575	159,498 931,167	90,823 557,005	66,075 402,222
Tulare township Visalia township	1, 022 1, 120	114, 787 102, 244	55, 493 47, 546	1, 854 993	6, 286 7, 322	16, 669 16, 724	498 6, 307	26, 390 18, 357	394 16	3, 355 7, 203 4, 979	16, 508, 188 21, 015, 085	675, 475 2, 615, 456 2, 662, 501	345, 675 1, 453, 065 1, 519, 942	336,090 749,452 1,097,115
Tuolumne County	293	206, 615	6, 584	834	2, 637	26, 810	82, 318	82,716	2, 308	2, 408	3, 531, 485	806, 685	454, 225	210, 693
Township 1 Township 2 Township 3	53 49 50	60, 528 15, 714 63, 006	1,289 1,191 1,535	14 141 125	679 454 518	3,185 2,932 8,901	25, 230 4, 879 28, 779	28, 757 4, 359 25, 346	1,008 846 205	368 912 107	1, 026, 000 560, 650 504, 640	178, 135 167, 625 108, 400	95,850 108,525	51, 858 31, 695
Township 4 Township 5	101 40	56, 986 10, 381	1, 682 887	314 240	413 573	6, 391 12, 761 1, 541	18, 445 4, 985	22,943 1,311	33 218	395 626	981, 135 459, 060	223, 450 129, 075	62, 250 118, 250 69, 350	28, 345 61, 600 37, 200
Ventura County		444, 136	144, 259	6, 946	9, 874	29, 289	23, 977	192, 704	4, 278	82, 714	144, 982, 592	11, 768, 042	5, 977, 974	5, 812, 790
Fillmore township Fillmore township Ojal township Oxnard township Pirut township	185 253 106	93, 777 30, 300 15, 738	43, 169 8, 448 12, 396	2, 804 363 891	2, 139 871 826	1,466 918 77	1,327 1,415	37, 516 15, 331 2	90 2 6	5, 266 2, 952 1, 538	20, 903, 937 17, 706, 684 8, 044, 717	1, 589, 051	624, 850 877, 306 409, 425	959, 102 241 A10
Ojai township Oxnard township	217 161	31, 975 31, 256 59, 977	4,612	1, 112 309	1, 165	1.665	6, 081 665	10,572 3.670	1, 860 67	4, 908 2, 627 2, 053	26, 963, 937 17, 706, 684 8, 044, 717 9, 204, 173 15, 803, 946 8, 118, 500	1, 326, 600 1, 589, 051 662, 570 1, 509, 818 1, 144, 213 382, 747 1, 935, 251	775.100	842, 804 959, 102 341, 619 265, 630 596, 307 167, 908
Santa Panla townshin	167	59, 977 24, 219 81, 550	4, 612 21, 526 3, 678 9, 246	54 80	1,085 646 116	1,307 10,195 197	60 120	43, 291 9, 978	50	4.432	8, 118, 500 17, 126, 356 15, 904, 214	882, 747 1, 935, 251	576, 985 151, 400 699, 194	167, 908 756, 164
Simi township Ventura township	224 294	81, 550 75, 340	23, 224 17, 960	1, 171 162	1, 894 1, 232	5,257 8,207	2, 339 11, 970	41,290 31,054	1,538 660	4, 837 4, 101	15, 904, 214 25, 909, 995	963, 932 2, 253, 860	581, 242 1, 332, 382	756, 164 500, 167 823, 089
Yolo County Blacks township	1,641	488, 252	218, 147 11, 537	4,771	58, 252 4, 612	66, 380 6, 929	40, 938	80, 387 7, 393	4, 388	14, 989	67, 574, 316	8,096,774	4,028,158	3, 670, 816
Blacks township Cacheville township Capay township	104 114	13, 720 57, 658	7, 632	342 333	2, 202 9, 516	2,393	249 17, 643	144 6,576	13 2, 109	745 1,165	2, 632, 775 2, 396, 175 3, 001, 980	407, 100 859, 740	243,650 223,150	138,980 234,242
Cottonwood township	115 119	19, 803 55, 596	17,729	142 796	187 9.824	5, 575 107 10, 585	91 400	142 13,219	85	1, 320		407, 100 359, 740 565, 523 729, 525	289, 487 369, 750	481,613
Esparto township	52 65	27, 639 9, 788	11, 821 4, 754	78 158	6, 604 1, 418	6,865 1,241	478	1, 122 329 334	8 5 1, 277	608 123 1 903	2,008,095 1,485,368	211, 390 174, 828	130, 350 110, 026 218, 450	146, 484 73, 410
Buinda township	64 95 122	53, 388 17, 879 67, 545	40, 571 4, 790 19, 666	235 138 1,700	3, 065 1, 176 3, 089	2,484 519 8,322	8, 619 891 13, 186	9,501 20,236	675	123 1, 803 864 671	1, 438, 150 6, 379, 272	723, 320 211, 390 174, 828 792, 163 217, 750 802, 790 621, 482 740, 100	132, 320 352, 760	81,430 252,516
Cacheville township Capay township Clarksburg township Dunnigan township Esparto township. Grafton township. Grafton township Huah township Washington township Washington township Winters township	170 147	16, 885	12, 676 15, 738	233 141	1,230 3,606	8, 322 854 8, 552	169 1, 378	802 9,809	10	1,614	6, 661, 043 5, 687, 820 2, 008, 095 1, 485, 368 11, 266, 813 1, 438, 150 6, 379, 272 7, 192, 485 4, 738, 985 12, 805, 365		218, 450 132, 320 352, 760 273, 805 380, 300 1, 061, 750	380, 716 146, 484 73, 410 393, 874 81, 430 252, 516 243, 220 325, 605 756, 088
•	395	75, 406	37, 170	284	11, 723	11,954	873	10, 780	211	2, 411		2,116,873		
Yuba County Camptonville township Marysville township	<u>548</u> 8	260, 186	42,502	1,248	18, 389	44,792	60, 577 1, 205 45, 374	86, 325 371 46, 784	4, 512	8, 841 73 2 891	16, 709, 768 39, 000 13, 056, 884	2,051, 316	927,040 5,500 751 840	899, 618 2, 325 652, 023
Wheatland township	469 71	180, 126 78, 145	32, 078 10, 258	1, 190 58	13, 283 3, 106	34,024 10,668	45, 374 13, 998	46, 784 39, 170	4, 502 10	2, 891 877	13, 050, 884 3, 613, 884	1,400,930 639,986	751,640 169,900	652, 023 245, 270



Counties, Principal Cities, Rivers, and Mountains

COLORADO

NUMBER OF FARMS, FARM ACREAGE, AND SPECIFIED FARM VALUES, BY COUNTIES AND MINOR CIVIL DIVISIONS: 1930

	1	jan ana kan				111910					1			
		ALL	LAND IN PA	RMS, AP	RIL 1, 193	90, CLASSIFI	ED ACCOR	ding to us	E IN 1929		SPECIFIE	D FARM VAI	LUES, APRIL	1, 1930
	Num- ber of		C	rop land		F	asture lar	ıđ						Farm
COUNTY AND MINOR CIVIL IMVISION	farms April	All land				1988 - 5 - 9 Sec. 6 - 10 - 10 - 10 - 10 - 10 - 10 - 10 -	1199 1 1 199 199 199 199 199 199 199 19		Wood- iand not used for		Farm land and buildings	All farm buildings	Farmers' dwellings	imple- ments
	1, 1930	in farms	Crops har- vested	Crop failure	Idle or failow	Plow- able	Wood- land	All other	pasture	farms	Daugues			and ma- chinery
		(acres)	(actes)	(acres)	(acres)	(acres)	(acres)	(acres)	(acres)	(acres)	(dollars)	(dollars)	(dollars)	(dollars)
THE STATE	59, 956	28, 876, 171	6, 756, 898	858, 052	840, 234	4, 214, 777	1,410,744	13, 712, 856	130, 719	958, 391	629, 346, 675	118,391,947	64, 388, 658	50, 241, 437
Adams County	1.912	557, 561	220, 919	30, 074	54, 987	95, 178	1, 098	129, 059	386	25, 866	23, 143, 053	4, 386, 014	2, 569, 065	1, 760, 842
Pres. 1, North Bilou	69	65, 345 53, 754	15,266 19,909	3,028 4,066	1, 737 9, 285	13, 853 17, 463		29, 303 1, 101		2, 158 1, 930	727,080 813,225	75, 410 85, 775 57, 350	42, 615 57, 390	77, 095 76, 875
Prec. 2, Comanche Prec. 3, Bex Elder Prec. 4, Watkins	52 19	28, 896 48, 038	14, 334 19, 519	1, 781 2, 166	2, 100 9, 174	5,901 12,458		2, 579 2, 564 1, 418	42	2,201 2,157 1,515	569, 270 861, 100 839, 880	116,000 134,100	27, 450 67, 500 64, 375	50, 140 92, 330 68, 895
Proc. 5, Barr Proc. 6, First Creek Proc. 7, North Platte and	70 38	19,121 17,369	8, 835 7, 299	1, 201 395	2, 102 3, 576	4,008 3,247	20	1, 849		883	610, 415	72, 400 309, 650	32,100	43, 275
Brighton city Prec. 8, Moreland		18, 157 16, 219	7,908 9,357	1,826 2,043	209 1,966 194	622 285 1,063	304 215	1, 256 1, 159 1, 127	9	963 1, 194 350	1, 785, 400 1, 325, 625 1, 588, 225	177, 625 390, 625	183, 575 88, 300 240, 150	106, 820 91, 430 112, 425
Prec. 9, Henderson Prec. 18, Lower Platte Prec. 11, Dapont	66	12,962 9,418 2,622	8, 254 4, 739 1, 435	1, 966 311 256	1, 545	355 200	187	1,459 853		822 332 75	907, 457 571, 040 101, 440	167, 702 135, 650 26, 900	85, 200 88, 000 18, 350	62,098 27,218
Prec. 12, Antera Prec. 13, Eastlake	12 108	1,078 22,253 6,187	402 13, 839 3, 445	42 1, 119 257	60 3, 292 729	82 604 10	28 123	461 2, 220 706	15 12	1,545 905	1,962,965 1,231,725	383, 110 318, 775	146,900 225,705	4,600 124,703 95,365
Prec. 14, Lower Clear Creek. Prec. 15, Westminster Prec. 16, Retreat Park	56 94	4, 141 1, 445	2,617	290 75	662 40	324	5	59 10		189 298 32	649, 450 824, 850 216, 850	141,000 207,630 113,950	93, 025 151, 775 86, 300	25, 635 54, 190 9, 110
Prec. 17, College Prec. 18, San Arroya Prec. 19, Badger	: 583	157 56, 802 36, 217	105 15, 112 4, 398	477	10 3, 573 1, 132	7, 817 705		6 29, 277 29, 365		546 177	789, 510	91, 700 32, 150	42,900	86, 390 20, 800
Pres. 29, South Bijou Pres. 21, Bennett Pres. 23, Adams City	63 53	45, 374 29, 470	17, 758 14, 254	1, 553	2, 038 5, 535	8, 791 4, 561	80	12, 806 2, 533 349		2,418 873 523	595, 430 560, 035 861, 090	76, 710 69, 520 265, 850	42, 175 40, 650 180, 800	98, 930 74, 240 82, 725
Prec. 22, Adams City Prec. 23, Sable Prec. 24, East Aurora	49	2, 684 15, 248 322	1,077 3,887 168	13 699 77	604 1, 548 38	100 4,950 5	18 18	8, 409		637 34	861, 090 1, 212, 955 188, 306	125, 600 85, 807 203, 550	72, 300 49, 750	54, 555 9, 742
Pres. 25, Derby Prec. 26, Rose Hill	55 109	6, 979 6, 835	5, 788 4, 119	103 1, 238 2, 955	31 347	505 372	100	414 330 2,880	300	138 429 2,331	850, 100 732, 775 617, 705 509, 750	203, 550 213, 525 103, 400	104, 200 118, 580 56, 250	76, 100 35, 640 67, 215
Prec. 27, Strasburg Prec. 28, Baker Prec. 29, Utah Punction	60 60 48	33, 412 1, 471 585	14, 958 1, 145 383	33	80	6, 824 94 20		2,000 3 63		116 95	509, 750 276, 780	130, 750 73, 800	93, 950 55, 075	21, 535 10, 266
Alamosa County	681	925, 199	59, 476	1, 617	5, 274	14, 398	1, 490	185, 708	181	7, 103	6, 777, 009	1, 186, 780	669, 627	ŏ78, 907
Prec. 8, Stanley Prec. 9, Heoper	81 87	28, 467 78, 258	11, 310 8, 856	65 337	580 278	1,853	25	12, 132 63, 739	100	467 1,081	1, 436, 645 1, 070, 250	201, 850 115, 135	109, 950 58, 725	100, 657 82, 538
Prec. 16, Mosca. Prec. 11. McGinty	86 64	25, 563 12, 915	6, 908 5, 111	491 55	1, 746 393	8,842 2,407 2,492	380 141	11, 811 4, 103	30	1,840 620	799, 159 541, 835	102, 050 115, 375	65, 950 78, 575	73, 287 33, 810
Prec. 12, Baldy Prec. 13, Parma Prec. 14, Star	21 100	29, 032 10, 802 23, 065	4, 430	356 285	. 337	130 2, 895 687	320 510 104	21, 879 1, 902 11, 565	1	149 728 867	724, 400 436, 860 1, 315, 600	110, 200 118, 470 313, 600	59,825 57,550 183,502	44, 840 42, 620 163, 105
A liother minor civil divs. (8).	. 28	19, 150	8, 917	28		92	60	8, 572		1, 851	452, 260	110, 100	55, 550	163, 105 33, 550
Arapabae County Pres. 1, West Sheridan	1, 825	459, 673 3, 425	154, 367	9,066		149, 946 851	3, 448 25	116, 481 355	406	11, 721	17, 884, 017	4, 112, 795	2,001,680	1, 212, 567
Prec. 2, East Sheridan Frec. 3, Giendale	. III)	1, 246 3, 945	651	68	67	124	138	51 51 156		172 152 378	939, 200 614, 100 1, 518, 800	187, 100 169, 100 512, 750	80,000 114,510 173,100	23, 025 22, 700 104, 885
Pres. 4, Southeast Little- ton Pres. 5, North Englewood. Pres. 6, Southwest Engle-	72 12	2, 037 120		27	433	142	105 12	57		283 19	804, 950 328, 650	270, 300 246, 000	178, 400 27, 500	27, 166 19, 100
Wood Pree. 7, Dry Creek	20	16, 153	5, 541	2 528		5 2, 164	652	6, 024		14 273	165, 100 517, 400	80, 800 129, 500	43, 950 68, 200	3, 450 39, 350
Proc. 8, North Littleton Proc. 9, Broadway Proc. 10, Boutheast Engle-	68	8, 236	4, 373	63 168			2 629	45 916	2	226 431	341, 900 1, 204, 100	35, 100 310, 800	18, 900 139, 650	12, 650 52, 325
wood Prec. 11, Meivin Prec. 12, Southwest Little-	. 18 43	21, 918	8, 536	427				20 400		105 285	230, 620 726, 540	32, 300 139, 630	23, 750 67, 100	5, 425 58, 875
ton Pres. 13, Coal Creek Pres. 14, Byers Pres. 15, Deer Trail	64 72 93	77, 165	16, 092 28, 867	15 553 762	542 3, 278	20, 443	120 399 565	655 11, 478 20, 967	1 856	562 1,060 1,927	968,400 1,164,555	282, 770 116, 540	186, 175 54, 515	37, 265 02, 725 162, 802 160, 609
Prec. 15, Deer Trail Prec. 16, Aurora Prec. 17, Well Creek	. 19月	154,422	85.572	2,996	925 8, 166	87, 540 4, 159	565 700	72, 956	12	3, 733 638	1,004,445 1,548,440 1,606,815	155, 875 176, 830 369, 100	54, 515 86, 200 89, 330 206, 400	101, 627
Prec. 18, Sullivan Prec. 19, Northwest Engle-	71	5, 548	2, 725		1, 931 304	81, 604 1, 021	100	775 854	32	422 410	1, 606, 815 1, 306, 782 1, 132, 795	369, 100 237, 225 350, 400	101, 150 133, 450	177, 640 54, 579
Wood Proc. 28, Northeast Engle- wood	. 3					•				17	17,000	4,000	3, 600	
Pres. 21. Garden Home. Pres. 22. South Englewood	. 20	2 147	1.689	_	. 17	101 955	6	10 140 142	3	128 200 286	192, 100 626, 275 805, 050	87, 625 140, 700 128, 350	27, 800 95, 550 82, 400	995 32, 050 22, 664
Archuleta County	388				2, 819	8, 040	96, 047	28, 754	1, 478	9, 274	2, 028, 562	430, 625	240, 670	181, 099
Proc. 1, EastPagess Springs Proc. 2, Kearns Proc. 3, Chroma	- 68 - 40 - 37	9, 928	4.99	144		151	21, 527	2, 938	9 522	85 303	417, 505 65, 410	98, 300 12, 280 51, 305	54, 050 7, 410 28, 360	45, 930 7, 925
Pres. 4, San Juan River Pres. 5, Central Pagesa	. 83	18, 122	1, 125	112	213	818	13, 798 15, 414	11, 475 695	214 80	251 165	65, 410 303, 572 116, 870	51, 305 14, 775	28, 360 8, 975	23, 891 7, 140
Springs Pres. 6, Piedra Pres. 7, Arbedes	1 21	13, 803 10, 131	1,863	71	- 60 187 176	276 131 430	140 9,996	1, 295 1, 071	173	5, 289 811	104, 600 180, 690	22, 400 35, 900	16, 100 17, 955	8, 410 19, 708
Prec. 7. Arbedes. Prec. 8. Pagess Junction. Prec. 8. West Pagess Springs.	. 40	10, 197	466	95	330	731	1,820 5,008	2, 408 3, 159	480	2, 074 408	262, 860 67, 632	65, 650 14, 615	45, 600 10, 135	24, 395 6, 800
	~ ; 4963	, way 914	- · · · · · · · · · · · · · · · · · · ·	. tau	629	1, 817	23, 552	718		388	509, 423	115, 400	52, 085	37, 405

NUMBER OF FARMS, FARM ACREAGE, AND SPECIFIED FARM VALUES, BY COUNTIES AND MINOR CIVIL DIVISIONS: 1930—Continued

	ALL	LAND IN F	ARMS, AP	RIL 1, 19	BO, CLASSIF	IED ACCOR	DING TO US	E IN 1929		Specific	D FARM VAL	UES, APRIL	1, 1930
Num- ber of farms		C	rop land		F	'asture lan	đ	Wood-	All	Farm land			Farm Imple-
April 1, 1930	All land in farms	Crops har- vested	Crop failure	Idle or fallow	Plow- able	Wood- land	All other	used for	land in	and buildings	All farm buildings	Farmers' dwellings	ments and ma- chinery
	(acres)	(acres)	(acres)	(acres)	(acres)	(acres)	(acres)	(acres)	(acres)	(dollars)	(dollars)	(dollars)	(dollars)
1, 750	1, 126, 576	276, 792	20, 969	99, 002	510, 423	495	188, 030	753	30, 112	17, 158, 962	1, 478, 370	727, 212	1, 590, 569
176 191 112 171 64 44 177 71 88 162 118 182 21 90 0 38 45	$\begin{array}{c} 107,\ 209\\ 85,\ 704\\ 71,\ 736\\ 105,\ 662\\ 65,\ 233\\ 65,\ 068\\ 100,\ 471\\ 46,\ 512\\ 52,\ 842\\ 121,\ 706\\ 63,\ 939\\ 114,\ 936\\ 13,\ 385\\ 54,\ 133\\ 23,\ 620\\ 35,\ 960\\ \end{array}$	$\begin{array}{c} 23,753\\ 28,077\\ 23,125\\ 31,708\\ 3,647\\ 2,474\\ 452\\ 10,181\\ 10,524\\ 18,625\\ 30,716\\ 3,974\\ 19,968\\ 5,751\\ 12,243\\ \end{array}$	3, 039 1, 415 990 1, 870 612 195 2, 659 1, 808 3, 009 1, 573 1, 233 1, 233 974 1, 137 405	11, 289 21, 927 6, 688 14, 611 1, 634 297 4, 335 8, 509 4, 728 1, 548 7, 401 7, 401 7, 401 2, 775 4, 066 2, 433	17, 377 35, 960 54, 062 27, 026 52, 867 8, 330 22, 781	50	480 330 4, 299 29, 711 54, 205 470 27, 352 12, 304 22, 358 6, 388 545 5, 735	734 734 7 	3, 613 497 1, 427 2, 518 3, 699 3, 489 3, 575 18 5, 067 2, 813 361 190 1, 247 845 552	2,066,395 1,769,066 1,379,120 1,998,422 482,405 368,817 1,472,196 749,85 749,85 749,85 749,164 1,431,452 942,630 1,775,470 183,080 792,040 460,000 518,855	167, 720 171, 085 95, 050 140, 040 46, 576 42, 975 172, 430 62, 175 124, 153 112, 196 106, 185 26, 040 74, 420 20, 350 44, 475	109, 395 96, 605 56, 007 83, 780 21, 553 14, 455 53, 495 44, 800 33, 060 49, 410 33, 035 58, 142 12, 250 24, 150 13, 375 23, 040	144, 855 188, 770 127, 990 224, 016 33, 700 146, 920 74, 175 59, 050 128, 792 96, 540 128, 792 96, 540 145, 300 9, 840 67, 406 52, 750 68, 775
889	540, 938	87, 492	4, 200	6, 872	66, 160	962	868, 579	373	6, 300	10, 112, 517	1, 566, 746	882, 259	828, 895
62 119 62 80 67 56 58 72 69 121 60 56	76, 660 20, 773 26, 426 70, 607 15, 624 6, 479 30, 137 33, 073 121, 667 45, 579 46, 681 32, 232	5,460 13,701 8,309 9,845 9,873 2,877 5,611 8,956 3,627 9,671 3,640 5,922	83 120 255 650 147 191 236 277 613 1,078 380 170	302 733 535 330 388 80 335 719 831 1, 641 695 283	$\begin{array}{c} 1,017\\ 3,418\\ 2,912\\ 10,856\\ 1,881\\ 1,209\\ 2,098\\ 645\\ 22,258\\ 7,106\\ 9,120\\ 3,580\\ \end{array}$	10 5 178 200 351 3 	69, 196 2, 040 13, 289 54, 901 2, 977 1, 687 29, 468 20, 990 94, 056 25, 423 32, 679 21, 873	135 8 220 10	457 753 1,121 25 353 197 969 1,135 279 660 157 194	848, 680 2, 204, 450 614, 780 506, 277 1, 163, 975 397, 870 909, 864 1, 122, 890 909, 864 1, 122, 890 281, 622 573, 025	140, 250 332, 650 84, 470 55, 995 206, 200 86, 525 136, 325 150, 850 58, 326 218, 260 18, 395 79, 500	88, 750 170, 960 56, 900 29, 230 103, 500 56, 025 77, 025 90, 275 24, 915 130, 750 11, 463 41, 875	59, 960 210, 590 60, 775 33, 980 111, 130 28, 255 53, 405 84, 748 27, 797 84, 655 14, 975 47, 625
1, 473	203, 813	84, 531	3, 656	7, 541	13, 847	28, 824	57, 394	697	8, 823	18, 128, 233	4, 242, 879	2, 439, 040	1, 078, 683
88 119 34 157 80 66 4 20 5 5 5 30 109 105 997 24 24 28 72 5 5	$\begin{array}{c} 4,590\\ 22,389\\ 6,480\\ 16,060\\ 11,608\\ 14,804\\ 3,657\\ 3,590\\ 2,593\\ 1,940\\ 2,593\\ 1,940\\ 2,918\\ 2,177\\ 1,578\\ 20,203\\ 3,092\\ 16,813\\ 3,635\\ 5,266\\ 4,668\\ 4,668\\ 7,072\\ 4,369\\ 7,43\\ 3,183\\ 3,18507\\ 9,897\\ 1,742\\ \end{array}$	$\begin{array}{c} 3,727\\ 10,430\\ 2,252\\ 8,660\\ 7,541\\ 3,732\\ 209\\ 140\\ 14,333\\ 209\\ 140\\ 14,833\\ 9,766\\ 2,515\\ 1,433\\ 9,766\\ 2,515\\ 1,433\\ 9,766\\ 2,515\\ 1,433\\ 9,766\\ 3,841\\ 1,354\\ 1,354\\ 7,536\\ 3,841\\ 1,354\\ 7,536\\ 1,354\\ 1,354\\ 7,536\\ 1,354\\ 1,356\\ $	81 1,016 44 43 63 63 75 196 37 196 37 197 9 9 374 70 31 24 822 341 167 22 341 167 167 167 167 164 164 164 164 164 164 164 164	109 880 419 287 10 163 355 259 187 871 196 211 	$\begin{array}{c} 189\\ 1,774\\ 140\\ 01,107\\ 282\\ 282\\ 222\\ 322\\ 1,095\\ 5\\ 1,198\\ 20\\ 377\\ 257\\ 458\\ 20\\ 521\\ 499\\ 192\\ 125\\ 321\\ 230\\ 1,047\\ 487\\ 95\\ \end{array}$	855 308 321	95 1, 913 3, 803 864 4, 500 1, 052 190 747 1, 757 2, 230 233 7, 498 383 2, 156	290 211 8 24 15	359 1, 144 370 892 326 127 7 12 183 137 190 522 321 338 848 367 322 100 166 229 505 877 	$\begin{array}{c} 1, 310, 483\\ 1, 758, 350\\ 385, 085\\ 2, 199, 765\\ 1, 307, 880\\ 069, 350\\ 24, 500\\ 24, 500\\ 24, 500\\ 24, 500\\ 24, 500\\ 26, 300\\ 64, 100\\ 22, 200\\ 40, 450\\ 548, 795\\ 548, 7$	164, 158 375, 175 73, 950 258, 600	114,830 268,280 41,150 136,650	62, 633 114, 655 126, 965 126,
807	74, 023	19, 004	417	1, 915	2, 241	19, 412	25, 443	948	4, 643	3, 132, 970	879, 800	512, 875	257, 144
19 37 24 29 29 17 15 58 37 5 32 5	7, 213 7, 852 8, 693 13, 397 10, 954 1, 309 729 13, 820 5, 473 3, 080 802 701	1, 105 1, 971 4, 168 2, 016 642 237 5, 025 2, 640 8 258	48 17 25 27 37 41 15	127 117 448 208 263 50 105 229 251 60 57	12 229 182 25	777 1,420 3,436 5,029 112 50 3,138 466 - 2,685 126	5, 547 4, 514 2, 409 3, 464 403 79 2, 876 1, 267 319 224	20 224 175 351	60 95 213 1,385 09 90 54 1,935 620 8 8 97 11	219, 510 471, 900 83, 400 630, 400 510, 520 17, 600 179, 400	63, 950 80, 700 43, 250 143, 650 114, 500 5, 550 89, 300	41, 550 42, 175 62, 400 41, 050 47, 400 28, 300 94, 600 71, 100 2, 550 64, 650	23, 503 38, 345 25, 824 21, 360 8, 210 45, 910 55, 970 1, 650 9, 150
625	494, 428	128, 309	28, 828	17, 380	159, 170	1, 069	149, 130	183	10, 359	5, 887, 518	855, 255	407, 955	522, 38
128	73, 838	11	2, 896	1			7, 163	93	1, 746	1		1	
- 84 - 94	53, 074 74, 801	21, 797 25, 938 11, 320	5.096	3, 837	38, 205		692 1,237		. 554 1,033 845	920, 835 1, 032, 108 504, 490			108,91
	ber of farms April 1, 1930 1,750 176 1911 11, 1930 176 1912 1171 64 44 177 188 162 118 182 188 162 119 62 119 62 119 63 882 62 119 62 62 119 66 56 56 56 56 56 56 56 56 56 56 56 56	ber of farms April All land in farms April All land in farms 1, 1930 (acres) 1, 750 1, 126, 576 1, 750 1, 126, 576 176 107, 209 191 85, 704 171 105, 602 64 65, 203 171 105, 602 64 65, 203 182 121, 706 183 62, 842 102 114, 936 184 63, 939 185 13, 356 90 54, 133 90 54, 133 90 54, 133 91 20, 773 62 76, 600 119 20, 773 62 76, 607 19 72, 233, 073 69 121, 667 191 22, 523 64 36, 500 192 24, 520 197 16, 681 56 32, 232 116 <t< td=""><td>ber of farms April Clips All land in farms Crops har- vested 1, 300 (acres) (acres) 1, 750 1, 126, 576 276, 792 176 107, 209 23, 753 191 85, 704 28, 077 191 71, 730 23, 125 171 105, 602 31, 708 64 65, 233 3, 647 102 121, 706 27, 484 63, 939 18, 625 33, 974 102 121, 706 24, 452 71 45, 512 10, 181 88 52, 842 10, 524 102 121, 706 27, 484 63 30, 716 71 45 35, 960 12, 243 888 540, 938 97, 492 62 76, 600 5, 460 71 45, 35, 960 12, 243 888 540, 938 97, 492 62 76, 600 5, 460 72 33, 073 611 <</td><td>ber of farms April Crop land April In farms Crops har- vested Crops failure (acres) (acres) Crops (acres) (acres) (acres) 1,750 1,126,576 276,792 20,969 176 107,209 23,753 3,089 191 85,704 28,077 1,415 112 71,736 21,276 922 177 105,062 31,798 1,870 102 212,706 274,443 3,009 182 114,936 30,716 1,233 182 114,936 30,716 1,233 21 38,923 16,251 1,137 45 35,960 12,243 400 889 540,983 87,492 4,200 62 76,660 5,460 83 119 20,772 13,701 120 22,64,22 8,094 25,71 1,171 53 30,137 5,611</td><td>ber of Inrms Aprili 1950 Crop land Infarms Crop land Crops Intr- vestied Crop land filture (acres) (acres) (acres) (acres) (acres) (acres) (acres) (acres) (acres) (acres) (acres) (acres) (acres) (acres) (acres) 1,750 1,126,576 276,792 20,999 99,002 176 107,209 23,753 3,059 1,870 14,611 64 65,233 647 6125 1,534 177 105,052 31,798 1,870 14,611 64 65,053 2,474 105 2277 177 10,6471 24,452 2,559 4,535 188 63,939 18,625 1,733 1,463 118 63,939 18,625 1,374 4,665 21 13,385 3,974 2,766 3,022 121 14,933 3,072 147 388 500 76,600 5,400<td></td><td></td><td></td><td>ber of Aprin Aprin Informa Aprin Information (acres) Crop Iand (acres) Crop Iand (acres) Pasture Iand (acres) Wood- (acres) Model (acres) Wood- (acres) Model (acres) Model (acres)</td></td></t<> <td></td> <td>ber of Arian Arian Lindo Crop land Fracture land Wood- land other All building Perm land arian 1100 Infarma large Crop land Fracture land Wood- large All building 1 (acce) (acce)</td> <td>ber of April April April 1000 Crop land Information (correl) Crop land (correl) Datum land (correl) Crop land (correl) Parture land (correl) All (correl) All (correl)<td>ber of 2017 Crop hald Crop hald Tracture hald Wood ball Hard of ball Hard of ball</td></td>	ber of farms April Clips All land in farms Crops har- vested 1, 300 (acres) (acres) 1, 750 1, 126, 576 276, 792 176 107, 209 23, 753 191 85, 704 28, 077 191 71, 730 23, 125 171 105, 602 31, 708 64 65, 233 3, 647 102 121, 706 27, 484 63, 939 18, 625 33, 974 102 121, 706 24, 452 71 45, 512 10, 181 88 52, 842 10, 524 102 121, 706 27, 484 63 30, 716 71 45 35, 960 12, 243 888 540, 938 97, 492 62 76, 600 5, 460 71 45, 35, 960 12, 243 888 540, 938 97, 492 62 76, 600 5, 460 72 33, 073 611 <	ber of farms April Crop land April In farms Crops har- vested Crops failure (acres) (acres) Crops (acres) (acres) (acres) 1,750 1,126,576 276,792 20,969 176 107,209 23,753 3,089 191 85,704 28,077 1,415 112 71,736 21,276 922 177 105,062 31,798 1,870 102 212,706 274,443 3,009 182 114,936 30,716 1,233 182 114,936 30,716 1,233 21 38,923 16,251 1,137 45 35,960 12,243 400 889 540,983 87,492 4,200 62 76,660 5,460 83 119 20,772 13,701 120 22,64,22 8,094 25,71 1,171 53 30,137 5,611	ber of Inrms Aprili 1950 Crop land Infarms Crop land Crops Intr- vestied Crop land filture (acres) (acres) (acres) (acres) (acres) (acres) (acres) (acres) (acres) (acres) (acres) (acres) (acres) (acres) (acres) 1,750 1,126,576 276,792 20,999 99,002 176 107,209 23,753 3,059 1,870 14,611 64 65,233 647 6125 1,534 177 105,052 31,798 1,870 14,611 64 65,053 2,474 105 2277 177 10,6471 24,452 2,559 4,535 188 63,939 18,625 1,733 1,463 118 63,939 18,625 1,374 4,665 21 13,385 3,974 2,766 3,022 121 14,933 3,072 147 388 500 76,600 5,400 <td></td> <td></td> <td></td> <td>ber of Aprin Aprin Informa Aprin Information (acres) Crop Iand (acres) Crop Iand (acres) Pasture Iand (acres) Wood- (acres) Model (acres) Wood- (acres) Model (acres) Model (acres)</td>				ber of Aprin Aprin Informa Aprin Information (acres) Crop Iand (acres) Crop Iand (acres) Pasture Iand (acres) Wood- (acres) Model (acres) Wood- (acres) Model (acres) Model (acres)		ber of Arian Arian Lindo Crop land Fracture land Wood- land other All building Perm land arian 1100 Infarma large Crop land Fracture land Wood- large All building 1 (acce) (acce)	ber of April April April 1000 Crop land Information (correl) Crop land (correl) Datum land (correl) Crop land (correl) Parture land (correl) All (correl) All (correl) <td>ber of 2017 Crop hald Crop hald Tracture hald Wood ball Hard of ball Hard of ball</td>	ber of 2017 Crop hald Crop hald Tracture hald Wood ball Hard of ball

70220-31---6

NUMBER OF FARMS, FARM ACREAGE, AND SPECIFIED FARM VALUES, BY COUNTIES AND MINOR CIVIL DIVISIONS: 1930—Continued

	enderse of State 2 -		T. R & WPL TH		PRIF 1 1	930. CLASSI	FIED ACCO	RDING TO U	8 E IN 192	9	SPECIFIE	D FARM VAL	LUES, APRIL	1, 1930
COURTY AND MINOR CIVIL DIVISION	Num- ber of farms April	All land		rop land			Pasture lai	-	Wood- land not	All other	Farm land	All farm	Farmers'	Farm imple- ments
AFA V dictalitation	1, 1880	in farms	Crops har- vested	Crop failure	Idle or fallow	Plow- able	Wood- land	All other	used for pasture	land in farms	buildings	buildings	dwellings	and ma- chinery
na n		(acres)	(BCTES)	(acres)	(acres)	(acres)	(acres)	(acres)	(acres)	(acres)	(dollars)	(dollars)	(dollars)	(dollars)
Clear Creek County	84	14, 454	884	20	176	203	10, 000	1, 330	1, 528	813	592, 238	144, 963	54, 350	15, 440
Prec. 4, Empire Prec. 5, Lawson Prec. 6, Dumont	6 3	570 400 j	120 120		62 19		90 229	272	5 22 1	21 10 9	35,000 14,000 3,005	18, 225 7, 000 1, 200	16,050 5,100 600	1, 445 800 520
Prec. 6, Dumont Prec. 10, Idaho Joringa Prec. 11, Brook vale	3 6 12	16 2,972 11,975	4 72 384	20	21 74	30 153	1 1, 593 7, 981	1 229 828	100 1,400	27 235	43, 900 453, 733	1, 200 7, 200 101, 738	8,950 23,650	1,825 9,500
All other minor civil div.(5)	4	321	184			20	106			11	42, 600	9, 600	5,000	1, 350
Conejos County		252, 552	98.448	1.413	18, 190	18, 928	15. 248	99, 144	3 57 97	11, 824 120	9, 478, 459 286, 710	1, 468, 685 61, 440	955, 110	706, 953
Prec. 1, Guadalups Prec. 2, La Lila Prec. 3, Megote	35 100 168	4, 970 16, 329 30, 159	2, 999 10, 544 6, 285	152 180	453 157 1, 496	712 452 1,894	10 24 10, 589	427 3,987 6,926	165	1,185 2,624	666, 025 606, 789	91, 825 127, 660	70, 725 86, 785 71, 850	22, 630 34, 225 35, 902
Prec. 4, Los Pines.	89 79	7, 556 11, 059	2, 194 4, 989	98 110	\$2 820	1, 082 40	54	8,963 4,923	2 1	133 175 357	241, 988 304, 370 331, 565	82, 915 38, 810 53, 575	71, 850 20, 695 38, 950	30, 925 21, 177 21, 725
Prec. 6, Capulin. Prec. 7, Los Souces. Prec. 8, La Jara	73 50 142	11, 118 9, 619 27, 494	3, 532 4, 153 13, 731	86 	630 1, 135	119 32 1, 205	50	6, 343 5, 106 9, 636	30	328 1, 668	285, 475 1, 438, 815	48, 650 275, 955	28,350 186,045	14, 930 130, 560
Pres. 9, Sanford Proc. 10, Manassa	225 161	43, 888 14, 665	15, 947 6, 929	66 117	1, 766 342	6, 103 2, 322	4, 406	15,085 3,159	47	415 1,786	1,998,150 775,700	221,750 119,900	139, 275 83, 725 14, 750	115,411 59,125
Prec. 11, Antonite Prec. 12, Romee Prec. 13, Lozan	643	3, 638 13, 680 25, 037	2, 182 7, 241 9, 688	8 49 388	301 1, 300 2, 276	117 3, 580 866		812 1, 183 10, 496	15	278 312 1, 293	148, 805 710, 885 1, 217, 142	33, 150 78, 375 162, 220	45, 450	4, 925 80, 950 111, 868
Prez. 13, Logan Prec. 14, Hot Creek	138	\$3, 373	3, 034	70	1, 482	404	115	27, 098		1, 170	466, 040	72, 460	44, 675	22, 600
Costilla County		349, 597	38, 279	2, 817	8, 198	5, 311	114, 636	177, 018	2, 024	6, 249	4, 145, 803	662, 717	412, 780	394, 569
Prec. 1, San Luis Prec. 2, San Pedro Prec. 3, Chann	200	49, 313 4, 202 5, 366	2, 383 1, 926 1, 788	195 240 47	1, 324 638 120	599 217 831	10, 527 156 737	25, 285 263 128	7 1, 538	755 177	456, 680 217, 242 188, 419	55, 400 42, 710 61, 730	31, 950 35, 215 50, 875	45, 395 24, 693 26, 108
Proc. 4, San Francisco Proc. 5, Garcia Proc. 6, Old San Acocio	i 1749	3, 494 1, 154	1, 492 787	288 16	433 240	10 89	180	815	9 1	267 21	167, 585 67, 720	26, 330 11, 025	18, 250 8, 100	25, 755 9, 352
Pres. 8, Old San Acaelo Pres. 7, Fort (farland Pres. 8, Mesita	: 77 :	2, 650 253, 818 10, 608	1, 672 6, 493 7, 704	40 677 429	212 1, 204 1, 544	340 2, 046 312	100, 195	372 142, 606 208	5 105	14 592 306	143, 802 1, 427, 200 566, 700	32, 750 104, 150 147, 200	22, 300 63, 945 69, 700	16, 730 77, 335 70, 911
Prec. 9, New Sun Acacio Prec. 10, Blanca	33 42	11, 136 13, 364	3, 697 3, 109	692 131	940 1, 340	548 309	225 2, 596	4, 136 2, 384	30 309	868 , 186	337, 910 403, 150	67,450 72,197	36, 400 45, 245	37, 830 32, 785
Prec. 11, Ruzsell Prec. 12, Jaroso	13 31	1, 676 2, 346	220 2, 008	62	203	10	20 	816	20	63	32, 740 136, 655	2, 600 39, 175	1, 550 29, 250	2, 100 25, 625
Crowley County	696	226, 115	49, 196	9, 954	4, 296	40, 229	698	220, 113	83	4, 374	6, 952, 382	956, 245	624, 060	449, 892
Precinct 1 Precinct 2	139 118	51, 890 22, 624	9, 961 9, 170	3, 725 479	954 734	2, 498 23 878	283 335	33, 963 11, 068	80	426 815	1, 325, 612 1, 484, 190	246, 885 208, 610	157, 660 144, 145	69, 983 98, 085
Precinct 1 Precinct 4 Precinct 5	64 80 23	8, 172 71, 899 69, 360	3, 164 5, 711 802	430 642 236	545 670 240	878 77 25, 243	80	2, 578 63, 891 42, 685		577 908 74	580, 920 1, 082, 115 072, 252	117, 000 97, 395 22, 930	73, 550 61, 210 12, 550	46, 566 52, 556 9, 940
Precinct 6 Precinct 7 Precinct 8.	29 46	28, 238 40, 294	795 7, 821	263 1, 590	202 180	10, 666 318		16, 235 30, 122	2	77 261	1, 082, 115 272, 253 117, 930 223, 186	8, 220 21, 355	4, 760	5, 790 18, 295
Custer County		33, 636 260, 169	11, 702 25, 209	1, 889 2, 131	711 5,177	526 91, 945	43, 997	19, 571 155, 878	1 3, 303	1, 236 3, 229	1, 800, 176	233, 850	157, 575	148, 677
Prez. 1, Greenwood. Prez. 2, Oak Creek	60.0	35, 539 13, 473	2, 515	446	934	2, 155	4, 809	23, 997	40	583	2, 909, 693	718, 245	861, 530 44, 250	847, 175 57, 580
Pres. 4, Rosita Pres. 5, Silver Cliff	58 33	34, 147 27, 853	423 1, 203 201	274 260 211	537 1, 182 756	170 1, 925 3, 306	4,459 11,322 1,860	7, 447 16, 183 21, 319	969	163 1, 103 70	84, 270 159, 914	20, 100 29, 865 17, 350	11, 225 19, 260	8,880 24,960 8,352
Prec. 7, Texas Creek Prec. 8, Uba Prec. 9, Collar	. 20 61 103	18, 736 34, 123	3, 282 6, 242	71 176	97 194	2, 384 1, 888	1, 699 3, 412	11,093 21,492	40 240	110 479	132, 768 340, 460 587, 000	17, 350 80, 350 158, 375	9, 935 37, 975 81, 500	33, 862
Prec. 10, Ilse Prec. 11, Fairview	36 15	62, 054 24, 301 5, 440	7, 929 1, 206 381	408 253 32	1,006 363 21	5, 675 2, 087 60	3, 675 9, 622 3, 079	43, 152 8, 494	2 1,942	207 334	724, 208 198, 756	183, 790 46, 465	94, 550 29, 035	71, 427 83, 472 35, 347
Prec. 12, Westeliffe.	17	4, 503	1, 737	******	87	1, 595	*******	1, 721 980	40 30	106 74	55, 537 158, 250	22, 250 48, 400	8, 550 25, 250	8, 645 14, 650
Pres. 2. Hetchiciss		187, 965 10, 220	60, 218 2, 064	1, 648 26	4, 589 31	6, 007 968	4, 598	50, 903 3, 111	2, 199	57, 208	10, 598, 579	2, 512, 795	1, 673, 869	954, 450
Proc. 2, Crawford Proc. 4, Eckert Proc. 5, Paonia	(a.du#)	27, 905 10, 771 7, 357	8, 710 5, 538	31 245	1,054 328	1,705	440 2, 260	7, 407 3, 730	419 717	3,020 8,139 6,953	640, 100 780, 460 1, 034, 750	178, 900 127, 350 200, 265	130, 850 78, 819 129, 845	28, 910 83, 029 96, 320
Proc. 5, Paonia Proc. 5, Paonia Proc. 7, Cedarodge Proc. 8, Road and Peach	105	7, 352 10, 490	1, 335 3, 024	- 53 - 40	40 172	7 500	127 760	2, 812 2, 989	28 931	2, 949 2, 074	516, 250 606, 179	133, 550 135, 000	87, 600 85, 225	53, 160 56, 705
Prec. 9, Morth Delta Prec. 10, Midway	118	7, 016 5, 078 5, 788	2, 820 2, 833 2, 514	108	191 28	82 1, 183	9 17	969 375	33	2, 887 1, 155	411, 150	67, 880 107, 575	51, 875 87, 800	31, 180 48, 335 27, 965
Pres. 12. Pavae and Pavae	99	8,119	2, 087	11 16	56 381	300 76	24 16	658 775		1, 155 2, 225 1, 768	379, 250 480, 700 640, 200	107, 575 127, 250 179, 300	87, 800 83, 475 130, 050	27, 965 43, 770
Mesa. Pres. 13, Garnet Mesa. Pres. 14, Hotelskiss.	- 6 9	9, 110 12, 030 13, 451	2, 241 6, 150 2, 459	135 235 38	288 365 268	22 193	15 79	3, 812 1, 149		2, 597 3, 881	254, 992 820, 495	49, 855 179, 500	25, 700 129, 200	32, 485 95, 011
Prec. 16, Facula Prec. 16, Cedaradza	80	6, 055 12, 029	2, 099 3, 618	146	228 32	379 17 340	537 93	6, 519 1, 428 3, 835		2,788 1,567	453 800	96,025 133,640	62,850 95,160	20, 335 41, 170
Pres. 17. Free. 18, California Mesa. Pres. 19, Austin	107	10, 658 14, 632 2, 999	1, 091 6, 184 1, 867	13 328 129	106 612	383 464	100	8, 355 1, 848	40	4, 057 570 5, 170	538, 265 851, 338 226, 250 621, 625	213,080 54,450 188,150	122, 620 27, 750	58, 310 19, 480 91, 075
Prec. 20, Lazear and Rogers Mesa. All other minor sivil div. (4) ²		7, 187	3, 037	38	9 400	86 2	 91	416	******	1, 492	548, 800	162, 400	129, 175 105, 450	50, 445
¹ Precincts: 1, S	ii 4 iiver Fi			George					 		713, 625 20, 350	•	101, 425 9, 000	74,990 1,775

Precinets: 1, Silver Flume; 2, Georgetown; 3, Georgetown; 8, Idaho Springs; and 9, Idaho Springs,

² Precincts: 1, 6, 21; and 22, Delta.

70

쮎

NUMBER OF FARMS, FARM ACREAGE, AND SPECIFIED FARM VALUES, BY COUNTIES AND MINOR CIVIL DIVISIONS: 1930-Continued

		A	LL LAND IN	FARMS,	APRIL 1, 3	1930, CLASS	SIFIED ACC	ORDING TO U		9	SPECIFI	ED FARM U	LUES, APRIL	1 1090
COUNTY AND MINOR CIVIL DIVISION	Num- ber of farms April			Crop lan			Pasture 1		Wood-	All			LUES, APRI	Farm
	1, 1930	in farms	Crops har- vested	Crop failure	Idle or fallow	Plow- able	Wood- land	All other	landnot	l other land in	Farm land and buildings	All farm buildings		imple-
Denver City and	-	(acres)	(acres)	(acres)	(acres)	(acres)	(acres)	(acres)	(acres)	(acres)	(dollars)	(doilars)	(dollars)	(dollars)
County of	- 257	3, 789	1, 857	390	551	361		- 248	2	880	2, 848, 287	1, 404, 280	451, 533	121, 654
Dolores County Prec. 3, Disappointment		71, 455	9, 310	1, 417	4, 770	1, 446	6, 260	25, 710	3, 523	19, 019	502, 800	93, 685	47, 820	105, 82
Prec. 4. Dove Creek Prec. 4. Cahone All other minor civil div.(3) ¹	- 108	7, 108 43, 294 17, 964 3, 089	553 5, 084 3, 224 449	20 865 532	147 3, 512 1, 047 64	168 407 199 672	3, 131 2, 076	17, 338	2, 478 575 470	46 10, 479 8, 433 61	57, 220 273, 350 135, 830 36, 400	8, 550 59, 000 18, 535 7, 600	6.200	7, 750 62, 430 32, 730 2, 411
Douglas County		S47, 283	51, 607	5, 287	4, 518	41, 944	18, 404	218, 067	1, 677	5, 779	8, 058, 665	1, 966, 970		
Prec. 1, Pinegrove Prec. 2, Platte Prec. 3, Sedalia Prec. 4, East Castle Rock Prec. 5, Glen Grove Prec. 7, West Castle Rock Prec. 7, West Castle Rock Prec. 9, Case Prec. 10, Spring Valley Prec. 11, Sugar Creek Prec. 12, Bergen Park Prec. 13, Hilltop Prec. 14, Lorkspur Prec. 15, Louviers	52 39 19 14 20 45 34 35 9 22 17 5	43, 532 38, 582 39, 205 36, 088 27, 720 27, 700 15, 819 30, 466 20, 763 1, 589 1, 589 16, 132 14, 544 1, 377	8,451 7,706 5,352 4,728 2,766 1,712 2,114 4,969 4,398 4,080 123 449 2,638 1,853 268	2,846 124 351 98 692 110 30 103 527 393	890 825 951 119 68 65 108 191 431 669 6 	5, 528 9, 573 1, 104 2, 458 2, 198 5, 425 3, 780 2, 083 4, 181 2, 747 55 1, 692 1, 090 30	2.541	23, 975 19, 622 27, 492 27, 427 16, 472 16, 468 8, 529 22, 804 21, 055 12, 354 200 80 10, 217 7, 508 864	37 1,040 185 18 376 4 12 5	802 141 1,414 1,208 118 72 117 132 161 854 10 143 182 858 67	1, 038, 540 1, 829, 825 1, 008, 395 570, 855 377, 370 257, 856 377, 370 423, 880 13, 360 36, 900 226, 580 329, 560 60, 170	251, 310 415, 675 241, 610 134, 950 157, 150 157, 150 157, 150 154, 060 121, 025 85, 500 76, 100 76, 100 49, 300	746, 780 111, 630 81, 760 113, 975 70, 750 66, 700 36, 700 40, 700 55, 500 50, 025 38, 400 1, 700 8, 550 40, 850 24, 450 5, 100	598, 864 83, 777 162, 271 57, 411 51, 663 22, 350 12, 584 23, 522 43, 961 48, 240 36, 063 3, 650 29, 800 15, 750 7, 370
Eagle County		170, 616	29, 708	430	2, 336	3, 327	11, 085	111, 294	2, 169	10, 269	4, 314, 696	926, 187	409, 115	366, 904
Prec. 6, Minturn Prec. 7, Lakes Prec. 8, Wolcott Prec. 9, Deglo Prec. 10, Gypsum Prec. 12, Beachblow Prec. 12, Basalt Prec. 13, Ruedi Prec. 14, Burns Hole Prec. 14, Burns Hole Prec. 15, MecCoy Prec. 18, Prosperity Prec. 19, Luby	13 19 15	9,518 15,698 29,705 36,670 26,681 2,945 4,659 1,000 17,746 4,775 8,515 5,658	2, 139 2, 843 1, 496 5, 101 5, 586 475 1, 609 176 6, 116 1, 229 472 1, 101 1, 363	143 32 15 20 190 7 7 1 1 1 1 1	220 427 30 180 307 651 281 281 80 30 130	$500 \\ 852 \\ 10 \\ 375 \\ 22 \\ 40 \\ 160 \\ 30 \\ 640 \\ 135 \\ 309 \\ 6 \\ 248 \\ 248 \\ 248 \\ 300 \\ 300 \\ 6 \\ 300 \\ 8 \\ 300 \\ 8 \\ 8 \\ 8 \\ 8 \\ 8 \\ 8 \\ 8 \\ 8 \\ 8 \\$	4, 553 3, 727 9 100 200 609 143 657 200 290 2 2	$\begin{array}{c} 1,353\\ 6,055\\ 27,321\\ 28,553\\ 17,920\\ 1,753\\ 1,128\\ 113\\ 8,714\\ 5,461\\ 3,677\\ 6,426\\ 2,920\\ \end{array}$	540 475 166 86 807 5 50 40	70 1, 287 824 2, 175 2, 270 68 154 19 1, 744 30 335 945 348	863, 550 401, 200 328, 884 1, 055, 072 786, 097 62, 000 209, 150 64, 600 409, 728 143, 200 128, 350 136, 615 183, 250	90, 100 94, 290 55, 600 801, 247 176, 200 8, 050 14, 700 14, 700 14, 550 31, 050 34, 050 34, 050 21, 450 21, 600	44, 575 44, 200 23, 400 91, 125 5, 500 6, 000 24, 675 17, 950 10, 625 5, 550 9, 575	27, 225 36, 785 19, 650 69, 078 82, 169 7, 350 37, 300 1, 550 24, 090 14, 050 15, 375 11, 585 20, 700
Elbert County	-	966, 899	200, 154	31, 94 8	16, 498	175, 714	87, 147	482, 445	4, 330	18, 663	18, 170, 272	2, 420, 591	1, 198, 800	1, 195, 865
Prec. 1, Elizabeth Prec. 2, Lower Running Creek	83 58	40, 984	9, 286	388	657	2, 952	7, 141	19, 284	42	1, 234	909, 365	198, 680	101, 925	71, 229
Prec. 4, Lover Running Prec. 4, Elbert	74 96 64 43 108 48 54 70	$\begin{array}{c} 56, 932\\ 109, 045\\ 76, 966\\ 98, 910\\ 103, 909\\ 64, 066\\ 37, 347\\ 83, 908\\ 81, 886\\ 29, 858\\ 56, 027\\ 50, 725\\ 42, 610\\ 33, 726\\ \end{array}$	9,485 20,819 15,696 14,822 31,560 8,151 7,690 18,531 16,337 7,671 19,797 6,227 7,259 6,823	380 1,602 950 3,848 9,538 1,888 1,99 2,620 3,094 1,118 2,102 1,269 1,760 1,192	562 544 3, 229 1, 429 4, 318 679 99 120 1, 960 500 885 904 479 133	6,070 32,188 10,692 23,332 27,923 10,320 2,333 14,287 12,511 5,240 10,990 11,804 4,397 675	1, 571 5, 727 13, 582 280 1, 417 2, 016 882 	37, 558 45, 020 30, 212 54, 846 27, 068 40, 061 24, 529 45, 560 43, 800 14, 608 21, 210 28, 076 26, 015 23, 998	128 179 461 55 17 830 2, 588 30	1, 306 3, 017 2, 605 454 2, 781 895 464 1, 078 1, 078 1, 078 721 1, 025 364 858 765	$\begin{array}{c} 752, 132\\ 1, 655, 605\\ 1, 701, 189\\ 1, 049, 956\\ 1, 765, 750\\ 752, 120\\ 745, 150\\ 746, 536\\ 988, 518\\ 400, 455\\ 629, 290\\ 477, 346\\ 399, 250\\ 457, 630\\ \end{array}$	$\begin{array}{c} 132, 225\\ 285, 900\\ 371, 830\\ 161, 260\\ 363, 805\\ 93, 975\\ 113, 900\\ 187, 900\\ 187, 900\\ 88, 200\\ 78, 650\\ 126, 806\\ 102, 475\\ 67, 495\\ 107, 500\\ \end{array}$	64, 750 134, 300 188, 660 50, 600 159, 145 43, 390 55, 675 70, 375 47, 000 43, 725 66, 000 50, 910 38, 945 54, 600	66, 475 122, 170 150, 210 71, 260 167, 690 44, 145 56, 075 75, 640 91, 765 40, 820 86, 808 61, 216 44, 075 36, 850
El Paso County		1, 071, 111		18, 900	17, 410	835, 172	44, 090	452, 974	2, 831	28, 117	17, 319, 833	3, 822, 810	1, 966, 570	1, 031, 391
Tecinct 26 Tecinct 37 Tecinct 37 Tecinct 45 Tecinct 45 Tecinct 49 Tecinct 50 Tecinct 51 Tecinct 53 Tecinct 54 Tecinct 54 Tecinct 55 Tecinct 54 Tecinct 56 Tecinct 56 Tecinct 58 Tecinct 68 Tecinct 68 Tecinct 68 Tecinct 60 Tecinct 60	5 77 17 4 3 60 72 73 97 85 139 126 95 86 45 56 28 11 13 20	46 33 42 7,1,405 38,647 58,614 54,325 66,380 44,408 54,655 54,459 54,459 54,197 76,779 43,189 53,032 18,532 3,750 2,114 6,919	16 - 4 5	2 - 	1, 308 2, 845 1, 323 170 975 1, 024 402 171 171 952 740 3, 075 676 156 156 151	150 7, 615 7, 660 10, 683 8, 232 17, 328 9, 964 26, 499 23, 607 23, 677 33, 672 33, 672 33, 672 34, 596 34, 596	100 8,726 8,726 10,910 2,080 1,000 2,400 2,400 1,000 120 450 5,577 725 100 330	801 14, 330 27, 197 28, 777 32, 195 7, 995 18, 036 10, 147 24, 920 27, 671 24, 920 27, 671 1, 945 564 7, 737	596 203 10 330 879 130	30 26 25 3 14 420 1, 100 620 469 3, 518 659 250 250 250 250 250 250 401 286 96 401 286 22	63, 300 30, 000 94, 100 29, 750 939, 164 1, 865, 700 932, 164 1, 865, 700 932, 164 1, 865, 700 932, 475 785, 990 723, 130 572, 825 676, 300 692, 288 403, 717 664, 750 464, 835 62, 670 100, 700 280, 290	21, 200 22, 250 63, 700 18, 000 255, 050 192, 350 192, 350 192, 350 192, 360 192, 360 192, 360 192, 360 192, 360 192, 360 192, 360 192, 360 192, 360 192, 500 112, 600 141, 700 141, 700 141, 700 15, 125 52, 650 78, 990	11, 150 15, 100 83, 900 6, 000 8, 700 100, 000 113, 950 70, 200 63, 850 112, 150 70, 075 41, 540 51, 945 35, 850 67, 500 47, 200 7, 075 28, 575 37, 450	2, 350 1, 930 6, 007 5, 575 5, 000 47, 508 79, 275 79, 275 79, 050 104, 825 65, 910 88, 470 32, 500 15, 65, 910 38, 470 32, 500 10, 690 7, 771 17, 425

* No farms in Precincts: 1, Mitchell; 3, Red Cliff; or 5, Gilman.

NUMBER OF FARMS, FARM ACREAGE, AND SPECIFIED FARM VALUES, BY COUNTIES AND MINOR CIVIL DIVISIONS: 1930—Continued

	:								SE IN 192)	SPECIFIE	D FARM VAI	LUES, APRIL	1, 1980
	Num-	ALI		.,,,			PikD ACCOP	IDING TO U		-				<u> </u>
COUNTY AND MINOR CIVIL DIVERON	ber of farms A pril 1. 1930	Ali iand in farms	Crops har-	rop land Crop failure	Idle or fallow	Piow- able	Wood- land	All	Wood- land not used for pasture	All other land in farms	Farm land and buildings	All farm buildings	Farmers' dwellings	Farm imple- ments and ma- chinery
		(#CT&8)	vested (acres)	(acres)	(acres)	(acres)	(acres)	(acres)	(acres)	(acres)	(dollars)	(dollars)	(dollars)	(dollars)
El Paso Consty- Continued. Precinct 66. Precinct 67. Precinct 68. Precinct 69. Precinct 79. Precinct 71. Precinct 71. Precinct 72. Precinct 72. Precinct 73. Precinct 75. Precinct 77. Precinct 77. Precinct 77. Precinct 77. Precinct 77. Precinct 78. All other minor civil div.(45)	17 4 14 10 22 24 67 46 54 16	257 3, 396 3, 047 11, 128 1, 479 84, 209 25, 319 25, 319 26, 776 104, 331 22, 721 24, 174 13, 849 18, 484	43 935 594 233 233 234 2,442 2,998 5,060 5,991 5,401 2,403 24,657 874	9 483 38 4 243 454 453 1, 378 1, 778 1, 778 1, 778 1, 778	5 135 20 66 1 1 2259 171 708 728 728 530 802	195 1. 272 221 1, 093 339 78 110 1, 781 7, 647 2, 527 6, 687 20, 478 78, 220 17, 150		120 1, 477 9, 530 440 653 70, 896 17, 204 12, 013 92, 507 17, 632 10	208 	5 183 58 6 151 326 2,272 623 399 1,023 523 1,003 9,291 98	$\begin{array}{c} 41,750\\ 208,800\\ 201,700\\ 130,000\\ 164,700\\ 554,000\\ 1,059,295\\ 1,450,750\\ 297,620\\ 132,100\\ 1,23,960\\ 524,984 \end{array}$	18, 100 88, 100 71, 900 46, 700 47, 400 456, 300 178, 200 274, 305 150, 940 56, 450 11, 000 122, 170 101, 825	$\begin{array}{c} 12, 200\\ 50, 550\\ 38, 500\\ 7, 200\\ 17, 400\\ 325, 700\\ 54, 900\\ 170, 400\\ 82, 300\\ 31, 625\\ 6, 025\\ 6, 025\\ 6, 041\\ 900\end{array}$	524 10, 856 10, 200 3, 724 5, 864 25, 690 32, 558 33, 594 58, 116 21, 800 5, 833 86, 966 20, 612
Fremont County	1, 270	366, 717	23, 365	2, 137	3, 206	18, 335	26, 227	281, 175	950	11, 298	7, 189, 054	2, 196, 485	1, 526, 097	431, 583
Prec 1. Prec 6. Prec 6. Prec 70, East Canon. Prec 12, Orchard Park. Prec 12, Orchard Park. Prec 13, Gorden Park. Prec 14, South Canon	10 94 92 67 19	1, 562 276 156 569 6, 882 6, 962 8, 192	76 196 89 410 1, 386 1, 489 638	31 3 43 18 90 14	4 66 112	385 1 10 259 508	915 1, 120	23 50 8 2, 543 4, 545 5, 834	180 	6 26 13 99 2, 110 213 246	144, 900 135, 600 50, 900 407, 830 785, 850 262, 010 62, 050	49, 450 39, 200 10, 300 209, 150 255, 020 91, 800 12, 525	28, 150 28, 650 8, 100 144, 200 172, 400 60, 500 7, 950	8, 650 8, 450 1, 275 26, 845 42, 448 16, 680 5, 300
(West) Prec. 15, South Canon (East) Prec. 16, Hillhurst Prec. 17, Lincoln Park	19 60	494 106 1, 785 940	99 76 375 687	7 3 28 4	9 	δ		303 5 1, 370 40		85 8 12 189	143, 300 110, 300 383, 550 765, 200	72, 325 53, 100 186, 150 300, 400	50, 800 40, 300 135, 250	11, 915 6, 535 19, 167
Prec. 18, Brookside Prec. 19, Chandler Prec. 20, Recorder	82 12	502 50, 941 687 98	292 706 234 27	4 7 206 14 11	32 249 11	7 145 114 10	1, 465 40	40 52 48, 112 110	6	106 58 74 50	250, 600 186, 575 116, 810 5, 400	93, 700 23, 150 39, 330 2, 800	213, 875 74, 875 13, 300 28, 875 2, 300	51, 975 17, 845 9, 500 7, 175 1, 150
Prec. 22, Rock vale. Prec. 23, Coal Creek Prec. 24, Hardscrabble. Prec. 24, Hardscrabble. Prec. 25, Florence. Prec. 26, Florence. Prec. 26, Florence. Prec. 20, Portland	8	122 52, 507 269 90 2, 116	27 977 105 7 656	2 631 5	22 468 	63 3, 468 22 20 137	26		55	8 176 27 48 792	5, 725 363, 155 91, 550 29, 200 215, 700	2, 475 31, 590 33, 900 12, 510 64, 875	1, 225 16, 395 26, 500 9, 000 42, 175	300 10, 505 8, 140 750
Prec. 36, Partiand Prec. 31, Penaese Prec. 32, Beaver Park Prec. 32, Parkdale Prec. 34, Current Creek	83 96 39	2, 860 4, 688 33, 664 15, 824 46, 429	496 2, 155 2, 117 302 519	66 97 130 35	72 79 176 413	102 13 867 4.082	30 601 2, 749 1, 769	2, 114 1, 717 27, 325 7, 532	163	120 25 300 1, 528	126, 810 501, 814 552, 733 100, 860	32, 300 123, 225 133, 575 30, 800	17, 950 91, 525 106, 925	12, 740 8, 295 87, 940 14, 533 7, 490
Prec. 35, Cottonwood Prec. 37, Cotopaxi Prec. 37, Cotopaxi Prec. 38, Conidale Prec. 38, Howard All other minor civil div. (3).	40 85 37 24 39	54, 425 52, 044 47, 394 16, 326 4, 625 8, 445 8, 445 5, 674	2, 169 3, 067 642 1, 205 1, 402 151	52 11 325 121 81 93	100 423 615 141 86 58 1	905 1,437 1,187 4,048 131 320	770 9, 535 3, 681 944 1, 497 1, 062	37, 111 38, 242 35, 892 10, 131 1, 214 4, 687 4, 919	193 28	882 207 2, 567 106 391 823 3	142,070 261,410 348,892 140,760 187,000 271,300 39,200	19, 350 43, 050 70, 400 30, 375 49, 700 74, 450 5, 510	22, 095 9, 700 23, 475 47, 535 19, 900 27, 050 45, 715 3, 407	5, 600 15, 190 32, 125 5, 455 18, 200 18, 065 1, 545
Garfield County Prec. 1, South Carbondals		251, 791	61, 118	1, 233	8, 801	8, 589	16, 854	135, 077	3, 602	22, 017	8, 472, 775	1, 889, 388	1, 141, 541	591, 639
Prec. 1, South Carbondale. Prec. 2, North Carbondale. Prec. 4, Cartifi Creek. Prec. 5, South Glenwood Prec. 8, North Glenwood Prec. 8, North Glenwood Prec. 9, Bast New Castle. Prec. 10, West New Castle. Prec. 10, West New Castle. Prec. 12, Antiers. Prec. 13, North Rifle. Prec. 14, North Rifle. Prec. 14, South Rifle. Prec. 15, Cache Creek. Prec. 17, Grand Valley.	50 25 28 35 30 50 77 84	9, 306 10, 823 8, 884 7, 559 9, 423 1, 902 15, 162 10, 909 30, 180 4, 144 8, 795 2, 917 9, 688 12, 302	3, 399 4, 619 2, 274 1, 758 1, 511 451 3, 187 8, 449 16, 263 1, 686 2, 269 2, 269	8 6 2 61 309 58 148 2 44 44	50 132 35 283 3 59 127 580 141 80 96	88 218 132 836 788 105 853 1,089 951 951 951 85 85 80 390	1,058 1,206 120 3,739 1,183 350 430 465 2,523 12 204 342	3, 966 3, 020 4, 139 1, 177 1, 823 427 8, 623 3, 519 14, 651 964 5, 637 849 4, 250	292 485 1,200 365 287 17 155 170 389	453 1, 267 829 5 3, 459 277 1, 932 1, 796 984 409 1, 153 152 1, 327	637, 900 699, 300 282, 850 302, 625 250, 500 465, 600 440, 000 1, 000, 916 352, 200 177, 350 221, 860 402, 600	121, 600 157, 900 35, 984 64, 500 90, 930 97, 738 196, 730 55, 725 25, 650 51, 650 110, 760	41, 400 83, 500 21, 934 87, 875 58, 000 62, 875 57, 375 106, 090 34, 100 13, 825 33, 680	25, 800 43, 930 20, 245 25, 900 30, 571 9, 975 33, 240 20, 225 64, 600 32, 915 10, 725 22, 300 33, 920
Pres. 28, Canes Creek Pres. 21, West Rife Pres. 22, East Grand Val-	61 17 40	12, 562 28, 397 27, 551 4, 254 7, 623 1, 458	5, 021 4, 681 534 1, 727	84 188 194 2 21	82 507 606 213	388 309 446 78 1, 292	1,059 2,145 290 620 110	6, 492 18, 581 20, 293 2, 745 8, 095	18 141 20	1, 527 237 1, 505 1, 041 255 1, 165	402, 600 472, 400 902, 030 488, 160 94, 750 224, 150	110, 760 112, 600 207, 250 91, 150 33, 575 54, 700	67, 625 65, 955 139, 585 58, 227 25, 050 34, 575	33, 920 39, 030 59, 340 42, 408 5, 315 11, 540
Proc. 24, Atchee. Proc. 25, Riland All other miner civil div.(2) ⁴ .	85	1, 522 24, 710 2, 599 2, 590	219 4, 321 980 469 399	8 128 20	8 261 6 37	361 12 62	217 420 336 29	1, 192 4, 074 23, 198 1, 524 838	3	36 2, 167 94 270 1, 204	64, 900 489, 225 188, 040 50, 100 113, 500	29, 500 110, 650 27, 250 7, 450 37, 100	22, 300 75, 675 14, 100 4, 800 26, 000	1, 600 29, 670 21, 065 2, 750 4, 575
Gilpin County Pres. 3, Black Hawk	84 19	14, 974 8, 825	1, 287	115	3	1, 879	8, 176	1, 533	1, 167	215	149, 870	21, 985	13, 070	15, 940
Prec. 4. Rollinsville Allothermines sivildiv.(19 ¹ .	9 6	3, 934 1, 615 1, East Olem	408 323	70 42		632 1, 197 50	6, 801 674 700	820 253 460	1, 167	10 165 40	77, 860 53, 860 18, 150	9, 410 10, 075 2, 500	4, 620 6, 150 2, 300	10, 895 3, 095 1, 250

¹ Precinets: 1; 2, Russell Gulch; and 5, Tolland.

NUMBER OF FARMS, FARM ACREAGE, AND SPECIFIED FARM VALUES, BY COUNTIES AND MINOR CIVIL DIVISIONS: 1930-Continued

		AL	L LAND IN 1	ARMS. A	PRIL 1. 10	30. CLASS		SPRCIBLE.	D FARM V.1	.UES, APRIL	1. 1930			
	Num- ber of		1 "	rop land			Pasture lan			, 	m Lorra			
COUNTY AND MINOR CIVIL DIVISION	farms April 1, 1930	All land in farms	Crops har- vested	Crop failure	Idle or fallow	Plow- able	Wood- land	All other	Wood- land not used for pasture		Farm land and buildings	All farm buildings	Farmers' dwellings	Farm imple- ments and ma- chinery
		(acres)	(acres)	(acres)	(acres)	(acres)	(acres)	(acres)	(acres)	(acres)	(dollars)	(dollars)	(dollars)	(dollars)
Grand County 1	229	212, 841	28, 692	637	1, 891	4, 132	7, 165	159, 078	4, 496	6, 353	3, 172, 663	625, 600	\$11, 515	185, 745
Prec. 1, Grand Lake Prec. 2, Granby Prec. 3, Hot Sulphur	13 46	5, 451 38, 925	1, 235 6, 450	100 280	270 205	17 1, 538	1,034 3,471	982 26, 421	1, 114 40	699 520	187, 230 887, 260	51, 100 188, 300	27, 450 77, 950	11, 950 51, 205
Springs Prec. 4. Kremmling	12 85 17	9, 058 109, 452	1, 215 12, 646	52 50	30 888	32 1, 317	100 1,160	7, 131 90, 561	210 243	288 2, 587	120, 550 1, 199, 253	25, 600 197, 000	15, 100 109, 100	7, 170 55, 440
Prec. 5, Radium Prec. 6, Fraser Prec. 7, Tabernash	12	11, 450 4, 114 5, 298	1,032 1,035 1,375	13	195	163 40	488 140	7, 776 2, 005 1, 985	40 774 1,725	1, 748 160 173	127, 820 90, 000 122, 000	23, 600 20, 900 17, 500	10, 385 9, 950 7, 400	8, 195 6, 475 10, 900
Prec. 8, Williams Fork	36	28, 593	1, 375 3, 704	42	303	1, 025	772	22, 214	1, 725 350	183	122, 000 438, 550	101, 600	54, 200	34, 410
Gunnison County	370	215, 849	48, 100	511	1, 666	10, 404	20, 013	118, 999	2, 149	16, 007	4, 129, 000	822, 690	890, 820	296, 685
Prec. 1, North Gunnison Prec. 2, West Gunnison Prec. 3, South Gunnison Prec. 4, Baldwin Prec. 5, Jacks Cabin Brec. 6, South Occepted	8 63 12 18 32	2, 467 29, 536 9, 491 10, 811 22, 992	1, 139 12, 795 2, 310 3, 544 4, 268	15 60 10	10 300 400 474 16	105 1, 778 751 1, 405 990	35 2, 215 1, 940 1, 191 2, 360	755 10, 980 3, 263 3, 778 14, 355	90 240	408 1, 468 737 119 993	71, 850 1, 027, 750 197, 700 211, 400 464, 260	16, 875 239, 800 27, 250 43, 100 102, 225	7, 110 135, 150 15, 850 16, 900 52, 115	3, 210 64, 052 11, 200 16, 200 44, 650
Prec. 6, South Crested Butte Prec. 7, North Crested	13	4, 567	1, 144	2	170	593	477	1, 773	35	373	91, 400	16, 950	8,900	6, 900
Prec. 8, Somerset	27 26 35	7, 688 12, 868 21, 709	1,617 649 1,674	282	78 61	710 90 571	543 2, 650 1, 486	3, 212 8, 316 17, 720	190 241	1,056 922 197	105, 820 102, 700 313, 000	17, 455 18, 350 43, 700	9, 545 10, 275 20, 750	5, 710 9, 505 21, 450
Prec. 10, Marble. Prec. 11, Parlin Prec. 12, Ohio City Prec. 14, Doyleville	6 15	1,017 6,489	94 3,061	85	25	70 330	721 125	84 2, 029	40	8 834	12,500 228,700	43, 700 3, 550 36, 800	20, 750 2, 600 19, 550	21, 450 988 21, 800
Prec. 12, Ohio City Prec. 14, Doyleville Prec. 16, Iola	16 21 26	4, 810 13, 502 15, 806	1,006 5,210 1,830	4	8 68	190 318 210	20 335	270 7, 132 10, 789	80	3, 316 842 2, 490	124, 400 359, 560 175, 790	22, 635 57, 100 60, 050	12,900 22,425 17,450	9, 695 22, 130 13, 750
Prec. 16, Iola Prec. 17, Powderhorn Prec. 18, Lake Fork Prec. 18, Cake Fork	16	9, 317 12, 480 3, 731	2,041 861 314	4 3 6	4 12	1, 895 255	415 3, 350	4,682 7,312 2,447		276 687 964	182, 200 80, 730 99, 200	30, 650 14, 350 40, 950	15,075	16,700 7,610 2,875
Prec. 19, Sapinero Prec. 20, Cimarron Allotherminorcivildiv. (2) ³ .	12 4	22, 680 3, 888	908 1, 635		40	143	2, 150	18, 200 1, 902	1, 166 67	256 61	269, 300 70, 740	21, 800 9, 100	6, 800 8, 250 4, 500	14, 260 4, 000
Hinsdale County	44	18, 142	8, 584	75	764	2, 195	4, 356	6, 144	145	899	385, 645	78, 785	89, 610	32, 885
Prec. 1, Lake City Prec. 5, Cathedral	1 91	6, 280 2, 851 3, 564	1, 369 750	55 20	524	243 877	950	3, 233 566	10 95	420 19	116,050 64,100 82,100	28,650 12,650 19,775	17, 400 6, 050 7, 700	11, 635 7, 200
Prec. 6, Hermit. Prec. 7, Toners.	11 11	3, 564 5, 447	180 1, 265		240	935 140	90 3, 316	1, 625 720	40	454 6	82, 100 123, 395	19,775 17,660	7,700 8,460	7, 200 6, 650 7, 400
Huerfano County		495, 851	38, 524	4, 592	8, 441	45, 239	50, 911	328, 451	6, 425	13, 268	4, 780, 829	721, 585	392, 19 0	858, 898
Prec. 1, Gardner Prec. 2, Badito	26	29, 100 17, 311 16, 267	3, 031 1, 020 1, 077	209 13 22	197 58	644 66	2, 043 200	21, 243 16, 000 14, 948		1, 733 154 16	359, 315 148, 935 144, 259	47,875 31,180 25,200	30, 535 15, 450 17, 800	26, 555 14, 380 12, 400
Prec. 3, St. Mary Prec. 4, Huerfano Prec. 5, La Veta	78	51,007 20,175	4,440	1, 645 423	1, 473 397	15, 321 631	1, 160 1, 334	24, 889 13, 543	435	1, 644 384	386, 218 513, 100	54, 590 84, 690	29, 175 47, 700	40.075
Prec. 7, Santa Clara Prec. 8, Cucharas Prec. 9, Apache	50 19 21	27, 994 29, 228 13, 719	2, 219 667 1, 536	55 479	197 212 1, 298	473 43 6, 571	10, 052 125 205	14,998 28,173 2,074	120	8 1, 436	258,920 113,800 204,560	43,150 19,330 26,195	20,700 12,075 12,975	33, 292 17, 835 9, 170 26, 985
Prec. 5, La Veta Prec. 7, Santa Clara Prec. 7, Santa Clara Prec. 9, A pache Prec. 10, North Veta Prec. 11, Bradford Prec. 12, Crestone	26 19	21,802 19,701	1, 169 2, 389 5, 126	132 57	442 132 483	4, 721 851	4,152 5,129	2,074 3,782 10,879	5,060 80	2,344 184 2,097	191, 824 271, 150 704, 831	84, 175 43, 450 87, 870	20,100	18, 545 18, 525 33, 755
Prec. 12, Crestones Prec. 13, Birmingham Prec. 14, Nigger Head	106 47 4	59,612 15,073 7,140	5, 126 956 151	80 319 44	28 105	1, 553 917 570	11, 472 110 170	38, 438 12, 564 6, 100	363	178	94, 930 94, 700	15, 590 3, 200	51, 150 9, 350 2, 100	5 205
Proc. 12, Birmingham Proc. 13, Birmingham Proc. 14, Niggor Head Proc. 20, Oakview Proc. 20, Oakview Proc. 22, Rouse Proc. 22, Rouse	16 10 36	13, 382 4, 160 16, 821	709 311 1, 182	52 85 336	288 124 375	685 230 2, 125	873 2, 831	10, 709 3, 253 9, 510		66 157 462	74, 807 62, 900 102, 230	13,350 9,300 18,455	6,800 5,550 10,410	2, 300 7, 905 3, 865 9, 135
1 100, 27, UHICO		27, 537 6, 489	638 702	10	405 356	862 1, 263	4,063	21, 429 4, 079	140	18	102, 230 87, 170 88, 100 17, 000	17, 375	7,625	0,625
Prec. 25, Laguna Prec. 29, Rocky Mountain Prec. 31, Valdez Prec. 33, Rattlesnake	14 8 7	2,489 456 9,570	89 75 187	14 20	91 18	140 381 490	162	1, 973 8, 855		20	6,500 38,700	8,250 1,900 12,050	2,800 1,450 6,200	8,450 6,700 8,925
Ritter	1 19	26, 134	972	205 154	787 356	1, 820 981	120 8,360	22, 085 22, 750	130 95	15 433	86, 850 434, 770	13, 390 56, 040	6, 620	6, 591 27, 558
Prec. 35, Spanish Peaks Prec. 38, Walsenburg Prec. 43, Chavez	31	31,071 1,451 12,239	2, 942 130 1, 275	57 123	8 270	2,720	2, 829	450 3, 350		27 1,672	61,000	9,750	4,500 8,230 2,000 7,125	4,167
Prec. 44, Alliance Prec. 46, Sandy All other minor civil div. (10)		2,959 7,793 5,171	150 1,677 242	40 18	120 117 100	15 327 60	825 185	2, 630 5, 238 4, 509		44 69 107	76, 100 27, 500 78, 960 31, 500	8, 700 11, 150 2, 770	2,000 7,125 1,325	1, 100 7, 520 2, 850
Jackson County		821, 277	89, 876	230	258	4, 030	35, 480	187, 690	1, 220	2, 493	5, 430, 876	585, 510	248, 835	225, 160
Pres 1 Courdron	20	56, 264	10, 897			1, 520	2,680	39, 436	1, 220	511 376	501, 796	89, 500		
Prec. 2, Higho Prec. 3, Hebron Prec. 4, Rand	18 60 32	35,818 107,277 38,531	14, 545 25, 180 10, 785	200 30	60 98	640	22,092 4,000	19,827 58,799 23,588		468	401, 555 1, 078, 535 417, 360	91, 400 153, 250 49, 710	29,060 37,050 73,000 19,500 75,225	31, 555 23, 390 72, 040 27, 640
Prec. 5, Walden	54	38, 531 83, 387	28, 469		100	1, 870	5, 898	23, 588 46, 040		1, 010	1, 036, 630	151, 650	75, 225	70, 535
Jefferson County *	1, 817	259, 690	54, 328	2, 564	6, 931	18, 298	78, 012	83, 677	7, 959	12, 941	24, 106, 053	6, 985, 541	4, 110, 550	972, 824
Prec. 1, Grant Prec. 2, Vasquez Prec. 3, Montana	158	7, 203 2, 444 17, 313	3,814 1,575 9,743	57 49 532	859 61 415	707 403 2, 362 2, 599	33 4 47	1, 213 77 3, 080	 co	580 275 1,074	1, 629, 140 1, 822, 990 2, 988, 610 1, 157, 900	411, 950 619, 625 930, 500	291, 950 374, 700 338, 700 91, 250	75, 951 69, 787 147, 321
Prec. 4, Morrison	32	22, 969	•		186 13. Pitki	2,599 n; and 15,		15, 306	No farms	in precin	n 1, 157, 900 cts: 12, Golde			

¹ No farms in precinct 9, West Portal.

¹ Precincts: 13, Pitkin; and 15, Whitepine.

NUMBER OF FARMS, FARM ACREAGE, AND SPECIFIED FARM VALUES, BY COUNTIES AND MINOR CIVIL DIVISIONS: 1930—Continued

		A1.1	LAND IN F	ARMS, AI	PRIL 1, 19	20, CLASSI	FIRD ACCOR	DING TO US	E IN 1929		SPECIFIE	D FARM VAL	LUES, APRIL	1, 1930
COUNTY AND MINDE CIVIL	Num- tor of farms	Addam (17) - Ar a 10 - 11 - 11 - 11 - 11 - 11 - 11 - 11	C	rop land		1	Pasture la	nd	Wood-	All				Farm
DIVISION	A pril 1, 1939	All land in farms	Crops har-	Crop failure	Idle or fallow	Plow-	Wood- land	All other	landnot used for pasture	other land in	Farm land and buildings	All farm buildings	Farmers' dwellings	imple- ments and ma- chinery
		(acrea)	vested (acres)	(acres)	(acres)	(acres)	(acres)	(acres)	(acres)	(acres)	(dollars)	(dollars)	_(dollars)	(dollars)
Jefferson County	1 5.T '	14, 910 24, 265	3, 250 1, 905	166 68	1, 601 371	970 137	2, 015 21, 237	6, 250 48	. 30	628 479	752, 300 643, 505	136, 400 183, 000	72, 500 66, 400	39, 172 30, 135
Prez. 7, Bergen Prez. 8, Bradford Prez. 9, Golden No. 1, Prec. 10, Golden No. 2	29 21 6 29	14, 465 7, 390 1, 894 3, 022	948 658 55 952	98 59 59 50 8	101 106 4 6	1, 274 225 130 129	8, 984 5, 883 350	2, 471 296 1, 288 1, 845	474	115 163 17 82	374, 065 187, 460 33, 270 270, 950	90, 680 28, 600 6, 700 64, 375	58, 950 19, 600 5, 500 39, 500	16,020 7,420 400
Prec. 13, Raiston Prec. 14, Guy	14 35 38	5, 748 13, 8 29 27, 704	68ā 1, 534 1, 420	100 186 83	163 347 245	1, 046 188 322	80 1, 284	3, 395 10, 145 16, 384	429 6, 589	357 910 1, 377	123, 452 388, 310 260, 700	32, 530 82, 930 52, 900	18, 050 37, 475 26, 900	9,817 8,950 18,625 17,820
Prec. 15, Southeast Aryada Prec. 16, Maple Grove Prec. 17, Pine Prec. 18, Everyreen	41 190 19 37	521 3, 351 12, 244 16, 038	246 2, 106 620 1, 666	5 43 6 4	8 89 39	48 245 2 389	23 76 10, 376 12, 694	106 711 608	113	85 281 480 1, 285	$\begin{array}{r} 315,700\\ 1,209,150\\ 232,205\\ 471,740\end{array}$	126, 710 373, 950 74, 000 122, 950	94, 000 241, 150 42, 750 84, 250	13, 085 31, 980 8, 500
Prec. 19, Semper Prec. 21, Northeast Arvada Prec. 22, Edgewater No. 1. Prec. 23, Berkeley	81 89	17, 966 3, 960 2, 599	4, 935 2, 251 1, 749	476 58 87	892 186 231	2, 067 133 241	77 90	7, 948 919 91	10 1	1,561 322 400	1, 078, 100 921, 270 1, 678, 888	224, 750 269, 650 637, 500	137, 500 165, 100 405, 435	21, 142 69, 480 59, 760 48, 305
Prec. 25, Hernisley Prec. 24, Lamb. Prec. 25, Northwest Arvada Prec. 26, Fairmont	23 97	46 8, 063 3, 631 5, 529	25 431 2, 218 2, 163	1 176 50	9 65 304 117	30 401 290	6, 855 13 30	8 112 2,330	200 27	11 473 407 522	133, 200 129, 900 1, 083, 040	69, 600 19, 950 333, 200	44, 800 12, 300 223, 910	3, 560 9, 225 44, 565
Prec. 27, Wheat Hidge Prec. 28, Edgewater No. 2, Prec. 29, Mount Air	93 17 62	1, 110 134 1, 917	789 109 353	16 1 80	19 19 29	290 33 17 1, 369		2, 330 136 8 17	6 	111 17 67	955, 600 1, 530, 400 159, 200 485, 650	228, 950 679, 300 61, 500 175, 305	157, 350 320, 750 41, 550 116, 650	39, 259 62, 481 7, 095 12, 560
Free. 39, Southwest Arvada Free. 31, Columbia Heights Free. 32, Fleasant View Proc. 33, Lakewood No. 2.	40 38 29 48	306 211 1, 783 10, 142	296 149 648	2 2 18	16 9 79	13 3 212		17 1 508		52 47 238	295, 850 421, 783 355, 025	115, 410 214, 355 88, 050	89, 650 158, 200 69, 700 137, 980	8, 386 15, 480 5, 020
Prec. 34, Bancroft	68	6, 713	1, 653 2, 320	47	48 322	1, 202 1, 091	1, 440			139 294	900, 900 1, 025, 800	204, 660 190, 650	137, 980 131, 050	18, 090 33, 613
Kiewa County Prec. 1, Towner.	66	<u>461, 899</u> 35, 460	90, 829 14, 146	9, 548 1, 875	15, 277 2, 784 1, 515	189, 687 14, 918		156, 012		7,976	5, 529, 623 655, 868	742, 670 97, 160	<u> </u>	436, 017
Prec. 2, Stuart Prec. 3, Sheridan Lake Prec. 4, Brandon Prec. 5, Chivington Prec. 6, Eads	87 45 69 96	18, 128 23, 176 41, 846 88, 756	5, 965 5, 997 12, 476 13, 631	955 1, 195 819 438	4, 146 2, 790	6,857 9,983 19,409	· • · · · · · · · · · · · · · · · · · ·	440 5, 780		221 1, 415 572	283, 610 349, 000 443, 090	52,400 67,195 86,450	22, 010 37, 320 50, 975	36, 316 25, 616 43, 255
Prec. 8, Haswell	43 44	142, 578 30, 506 25, 450	23, 706 6, 575 3, 802	2, 240 1, 378 278	1, 267 1, 490 430 423	22, 336 67, 703 20, 586 12, 271		46, 825 44, 864 1, 285 8, 455		2, 259 2, 575 252 221	827, 240 1, 761, 290 436, 710	90, 100 165, 915 64, 400	49, 405 93, 440 37, 275	63, 865 104, 474 42, 500
Free. 9, Aritngton		55, 929	2, 031	870	432	8, 624				124	283, 130 489, 685	58, 550 65, 500	25, 350 27, 050	14, 220 15, 706
Prec 1 Prec 2 Prec 3 Prec 4		969, 194 63, 032 67, 363	27, 962 25, 531	117, 890 1, 616 884	37, 286 2, 444 345	237, 937 14, 200 3, 909	1,945 340	197,656 14,962 36,392	1, 998 45	26,050 1,538 257	14, 396, 018 894, 085 984, 020	2, 202, 150 124, 750 139, 750	1, 128, 520 52, 490 49, 250	1, 304, 837 97, 290
Prec. 4 Prec. 5. Prec. 6, Phagler Prec. 7, Seibert	89 81 142	66, 689 52, 364 69, 387 81, 355	16, 905 18, 544 17, 432 20, 081	100 7, 288 14, 530 19, 637	140 950 2,935 2,795	701 13, 791 23, 930 17, 539	586	48, 251 9, 232 240	10 229	582 559 705	717,970 678,530 748,520	117, 400 97, 975 99, 310	46, 800 52, 000 50, 705	72, 327 40, 305 45, 600 56, 205
Proc 9. Stratton	120	64, 963 55, 641 84, 637	10, 709 15, 181 26, 784	19, 563 9, 997 23, 491 3, 358	1,875 2,888 1,036	26, 598 14, 527 10, 705	10 188 330		30 65	966 682 966	1, 597, 080 589, 660 807, 795	273, 455 100, 650 110, 900	158, 650 54, 150 57, 250	173, 390 55, 915 60, 825
Prec. 10, Bethune Prec. 11, Burlington Prec. 12, Burlington Prec. 13	89 68 72 88	48, 389 30, 172 42, 832 35, 598	22, 984 24, 415 28, 336	2, 218 478	3, 015 8, 229 1, 655	6, 589 10, 748 10, 118	70			1,404 3,499 713 638	1, 390, 225 845, 330 1, 097, 303 995, 965	231, 805 123, 800 137, 195	120, 245 56, 005 88, 670	85, 465 92, 370 91, 919
Free. 13 Pree. 13 Pree. 14	13 62 79	38, 228 38, 555 33, 663	32, 770 13, 119 14, 228 17, 229	1, 085 1, 269 1, 580 1, 321	1, 916 2, 139 1, 265 1, 668	13, 924 15, 735 17, 222	13 102 116	475 690 2, 384	1, 207 35 290	4, 208 5, 139 1, 470	979, 840 432, 192 543, 240	164, 400 150, 550 60, 525 74, 750	105, 760 75, 100 30, 800 36, 005	91, 975 140, 277 52, 508 40, 790
Pres. 17. Pres. 18	10) 45	345, 796 28, 079	8, 503 8, 136	7, 468 2, 107	1, 608 561 1, 430	10, 032 17, 469 8, 200	160 80	1, 490 1, 916 7, 954	87	1, 785 717 222	408, 158 383, 590 304, 515	66, 625 68, 560 59, 750	38, 990 29, 595 30, 995	33, 570 33, 366 34, 680
Lake County	44 9	29, 681	5, 162	132	5	1,959	1, 200	10, 564	510	1, 159	241, 389	42, 820	17, 645	SO, 890
Precinct 13 Precinct 14 Precinct 15 All other miner civil div.(12)	10 7 13 5	4, 140 6, 421 6, 273 857	748 1, 704 2, 480	75 47	5	793 210 240 2	332 280 468 20	1, 899 1, 952 2, 974 2, 909 830	510	47 315 063 129 5	22, 360 42, 599 60, 640 110, 740 5, 050	2, 225 4, 470 9, 500 25, 450 1, 175	975 2, 145 4, 000 9, 950 575	4, 925 5, 695 5, 075 13, 715 1, 480
La Plata County 1 Prec. 1	<u>L 161</u>	350, 127 4, 283	57, 100 451	1, 719 69	8, 567	19,092	90, 467	148, 210	6, 999	24, 973	6, 643, 259	1, 640, 381	898, 115	630, 904
Prec. 2. Upper Florida Prec. 3. Hermosa ² Prec. 4. Lower Florida	17 79 60	8, 738 15, 685 15, 442	859 2, 971 3, 483	10 95 219	82 19 198 163	823 400 1,627 633	1,590 7,022 4,604	937 35 3, 625	20 160 570	301 233 1, 995	61, 700 102, 625 546, 165	16, 550 30, 350 188, 900	10, 110 9, 800 128, 020	7,050
Prec. 5, Animas Prec. 6, Los Pines Prec. 7, Dix Prec. 9	45 135 19 19	10, 590 31, 257 12, 806	1, 448 6, 710 1, 772	8 157	163 407 10	1, 146 1, 107 115	125 2, 370 13, 704 80	10, 532 4, 773 7, 818 10, 417	178 180	109 682 1, 174	418, 070 285, 005 804, 220	119, 550 67, 190 224, 265	59, 700 39, 500 116, 350	42, 425 43, 975 15, 341 96, 320
FIEL IN FLORAVIELD	64 33 7	5, 822 16, 281 46, 869 6, 792	418 2, 620 1, 429 89	395 82	579 569 103	474 508	8, 566 5, 139 18	7, 831 41, 157	35	406 548 1, 218	139, 085 75, 815 281, 416	34, 700 25, 250 66, 265	14, 750 15, 400 41, 590	14, 225 6, 960 30, 265
Prec. 14. Prec. 16. Pleasant View Prec. 19. Columbus. Prec. 29. Kline.	103 26 56	20, 512 22, 881 17, 769	5, 056 1, 929 2, 716	58 459 11 197	95 684 965	261 1, 785 121	39 12, 547 15, 957	6, 240 7, 879 3, 140	1,641	3, 572 10 461 717	387, 515 43, 400 540, 370	88, 575 15, 750 100, 165	27, 150 5, 500 64, 040	17, 155 1, 050 63, 195
Pres 23, Allia Pres 21, Ignacia Pres 22, Tiffany Pres 24, Oxford Pres 25, Falla Pres 26, Red Meza	164 66 54	27, 755 15, 881 16, 883	0, 518 4, 933 2, 196	583 186 119	1, 153 1, 351 182 568	1,056 3,222 947 1,942	4, 701 5, 455 6, 123	8, 175 7, 736 1, 780	1, 801 536 158	717 2, 970 2, 354 1, 273	328, 475 254, 905 589, 853 464, 000	87, 230 37, 225 151, 155	40, 780 21, 730 87, 480	25, 865 22, 135 65, 218 47, 872
Pres. 26, Red Mess.	62 191 farms in	18, 417 32, 770 precincts 1	5, 400 5, 102	292 779	308 908	703	963 2, 888 3, 576	4, 095 6, 911 19, 418	1, 124 448 100	4, 876 1, 409 665	404,000 303,470 504,885 512,285	115, 091 63, 300 106, 550 102, 320	62, 885 37, 625 43, 440 72, 265	47, 872 29, 143 40, 185 56, 150
	asaci 481	ere 10021440603. 1	m +== 12, 17;	or in pre	cinct 18,	La Platar					012, 280	102, 320 1	72, 265	00, 10U

94

Includes 2 farms of San Juan County.

NUMBER OF FARMS, FARM ACREAGE, AND SPECIFIED FARM VALUES, BY COUNTIES AND MINOR CIVIL DIVISIONS: 1930—Continued

		AL	L LAND IN :	FARMS, A	PRIL 1, 19	930. CLASSI	FIED ACCO	RDING TO U	SE IN 109	0	SPECIFIC	D FARM VI	1188 (DDT)	1 1020
	Num- ber of		.	rop land			Pasture la				OFELIFIE	DIARA VAL	LUES, APRIL	1, 1930
COUNTY AND MINOR CIVIL DIVISION	farms April 1, 1930	All land in farms	Crops har- vested	Crop failure	Idle or failow	Plow- able	Wood- land	All other	Wood- landnot used for pasture	land in	Farm land and buildings	All farm buildings	Farmers' dwellings	Farm imple- ments and ma- chinery
		(acres)	(acres)	(acres)	(acres)	(acres)	<u>(астея)</u>	(acres)	(acres)	(acres)	(dollars)	(dollars)	(dollars)	(dollars)
Larimer County 1		698, 304	148, 159	8, 283	24, 380	19, 993	20, 508	445, 926	1, 046	30, 059	28, 541, 224	5, 553, 427	8, 161, 770	1, 941, 348
Prec. 1, Bellevue Prec. 2, Virginia Dale Prec. 3, St. Cloud Prec. 4, Laramite River Prec. 5, Livermore Prec. 6, Home Prec. 7, Laporte Prec. 17, Northwest Fort Collins and Fort Collins city	45 27 19 25 43 25 78 53	18, 291 59, 149 93, 401 54, 943 83, 701 16, 759 11, 933 4, 618	2,842 1,783 1,495 5,418 3,903 1,794 4,969 2,438	213 35 26 172 692	215 80 117 277 45 274	733 870 100 1, 260 911 205	5, 271 4, 514 3, 895 253	14, 130 50, 708 91, 538 49, 210 66, 803 7, 920 4, 805	120 100 207	158 402 185 197 6,672 1,987 735	472, 780 394, 869 453, 831 382, 410 736, 308 369, 900 1, 100, 945	104, 800 76, 550 106, 646 60, 200 126, 705 114, 900 231, 200	53, 750 43, 150 32, 750 25, 950 54, 635 72, 675 149, 025	24, 940 17, 675 23, 337 26, 750 47, 504 15, 415 81, 480
Prec. 18, Riverside Prec. 19, Plummer Prec. 20, East Timnath Prec. 21, West Timnath Prec. 22, Northeast Love- land	37 110 46 46 4	4, 618 3, 106 19, 439 8, 098 7, 649 28	2, 438 1, 728 13, 488 4, 988 5, 663 22	96 172 330 68 68	887 30 733 144 45 6	313 79 1, 844 857 532	61 21 22	597 780 1, 344 1, 188 936	2 1 12	224 295 1,666 853 405	658, 950 394, 000 2, 870, 750 1, 076, 300 1, 013, 700 37, 440	166, 900 88, 200 542, 500 210, 700 217, 600 13, 600	104, 850 51, 240 304, 650 103, 250 104, 750 9, 900	45, 320 32, 585 274, 523 76, 210 88, 650 200
Prec. 23, Northwest Love- land Prec. 25, West Loveland Prec. 28, Southwest Love- land Prec. 29, Southeast Love-	8 10 5	68 844 70	63 179 50	21	60	105 14	100		4	5 5 2	75, 000 79, 400 19, 100	29, 025 7, 875 6, 000	28, 700 6, 575 1, 800	60 2, 760 850
land Prec. 30, Northeast Love-	163	19, 706	13, 193	331	2, 645	871	160	1, 023		1, 483	2, 491, 900	458, 300	280, 300	152, 330
land Prec. 31, Northwest Love-	100	14, 682	9, 349	509	2, 524	171	148	426	87	1, 468	1, 895, 295	268, 350	153, 300	120, 385
land Prec. 32, Stout Prec. 33, Masonvilla Prec. 34, Buckhorn. Prec. 35, North Berthoud Prec. 36, South Berthoud Prec. 38, Stratton Park Prec. 38, Stratton Park Prec. 39, Bristol Miner Prec. 40, Waverly Prec. 41, Weilington Prec. 41, Weilington	157 10 30 67 74 88 18 20 48 49 165 137	21, 158 11, 811 31, 151 33, 252 9, 612 14, 907 11, 013 11, 510 31, 781 17, 607 28, 384 8, 640	$\begin{array}{c} 10,568\\ 1,034\\ 827\\ 5,441\\ 5,609\\ 7,181\\ 631\\ 999\\ 6,197\\ 5,010\\ 15,933\\ 5,241 \end{array}$	608 208 120 218 337 2 1, 486 983 1, 233 1, 233	3, 436 277 423 2, 823 1, 351 1, 488 2 353 1, 558 686 3, 145	29 76 380 422 830 1,351 134 3,493 2,492 1,110	374 120 203 135 238 4,937 40 16	4,710 10,187 28,840 23,913 528 2,728 5,309 9,754 18,342 6,817 4,120	95 6 	1, 433 117 175 392 1, 076 1, 584 705 1, 619 2, 827	2, 349, 050 120, 600 351, 200 826, 956 965, 800 1, 283, 450 335, 700 155, 500 696, 100 689, 650 2, 062, 660	441, 744 23, 100 48, 800 139, 912 250, 200 257, 325 71, 600 29, 300 137, 700 84, 820 349, 750	802, 650 14, 200 82, 250 77, 375 161, 450 139, 700 34, 100 15, 950 53, 950 51, 450 182, 045	128, 520 6, 025 10, 855 37, 990 68, 545 104, 212 17, 062 8, 095 59, 470 40, 862 158, 420
Prec. 44, South Fossil Creek. Prec. 45, Pinewood Prec. 46, Drake	104 15 16	15, 730 24, 260 10, 943	9, 278 675 202	59 218 78	37 451 154 64	323 281 72 135		2, 017 3, 509 23, 281 10, 089	20	963 1, 973 453	2, 062, 750 1, 888, 400 102, 700 127, 770	496, 650 346, 400 13, 175 32, 900	318, 700 185, 650 4, 300 8, 750	107, 138 154, 750 5, 625 2, 805
Las Animas County Prec. 1, Tollerburg		1, 927, 923	96, 633	11, 081	22, 067	274, 128	226, 778	1, 274, 262	4,088	18, 906	12, 260, 868	1, 544, 973	745, 600	836,040
Prec. 2, Stonewall Prec. 3, Percio. Prec. 4, Valdez Prec. 5, Vigil Prec. 6, Weston Prec. 6, Trujillo Creek Prec. 9, Agultar. Prec. 10, Rugby Prec. 11, Delagua. Prec. 12, Cokedale.	12 28 22 19 49 75 54 44 17 4 30	9,965 15,923 2,590 3,421 201,782 40,662 14,458 19,544 7,316 1,720 6,264	803 1, 092 236 743 3, 224 3, 056 1, 302 924 103 130 283	4 	2 126 55 112 187 170 149 1,550 1,348 10 44	30 64 163 217 1,917 12 3,543 4,437 1,380 40	8, 321 9, 196 194 473 82, 800 29, 899 12, 073 320 200 4, 313	3,404 679 4,138 1,796 1,995 5,115,046 5,119 812 12,948 600 862	30 90 1,060 99 20 25 351 100 	36 247 29 71 236 42 28 42 28 50 18	16, 950 67, 981 149, 420 83, 045 55, 225 990, 078 273, 835 155, 114 120, 800 59, 300 8, 760 24, 450	2,825 18,900 18,105 8,800 8,370 105,490 53,780 26,675 31,005 23,300 3,900 7,127	1, 855 10, 450 10, 200 7, 225 4, 520 13, 895 29, 150 13, 085 18, 980 12, 600 3, 050 3, 905	1, 535 7, 050 8, 325 2, 495 5, 650 29, 908 32, 060 14, 850 7, 415 12, 660 800 7, 740
Prec. 14, Segundo Prec. 15, Madrid. Prec. 16, Hicks. Prec. 10, Jansen. Prec. 20, Sopris. Prec. 21, Forbes. Prec. 21, Forbes. Prec. 23, Thatcher. Prec. 24, Barwind.	38 23 20 3 31 5 7 62 12	4, 844 4, 109 24, 405 2, 836 4, 987 495 15, 709 189, 607	424 197 835 15 151 65 117 1, 175	11 31 27 9 1 	21 10 403 3 45 5 1,937	5 40 44 374 73 1,476 1,300	100 11, 614 319 2 11, 392	4, 349 3, 267 10, 398 2, 433 4, 311 83 2, 690 184, 293	444 1, 030 9 333	34 20 54 11 70 11 29 585	69, 670 47, 000 104, 813 20, 570 69, 410 12, 100 74, 700 779, 083	19,000 13,495 15,875 800 17,575 1,650 12,600 50,415	12, 120 9, 900 10, 185 500 12, 025 850 6, 570 27, 000	7, 740 7, 405 2, 700 11, 274 800 4, 115 575 3, 065 31, 506 7, 933
Prec. 25, Hastings. Prec. 27, Augusta. Prec. 27, Lower A plishapa. Prec. 28, Chicosa. Prec. 29, El Moro Prec. 30, Garcia Plaza. Prec. 30, Garcia Plaza. Prec. 32, Aguilar. Prec. 33, Barela.	6 24 27 26 65 12 5 29	17, 341 6, 007 24, 077 38, 048 6, 367 12, 045 1, 148 2, 364 70, 026	396 18 1, 084 1, 188 1, 116 3, 112 152 90 2, 706	36 45 203 10	513 218 810 14 52 120	3,953 5,989 8,490 12,962 1,376 1,142 226	40 570 1,840 36 195 212	12, 422 13, 253 20, 469 3, 136 6, 070 383 2, 208 21, 508		510 131 1, 326 703 1, 013 161 14	84, 140 29, 680 243, 500 195, 700 90, 300 461, 230 164, 500 15, 700	19, 200 9, 450 24, 050 18, 950 12, 100 48, 855 114, 750 6, 300 40, 760	13, 350 7, 000 18, 100 15, 000 3, 100 13, 625 10, 370 3, 550	1, 500 7, 007 6, 450 4, 640 18, 905 3, 827 1, 400
Prec. 34, Boncarbo Prec. 35, Hoehne Prec. 36, Afalfa Prec. 37, Model Prec. 37, Model Prec. 37, Trinchera Prec. 37, Trinchera Prec. 50, Troy Prec. 52, Branson Prec. 53, Chacuzoo Prec. 54, Plum Valley Prec. 55, Patt.		70, 020 17, 484 09, 664 34, 054 114, 461 69, 744 156, 594 75, 712 38, 895	1, 114 6, 591 997 6, 080 2, 111 6, 263 4, 027	46 295 205 56 1,030 326 147 1,265 270	129 204 131 470 425 120 453 2, 479 870	32, 663 779 111 403 7, 252 13, 321 1, 450 31, 048 225	1, 101 11, 586 397 455 8	31, 506 3, 081 62, 004 31, 606 98, 876 52, 431 143, 453 36, 602 25, 601	20 7 450	1,855 425 225 522 343 1,428 4,370 291	408, 598 100, 434 872, 905 154, 320 887, 380 300, 290 686, 237 397, 725	16, 970 130, 275 17, 780 115, 830 31, 720 51, 241 45, 990	25, 955 6, 910 80, 830 62, 400 10, 250 21, 655 23, 970	26, 490 12, 880 79, 191 9, 930 49, 273 20, 790 42, 840 36, 535
Prec. 83, Chacuaco Prec. 84, Plum Valley Prec. 60, Alcreek Prec. 60, Alcreek Prec. 61, Kim Prec. 63, San Miguel All other minor civil div.(20).	32 166 70 17 14	83, 554 120, 982 56, 880 173, 540 104, 997 13, 141 46, 321		1, 265 270 2, 260 1, 025 435 1, 521 9 19 128	670 4, 415 3, 343 260 1, 224 71 78 305	335 33, 816 18, 034 12, 845 51, 707 2, 360 391 18, 005	11, 014 10, 497 15, 749 922 300 640	25, 491 19, 888 75, 277 40, 708 95, 980 100, 417 12, 092 27, 686		111 1, 294 513 35 1, 284 152 72	183, 670 809, 140 740, 920 253, 416 1, 419, 325 245, 512 44, 077 279, 800	17, 375 125, 350 50, 750 16, 900 99, 725 35, 295 5, 920 49, 750	7, 890 76, 050 24, 850 10, 300 56, 730 9, 990 3, 580 23, 150	8, 110 110, 210 36, 915 8, 705 137, 330 3, 146 3, 115 7, 490

¹ No farms in precincts: 24, East Loveland; 25, Southeast Loveland; or 27, South Loveland.

NUMBER OF FARMS, FARM ACREAGE, AND SPECIFIED FARM VALUES, BY COUNTIES AND MINOR CIVIL DIVISIONS: 1930—Continued

	inger ander I			-	mir 1 195	A CLASSIF	IED ACCOR	DING TO US	E IN 1929	,	SPECIFIE	D FARM VAL	UES, APRIL 1	, 1930
COUNTY AND MINOR CIVIL	Num- her of farms A pril 1, 1920	All land in farms		rop land Crop	Idle or fallow		asture lan Wood- land	đ	Wood- land not used for pasture	All other land in farms	Farm land and buildings	All farm buildings	Farmers' dwellings	Farm imple- ments and ma- chinery
		6	vested	failure (acres)	(acres)	(acres)	(acres)	(acres)	(acres)	(acres)	(dollars)	(dollars)	(dollars)	(dollars)
Lincoln County	F 922	(BCTES) 1, 195, 717	(scrett) 266, 824	66, 191	\$3, 599	\$51, 481	269	460, 385	1, 618	26, 420	13, 345, 855	1, 689, 266	895, 475	1, 196, 093
Prec. 1, Shaw	103 86 4 76 85	66, 910 73, 900 4, 325 44, 613 48, 210 86, 486 3, 584	27, 074 34, 176 2, 095 18, 840 21, 270 84, 711 160	6, 411 4, 536 725 4, 600 4, 486 12, 199 140	3, 135 8, 849 860 2, 883 4, 549 3, 395	28, 747 25, 025 240 14, 591 7, 240 30, 216 8, 270		40 3, 041 8, 309 4, 182	126 	$1, 417 \\ 1, 274 \\ 605 \\ 570 \\ 2, 380 \\ 1, 783 \\ 14 \\ - 192 \\ 14$	1, 402, 700 1, 732, 100 60, 940 802, 530 753, 325 962, 440 22, 100	$\begin{array}{c} 119,975\\ 208,250\\ 3,575\\ 153,970\\ 155,225\\ 169,350\\ 9,500\\ 71,700\end{array}$	62, 275 113, 350 2, 550 74, 570 73, 800 93, 225 5, 200 45, 500	124, 150 189, 900 9, 675 95, 289 122, 936 130, 245 3, 040 30, 415
		93, 669 77, 809 76, 821	4, 918 11, 451 19, 541	2, 036 1, 321 938	082 332 275	13, 854 28, 610 17, 677	20 100 54	70, 448 25, 518 37, 631	10 11	1, 706 471 705	695, 094 739, 300 862, 504	71, 700 83, 580 79, 480	41, 290 47, 525	44, 805 67, 577
Prec. 10. Prec. 11. Zimmerman Hanen Prec. 12. Prec. 13. Prec. 13. Prec. 14. Prec. 15. Hugo Suburban. Prec. 16. Limon Suburban. Prec. 17.	35 54 108 57 124 49 99	98, 500 84, 812 165, 854 51, 785 76, 613 66, 438 85, 643	6, 518 4, 838 16, 227 8, 635 20, 694 14, 272 22, 409	783 1, 895 2, 844 600 5, 837 3, 530 2, 270	230 305 1, 190 355 2, 605 2, 292 1, 762	12, 099 10, 989 86, 792 8, 095 6, 546 1, 565 45, 925	70 	77, 961 66, 465 47, 464 83, 545 38, 804 43, 877 8, 110	115 1 165 542 560	$1, 624 \\ 324 \\ 1, 077 \\ 365 \\ 1, 585 \\ 342 \\ 10, 172$	775, 580 310, 955 906, 260 308, 320 1, 511, 699 951, 940 548, 068	37, 600 30, 696 116, 505 33, 075 194, 085 137, 100 85, 600	23, 430 14, 435 53, 950 15, 635 103, 025 83, 275 42, 440	24, 505 23, 970 50, 062 22, 465 119, 564 80, 650 56, 845
Logan County	1, 845	961, 377	\$71, \$72	79, 557	28, 990	81, 024	8, 033	387, 455	1, 906	28, 040	25, 931, 038	3, 928, 644	2, 132, 675	2, 269, 144
Pres. 1. Atwood Pres. 2. West Plains Pres. 4. Crock Pres. 5. Fleaning Pres. 7. Wilard Pres. 8. Dalley Pres. 9. Mostland Pres. 9. Rockland Pres. 1. Leroy Pres. 12. Storling Pres. 13. Storling Pres. 13. Storling Pres. 14. Peots Pres. 15. Red List Pres. 15. Red List Pres. 16. Presta Pres. 17. Grayhn Pres. 19. Kelly Pres. 29. New Haves Pres. 24. Storling Pres. 24. Storling Pres. 25. New Haves Pres. 28. Storling Pres. 29. Storling	116 40 133 122 91 84 78 99 77 10 52 27 10 52 27 10 52 27 10 52 27 10 52 27 10 52 27 10 52 27 10 52 27 10 52 27 10 52 27 10 54 54 55 10 10 10 10 10 10 10 10 10 10 10 10 10	36, 804 20, 940 103, 012 38, 843 46, 500 41, 618 35, 210 28, 503 33, 635 23, 901 35, 662 1, 083	15, 124 6, 230 19, 62, 221, 726 221, 726 221, 726 23, 412 27, 944 27, 949 19, 560 19, 607 21, 649 4, 626 44, 713 11, 185 14, 203 8, 817 11, 185 10, 860 19, 707 11, 185 205	11, 208 792 7, 515 50 199 776 7, 738 1, 412 1, 379 1, 385 4, 139 443 14, 215 1, 359 879 100	95 392 2,065 1,870 6,090 505 900 2,010 243 1,113 3	$\begin{array}{c} 1, 206\\ 2, 671\\ 24, 72\\ 4, 444\\ 1, 195\\ 7, 933\\ 5, 696\\ 9, 785\\ 1, 933\\ 6, 759\\ 10247\\ 247\\ 2200\\ 8, 252\\ 1, 910\\ 8, 252\\ 1, 910\\ 3, 545\\ 8, 472\\ 2, 799\\ 11, 75\\ 300\\ 260\end{array}$	20 40 10 50 224 224 970 840 11 13 13 10 	15, 551 55, 265 16, 768 40, 443 16, 793 8, 174 30 33, 845 3, 280 31, 283 31, 283 31, 283 31, 283 32, 845 4, 692 4,	20 427 2 	2,088 780 645 40 242 290 3,600 3,600 3,600 3,600 3,600 4,091 261 261 4,091 1,203	$\begin{matrix} 1, 663, 205\\ 316, 425\\ 2, 148, 295\\ 1, 935, 430\\ 1, 863, 275\\ 910, 881\\ 1, 352, 440\\ 1, 211, 330\\ 1, 573, 650\\ 1, 103, 860\\ 563, 870\\ 563, 870\\ 564, 820\\ 2, 564, 950\\ 0, 831, 562\\ 1, 393, 976\\ 254, 900\\ 1, 345, 406\\ 254, 900\\ 1, 287, 435\\ 224, 500\\ 32, 600\\ 32$	$\begin{array}{c} 228, 175\\ 44, 279\\ 360, 625\\ 321, 100\\ 220, 575\\ 138, 550\\ 219, 050\\ 179, 400\\ 173, 100\\ 173, 100\\ 173, 100\\ 173, 100\\ 173, 650\\ 361, 250\\ 361, 250\\ 361, 250\\ 161, 630\\ 173, 600\\ 55, 100\\ 161, 465\\ 268, 075\\ 212, 775\\ 224, 800\\ 300\\ \end{array}$	$\begin{array}{c} 144,800\\ .18,490\\ .180,380\\ 180,380\\ 103,850\\ .19,825\\ .73,100\\ .114,750\\ .90,500\\ .90,500\\ .94,550\\ .7,050\\ .94,550\\ .7,050\\ .65,076\\ .50,450\\ .176,725\\ .50,450\\ .176,725\\ .32,390\\ .94,000\\ .23,596\\ .00,285\\ .145,775\\ .120,075\\ .120,075\\ .120\\ .075\\ .150\\ .150\\ \end{array}$	$\begin{array}{c} 137,544\\ 19,162\\ 145,420\\ 136,900\\ 133,425\\ 83,900\\ 91,225\\ 83,900\\ 91,225\\ 83,900\\ 91,225\\ 800\\ 25,8$
Mesa County		~~	77, 639			11, 840	34, 658	179, 490			18, 205, 224			1, 313, 813
Prec. 1, Fruitvale Prec. 2, Fruita Prec. 3, Whitewater Prec. 4, De Beque Prec. 6, Riega Prec. 6, Riega Prec. 8, Collbran Prec. 9 Prec. 9 Prec. 9 Prec. 9	- 207 - 41 - 55 - 91 - 125 - 1	11,009 17,375 8,507 5,33,493 5,493 5,373 9,315 15,373 2,36,315 8,22 5,222 5,222	3, 700 5, 431 2, 122 1, 426 4, 081 4, 645 2, 812 9, 000 20	227 12 53 1 174 28 18 18 20	716 163 516 1 728 6 66 8 44	974	7, 129	160 1, 529 13, 831 4, 818 20, 079 474 8, 950 12, 465	705	- 2,930 - 835 - 379 1,458 - 2,024 - 1,548 - 662 - 17 - 2	1, 183, 155 928, 330 342, 560 289, 100 588, 059 462, 225 392, 100 1, 182, 800 52, 800 52, 800	817, 850 66, 775 92, 500 116, 175 130, 400 88, 910 265, 875 10, 450	223, 025 39, 350 65, 650 78, 465 85, 175 53, 155 189, 070 7, 450 7, 175	97, 853 124, 981 27, 440 23, 995 55, 218 50, 709 46, 570 122, 955 1, 400 8, 405
Prec. 12. Frec. 13. East Palisade Prec. 14. Pomena. Prec. 15. Molina. Prec. 15.	. 17- 34 2	8 31, 861 8 17, 918 8 26	2, 224 8, 96 4, 364 2	444	1 900		85			- 3, 353 - 255	1 604 715	1 BAX X10	165, 150 483, 760 72, 725	75, 932 148, 948 44, 937 1, 500
Pres. 16 Pres. 17, Orchard Mesa Pres. 18, Lonna. Pres. 20, West Palisade Pres. 21, Glade Park. Pres. 22, Gadeway. Pres. 22, Clover Pres. 24, Mask. Pres. 25, Redjands. All other minor criticity(3)	12 24 18	4 4, 284 9 11, 303 6 5, 475 9 2, 416 9 72, 881 5 12, 242 3 35, 306 9 9, 586	2,60 5,98 7,89 1,88 4,49 4,21 2,44 2,60	1 82 1 10 8 16 2 17 8 17 8 17 8 17 8 16	2 1, 159 4 111 1 224 7 76 9 803 78 302 9 956 7 480	83 702 197 60 979 91 2, 657 99	640 58 20 2,057 16,457	208 61, 114 8, 910 11, 089 3, 000		894 8, 337 728 802 5, 293 404 591 2, 916 1, 008	$\begin{array}{c} 612,775\\ 501,180\\ 1,117,350\\ 1,863,218\\ 641,495\\ 127,960\\ 534,738\\ 251,661\\ 573,829\end{array}$	572,015 476,900 68,550 20,250 71,285 62,150 133,350	183,860 85,440 261,625 350,950 37,760 37,760 13,875 48,715 38,575 90,925	41, 804 66, 405 90, 712 96, 255 53, 627 15, 300 32, 840 47, 300 38, 555
Mineral County			2, 89			5, 961	1, 976							
Precinct 1 Precinct 2	1	2 10, 229	57 2, 32	8	125	2, 680		5, 17	0 677	7 487	288, 50	5 105, 300	8, 250	18,750
Moffat County		7 042, 257	80, 99	2 2, 21	0 15, 647	24, 717	18.457	521, 42	B 2, 15f	3 11, 642				
Prec. 1, Craig. Prec. 2, Lay Prec. 3, Maybell Prec. 4, Hamilton Prec. 5, Fortilization Prec. 5, Fortilization Prec. 6, Waddel Creek	22	0 34,396 7 25,375 8 14,679 2 26,283 8 21,720	1, 74 2, 12 1, 06 1, 42 1, 72 1, 19 1, 19	7 54 7 89 6 8 3 4 1 4	0 810 0 218 7 367 8 814 9 226	268 4(58) 13)	94	- 7, 50 - 31, 08 - 23, 91 - 11, 08	9	327 58 50	178, 37/ 225, 42(216, 950 134, 02; 205, 91(5 47, 350 0 24, 600 0 36, 680 5 28, 500 6 30, 440	90 646	19, 538 21, 624 8, 620 14, 330 14, 938

¹ Precincts: 6, 14, 25, 26; and 27, Sterling.

* Precincts: 10, 11, and 26.

76

M

NUMBER OF FARMS, FARM ACREAGE, AND SPECIFIED FARM VALUES. BY COUNTIES AND MINOR CIVIL DIVISIONS: 1930—Continued

		A.	LL LAND IN	FARMS,	APRIL 1, 1	930, CLAB	IFIED ACCO	DRDING TO I	USE IN 10	29	CD DOCT			
COUNTY AND MINOR CIVIL	Num- ber of farms		11	Crop land			Pasture la		1	1	-	VIED FARM V	ALUES, APR	11. 1, 1930
division	April 1, 1930	All land in farms	Crops har- vested	Crop faiture	Idle or fallow	Plow- able	Wood- land	All other	Wood- land not used for pasture	t other land in	Farm lan and building	All larn	Farmers dwelling	Farm imple- ments and ma- chinery
Moffat County-		(acres)	(acres)	(acres)	(acres)	(acres)	(acres)	(acres)	(acres)	(acres)	(dollars)	(dollars)	(dollars)	
Continued. Prec. 7, Arial. Prec. 8, Sunbeam Prec. 9, Lily Prec. 10, Lodore Prec. 11, Slater Prec. 12, Four Mile. Prec. 13, Kull Creek Prec. 14, Marapos Prec. 16, Price Creek Prec. 16, Price Creek Prec. 16, Craig Prec. 16, Craig Prec. 19, Antelope Prec. 22, Twelve Mile Messa. Prec. 23, Greystone. Prec. 24, Greystone. Prec. 25, Juniper Springs Prec. 28, McPhierson	43 17 11 13 15 25	43,089 39,960 12,800 22,403 17,447 22,786	3,509 1,242 274 1,431 1,216 2,561	43 76 119 175	961 371 590 726 120 295	48 5 1, 110 1, 859	10 270 70 469	35, 120 38, 205 10, 480 17, 903 15, 299		1, 158 133 265 112	336, 34 381, 88 94, 10 219, 59 142, 70	0 53,30 0 6,90 0 29,70) 19,38) 4,27	5 20,420 5 2,860 11,420
Prec. 13, Skull Creek Prec. 14, Marapos Prec. 15, Price Creek Prec. 16, Craig Prec. 17, Great Divide Prec. 18, Big Gulch Prec. 19, Antelope	19 21 23 38 53 32 29	9,939 25,414 32,190 14,691 28,014 22,089	233 1, 342 1, 654 2, 267 3, 136 2, 045 2, 752	46 55 435 136 125 87	604 120 1, 445 656 1, 102 344	1,030 108 130 530 9,651 313	700 50 1,557 100 525 1,688	15, 299 18, 218 7, 374 23, 711 26, 991 10, 154 12, 946 17, 334	707 280 133	130 602 133 358 269 385 240	270, 80 79, 70 203, 52 185, 40 178, 540 266, 937 194, 952	32,700 16,400 22,700 22,700 23,772 47,822 39,740	17, 420 10, 400 11, 000 13, 330 25, 225 24, 250	16,775 11,550 12,200 11,160 17,770
Prec. 20, Elk Head Prec. 22, Twelve Mile Mesa. Prec. 23, Greystone Prec. 24, Yonghal Prec. 25, Juniper Springs Prec. 26, Spring Creek Prec. 28, McPherson	28 21 30 20 19 30 32	16, 406 12, 327 16, 028 16, 216 11, 676 15, 044 26, 057 36, 027	1, 965 612 810 429 958 1, 223 2, 270	20 15 5 47 14	379 615 272 239 248 407 404	3, 606 20 690 570 630 478	576 10 140 767	9, 165 9, 006 14, 101 14, 084 8, 107 12, 444 23, 882	140	277 125 328 368 2,215 408 56	199, 672 199, 672 100, 990 76, 840 84, 864 56, 400 94, 450 133, 565	51,350 21,100 9,320	28, 330 11, 800 4, 655 10, 500 5, 550 7, 790	8,876 4,450 10,080 5,400 8,975
Prec. 28, McPherson Prec. 29, South Craig All other minor civil div. (3)1. Montezuma County	87 13 978	36, 027 61, 874 7, 076 285, 730	48, 116	80 243 81 2,984	395 2, 244 80 7, 971	133 1, 152 1, 050 14, 284	60 422 590 44, 507	32, 588 46, 783 4, 709	637	501 1,858 56	268, 685 845, 890 88, 900	61, 390 170, 330 24, 300	30, 735	30, 380 79, 945
Prec. 1, Upper Mancos	98 94	31, 137 20, 977	3, 914 6, 250	88 298	913 466	637 440	15,042	109, 133 8, 855	11, 901 129	46,834	5, 046, 342		721, 155 68, 070	576, 628
Proc. 3, Dolores. Proc. 4, Upper Dolores. Prec. 5, Arriola. Prec. 6, Lower Mancos. Prec. 7, McElmo. Prec. 9, Dolores. Prec. 9, Dolores. Prec. 10, Lakeview. Prec. 11, Lewis. Prec. 13, Ruin Canyon. Prec. 13, Ruin Canyon.	64 25 115 95 20 85 72	28, 146 7, 642 22, 246 19, 762 5, 546 14, 426 10, 846	3, 015 901 5, 921 4, 874 757 3, 930 2, 126	77 256 489 35 236 49	509 72 453 949 40 1, 379 837	1,402 2,988 1,504 1,813 134 420 1,166	7, 430 2, 041 6, 967 1, 115 1, 307 3, 792	5,536 7,447 1,160 5,168 6,157 300 6,048 902	400 902 50 927 325 536	7, 587 7, 274 430 1, 050 4, 040 4, 280 570	638, 900 459, 800 116, 755 612, 605 544, 845 98, 200 544, 105 340, 300	158, 850 112, 497 33, 125 139, 435	133,750 61,150 18,175 82,205 88,335 12,500 76,950	41, 298 46, 400 38, 118 9, 400 80, 030 51, 810 7, 560 66, 575
Prec. 11, Lawis. Prec. 12, Ackman. Prec. 13, Ruin Canyon Prec. 14, McPhee. Consolidated Ute Indian Reservation	47 82 79 39 24 39	7,626 20,824 27,781 15,600 6,080 47,091	1, 828 6, 570 4, 793 1, 934 1, 181 122	57 278 727 347 22 25	828 378 703 267 7 80	940 1, 124 534 288 794	1,946 1,651 2,098 1,080 38	1,074 9,139 4,811 1,917 3,865 46,754	774 473 968 3,932 2,485	1,200 480 716 10,183 7,282 173	817, 850 319, 748 244, 409 115, 905 76, 330	74, 350 78, 100 24, 135 18, 175 12, 725	55, 870 43, 800 47, 850 12, 440 6, 930 9, 000	31, 386 35, 535 57, 776 63, 726 25, 244 11, 865
Montrose County	, 318	281, 065	67, 018	1, 396	4, 152	7, 614				10	118, 200	8, 630	4, 130	9, 905
rec. 1-2 rec. 3, Montrose rec. 5, North Montrose	8	12,860	5				8,642	93, 538	883	47, 822	7, 882, 094	2,028,447	1, 272, 910	776, 628
 A. S. S. S. Martinesse	10 64 71 30 16 17 43 57 101 84 202 69 38 172 62 33 82 41 77 34 7	1, 436 8, 704 6, 163 4, 435 4, 058 25, 599 9, 617 28, 200 8, 832 6, 730 18, 507 10, 893 9, 019 15, 479 10, 893 10, 983 10, 983	$\begin{array}{c} 110\\ 3,707\\ 2,773\\ 4,773\\ 4,773\\ 4,773\\ 4,773\\ 4,773\\ 4,773\\ 4,773\\ 4,644\\ 4,289\\ 3,604\\ 4,283\\ 2,728\\ 2,728\\ 2,953\\ 1,395\\ 2,953\\ 1,395\\ 2,953\\ 1,395\\ 2,728\\ 2,72$	6 158 158 47 15 171 90 30 24 16 192 33 9 192 91 92 91 91 50 9 91 105	1 243 16 160 414 100 479 125 302 272 190 264 272 272 152 65 65 474 153 154 193 	5 873 697 263 95 1, 222 416 203 505 56 200 695 74 101 1, 683 41 71 71 91 - 254	528 2,450 120 165 423 88 216 2,572 368 368 368 368 141 1,153 16 	1, 290 3 1, 117 165 590 19, 965 3, 343 18, 827 1, 040 1, 040 2, 323 4, 019 1, 101 3, 858 8, 176 775 2, 737 8, 223 1, 127 1, 127 1, 10 1, 040 1, 107 1, 107 1, 040 1, 040 1, 107 1,	6 27 101 10 74 85 20 9 300 202	54 29 3,902 2,100 2,643 1,862 2,643 1,940 2,638 3,707 2,883 2,111 5,111 1,966 2,911 1,929 3,285 3,285 3,285 3,1589 3,1589 3,1589 3,1589 1,920 2,911 1,589 3,1599 3,15993,1599 3,1599 3,1599 3,1599 3,15993,1599 3,1599 3,15993,1599 3,1599 3,15993,1599 3,1599 3,15993,1599 3,1599 3,15993,1599 3,1599 3,15993,1599 3,1599 3,15993,1599 3,1599 3,15993,1599 3,1599 3,15993,1599 3,1599 3,15993,1599 3,1599 3,15993,1599 3,1599 3,15993,1599 3,1599 3,15993,1599 3,1599 3,15993,1599 3,1599 3,159993,1599 3,15993,1599 3,15999	131,750 36,300 392,160 326,950 152,200 74,250 288,810 248,102 443,192 433,605 328,800 1,132,590 417,620 227,650 1,215,982 240,5480 389,555 283,325 283,325 283,325	16,600 14,650 113,400 110,110 49,050 23,625 50,660 35,125 90,550 138,475 112,100 230,290 107,350 42,550 230,290 107,350 230,290 107,350 244,550 23,700 94,252 91,450 95,330 95,330 97,000	$\begin{array}{c} 10,950\\ 13,250\\ 66,633\\ 60,875\\ 82,100\\ 22,650\\ 22,275\\ 35,465\\ 96,935\\ 74,423\\ 96,975\\ 22,450\\ 72,450\\ 72,450\\ 55,700\\ 62,745\\ 55,700\\ 62,745\\ 34,500\\ 34,500\\ 34,900\\ 1,940\\ \end{array}$	$\begin{array}{c} 9,000\\ 5,500\\ 34,312\\ 27,441\\ 17,500\\ 4,475\\ 21,310\\ 12,815\\ 34,900\\ 35,607\\ 37,600\\ 32,350\\ 21,490\\ 37,600\\ 32,350\\ 21,490\\ 33,067\\ 34,077\\ 299\\ 33,067\\ 34,507\\ 37,690\\ 35,067\\ 45,382\\ 22,400\\ 45,382\\ 22,400\\ 6,760\\ \end{array}$
BC 4. North Fort Man	569	632, 615	235, 878	22, 325 1	10, 767	77, 380	2, 854	259, 048	1, 776	22, 589	19, 736, 549	5, 484, 290	1, 920, 690	1, 709, 789
ec. 5, South Fort Mor-	239	54, 574	25, 641 *	2, 991	551	4, 788	114	17, 572	248	2, 669	2, 672, 305	517, 240	355, 040	254, 811
ec. 7, Gartopo Dynings- ec. 8, Adena ec. 9, Orchard ec. 10, Weldona ec. 11, Hillrose ec. 13, Fort Morgan ec. 14, Buyder. ec. 14, Buckingham ec. 15, Story. ec. 16, Brush. ec. 18, Brush. ec. 18, Brush. ec. 19, Hush.	242 84 79 63 86 118 70 108 74 32 63 41 47 35 64 41	66, 040 40, 447 48, 488 50, 958 27, 319 41, 815 19, 523 37, 228 43, 576 21, 546 21, 784 21, 944 8, 348 8, 577 49, 837 64, 574	14, 858 17, 435 5, 594 6, 025 4, 350 3, 741 2, 663	3, 210 953 702 885 928 262 1, 103 1, 775 2, 663 333 490 398 470 292 2, 351 2, 519	1, 918 2, 682 738 1, 374 526 155 257 130 10 125 95 598 49 890 595	1,082 2,161 4,421 9,636 605 2,170 9,707 1,651 3,724 4,963 	17 670 74 70 265 725 656 35 228	26, 635	10 787 8 5 733 35	2, 811 761 821 624 971 712 1, 200 1, 605 675 249 683 2, 007 715 412 2, 966 2, 016	4, 235, 835 005, 725 877, 486 489, 915 1, 022, 411 1, 009, 927 1, 128, 820 1, 521, 190 599, 310 227, 840 650, 970 9, 41, 150 9, 161, 400 672, 565 1, 050, 520	803, 350 75, 250 129, 920 76, 900 205, 470 235, 330 163, 610 247, 570 65, 860 61, 400 106, 010 160, 230 221, 300 96, 840 107, 010	419,400 38,895 69,336 44,350 111,800 126,675 54,900 127,475 28,930 52,005 96,650 129,000 59,985 58,850 104,660	375, 125 83, 250 53, 845 40, 300 64, 455 87, 325 43, 800 131, 874 37, 805 17, 630 38, 115 73, 796 53, 503 80, 415 120, 557

* Precincts: 1, 2, and 3.

NUMBER OF FARMS, FARM ACREAGE, AND SPECIFIED FARM VALUES, BY COUNTIES AND MINOR CIVIL DIVISIONS: 1930-Continued

			477) - 1999 - 1999 - 1997 - 19	م.ر الاست: المتحدة							SPECIFIE	D FARM VAL	UES. APRIL 1	1090
Re-hall in the access of the first state of the second second second second second second second second second	1	AII.	LAND IN I	'ARMS, A	PRIL 1, 19	20, CLASSIF	IED ACCOR	DING TO U	3E IN 1929		JI EUITID			, 1990
County and minor civil Division	Num- ber of farms April	All land		rop land			asture lan		Wood- land not used for	All other Iand in	Farm land and buildings	All farm buildings	Farmers' dwellings	Farm imple- ments and ma-
	1, 1930	in farms	Crops har- vested	Crop failuro	Idie or fallow	Plow- able	Wood- land	All other	pasture	farms		(dollars)	(dollars)	chinery
		(acres)	(acres)	(GETB 8)	(acres)	(acres)	(acres)	(acres)	(acres)	(acres)	(dollars) 13, 360, 386	2, 724, 078	1, 589, 576	(dollars)
Otero County	1, 298	467, 846	73, 685	4, 235	6, 046	19,081	7, 591	342, 864 39, 165	516 132	20,848	288, 168	45, 490	27, 605	961, 300
Prec. 1, Highbee Prec. 2, Timpas Prec. 3, Hawley Prec. 5, West Holbrook Prec. 7, North La Junta Prec. 12. Prec. 14, West La Junta Prec. 15. Prec. 17, Newdale	41 70 73 116 120 11	47, 170 97, 177 23, 043 9, 987 25, 580 8, 103 5, 438 18, 268 32, 969 5, 211	1,877 $1,785$ $5,505$ $4,573$ $9,263$ $4,117$ 514 $2,872$ $8,210$ $4,021$	108 110 311 803 595 100 34 15 443 89	143 545 380 256 110 477 49 318 782 741	298 82 90 218 1, 101 464 43 2, 550 652 31	4, 741 640 56 	93, 442 15, 254 3, 353 13, 419 1, 710 4, 805 12, 404 21, 126 100	 1 	573 1,503 738 1,062 1,182 53 79 1,593 229	415, 930 827, 990 507, 390 833, 808 984, 840 139, 160 281, 930 1, 151, 190 973, 600	$\begin{array}{r} 47,475\\ 143,450\\ 152,715\\ 221,475\\ 227,880\\ 33,800\\ 41,850\\ 219,000\\ 162,350\end{array}$	26,950 89,000 85,250 137,025 160,400 24,600 26,400 121,481 71,200	15, 950 27, 435 71, 685 60, 528 99, 540 86, 180 7, 450 25, 680 82, 155 55, 440
Prec. 14, Newdale Prec. 17, Newdale Prec. 18, South of Rocky Ford Prec. 20, Prec. 21, Prec. 22, Prec. 23, La Fayette. Prec. 23, La Fayette. Prec. 24, Vroman. Prec. 25, East Fowler. Prec. 27,	36	5, 426 139 2, 876 2, 930 365 6, 677 11, 624 32, 073 25, 370 9, 556	2, 645 118 1, 108 1, 782 4, 683 5, 689 4, 475 4, 895 3, 222	180 2 59 109 14 182 270 2714 347 36	613 80 3 219 153 518 199 182	233 1 93 639 2 426 1,236 1,236 1,125 1,566	435 100 351 170 170	1, 017 2 755 275 243 4, 726 23, 624 18, 285 4, 044		461 16 762 122 51 484 610 1,645 644 236 238	762, 200 84, 465 296, 510 516, 750 142, 120 925, 850 1, 057, 195 1, 036, 410 892, 475 714, 900	$\begin{array}{c} 216, 945\\ 25, 268\\ 77, 225\\ 105, 376\\ 49, 725\\ 183, 375\\ 202, 815\\ 206, 150\\ 114, 970\\ 174, 400\\ 42, 000\\ \end{array}$	133, 500 14, 950 50, 450 31, 275 34, 700 107, 575 104, 150 144, 015 63, 025 98, 900 20, 900	58, 720 10, 000 15, 555 30, 500 14, 002 42, 537 87, 835 48, 791 62, 320 34, 900 9, 250
Prec. 28 Prec. 30, Bloom Prec. 31 All other maner civil div.(5) ¹ .	1 ii	1, 134 56, 910 33, 842 5, 908	730 450 553 482	21 25 168	35 241	53 892 180	150 600	98 55, 465 24, 336 5, 216		82 335 7, 652 30	190, 500 213, 300 92, 205 32, 000	42,000 14,850 10,600 4,895	20, 900 8, 000 5, 150 3, 075	9, 200 8, 515 2, 715 3, 620
Ouray County	. 178	100, 825	14, 401	78	1, 190	1, 709	11, 614	63, 854		7,780	1, 652, 268	311, 800	175, 450	151, 715
Prec. 4, Ridgway Prec. 5, Upper Dallas Prec. 6, Colona Allother miner civil div.(4) ²	- 30 - 44	39, 148 34, 834 20, 689 6, 254	6, 767 3, 638 2, 662 1, 334	40 8 25	807 61 232 20	723 243 548 195	6, 563 1, 728 2, 398 925	21, 705 27, 782 11, 056 3, 311	30	2, 358 1, 342 3, 755 275	723, 883 417, 100 346, 605 164, 680	135, 150 60, 900 71, 550 44, 200	75, 150 38, 200 35, 750 26, 350	58, 485 27, 900 40, 905 24, 425
Park County	. 394	535, 826	48, 577	1, 444	2, 906	19, 472	65, 123	393, 228	8, 741	6, 335	4, 018, 412	912, 815	375, 710	305, 954
Prec. 1, Bailey Prec. 2, Grant Prec. 2, Tarryall Prec. 4, Jefferson Prec. 5, Come Prec. 6, Bordenville Prec. 7, Lake George Prec. 8, West Four Mile. Prec. 10, Garo Prec. 11, Garo Prec. 12, Buffale Springa. Prec. 12, Buffale Springa. Prec. 14, Alama Prec. 14, Alama Prec. 15, Howbert Prec. 16, Long Meadow Prec. 17, Gkentivar	14 28 270 29 20 29 20 29 20 29 20 29 20 29 20 20 20 20 20 20 20 20 20 20 20 20 20	28, 857 2, 150 8, 280 27, 802 15, 280 24, 081 11, 647 40, 144 40, 652 38, 646 36, 577 4, 074 4, 076 4, 076 4, 076 4, 146 10, 223	$\begin{array}{c} 1,758\\ 312\\ 1,852\\ 10,476\\ 2,916\\ 1,532\\ 1,682\\ 1,682\\ 1,682\\ 1,598\\ 4,241\\ 4,240\\ 3,810\\ 5,060\\ 400\\ 2,474\\ 821\\ 494 \end{array}$	8 22 134 164 115 174 107 51 136 3 6 4 4 415	296 564 224 262 357 352 309 	248 33 472 554 20 1,905 900 9,245 410 9,245 80 1,112 290 2,473	24,406 851 3,050 1,967 7,320 4,380 6,721 7,192 2,140 1,529 	1, 949 644 2, 413 12, 839 11, 831 15, 288 2, 460 29, 820 38, 134 187, 734 35, 308 31, 534 31, 534 37, 704 1, 332 37, 704 418 6, 148	10 471 140 240 564 462 	$ \begin{array}{c c} 147 \\ 628 \\ 529 \\ 102 \\ 106 \\ 1,502 \\ 99 \\ 99 \\ \end{array} $	451,000 87,000 133,270 617,830 177,840 178,860 188,681 209,524 171,607 476,015 336,000 2223,168 286,105 36,260 287,280 136,260 33,332	53,750 43,295 51,075 43,160 39,625 90,775 60,300 44,400 47,400 10,700 57,750 50,960	21, 200 18, 800 4, 900 26, 440 24, 700	25, 604 4, 900 14, 775 42, 895 11, 550 23, 032 16, 165 25, 605 25, 100 21, 516 15, 545 1, 565 18, 227 11, 346 6, 175
Phillips County	. 768	- 390, 270	258, 617	15, 961	16, 313	46, 930	102	47, 790	328	9, 429	11, 796, 670	1, 851, 700	983, 007	1, 201, 783
Prec. 1, North Prec. 2, South Prec. 2, West Prec. 3, West Prec. 4, East Prec. 4, West Prec. 5, Prec. 6	- 80 - 79 - 128 - 128 - 70 - 69 - 80	50, 458 52, 660 39, 446 40, 501 64, 778 20, 468 25, 284 42, 420 45, 355	38, 128 22, 679 27, 699 25, 142 42, 695 23, 738 19, 276 27, 944 26, 216	1, 016 900 2, 094 3, 801 860 462 3, 300	119 1, 855 2, 083 3, 545 1, 085 1, 515	7, 445 4, 150 2, 642 4, 894 8, 210 2, 727 623 6, 873 9, 366	5 80 	5, 87 4, 18	1 1 D 96 7 50 1 72 0 6 110	781 2,274 378 680 780	1, 284, 950 2, 145, 425 1, 105, 540 978, 000 1, 158, 100	163, 250 204, 400 208, 950 312, 750 212, 200 143, 000 187, 420	79,000 115,310 106,287 176,760 113,900 89,950 87,500	196, 475 84, 995 136, 045 133, 413 176, 300 122, 750 92, 000 123, 230 136, 575
Pitkin County	180	69, 888	18, 526	181	781	1, 368	8, 704	85, 01	3 324	5, 101	1, 684, 76	\$ \$09,785	148, 277	135, 715
Prec. 1, Aspen. Prec. 2, Aspen. Prec. 15, Show Mass. Prec. 16, Emma. Prec. 17, Meredith. Prec. 29, Rock Creek.	12 80 20 08 20 15	16, 123 30, 977 4, 029 2, 341	141 2, 352 6, 377 1, 841 370 1, 444	128		150 268	1, 887 1, 295 5	. 81 1,78	8 7 236 0 95 2	757 2 1,087 2 1,512 59 1,685	720, 380 235, 00 66, 50	0 122,740 0 47,440 0 27,900	i 29,152	58,700 22,100 3,650
Prowers County 1		564, 644	167, 004	9, 63	20, 518	170, 104	1, 508	185, 38	6 27	6 10, 211	14, 871, 28	3 2, 179, 346	1, 150, 810	1, 208, 892
Proc. 2, Holly Proc. 3, Granacia Proc. 5, Carlton Proc. 6, Carlton Proc. 6, North Proc. 7, North Proc. 10, Albany Proc. 11, Hartman Proc. 12, Wobb Proc. 14, Holly Proc. 14, Lamar Proc. 14, Lamar Proc. 16, Northway. 4 Precinets: 8, 5		45, 194 86, 740 28, 133 28, 993 17, 497 69, 632 32, 229 70, 404 33, 380 1 11, 463 52, 656 1 54, 708		5 33 1 95 5 49 2 56 5 94 5 94 5 94 5 94 5 94 5 94 1 1, 59 7 1, 99 3 1, 43 9 71 1 2 8 23 1 73	$\begin{array}{c ccccccccccccccccccccccccccccccccccc$	4, 496 2, 830 23, 804 8, 206 36, 648 13, 090 310 23, 994		88,46 8,96 - 2,76 - 6,92 - 3,77 - 6,92 - 6,94 - 5,43 - 16,83	33 39 38 35 36 37 10 36 36 35 38 -	$ \begin{array}{cccccccccccccccccccccccccccccccccccc$	975,82 1,404,68 2,400,01 2,312,09 8 914,51 599,80 7 1,942,89 8 893,18 1,398,23 5 544,67 0 531,03	$\begin{array}{c ccccccccccccccccccccccccccccccccccc$) 44, 910) 77, 356) 77, 356) 218, 806) 218, 806) 160, 710 0 67, 806 0 33, 766 0 169, 614 5 51, 466 0 100, 200 0 65, 522 0 63, 022	$\begin{array}{c} 74,094\\96,654\\200,595\\208,080\\6,5226\\5,56,390\\121,882\\116,555\\6,89,680\\5,41,215\\5,52,100\end{array}$

² Precincts: 1 and 2; 2, Portland; and 7, Potosi.

³ No farms in precincts: 1, Lamar; 4, or 8.

NUMBER OF FARMS, FARM ACREAGE, AND SPECIFIED FARM VALUES, BY COUNTIES AND MINOR CIVIL DIVISIONS: 1930—Continued

	1	1	T. T. A. M.P. 47-	PADYO	- http://				•		1			
	Num-	LA.	1			1930, CLASS	IFIED ACCO	RDING TO U	ISE IN 192	9 ,	SPECIFII	ED FARM VA	LUES, APRII	1, 1930
COUNTY AND MINOR CIVIL DIVISION	ber of farms April 1, 1930	All land in farms	Crops har- vested	Crop land Crop failure	Idle or fallow	Plow- able	Wood- land	All other	Wood- landnot used for pasture	land in	Farm land and buildings	All farm buildings	Farmers' dwellings	Farm imple- ments and ma- chinery
		(acres)	(acres)	(acres)	(acres)	(acres)	(acres)	(acres)	(acres)	(acres)	(dollars)	(dollars)	(dollars)	(dollars)
Pueblo County		1, 245, 441	98, 746	16, 538	19, 991	49, 638	89, 357	999, 197	1, 634	20, 345	15, 323, 482	2, 682, 465	1, 575, 895	1, 122, 78
Precinct 1 Precinct 5 Precinct 9 Precinct 13 Precinct 14 Precinct 16	6 19 8 5 13	1,471 1,981 15,424 7 2,524	32 286 182 1 335	1 10 	40	δ 10 54 	400	1,400 1,254 14,475		33 421 673 6 7	19, 800 165, 200 85, 500 28, 000	7,900 76,500 12,250 9,400 22,500 28,200 117,975	6, 200 31, 550 7, 250 6, 800	1,05 29,40 4,64 17
		282 956 2, 546 9, 305 50, 820 45, 700 43, 143 185, 963 33, 452 75, 201	157 176 391 307 1, 695 5, 684 7, 795 3, 983 2 140	4 12 80 235 107 325 713 1,856 1,748	24 5 100 535 305 459 2, 695 1, 026	14 40 6, 296 114 1, 557 1, 331 2, 030	4,950 120 3,145 63 780	714 1, 966 1, 846 44, 998 42, 369 30, 815 170, 753 22, 263 70, 104	29	9 35 184 62 458 772 770 1,441 1,622	91, 400 83, 500 213, 300 1855, 145 71, 995 146, 250 302, 600 390, 435 1, 152, 167 388, 870	22, 500 28, 200 117, 975 35, 200 25, 450 13, 900 39, 550 77, 205 146, 960 95, 675	12, 500 19, 800 86, 300 15, 100 13, 750 9, 800 19, 250 82, 800 62, 180 49, 615	2, 86 9, 55 14, 04 17, 60 6, 89 8, 75 28, 11 30, 88 70, 16 20, 97
Precinct 34 Precinct 35. Precinct 101. Precinct 102. Precinct 103. Precinct 104. Precinct 105. Precinct 105. Precinct 107. Precinct 108. Precinct 108. Precinct 108. Precinct 110. Precinct 111. Precinct 112. Precinct 113. Precinct 114. Precinct 116.	83 73 74 46 145 231 14 77 37	17, 226 23, 603 159, 970 9, 880 18, 217 9, 035 167 124, 471 30, 702	$\begin{array}{c} 2, 140 \\ 7, 060 \\ 4, 243 \\ 10, 849 \\ 3, 110 \\ 6, 731 \\ 4, 713 \\ 114 \\ 1, 955 \\ 3, 291 \end{array}$	624 242 386 1, 643 315 220 193 7 98 1, 261	660 1,600 367 599 121 212 51 19 229 3,084	1, 373 1, 589 756 900 239 54 75 10 4, 567 1, 567	145 14, 340 15 	5, 774 2, 912 145, 778 5, 377 9, 396 3, 228 116, 588	4 194 55	300 816 595 201 524 1,604 760 17 712	446, 835 1, 404, 155 673, 610 1, 300, 100 470, 950 1, 660, 400 1, 555, 790 90, 200 1, 740, 500	69, 705 185, 705 157, 150 93, 250 94, 790 315, 350 392, 140 42, 600 185, 725	35, 935 114, 825 93, 875 53, 125 55, 400 227, 550 263, 900 23, 800 93, 520	19, 630 109, 630 47, 550 117, 223 34, 055 189, 040 74, 074 6, 930 41, 655
Precinct 117. Precinct 118. Precinct 119. Precinct 120. Precinct 121. Precinct 122. Precinct 122. All other minor civildiv.(32).		226 139, 505 87, 831 57, 333 12, 067 70, 303 15, 973 37	5, 251 5, 036 448 23, 802 1, 609 923 1, 510 11	1, 201 30 1, 192 180 2, 790 54 414 1, 570 1	a, 084 982 550 1, 565 675 660 1, 900 19	1, 160 24 3, 828 2, 483 11, 930 1, 086 1, 097 7, 011	2, 412 3 4, 114 560 5, 772 1, 560 623	19, 357 160 122, 261 84, 073 11, 685 2, 159 64, 797 2, 695	158 420 559 185 30	137 4 1,934 97 4,581 203 727 634 6	319, 387 50, 900 838, 790 263, 585 510, 031 249, 075 270, 652 66, 560 57, 800	52, 385 41, 150 88, 675 20, 150 53, 775 75, 400 63, 750 10, 700 25, 400	33, 550 30, 600 44, 225 15, 100 28, 345 50, 000 22, 175 7, 300 9, 775	28, 650 3, 460 53, 441 16, 948 85, 087 19, 215 16, 480 18, 410 1, 160
Rio Blanco County	433	836, 640	43, 891	932	5, 863	6, 467	4, 918	266, 548	1, 692	6, 529	5, 077, 685	879, 885	478, 075	398, 142
Prec. 1, Rangely Prec. 2, White River Prec. 3, Piceance Prec. 4, Meeker Prec. 6, Buford Prec. 6, Buford Prec. 7, Powell Park Prec. 9, West Meeker Prec. 10, Pyramid Prec. 12, Thornburg Prec. 12, Thornburg Prec. 14, Columbine, Prec. 15, Miller Creek	43 29 37 49 57 16 32 12 42 10 33 12 17 7 37	$\begin{array}{c} 20,443\\ 36,482\\ 33,698\\ 36,430\\ 52,717\\ 17,172\\ 19,478\\ 7,142\\ 20,783\\ 7,279\\ 19,733\\ 12,163\\ 17,222\\ 3,450\\ 32,448 \end{array}$	1,506 3,862 5,306 9,400 2,218 3,493 470 3,345 821 1,986 1,508 2,000 405 2,415	85 163 48 75 59 20 112 61 45 4 74 25 38 60 - 63	285 140 55 693 1, 349 588 40 742 103 552 107 318 691	167 801 506 599 230 690 983 14 440 520 932 195	50 763 1,945 474 121 342 714 50 349 349 110	$\begin{array}{c} 17, 336\\ 30, 644\\ 22, 207\\ 28, 928\\ 41, 548\\ 14, 292\\ 13, 216\\ 6, 227\\ 15, 151\\ 6, 292\\ 15, 203\\ 9, 922\\ 13, 727\\ 2, 576\\ 29, 279\\ \end{array}$	577 250 10 	437 109 3,651 295 665 204 168 45 623 81 207 44	398, 346 442, 315 569, 568 907, 294 341, 455 340, 7700 72, 785 298, 025 119, 000 217, 073 180, 875 196, 200 391, 269	$\begin{array}{c} 51, 765\\ 51, 700\\ 53, 950\\ 114, 550\\ 182, 215\\ 55, 750\\ 109, 620\\ 10, 225\\ 59, 800\\ 42, 300\\ 31, 315\\ 26, 990\\ 32, 430\\ 55, 875\\ \end{array}$	36, 255 31, 420 25, 930 53, 725 101, 995 22, 125 58, 885 5, 550 141, 375 24, 600 19, 640 19, 640 19, 640 2, 660 2, 660 2, 660	24, 282 24, 527 49, 335 65, 821 21, 362 38, 295 7, 280 43, 230 9, 725 13, 635 12, 300 16, 700 2, 600 22, 565
Rio Grande County Precinct 2	<u>730</u> 23	202,094	95, 974	1, 875	6, 539 27	17, 397 620	5, 148	<u>64, 945</u> 9, 102	861	8, 555	and the second s	2, 679, 978	1, 296, 290	1, 230, 645
Precinct 2 Precinct 3 Precinct 5 Precinct 6 Precinct 0 Precinct 10 Precinct 11 Precinct 11. Precinct 13. Precinct 14. All other minor civil div.(3) ¹ .	113 171 65 58 42 43 60 89 63 3	33, 868 44, 972 18, 991 16, 716 21, 540 6, 329 12, 963 16, 380 18, 513 27	1, 643 8, 968 36, 584 7, 521 7, 560 7, 593 2, 179 5, 641 10, 770 7, 212 3	395 215 112 634 120 107 86 183 23	383 1, 509 1, 143 817 911 113 534 705 397	4, 350 3, 499 1, 470 1, 362 1, 442 311 2, 255 1, 090 974 - 24	2, 123 167 608 14 817 1, 004 415	9, 102 16, 015 2, 142 6, 422 5, 080 10, 414 2, 507 2, 037 2, 360 8, 866	203 4 8 220 28 198	403 1,431 1,023 1,856 651 1,038 295 1,186 829 843	$\begin{array}{c} 213,350\\ 1,276,350\\ 6,262,300\\ 797,100\\ 1,478,993\\ 788,100\\ 411,550\\ 784,200\\ 1,505,750\\ 1,406,305\\ 10,000\\ \end{array}$	29, 550 213, 250 1, 078, 100 135, 650 282, 668 148, 500 86, 850 155, 800 254, 150 291, 655 3, 800	22, 300 101, 525 512, 300 68, 525 132, 920 85, 790 47, 300 71, 500 108, 150 143, 980 2, 000	18, 250 118, 770 509, 425 72, 670 129, 145 54, 816 31, 865 56, 370 125, 810 113, 325 200
Routt County Prec. 1, Steamboat Springs	928	527, 847 19, 507	80, 276 5, 151	1,799	9,814	13, 662 633	23, 171	383, 994 12, 461	3, 432	11, 769	8, 424, 669	1, 492, 640	749, 635	665, 166
Prec. 2, Yampa. Prec. 3, Toponas. Prec. 4, Hayden. Prec. 4, Hayden. Prec. 5, Morrison Creek Prec. 6, Williams Fork Prec. 7, Sidney Prec. 9, Columbine Prec. 9, Deep Creek Prec. 10, East Steamboat	82 49 140 30 44 75 4 26	29, 180 39, 393 99, 500 10, 954 36, 133 26, 335 1, 588 14, 251	6, 642 3, 962 15, 585 1, 854 4, 358 274 2, 554	698 130 79 35 26 10	647 736 2,475 156 72 892 78 482	299 658 1,827 660 80 788 125 35	995 1,618 90 1,812 1,175 5,854 610	16, 462 30, 061 78, 228 6, 167 29, 909 9, 758 434 10, 870	583 955 200 12	2, 854 1, 273 1, 216 70 539 649 55 800	705, 520 397, 670 1, 396, 000 125, 200 424, 000 876, 855 35, 305 284, 950	147, 550 103, 810 57, 150 253, 775 26, 650 55, 320 148, 650 13, 550 38, 200	87, 325 58, 225 28, 505 147, 710 13, 675 28, 425 82, 150 4, 325 16, 750	50, 425 72, 963 88, 720 90, 135 11, 810 34, 210 69, 045 11, 000 17, 575
Springs Prec. 11, Upper Snake Prec. 13, Bik Mountain	60 30 11 33 25 42 25 42 25 38 14 19 23 21	$\begin{array}{c} 12,083\\ 32,277\\ 4,399\\ 22,507\\ 8,601\\ 8,934\\ 18,939\\ 40,815\\ 16,155\\ 16,155\\ 10,345\\ 10,345\\ 5,460\\ \end{array}$	3,276 2,130 550 4,917 1,314 1,218 3,671 1,827 2,919 1,008 2,266 669	2 15 40 32 5 105 40 146 125 150 15	151 639 503 169 53 237 424 417 110 75 167	268 135 225 140 85 380 409 4,040 216 75 	200 8 1, 332 240 1, 143 100 7, 143 25 708 150	16, 225 5, 787 7, 170 7, 123 84, 294 8, 732 4, 685 7, 009 4, 459	100 504 1,068	375 183 26 442 71 8 251 165 1,949 65 235	387, 830 233, 894 48, 600 484, 490 113, 630 176, 000 352, 150 502, 340 283, 536 159, 900 219, 020 61, 080	97, 900 32, 160 8, 700 74, 250 25, 200 26, 750 59, 125 104, 950 51, 950 32, 300 43, 685 20, 025	58, 250 18, 500 4, 960 30, 025 10, 200 11, 350 24, 500 14, 950 28, 300 14, 150 20, 725 13, 400	24, 485 13, 815 3, 375 38, 530 8, 010 16, 180 22, 158 20, 900 30, 025 4, 370 33, 855 9, 055
¹ Prec. 23, Milner ¹ Prec. 24, Slater Creek ¹ Precincts: 1, 4, and 12,	21 28 18	41, 394 11, 258 11, 773	2, 572 2, 274 417	30 5	430 470 46	100 1,874	270	38, 158 6, 084 11, 208		134 254 97	256, 510 246, 100 53, 484	20, 025 83, 300 30, 700 7, 000	16, 440 15, 385 3, 410	17, 495 24, 415 2, 615

NUMBER OF FARMS, FARM ACREAGE, AND SPECIFIED FARM VALUES, BY COUNTIES AND MINOR CIVIL DIVISIONS: 1930-Continued

	91011210100	and an a second s	and the second											
		AL	L LAND IN	FARMS, I	PRIL 1, 1	930, CLA851	MED ACCO	RDING TO U	19E IN 192	9	SPECIFIE	D FARM VAI	UES, APRIL	1, 1930
COUNTY AND MINOR CIVIL	Num- ber of farms		C	rop land	1		Pasture la	nd	Wood- land not	All other	Farm land	All farm	Farmers'	Farm imple- ments
DIVISION	A pril 1, 1930	All land in farms	Crops har-	Crop failure	Idle or fallow	Plow- able	Wood- land	All other	used for pasture		buildings	buildings	dwellings	and ma-
		(GETES)	vested (acres)	(acres)	(acres)	(acres)	(acres)	(acres)	(acres)	(acres)	(dollars)	(dollars)	(dollars)	(dollars)
Saguache County	887	454, 726	100, 448	3, 499	5, 266	B, 365	18, 228	309, 466	1, 591	12, 868	8, 650, 968	1, 281, 525	694, 845	597, 750
Pres. 1. Villa Grove	17	17, 417	5, 534		140	220	1, 180	9,924 14,699	77	342 338	250, 210 368, 100	26, 750 69, 400	10, 300 39, 990	17, 120 35, 925
Prec. 2, Cotton Creek	30 47 64	20, 844 120, 471 26, 459	4, 266 8, 493 7, 010	20 12 224	611 328 1,060	880 704 2, 190	30 6, 235 1, 138	99,630	18	5, 069 673	883, 310 801, 810	69,400 69,200 167,260	30,850 90,410	22, 035
Prec. 4, Carnero Prec. 5, Lower Esguache Prec. 6, Sagnache	13	16, 648 20, 875	6, 215 6, 136	224 2, 200 501	75	745	699	8,120 12,566	10 35	103 153 583	325, 760 440, 908 119, 240	44, 800 47, 900 21, 200	24, 200 30, 050 10, 250	14,400 21,025
Prec. 7, Sargent Prec. 8, Upper Saguache	- 33	6, 940 16, 159 20, 856	2, 474 4, 823 5, 865		59	65 296 5	421 20 1, 095	8,303 9,768 22,505	300 920	952 1, 866	246, 535 379, 400	32,000 54,800	20, 500 23, 400	8, 770 18, 389 27, 705
Prec. 9, Cachetopa Prec. 11, Benanza Prec. 12, Alder	3	32, 856 840 6, 430	168 2, 015	4	276	246	320	672 2, 984		585 77	16,000 165,300 427,895	1, 100 22, 600 39, 115	375 9,650	900
Prec. 14, Russell Springs Prec. 16, Moffat	32 20 38	25, 472 19, 790	6. 881 2, 356 3, 162	329 45	225 365	203 430 593	*******	17, 747 16, 944 27, 373		60 824	171,400 369,800	18,550	18,455 10,700 47,125	21, 128 11, 775 40, 001
Prec. 17, Elkhorn Prec. 18, Veterau Prec. 21, Lawrence	27 21	32, 362 29, 370 12, 678	6, 381 4, 570	35	130 220	739 66	20 1, 470	21, 747 6, 272		318 80	529, 330 292, 220	68, 425 31, 875	30, 390 17, 500	33, 080 8, 667
Prec. 22, Center	124	49, 115	24, 094	119	1, 777	983		21,066	231	845	2, 863, 750	474, 600	280, 700	214, 620
San Juan County 1	704	141 000	12, 438	793	2, 913	e \$50	11	125, 985	3, 960	6, 748	1, 699, 841	333, 265	173, 355	1/1 400
San Miguel County ² Pres. 1, West Telluride	908 11	171, 070 5, 420	479	100	98	6, 522 436	11, 711 406	8, 786	151		69, 500	·	11 700	171, 480
Prec. 4, Ophir. Prec. 5, Wilson Mesa	5 12	962 4, 510	65 690	40	35 180 81	160 698	100 1, 225	475 1, 449	100 115 620	27 113 186	17,000 59,800 36,940	22, 800 7, 100 12, 850	3,750 4,620 7,650	1,000 7,815
Prec. 6, Placerville. Prec. 7, Leonard. Prec. 8, Neel	-792	3, 879 19, 703 22, 459	208 1, 490 1, 132	17 120 132	416	710 1, 350 1, 387	350 730 2, 592	1, 712 14, 167 16, 654	910	580 340	169.332	11, 600 30, 690 26, 550	14,150	6,400 22,050 14,300
Prec. 8, Noel Prec. 9, Specie Mesa. Prec. 10, Norwood	4 66	2, 680 59, 576	141 5, 027		45 851	100 1,193	2, 551	16, 654 2, 385 49, 179	839	9 350	188, 450 24, 240 712, 715 52, 644	6, 900 132, 850 7, 550	3,950 73,700	2, 300 53, 665
Pres. 11, Lone Cone Pres. 12, Dry Creek Basin Pres. 12, Cedar	23	7, 927 19, 688 9, 873	496 993 817	60 54 33	323 140	50 240 125	080 1, 352	6, 624 15, 601 8, 651	950	17 175 107	52,644 169,100 99,210	7, 550 30, 200 29, 550	4, 535 13, 600 12, 550	7, 840 17, 385 16, 325
Prec. 14, Egnar	39	14, 398	965	241	522	73	1, 725	8, 651 5, 302	775	4, 790	100, 910	14, 625	12, 550 7, 100	15, 405
Sedgwick County	1 1	807,410	147, 867	8, 801	20, 378	29, 614	430	93, 260		7, 560	10, 680, 721	1, 566, 515	758, 290	1, 188, 868
Precinct 1 Precinct 2. Precinct 3. Precinct 4. Precinct 5. Precinct 6. Precinct 7. Precinct 9.	52 19 92	30, 528 11, 212 37, 438	16, 616 2, 517 15, 441	222 207	2, 749 675 794	4, 328 4, 391 1, 715	30	6, 223 2, 291 18, 263		352 338 1, 018	1, 196, 100 448, 800	198, 650 69, 300	96, 150 28, 700	136, 685 34, 100
Precinct 4 Precinct 5	112 42	78, 905 18, 056	18, 296 9, 341	1, 842 94	510 1, 975	2, 609 768	40	53, 413 4, 846		2, 195 1, 032	1, 774, 745 2, 222, 859 780, 285	229, 605 301, 025 124, 200	$133,860 \\ 142,150 \\ 65,450$	145, 925 165, 579 79, 917
Presinct 7. Presinct 7.	101 94 48	51, 091 47, 210 32, 978	36, 466 28, 671 19, 019	1, 760 4, 241 435	6, 155 6, 954 566	4, 770 5, 347 5, 686	60 300	968 512 6, 744		912 1, 185 528	1, 790, 970 1, 670, 310	227, 000 247, 075	65, 450 94, 700 117, 730	250, 035 216, 887
Summit County		\$2, 231	8, 604	85	1, 290	1, 686	\$, 868	15, 891	705	662	796, 652 729, 900	169, 660 179, 050	74, 550 92, 300	109, 240 62, 66 0
Prec. 4, Dillan Prec. 5, Slate Creek	23 23	8, 305 10, 804	2,727 3,287		55	821 720	1, 868 1, 180	8, 463	505	166	231, 700	69, 750	33, 850	26, 720
Prec. 6, Lakeside All other minor civil div. (6).	12	11, 363 769	2, 525 65	25	1,080 155	445	1, 180 360 10	5, 481 6, 878 69	200	186 75 235	292, 050 197, 400 8, 750	69, 200 36, 100 4, 000	35, 300 22, 150 1, 000	23, 090 12, 350 500
Teller County	235	134, 949	11, 694	568	1, 477	4, 548	58, 117	50, 529	3, 008	4, 423	1, 377, 791	273, 930	153, 980	105, 696
Prec. 1, Woodland Park Prec. 2, Divide Prec. 3, Florizsant Prec. 4, High Park Four	49 49 56	23, 142 20, 187 38, 887	2, 549 2, 867 2, 200	153 79 49	220 300 205	1, 089 885 1, 031	7, 827 4, 345 22, 674	10, 520 10, 373 12, 584	535 1,074 189	749 264 2	251, 260 294, 370 378, 500	73, 000 51, 645 58, 900	46, 625 32, 630 34, 010	20, 360 29, 725 19, 080
Mile. Prec. 5, County Hospital.	41 22	34, 212 6, 451 874	1, 787 768	188	463 117	774 841	18, 033 8, 734	10, 640 1, 455	1, 260	61	325, 266 76, 450	81, 205	33, 385	28, 656 4, 575
Pres. 6 Pres. 7 Pres. 9, Cunningham	4 13	874 8, 988	75 258	66	45 94	128	558 496	191 4, 760		36 5 3, 146	76, 450 7, 505 37, 710	9, 450 500 3, 165	4, 785 50 1, 495	4, 575 350 6, 705
A@@#1100	4	1, 208	59	23	30	295	950			160	6, 730	1, 065	1, 050	1, 245
Washington County Pres. 1, Pinneo		1, 937, 648		188, 955		282, 273	8, 219	867, 509	4, 595	18, 018	15, 063, 272	2, 610, 896	1, 272, 591	1, 372, 716
Prec. 2, East Akron Prec. 2, Curtis	92 47	39, 880 53, 886 34, 909	4, 921 18, 595 11, 685	760 11,065 5,816	491 2, 743 4, 261	8, 804 6, 765 6, 548	10	29, 671 13, 090	35	233 1, 363	303, 180 794, 040 451, 700	33, 175 172, 500 87, 600	15, 390 97, 450	10, 030 51, 160
Proc. 4, Ashiand Proc. 5, Oria	66	66, 359 61, 646	16, 210 19, 798	5, 816 5, 950 14, 195	2, 118 2, 960	8,178	80	6, 253 32, 972 13, 920	25	346 826	596.604	108, 585	15, 390 97, 450 42, 500 48, 900 60, 800	48, 510 55, 025
Prec. 6, Hyde Prec. 7, Rock Creek Prec. 8, Platte	77 177 69	50, 213 91, 286 26, 759	16, 791 50, 558 7, 372	16, 142 16, 937 815	470 5, 624 72	6, 999 11, 692	194	8, 802 4, 114	5	1, 174 1, 104 2, 267	885, 855 895, 760 1, 836, 350	144, 900 113, 100 334, 720	60, 800 53, 000 171, 725 171, 150	90, 339 82, 150 207, 194
Pres 10 Abhett	85 69	56, 726 64, 830	16,047	4,677	1, 187 2, 781	2,063 21,109 24,998		15, 655 13, 097 17, 085		782 609	1,836,350 1,229,524 636,611	341, 950 106, 950	58,065	117,474
Pres. 11, Harrisburg. Pres. 12, Thurman Pres. 13, Cope	123 140 113	75, 688 88, 469 86, 359	28, 355 25, 554 23, 290	10, 173 12, 727 6, 024	5, 216 1, 140	26, 521 45, 154	50 810	4, 625 920	20 1,880	852 726 775	566, 310 1, 036, 191 701, 037	73, 035 165, 775	32, 525	58, 874 99, 175 77, 208
Prec. 14, Beaver Prec. 15, Gault	調	113, 578 94, 067	30, 907 19, 981	2, 766 4, 820	1, 819 2, 436 8, 784	847 39, 483 17, 611	1, 390 	51, 327 37, 236	1,125	927 850	898, 826 871, 980	137, 331 131, 165 97, 165	80, 485 72, 156 60, 100 49, 515	74, 134 74, 462
Pres. 16, West Akron. Pres. 17, Church. Pres. 18, Bussia Vista	90 30	87,962 66,980 23,110	19,426 22,185 6,135	5, 014 2, 771 1, 137	2, 966 2, 872	6, 135 25, 940		45, 972 22, 009 11, 647	185 1,280	1, 429 1, 132	651, 364 692, 455	121, 290 130, 750	45 575	53, 850 48, 435
Prec. 19, Union Center. Prec. 26, Platner	317 865	40, 543 44, 140	6, 435 17, 137	838 12,193	361 599 3, 308	1, 577 9, 784 7, 186	240 440	13, 218 22, 067	90	1, 544 352 380	874, 390 240, 010 284, 825	105, 600 25, 550 34, 950	61, 905 54, 770 12, 675 13, 355	90, 201 12, 321 12, 835
1 Data included with precin	et 3, Rer	mosa, of La	Pista Com	ny, to av	wid discl	osures. 11	180 No farms i	a, 829 Direcipate)	347	616, 260	146, 825	70, 550	63, 730

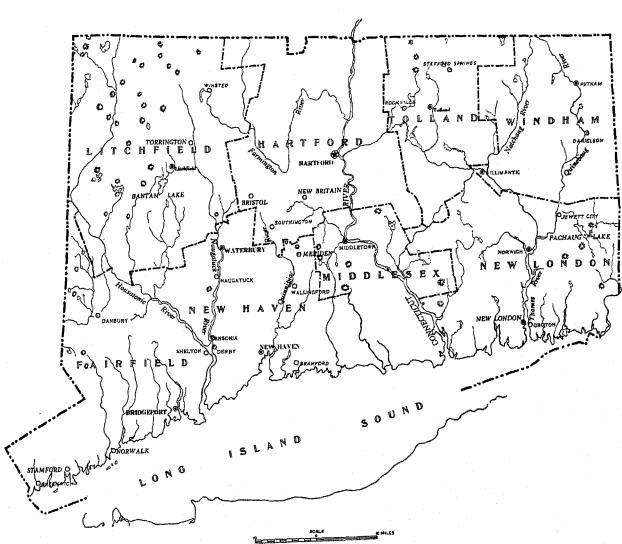
80

潮了

aveid disclosures. * No farms in precincts: 2, East Telluride; or 3, Smuggler. * No farms in precincts 8 or 10.

NUMBER OF FARMS, FARM ACREAGE, AND SPECIFIED FARM VALUES, BY COUNTIES AND MINOR CIVIL DIVISIONS: 1930—Continued

	1	11				TONS: 1				-				n olvii
	Num-	ALL	LAND IN	FARMS, A	APRIL 1, 1	1930, CLABEI	FIED ACCO	BDING TO 1	USE IN 1	929	SPECIF	IED PARM V	ALUES, APE	IL 1, 1930
COUNTY AND MINOR CIVI DIVISION	ber of			Crop lar	ld		Pasture la	nd	Wood-	All	•			Farm
	1, 1930	All land in farms	Crops har- vested	Crop failur		r Plow- able	Wood- land	All other	landno used fo pasture	t other r land in	Farm lan and building	All Iarn	i Farmen 5 dwelling	, imple-
Weld County	- 5.457	(acres) 1, 977, 783	(acres) 744, 533	(acres	•••• ••••		(acres)	(acres)	(acres)	(acres)	(dollars)	(dollars)	(dollars)	(dollars)
Prec. 1, Fort Lupton	- 152	17, 142 24, 922	9,623	- 49	120	2.214	6, 693	835, 708	1, 752	85, 470		8 12,846,09		5 6, 446, 66:
Prec. 1, Fort Lupton Prec. 2, St. Vrain Prec. 3, Milliken Prec. 4, Windsor Prec. 6, Evans Prec. 6, Plattsville Prec. 7, Frederick Prec. 8, Erle. Prec. 9, Pleasant Valley Prec. 12, Southwest Wind. Sor Prec. 13, West Eaton	- 110 - 154 - 92	19, 306 25, 820 6, 157 27, 589 11, 462 6, 448 11, 841 28, 059 15, 318 4, 762	14, 459 9, 452 18, 895 3, 989 11, 728 8, 206 4, 068 8, 412 15, 144 12, 493 2, 646	735 782 560 1, 599 861 221 883 2, 345 392	2, 235 3, 271 1, 211 255 110 1, 035 920 50 1, 027 195	835 277 266 203 2, 317 342 94 149 3, 935	75 701 168 40 	3, 752 3, 261 1, 885 2, 197 567 9, 736 323 781 770 2, 462 466	40 6 75 270 14 44	901 2,427 2,910 2,469 417 1,789 695 350 1,034 3,106 1,022	2, 314, 41(1, 359, 224 2, 784, 93(537, 92(1, 893, 37, 912, 20(576, 224 1, 873, 08(2, 028, 325 2, 064, 220	0 401,603 0 251,365 0 399,800 0 103,050 0 144,300 5 82,500 0 375,033 5 298,100 0 408,700	3 192, 40 2 147, 70 2 211, 05 3 52, 90 3 52, 90 4 50, 80, 10 5 50, 82, 00 5 50, 82, 00 5 50, 82, 00 5 50, 82, 00 5 50, 82, 00 5 50, 82, 00	D 179,098 D 116,318 D 218,655 D 50,822 D 98,752 D 98,753 D 63,925 5 50,283 D 119,910 D 156,440
Proc 15 Suppyreide	169	6, 832 30, 317 18, 050 8, 040	2, 646 5, 723 21, 972 14, 146 5, 406	355 244 225 177	2,043	37 440 305 638	398 20 2	277 107 2,030 322	50 1 20	447 606 3, 568 1, 148	3, 688, 300 2, 495, 300	246,000 653,900 379,650	108,800 260,600	80, 580 195, 725
Prec. 16, Gipson and Gree- ley city. Prec. 17, Avalo. Prec. 18, Crow Creek. Prec. 19, Barnsville. Prec. 20, Kuner. Prec. 21, Baton. Prec. 21, Beebe Draw. Prec. 23, Green City. Prec. 24, Beebe Draw. Prec. 25, Carr. Prec. 26, Winbourn. Prec. 26, Winbourn. Prec. 27, Hudson. Prec. 28, La Salle. Prec. 28, La Salle. Prec. 30, Roggen. Prec. 30, Roggen. Prec. 30, North Platteville. Prec. 30, Roggen. Prec. 32, South Erle. Prec. 35, Ault. Prec. 36, Ault. Prec. 36, Ault. Prec. 37, Northwest Fort Lupton.	57 59	$\begin{array}{c} 116, 408\\ 16, 608\\ 16, 577\\ 48, 749\\ 3, 737\\ 38, 106\\ 53, 168\\ 12, 643\\ 92, 620\\ 18, 542\\ 57, 316\\ 14, 250\\ 20, 441\\ 33, 919\\ 6, 858\\ 3, 729\\ 7, 251\\ 9, 367\\ 82, 206\\ 8, 836\\ 8, 836\\ 4, 163\\ \end{array}$	9, 664 10, 889 5, 477 8, 836 3, 110 9, 916 3, 451 9, 611 9, 611 9, 611 9, 611 9, 611 9, 611 9, 611 9, 611 9, 611 9, 612 9, 679 12, 268 8, 987 7, 605 8, 987 10, 179 14, 741 10, 206 8, 585 2, 126 2, 1	576 1,959 1,677 1,477 1,477 1,477 1,477 192 711 111 10 1,381 4,189 1,288 2,587 176 220 523 161 168 8222 1,964 72	50 168 544 508 1,519 250 1,202 2,125 351 5,226 910 1,683 5,226 910 1,683 431 1,874 4	5,401 346 2,880 133 30 8,268 75 142 15,311 124 17,813 146 105 24,419	15 160 433 195 40 10 588 100 588 7 21 25 89 119	122 57, 347 583		350 4166 1,785 856 911 383 478 1,089 1,228 1,489 1,627 1,641 239 1,225 208 719 639 1,933 1,658	$\begin{matrix} 1, 388, 270\\ 312, 256\\ 1, 910, 010\\ 627, 117\\ 1, 174, 260\\ 695, 600\\ 1, 454, 033\\ 548, 220\\ 1, 785, 396\\ 2, 557, 560\\ 1, 390, 728\\ 2, 557, 560\\ 1, 390, 728\\ 507, 880\\ 476, 630\\ 702, 040\\ 1, 367, 600\\ 1, 052, 200\\ 663, 545\\ 615, 500\\ \end{matrix}$	111, 425 226, 750 114, 200 191, 600 191, 600 85, 250 262, 334 126, 894 4285, 790 462, 850 462, 850 462, 850 462, 850 71, 050 73, 130 174, 875 261, 450 206, 725 96, 010	24,410 198,100 64,190 105,525,50,700 99,885 44,600 156,050 36,475 165,600 169,835 58,600 84,150 17,100 117,850 149,600 102,250 54,850	43, 840 132, 234 54, 242 95, 620 97, 795 25, 770 181, 830 48, 038 148, 075 242, 095 84, 105 98, 065 84, 105 98, 065 31, 640 19, 826 122, 410 115, 030 56, 279
Prec. 37, Northwest Fort Lupton. Prec. 38, South Windsor. Prec. 38, East E vans Prec. 40, Hazolton. Prec. 41, Columbine. Prec. 42, Bifgesdale. Prec. 43, Raymer. Prec. 44, Briggsdale. Prec. 44, Briggsdale. Prec. 46, East Ault. Prec. 47, Severance. Prec. 46, Nunn. Prec. 47, Severance. Prec. 48, Johnstown. Prec. 49, Vurcell. Prec. 50, Pierce. Prec. 51, Osgood. Prec. 52, Horeford. Prec. 56, Stoneham. Prec. 57, Galeton. Prec. 68, Kiowa. Prec. 69, Kiowa. Prec. 69, Kiowa. Prec. 61, Posston. Prec. 61, Posston. Prec. 64, Northeast Fort Lupton.	89 122	4, 163 4, 655 17, 937 3, 785 14, 125 74, 049 43, 429 10, 816 48, 121 16, 768 16, 700 68, 218 22, 222 50, 950 34, 853 78, 700 65, 701 650, 504 15, 887 65, 701 653, 781 27, 620 16, 942 81, 912 11, 507	$\begin{array}{c} 1, 952\\ 2, 543\\ 10, 980\\ 2, 530\\ 9, 418\\ 25, 888\\ 15, 6901\\ 16, 156\\ 6901\\ 12, 130\\ 11, 582\\ 23, 706\\ 13, 660\\ 14, 582\\ 27, 280\\ 16, 488\\ 17, 466\\ 22, 280\\ 16, 488\\ 17, 466\\ 22, 280\\ 16, 488\\ 17, 466\\ 22, 280\\ 16, 488\\ 17, 466\\ 22, 280\\ 16, 502\\ 13, 501\\ 13, 501\\ 13, 501\\ 11, 542\\ 5, 021\\ \end{array}$	$\begin{array}{c} 17\\ 408\\ 385\\ 2233\\ 1,885\\ 6,704\\ 1,467\\ 8,931\\ 467\\ 8,931\\ 467\\ 8,931\\ 467\\ 8,931\\ 467\\ 8,931\\ 467\\ 8,344\\ 1,181\\ 2,106\\ 1,056\\ 8,879\\ 2,856\\ 2,856\\ 2,856\\ 2,856\\ 2,856\\ 2,856\\ 417\\ 40\\ 2,340\\ 566\\ \end{array}$	700 1822, 772 3922 327 3, 267 2, 073 38 10, 974 515 6, 107 2, 605 932 935 2, 104 2, 015 1, 439 1, 935 2, 104 4, 324 4, 324 4, 324 5, 720 5, 780 305	140 813 116 109 6,200 15,382 2,885 7,980 2,2835 2,2835 2,2835 1,274 2,261 425 2,283 1,274 2,451 - 2,803 - 2,803 - 2,803 - 2,904 9,745 2,612 - 2,612 - 2,612 - 2,613 - 2,613 - 2,613 - 2,613 - 2,613 - 2,614 - 2,614 - 2,612 - 2,612 - 2,613 - 2,734 - 2,744 - 2,612 - 2,612 - 2,613 - 2,745 - 2,744 - 2,744 - 2,612 - 2,612 - 2,613 - 2,745 - 2,744 - 2,612 - 2,745 - 2,744 - 2,612 - 2,744 - 2,612 - 2,612 - 2,745 - 2,744 - 2,612 - 2,612 - 2,745 - 2,612 - 2,612 - 2,745 - 2,612 - 2,745 - 2,612 - 2,745 - 2,612 - 2,612 - 2,745 - 2,612 - 2,745 - 2,612 - 2,745 - 2,612 - 2,745 - 2,612 - 2,745 - 2,612 - 2,745 - 2,612 - 2,745 - 2,745 - 2,612 - 2,745 - 2,612 - 2,745 - 2,612 - 2,745 - 2,2745 - 2,275 - 2,275 - 2,275 - - - - - - - - - - - - -	72 67 20 47 302 1 1 115 210 1,210 805 7	685 724 1, 767 337 29, 149 7, 810 1, 010 1, 010 1, 010 1, 034 11, 951 1, 233 9, 550 4, 343 2, 4, 343 2, 4, 431 15, 191	4 4 4 40 70 20 9	1, 058 733 586 1, 196 1, 777 2, 509 1, 829 7, 829 1, 829 2, 509 1, 829 2, 509 2, 509 2	615,500 373,250 562,920 1,337,300 224,125 1,64,800 934,695 631,125 1,955,500 720,000 2,008,828 2,376,530 1,469,140 528,570 956,850 528,570 956,850 1,207,800 3,078,925 895,286 955,28	105, 550 83, 000 127, 630 200, 400 40, 925 291, 650 116, 900 116, 900 176, 050 87, 275 233, 604 279, 800 290, 550 75, 250 75, 255 111, 050 75, 250 141, 170 75, 200 280, 400 427, 100 133, 310 75, 480 79, 350 13, 830 74, 430 126, 850	54, 875 12, 050 12, 050 98, 950 68, 510 68, 510 68, 510 68, 510 161, 950 161, 650 163, 412 78, 210 78, 210 78, 210 78, 210 78, 210 78, 210 78, 210 78, 210 72, 685 40, 850 142, 850 142, 850 142, 850 142, 850 143, 5627 6, 300 40, 700 70, 550	87,905 28,150 49,210 123,765 92,675 76,870 101,015 123,414 180,650 75,270 76,427 69,480 104,735 101,735 860,410 105,427 69,480 101,735 860,427 69,480 101,735 860,427 69,480 101,745 100,785 65,455 8,900 65,200 50,548
rec. 1. Laird	2, 113 1 123	76, 313			89, 676	127, 747	2, 952		8, 562	25, 700	22, 240, 082	8, 761, 189	1, 814, 475	2, 025, 958
rec. 2, Wray	111 165 59 147 89 112 159 105 170 121 88 85 102 124 70 78 86 78 43 118	70, 313 31, 102 89, 940 42, 172 85, 477 36, 202 102, 439 85, 854 64, 747 141, 131 57, 794 46, 273 62, 306 81, 675 64, 067 38, 115 64, 832 16, 962 50, 328 36, 101 65, 194	15, 590 20, 944 41, 802 29, 661 49, 320 29, 037 14, 766 9, 691 28, 434 36, 628 18, 220 11, 018 3, 276 14, 378 5, 352	1,020 101 375 1,615 29,676 137 1,400 1,736 1,221 4,709 3,838 1,075 94 4,306 6,760 1,229 631 604 404 3,678	$\begin{array}{c} 2,328\\ 1,700\\ 60\\ 1,249\\ 4,933\\ 1,760\\ 1,760\\ 1,760\\ 1,760\\ 1,760\\ 1,183\\ 1,652\\ 3,652\\ 3,659\\ 1,105\\ 1,105\\ 1,105\\ 1,223\\ 1,948\\ 1,076$	11, 244 22, 631 4, 040 2, 826 1, 002 10, 939 4, 428 140 4, 162 	65 1,030 10 70 345	2,970 12,851 43,892 10,554 37,787 14,590	2 385 10 55 15 15 10 395 1, 132 5 190 5, 655 443 265 	980 399 1, 510 328 807 515 886 865 785 252 1, 082 252 1, 082 860 451 1, 175 767 809 615 1, 150	$\begin{array}{c} 1, 298, 600\\ 751, 640\\ 751, 640\\ 1, 956, 400\\ 818, 825\\ 843, 810\\ 1, 862, 520\\ 1, 489, 005\\ 2, 702, 007\\ 863, 700\\ 782, 950\\ 488, 475\\ 1, 307, 085\\ 1, 917, 150\\ 775, 285\\ 0, 230\\ 198, 530\\ 449, 405\\ 212, 545\\ 980, 670\\ \end{array}$	$\begin{array}{c} 222,700\\ 165,830\\ 152,300\\ 112,000\\ 376,975\\ 192,345\\ 176,730\\ 280,540\\ 189,900\\ 425,640\\ 168,820\\ 117,270\\ 1149,393\\ 326,501\\ 149,950\\ 143,950\\ 143,950\\ 143,950\\ 152,900\\ 72,850\\ 32,920\\ 181,275\\ \end{array}$	$\begin{array}{c} 110,200\\ 92,350\\ 86,650\\ 59,000\\ 138,150\\ 120,010\\ 70,725\\ 138,380\\ 99,695\\ 138,415\\ 76,360\\ 60,840\\ 84,275\\ 71,650\\ 162,400\\ 75,150\\ 62,976\\ 26,450\\ 36,950\\ 16,275\\ 83,776\end{array}$	114, 118 126, 225 37, 325 69, 345 237, 665 237, 665 103, 680 92, 940 31, 893 139, 110 256, 870 71, 495 60, 015 31, 975 103, 560 192, 272 75, 680 50, 420 112, 495 11, 495



CONNECTICUT

Counties, Principal Cities, Rivers, and Mountains

AGRICULTURE-CONNECTICUT

NUMBER OF FARMS, FARM ACREAGE, AND SPECIFIED FARM VALUES, BY COUNTIES AND MINOR CIVIL DIVISIONS: 1930

n energia e con prize carrente recordar sub											[
n farfaran di kura di bir tang kanang kapangan yang		ATL LA	ND IN FA	rms, ap	RIL 1, 19	90, CLASS	IFIED ACC	ORDING T	O USE IN	1929	SPECIFIE	D FARM VAL	UES, APRIL 1	, 1930
COUNTY AND MINOR CIVIL DIVISION	Num- ber of farms A pril	All land		rop lan	đ		'asture la	1	Wood- land not used for	All other land in	Farm land and buildings	All farm buildings	Farmers' dwellings	Farm imple- ments
	1, 1930	in farms	Crops har- vested	Crop failure	Idle or fallow	Plow- able	Wood- land	All other	pasture	farms		(dollars)	(dollars)	and ma- chinery
		(ecres)	(acres)	(acres)	(acres)	(acres)	(acres)	(acres)	(acres)	(acres)	(dollars) 227, 412, 905	(112, 673, 553	(dollars) 63, 765, 093	(dollars)
THE STATE	17, 195	1, 502, 979	372, 147	11, 542	46, 899	127, 843	291, 405	231, 901	308,000	112, 042	221, 412, 000			12, 370, 693
Fairfield County	9, 081	142, 404	40, 954	977	6, 659	14, 468	11, 165	28, 103	26, 440 1, 337	13, 638 542	67, 300, 504	26, 828, 239 593, 800	16, 122, 227 344, 000	1, 628, 518
Bethel town. Bridgepert town. Danbury town. Danbury town. Daries town. Easthol town. Fairfield town. Greenwich town. New Cansan town. Startion town. Startion town. Startion town. Trimbul town.	20 142 181 133 141 78 35 499 199 28 65 177 167 57 57 32 57 34	5,860 970 97,224 14,636 5,816 5,816 5,816 6,664 16,964 15,784 15,784 15,784 1,730 6,218 6,924 1,730 6,218 1,009 6,525 2,494 1,009 6,525 3,351	$\begin{array}{c} 1,584\\ 249\\ 3,056\\ 4,270\\ 306\\ 1,938\\ 1,938\\ 1,938\\ 1,922\\ 1,231\\ 2,920\\ 1,223\\ 1,653\\ 4,766\\ 443\\ 1,653\\ 4,133\\ 1,646\\ 1,975\\ 428\\ 1,946\\ 1,975\\ 628\\ 1,610\\ 707\\ \end{array}$	53 7 9 37 5 91 26 2 14 260 16 17 17 17 5 116 37 66 40 97 40	162 222 112 1,139 41 340 317 9905 488 175 189 107 147 944 345 85 284 116 402 138	810 329 708 930 74 1,608 1,037 1,356 263 439 401 666 412 564 1,269 988 484 183 205 869	$\begin{array}{c} 362\\ 11\\ 11\\ 534\\ 679\\ 21i\\ 954\\ 1333\\ 146\\ 1,961\\ 1,961\\ 1,961\\ 1,978\\ 178\\ 645\\ 2952\\ 1,273\\ 374\\ 933\\ 552\\ 911\\ 921\\ 911\\ 429\end{array}$	1,010 7,78 85 683 983 223 3,729 1,76 1,890 5,296 5,296 1,482 1,15 1,240 2,437 288 89 1,121 182	14 1, 389 3, 130 149 980 743 1, 354 1, 645 900 1, 470 90 1, 464 900 1, 470 835 1, 231 385 319 981 981	$\begin{array}{c} 131\\ 778\\ 1, 473\\ 108\\ 707\\ 255\\ 1, 958\\ 304\\ 355\\ 82\\ 1, 427\\ 237\\ 438\\ 1, 034\\ 1, 174\\ 231\\ 768\\ 160\\ 234\\ 506\\ \end{array}$	783,000 1,777,750 2,600,805 1,625,300 3,679,975 25,972,330 1,330,100 2,334,012 776,495 2,487,050 1,202,300 1,807,350 6,583,454 1,042,400 615,547 1,231,900 615,547 1,231,900	$\begin{array}{c} 221, 196\\ 1, 059, 050\\ 1, 464, 210\\ 838, 665\\ 738, 500\\ 1, 530, 800\\ 6, 819, 000\\ 6, 819, 000\\ 6, 819, 000\\ 624, 000\\ 747, 410\\ 358, 250\\ 1, 550, 700\\ 603, 050\\ 787, 700\\ 39, 028, 600\\ 603, 050\\ 787, 700\\ 30, 028, 000\\ 6128, 300\\ 301, 777\\ 201, 200\\ 301, 777\\ 201, 200\\ 304, 44\\ 441\\ 523, 300\\ 844, 441\\ 523, 300\\ 844, 441\\ 528, 300\\ 840, 840\\ 840, $	52,800 775,100 844,000 234,600 482,000 840,500 4,176,850 340,200 101,900 967,100 234,220 473,500 2,939,000 215,852 170,800 151,944 527,961 370,700	$\begin{array}{c} 37,705\\ 25,100\\ 79,608\\ 135,259\\ 144,415\\ 51,616\\ 86,015\\ 327,882\\ 22,040\\ 72,060\\ 39,125\\ 140,405\\ 144,000\\ 76,880\\ 61,670\\ 78,905\\ 28,273\\ 117,075\\ 23,562\\ 46,510\\ \end{array}$
Westport town.	54	1, 987 4, 003	908 1, 292	28 1	184 227	282 109	70 184	141 860	119 799	255 471	2, 923, 496 1, 863, 400	1, 173, 101 933, 700	477, 450 502, 800	58, 865 48, 150
Hartford County	8, 748	249, 615	78, 513	5, 565	7, 558	21, 489	87, 769	28, 914	49, 411	20, 421	54, 957, 282	28, 767, 340	14, 102, 620	3, 274, 740
A von tawn. Berin town. Bioosnield town. Durington town. Canton town. Canton town. Canton town. East Granby town. East Hartford town. East Windsor town. East Windsor town. East Windsor town. Granby town. Hartford town. Hartford town. Manchester town. Manchester town. Manchester town. Manchester town. Manchester town. New Britain town. New Britain town. New Britain town. New Britain town. New Britain town. Simisdury town. Southington town. Southington town. South Windsor town. West Hartford town. Windsor Locks town.	177 183 76 75 146 85 154 154 184 184 184 184 184 184 184 184 184 18	$\begin{array}{c} 6, 683\\ 8, 604\\ 8, 242\\ 5, 290\\ 7, 143\\ 11, 246\\ 4, 5, 174\\ 11, 139\\ 16, 239\\ 28, 595\\ 12, 376\\ 220\\ 12, 472\\ 5, 469\\ 12, 472\\ 5, 469\\ 12, 472\\ 1, 1, 64\\ 1, 310\\ 4, 963\\ 13, 452\\ 13, 452\\ 12, 293\\ 14, 424\\ 2, 723\\ 9, 657\\ 1, 786\\ \end{array}$	$\begin{array}{c} 1,726\\ 3,242\\ 3,336\\ 1,225\\ 2,447\\ 3,196\\ 4,945\\ 2,221\\ 4,945\\ 2,221\\ 4,945\\ 2,221\\ 4,945\\ 2,221\\ 4,945\\ 3,209\\ 1299\\ 2,038\\ 1,265\\ 1,311\\ 2,666\\ 2,858\\ 1,265\\ 1,267\\ 1,968\\ 2,858\\ 1,265\\ 1,267\\ 2,726\\ 1,266\\ 2,858\\ 1,265\\ 2,726\\ 1,267\\ 1,968\\ 2,858\\ 1,265\\ 2,726\\ 1,267\\ 1,968\\ 2,858\\ 1,265\\ 1,267\\ 1,968\\ 2,858\\ 1,265\\ 1,267\\ 1,968\\ 2,858\\ 1,265\\ 1,267\\ 1,968\\ 2,858\\ 1,265\\ 1,267\\ 1,968\\ 1,265\\ 1,267\\ 1,968\\ 1,265\\ 1,267\\ 1,968\\ 1,265\\ 1,267\\ 1,968\\ 1,265\\ 1,267\\ 1,968\\ 1,265\\ 1,267\\ 1,968\\ 1,265\\ 1,267\\ 1,968\\ 1,265\\ 1,267\\ 1,968\\ 1,265\\ 1,267\\ 1,968\\ 1,265\\ 1,267\\ 1,968\\ 1,265\\ 1,2$	54 172 5 5 6 9 13 6 9 13 6 9 119 26 119 26 12 300 134 1 6 24 71 108 109 2,908 39 45 10	$\begin{array}{c} 72\\ 352\\ 162\\ 251\\ 103\\ 866\\ 156\\ 405\\ 3223\\ 172\\ 652\\ 253\\ 253\\ 253\\ 326\\ 33\\ 36\\ 79\\ 31\\ 7\\ 458\\ 458\\ 458\\ 445\\ 666\\ 658\\ 444 \end{array}$	555 918 996 128 237 237 237 1, 176 1, 176 559 333 705 559 333 705 784 261 714 94 94 924 1, 188 764 1, 188 405 764 1, 188 445 3, 188 457 447 737 73 120	$\begin{array}{c} 990\\ 1, 160\\ 832\\ 856\\ 1, 673\\ 5, 266\\ 1111\\ 433\\ 979\\ 1, 057\\ 2, 011\\ 8, 327\\ 6, 252\\ 6, 252\\ 6, 252\\ 1, 343\\ 2, 374\\ 743\\ 216\\ 1, 343\\ 2, 374\\ 743\\ 210\\ 151\\ 151\\ 650\\ 12\end{array}$	$\begin{matrix} 1,350\\ 1,239\\ 1,482\\ 990\\ 990\\ 990\\ 990\\ 1,311\\ 2,127\\ 250\\ 1,700\\ 1,311\\ 3,11\\ 2,127\\ 250\\ 1,729\\ 1,729\\ 1,729\\ 1,729\\ 1,317\\ 544\\ 060\\ 400\\ 453\\ 202\\ 1,822\\ 1,550\\ 1,602\\ 1,823\\ 2,253\\ 7,560\\ 345\\ 6877\\ 25\end{matrix}$	$\begin{array}{c} 1,583\\ 1,509\\ 9058\\ 1,044\\ 2,753\\ 1,776\\ 1,721\\ 6,382\\ 1,446\\ 4,524\\ 4,524\\ 4,288\\ 1,446\\ 4,524\\ 4,228\\ 2,849\\ 8455\\ 1,286\\ 845\\ 1,286\\ 845\\ 1,286\\ 209\\ 2,748\\ 2,544\\ 1,288\\ 2,540\\ 1,286\\ 209\\ 2,748\\ 2,748\\ 2,540\\ 2,160$	$\begin{array}{c} 353\\ 423\\ 423\\ 338\\ 289\\ 605\\ 575\\ 575\\ 629\\ 1, 407\\ 1, 055\\ 1, 407\\ 1, 055\\ 1, 730\\ 2, 245\\ 466\\ 885\\ 204\\ 4466\\ 885\\ 204\\ 1, 770\\ 428\\ 1, 474\\ 1, 552\\ 1, 474\\ 1, 558\\ 1, 520\\ 307\\ 307\\ \end{array}$	$\begin{array}{c} 836, 230\\ 2, 057, 102\\ 3, 668, 126\\ 1, 054, 655\\ 538, 755\\ 1, 093, 450\\ 1, 497, 199\\ 3, 243, 331\\ 2, 990, 515\\ 3, 243, 331\\ 2, 990, 515\\ 3, 247, 981\\ 1, 349, 088\\ 3, 292, 430\\ 1, 476, 500\\ 743, 500\\ 743, 500\\ 777, 140\\ 2, 061, 525\\ 437, 900\\ 776, 240\\ 955, 598\\ 514, 411\\ 955, 200\\ 2, 278, 285\\ 2, 555, 835\\ 2, 555, 835\\ 2, 555, 835\\ 4, 442, 043\\ 4, 972, 440\\ 9830, 680\\ 9832, 905\\ 3, 517, 294\\ 4603, 924\\ \end{array}$	$\begin{array}{c} 430, 875\\ 1, 130, 531\\ 1, 259, 576\\ 582, 250\\ 283, 100\\ 686, 900\\ 920, 303\\ 1, 663, 090\\ 1, 880, 150\\ 1, 613, 812\\ 654, 100\\ 1, 870, 475\\ 748, 076\\ 289, 000\\ 354, 575\\ 1, 077, 445\\ 271, 200\\ 187, 500\\ 889, 650\\ 287, 700\\ 1, 211, 077\\ 1, 445, 285\\ 2, 271, 073\\ 3, 296, 112\\ 851, 600\\ 444, 531\\ 1, 866, 915\\ 341, 490\\ \end{array}$	$\begin{array}{c} 176, 595\\ 724, 935\\ 637, 700\\ 342, 300\\ 175, 050\\ 429, 550\\ 279, 850\\ 720, 325\\ 738, 100\\ 1, 05, 180\\ 427, 900\\ 162, 000\\ 120, 225\\ 5601, 700\\ 103, 300\\ 120, 400\\ 221, 450\\ 182, 700\\ 224, 4800\\ 472, 900\\ 850, 800\\ 008, 450\\ 1, 367, 800\\ 008, 450\\ 137, 200\\ 284, 670\\ 008, 450\\ 1, 367, 800\\ 008, 1, 360\\$	$\begin{array}{c} 50,275\\ 167,100\\ 161,106\\ 80,188\\ 37,968\\ 68,282\\ 115,167\\ 225,000\\ 225,000\\ 226,000\\ 75,922\\ 117,1639\\ 121,103\\ 80,250\\ 124,475\\ 124,475\\ 31,470\\ 31,4$
Litchfield County	-	279, 582	71, 941	1, 057	7, 544	30, 014	41, 951	51, 266	59, 531	16, 878	25, 887, 540	13, 858, 425	8, 321, 443	1, 778, 815
Barkhamated town. Bethlehem town. Bridgewster town. Canaan tewn. Calebrook town. Corletows town. Corrawall tewn. Barwinkon town. Harwinkon town. Kent town. Morris town. New Hartford town. New Hartford town. New Milford town. New Milford town. New Milford town. New Milford town. New Milford town. New Milford town. Net Canaan town. Plymouth town. Sharon town. Sharon town. Thomsasten town. Wateriou town.	87 299 465 57 460 116 87 116 87 81 116 87 81 81 82 82 82 82 82 82 82 82 82 82 82 82 82 82 82 82 82 83 84 82 82 83 83 84 84 84 85 86 87 88 88 88 89 80 81 82 83 84	$\begin{array}{c} 10, 326\\ 10, 722\\ (, 018\\ 8, 479\\ 7, 662\\ 13, 048\\ 16, 765\\ 7, 679\\ 13, 068\\ 14, 765\\ 7, 679\\ 13, 061\\ 7, 267\\ 13, 061\\ 7, 267\\ 13, 670\\ 12, 267\\ 1, 470\\ 12, 328\\ 13, 288\\ 13, 288\\ 13, 905\\ 14, 805\\ 13, 905\\ 14, 805\\ 13, 905\\ 13, $	$\begin{array}{c} {\rm I,773}\\ {\rm 3,660}\\ {\rm I,811}\\ {\rm 1,877}\\ {\rm I,877}\\ {\rm 2,707}\\ {\rm 2,871}\\ {\rm 2,871}\\ {\rm 2,871}\\ {\rm 2,871}\\ {\rm 2,871}\\ {\rm 2,812}\\ {\rm 2$	101 41 6 92 95 95 95 95 95 168 168 168 168 114 210 200 21 220 56 221 200 21 220 26 168 168 168 168 168 168 168 16	207 107 495 365 322 287 3422 201 233 222 445 480 182 262 480 182 263 480 182 263 333 152 264 333 152 267 33 615	373 807 432 1, 163 360 360 1227 1, 104 2, 332 3, 960 1, 569 1, 763 1, 420 1, 339 2, 343 471 960 326 1, 481 1, 483 3, 467	$\begin{array}{c} 3, 447\\ 2, 695\\ 214\\ 466\\ 3, 466\\ 4, 572\\ 2, 234\\ 2, 607\\ 1, 775\\ 1, 575\\ 1, 575\\ 1, 575\\ 1, 575\\ 1, 575\\ 1, 575\\ 1, 389\\ 1, 996\\ 3, 127\\ 1, 396\\ 1, 994\\ 1, 100\\ 454\\ 2, 679\\ 764\\ 88\\ 88\\ 1, 367\\ 1, $	$\begin{matrix} 1, 318\\ 2, 094\\ 1, 759\\ 573\\ 344\\ 2, 639\\ 4, 383\\ 690\\ 1, 311\\ 3, 813\\ 3, 813\\ 3, 813\\ 3, 813\\ 3, 813\\ 2, 506\\ 4, 701\\ 6, 044\\ 1, 205\\ 6, 044\\ 1, 205\\ 6, 044\\ 1, 205\\ 1, 600\\ 223\\ 1, 14\\ 603\\ 2, 139\\ 1, 105\\ 1, 3, 029\\ 3, 689\\ 1, 105\\ 1, 409\\ \end{matrix}$	$\begin{array}{c} 2, 618\\ 1, 176\\ 3, 876\\ 3, 876\\ 5, 150\\ 5, 150\\ 4, 856\\ 2, 436\\ 2, 436\\ 2, 436\\ 2, 436\\ 2, 436\\ 1, 988\\ 1, 988\\ 2, 635\\ 1, 601\\ 2, 127\\ 435\\ 1, 346\\ 2, 625\\ 2, 855\\ 2, 203\\ 390\\ 1, 868\\ \end{array}$	$\begin{array}{c} 519\\ 162\\ 190\\ 567\\ 776\\ 2776\\ 776\\ 776\\ 708\\ 708\\ 708\\ 708\\ 708\\ 708\\ 708\\ 708$	$\begin{array}{c} 706, 900\\ 900, 290\\ 753, 000\\ 366, 000\\ 499, 451\\ 735, 165\\ 660, 730\\ 475, 860\\ 832, 540\\ 1, 701, 225\\ 680, 615\\ 2, 599, 900\\ 1, 683, 800\\ 518, 370\\ 539, 750\\ 831, 920\\ 1, 380, 150\\ 1, 109, 550\\ 1, 385, 980\\ 695, 876\\ 895, 876\\ 895, 876\\ 895, 876\\ 895, 876\\ 895, 876\\ 895, 876\\ 895, 876\\ 8$	$\begin{array}{c} 364, 575\\ 536, 650\\ 500, 450\\ 190, 500\\ 286, 800\\ 202, 480\\ 476, 550\\ 364, 800\\ 202, 480\\ 490, 440\\ 981, 279\\ 363, 300\\ 366, 100\\ 200, 900\\ 200, 900\\ 200, 900\\ 200, 900\\ 200, 900\\ 200, 900\\ 200, 900\\ 200, 450\\ 430, 950\\ 942, 500\\ 277, 600\\ 684, 610\\ 316, 920\\ 684, 610\\ 316, 920\\ 837, 257\\ 1, 345, 164\\ 231, 400\\ 574, 100\\ 574, 100\\ \end{array}$	$\begin{array}{c} 217, 600\\ 343, 100\\ 367, 150\\ 108, 560\\ 151, 050\\ 284, 900\\ 193, 200\\ 128, 450\\ 251, 100\\ 511, 432\\ 240, 000\\ 212, 700\\ 783, 300\\ 745, 300\\ 161, 000\\ 215, 350\\ 224, 050\\ 204, 950\\ 204, 950\\ 204, 950\\ 204, 950\\ 205, 100\\ 108, 149\\ 473, 950\\ 834, 037\\ 116, 300\\ 837, 500\\ \end{array}$	60, 583 50, 656 54, 151 19, 550 38, 740 79, 741 390, 862 79, 515 77, 733 344, 260 174, 133 44, 260 174, 163 28, 675 51, 405 89, 850 45, 205 88, 855 52, 668 20, 675 20, 668 20, 668 20, 668 20, 658 20, 658 20

AGRICULTURE—CONNECTICUT

NUMBER OF FARMS, FARM ACREAGE, AND SPECIFIED FARM VALUES, BY COUNTIES AND MINOR CIVIL DIVISIONS: 1930—Continued

an onder en in de la set de set de set de la set de la desta de la desta de la desta de la set de la set de la Antenio de la definit de la desta de la d		ALL L	AND IN FA	RM8, AP	RIL 1, 1	930, CLAS	SIFIED AG	CORDING 1	TO USE IN	1929	SPECIFI	ED FARM VAI	JTES ADDII	1 1090
COUNTY AND MINOR CIVIL DIVISION	Num- ber of farms April		1	rop lan		1	Pasture la		Wood-	All				Farm
	1, 1930	in farms	Crops har- vested	Crop failure	Idle or fallow	Plow- able	Wood- land	All other	land not used for pasture	other land in	Farm land and buildings	All farm buildings	Farmers' dwellings	imple- ments and ma- chinery
	-	(acres)	(acres)	(acres)	(acres)	(acres)	(acres)	(acres)	(acres)	(acres)	(dollars)	(dollars)	(dollars)	(dollars)
Middlesex County		103, 092	21, 381	510	2, 704	8, 179	27, 516	11, 839	24, 634	6, 329	10, 389, 460	6, 100, 070	3, 541, 892	724, 588
Chester town Clinton town Cromweil town Durham town East Haddam town East Hampton town Essex town Haddam town Killingworth town Middlefiel town Middlefiel town Old Saybrook town Portland town Saybrook town	$\begin{array}{cccccccccccccccccccccccccccccccccccc$	$\begin{array}{c} 2,586\\ 3,297\\ 4,736\\ 9,966\\ 21,354\\ 7,484\\ 1,312\\ 9,709\\ 10,351\\ 4,789\\ 11,561\\ 12,778\\ 6,210\\ 2,407\\ 4,543\\ \end{array}$	$\begin{array}{c} 535\\716\\1,544\\2,351\\3,156\\1,166\\261\\1,930\\1,777\\1,930\\3,701\\385\\1,570\\473\\650\end{array}$	$11 \\ 111 \\ 140 \\ 93 \\ 111 \\ 20 \\ 12 \\ 24 \\ 29 \\ 128 \\ 3 \\ 40 \\ 1 \\ 5 \\ 1 \\ 5 \\ 1 \\ 5 \\ 1 \\ 1 \\ 5 \\ 1 \\ 1$	$\begin{array}{c} 82\\ 66\\ 214\\ 698\\ 114\\ 161\\ 7\\ 259\\ 22\\ 129\\ 471\\ 86\\ 324\\ 13\\ 58\end{array}$	$\begin{array}{r} 482\\ 379\\ 495\\ 1, 392\\ 974\\ 432\\ 37\\ 734\\ 158\\ 688\\ 1, 324\\ 127\\ 581\\ 136\\ 240\\ \end{array}$	657 659 899 1, 190 8, 870 3, 108 294 3, 359 3, 485 451 1, 106 805 1, 016 686 811	$\begin{array}{c} 166\\ 469\\ 419\\ 1, 271\\ 4, 044\\ 780\\ 224\\ 353\\ 249\\ 706\\ 1, 558\\ 212\\ 880\\ 80\\ 428\end{array}$	499 596 319 2, 108 3, 631 1, 256 3, 66 4, 640 283 2, 515 719 1, 494 966 2, 086	$\begin{array}{c} 154\\ 401\\ 706\\ 863\\ 554\\ 471\\ 121\\ 658\\ 18\\ 593\\ 758\\ 401\\ 314\\ 52\\ 265\\ \end{array}$	$\begin{array}{c} 217,050\\ 333,250\\ 1,346,552\\ 671,560\\ 1,353,190\\ 505,510\\ 159,300\\ 676,300\\ 676,300\\ 676,300\\ 676,598\\ 2,061,315\\ 250,235\\ 867,040\\ 218,200\\ 218,200\\ 248,200\\ $	761, 362 388, 955 867, 425 316, 255 103, 775 401, 875 441, 300 347, 503	80, 587 166, 750 208, 875 612, 275 214, 000 80, 075 240, 100 300, 100 204, 615 528, 550 92, 800 186, 415 96, 800 176, 700	16, 725 27, 760 78, 665 61, 242 69, 525 30, 901 7, 215 34, 255 114, 600 53, 468 116, 423 116, 425 116, 455 116,
New Haven County		149, 951	44, 059	1, 226	8, 787	16, 314	22, 178	19, 508	28 , 1 5 6	11, 743	28, 178, 939	13, 196, 449	7, 891, 686	1, 940, 206
Ansonia town	$ \begin{array}{r} 26 \\ 64 \\ 62 \\ 154 \\ 8 \\ 59 \\ 112 \\ 121 $	$\begin{array}{c} 801\\ 1,885\\ 5,520\\ 4,127\\ 8,450\\ 946\\ 2,023\\ 11,110\\ 5,767\\ 7,711\\ 5,802\\ 5,017\\ 7,771\\ 5,845\\ 6,850\\ 4,286\\ 11,458\\ 12,203\\ 1,286\\ 11,458\\ 12,203\\ 1,268\\ 1,268\\ 1,458\\ 1,268\\ 1,268\\ 1,458\\ 1,268\\ 1$	$\begin{array}{c} 214\\ 431\\ 1, 313\\ 3, 046\\ 265\\ 807\\ 2, 827\\ 2, 104\\ 1, 229\\ 1, 229\\ 2, 146\\ 2, 164\\ 2, 376\\ 2, 405\\ 1, 812\\ 1, 812\\ 1, 812\\ 1, 812\\ 1, 009\\ 455\\ 2, 405\\ 1, 812\\ 1, 009\\ 1, 646\\ 1, 646\\ 1, 646\\ \end{array}$	15 39 21 33 30 20 74 55 43 31 6 49 14 14 14 129 56	$\begin{array}{c} 69\\ 233\\ 257\\ 319\\ 241\\ 309\\ 287\\ 344\\ 199\\ 76\\ 154\\ 438\\ 11\\ 646\\ 328\\ 267\\ 156\\ 364\\ 326\\ 364\\ 364\\ 364\\ 364\\ 364\\ 364\\ 364\\ 111\\ 111\\ \end{array}$	$\begin{array}{c} 134\\ 270\\ 906\\ 196\\ 196\\ 156\\ 156\\ 332\\ 767\\ 707\\ 504\\ 303\\ 602\\ 132\\ 132\\ 132\\ 132\\ 132\\ 132\\ 290\\ 803\\ 290\\ 808\\ 2, 219\\ 902\\ 908\\ 2, 219\\ 304\\ 281\\ \end{array}$	197 139 1,285 552 964 407 863 465 181 483 436 1,204 383 971 1,981 1,336 2,175 265 70 3,513 891	$\begin{array}{c} 112\\ 185\\ 573\\ 470\\ 7693\\ 178\\ 178\\ 178\\ 178\\ 178\\ 178\\ 178\\ 178$	40 484 918 601 1,840 204 3,717 1,629 3,413 507 2,645 605 756 756 756 756 851 1,084 445 1,829 1,829 1,829 1,342 308 1,33 2,605 707	$\begin{array}{c} 20\\ 92\\ 247\\ 561\\ 571\\ 39\\ 429\\ 954\\ 496\\ 794\\ 534\\ 148\\ 592\\ 344\\ 169\\ 909\\ 585\\ 255\\ 547\\ 1,257\\ 1,257\\ 1,257\\ 1,257\\ 1328\\ 119\\ 2328\\ 365\\ \end{array}$	$\begin{array}{c} 168, 962\\ 207, 500\\ 824, 510\\ 824, 510\\ 1, 325, 194\\ 1, 955, 705\\ 259, 500\\ 761, 130\\ 1, 175, 050\\ 2, 320, 387\\ 860, 250\\ 1, 155, 050\\ 1, 304, 700\\ 044, 365\\ 2, 052, 752\\ 1, 577, 875\\ 2, 092, 765\\ 1, 577, 875\\ 662, 600\\ 854, 610\\ 856, 620\\ 630, 400\\ 864, 616\\ 2, 961, 304\\ 727, 000\\ 370, 450\\ 1, 256, 300\\ \end{array}$	92, 320 115, 920 390, 150 508, 348 1,005, 400 152, 350 388, 625 666, 500 885, 550 676, 560 347, 1620 367, 1650 367, 1650 367, 755 676, 550 674, 724 361, 750 364, 750 373, 825 1,424, 565 240, 250 164, 550 668, 600	41, 450 72, 300 235, 980 645, 650 62, 200 206, 030 610, 500 610, 500 359, 300 610, 500 359, 300 610, 500 359, 480 99, 500 193, 500 399, 725 594, 500 254, 955 256, 785 196, 256 205, 600 764, 437 111, 055 116, 700	$\begin{array}{c} -7, 725, 256\\ 15, 074\\ 19, 260\\ 63, 585\\ 103, 425\\ 103, 425\\ 103, 425\\ 104, 675\\ 46, 570\\ 97, 590\\ 97, 590\\ 97, 590\\ 137, 275\\ 564, 422\\ 106, 142\\ 106, 020\\ 34, 050\\ 28, 825\\ 70, 585\\ 156, 033\\ 56, 340\\ 770, 414\\ 42, 065\\ 43, 040\\ 58, 390\\ 244, 210\\ 37, 675\\ 40, 755\\ 100, 037\\ \end{array}$
New London County Bozrah town	2, 327	249, 238	46,012	744		17, 250	63, 035	40, 331	52, 772	22, 173	18, 024, 435	9, 778, 381	5, 827, 623	1, 221, 691
Colchester town East Lyme town	$\begin{array}{c} 115\\ 222\\ 48\\ 79\\ 130\\ 145\\ 244\\ 94\\ 110\\ 47\\ 106\\ 8\\ 179\\ 47\\ 169\\ 56\\ 50\\ 149\\ 63\\ 92\\ \end{array}$	$\begin{array}{c} 11, 511\\ 21, 747\\ 8, 751\\ 10, 942\\ 14, 308\\ 10, 393\\ 27, 608\\ 11, 947\\ 11, 947\\ 11, 947\\ 11, 947\\ 11, 947\\ 11, 945\\ 11, 945\\ 22, 826\\ 9, 791\\ 13, 105\\ 16, 177\\ 12, 273\\ 857\\ 13, 587\\ 10, 412\\ 7, 981\\ \end{array}$	$\begin{array}{c} 2, 643\\ 686\\ 886\\ 2, 627\\ 2, 847\\ 1, 671\\ 6, 521\\ 1, 032\\ 1, 032\\ 1, 039\\ 1, 039\\ 1, 039\\ 1, 039\\ 1, 039\\ 1, 039\\ 1, 294\\ 423\\ 3, 110\\ 1, 294\\ 423\\ 3, 110\\ 1, 294\\ 423\\ 3, 110\\ 1, 294\\ 1, 596$	54 88 40 22 62 34 46 23 23 15 36 10 8 27 28 152 40 7	391 372 326 92 567 386 09 267 8 505 91 729 314 60 369 417 488 961 292 111	$\begin{array}{r} 428\\ 1,520\\ 533\\ 407\\ 2,352\\ 486\\ 776\\ 922\\ 199\\ 516\\ 1,078\\ 317\\ 529\\ 558\\ 661\\ 1,723\\ 435\\ 1,888\\ \end{array}$	$\begin{array}{c} 2, 384\\ 9, 865\\ 4, 018\\ 3, 402\\ 3, 112\\ 1, 030\\ 5, 597\\ 7, 209\\ 7, 209\\ 7, 209\\ 7, 209\\ 7, 209\\ 1, 944\\ 1, 957\\ 5, 121\\ 1, 944\\ 1, 957\\ 5, 121\\ 1, 944\\ 1, 957\\ 2, 119\\ 186\\ 4, 504\\ 4, 815\\ 1, 272\\ 1, 942\\ 1, 646\\ 1, 365\\ \end{array}$	2,447 946 1,435 2,053 1,151 1,091 10,310 813 1,900 1,801 1,801 1,801 1,801 209 209 3,273 1,407 730 2,511 6,511 730 2,511 1,147	$\begin{array}{c} 2,356\\ 3,315\\ 1,121\\ 1,783\\ 1,959\\ 2,555\\ 2,675\\ 4,253\\ 1,930\\ 6,332\\ 1,669\\ 7,8,679\\ 8,679\\ 8,679\\ 1,769\\ 8,679\\ 1,545\\ 1,969\\ 564\\ 4,034\\ 1,545\\ 1,969\\ 564\\ 1,244\\ 1,244\\ \end{array}$	808 615 556 466 2, 228 3, 140 1, 601 975 222 359 510 7 7 669 510 7 7 669 510 7 7 669 513 1, 688 1, 888 1, 888 1, 786 213 1, 786 213 2, 229 623	\$41,200 1,547,450 577,915 662,150 911,310 1,424,540 580,500 580,500 583,020 858,200 938,265 488,220 1,458,220 1,458,220 1,458,220 1,458,220 1,458,220 1,458,220 1,326,720 2115,042 1,213,196	615, 300 886, 025 236, 850 315, 125 475, 910 594, 741 1, 152, 700 258, 100 406, 470 251, 000 456, 250 38, 630 456, 050 477, 300 240, 075 170, 200 175, 700 107, 840 855, 250	366, 100 557, 500 114, 320 188, 550 303, 675 402, 380 837, 200 172, 100 297, 350 193, 300 294, 400 27, 000 294, 400 294, 200 532, 605 225, 900 96, 800 96, 800 416, 200 63, 325 279, 800	24, 250 123, 431 30, 548 54, 490 44, 680 44, 680 44, 680 44, 385 42, 125 14, 225 68, 064 2, 725 71, 210 97, 116 97, 116 98, 600 25, 670 277, 205 16, 568 99, 473
	1, 553	140, 127	29, 143	873	4, 109	8, 270	44, 438	15, 780	28, 601	8, 913	11, 215, 320	6, 856, 625	5, 838, 290	
Andover town Bolton town Coventry town Ellington town Hebron town Mansfield town Stafford town Diland town Union town Wernon town Willington town	44 67 128 178 206 134 79 96 186 185 32 117 101	4, 848 5, 070 9, 980 14, 881 15, 035 17, 359 9, 366 8, 349 17, 209 16, 401 4, 235 8, 070 9, 524	882 1, 222 2, 152 3, 349 4, 925 3, 457 1, 902 2, 504 2, 504 2, 504 2, 201 1, 074	5 10 26 29 50 28 108 70 60 131 356	84 557 13 170 504 340 396 209 331 264 58 273 898	602 73 51 263 546 672 549 1,846 1,260 1,442 51 378 537	1, 857 2, 059 5, 122 4, 638 1, 880 6, 678 2, 511 1, 411 4, 952 8, 220 1, 347 808 2, 955	258 384 1,073 2,819 1,180 4,088 1,549 563 922 1,244 184 877 639	801 615 1,362 2,699 4,636 1,413 1,805 995 6,634 1,382 1,931 2,253 2,075	359 160 197 711 1,335 655 626 653 505 1,543 30 1,149 990	284, 162 514, 500 721, 935 1, 106, 350 672, 300 2, 541, 405 847, 850 672, 300 911, 568 800, 000 783, 600 114, 300 1, 285, 350 571, 940	170, 900 337, 200 493, 780 620, 150 539, 800 539, 800 535, 150 523, 150 523, 150 524, 150 524, 150 724, 900 331, 770	120, 100 218, 700 306, 560 372, 850 837, 600 317, 250 221, 300 274, 900 337, 500 253, 000 349, 750 192, 450	905, 218 13, 865 42, 375 49, 890 91, 220 216, 460 96, 425 96, 425 56, 988 55, 172 10, 965 92, 225 41, 089

AGRICULTURE-CONNECTICUT

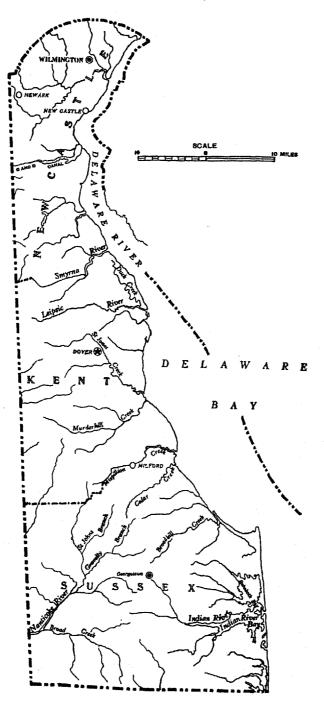
							_							
anna an tha an tar ta bhail an san a' an tar a' an tar		ALL LA	ND IN FA	RM8, AP	RIL 1, 19	90, CLA88	IFIED ACC	OBDING 7	O USE IN	1929	SPECIFIEI	D FARM VALU	JES, APRIL 1	l, 1930
COUNTY AND MINOR CIVIL	Num- ber of farms		c	rop lan	1	F	Pasture la	ıd	Wood-	All other	Farm land	All farm	Farmers'	Farm imple-
en atoma	April 1, 1930	All land in farms	Crops har- vested	Crop	Idle or fallow	Plow- able	Wood- land	All other	land not used for pasture	land in farms	and buildings	buildings	dwellings	ments and ma- chinery
		(acres)	(GCTER)	(acres)	(acres)	(acres)	(acres)	(acres)	(acres)	(acres)	(dollars)	(dollars)	(dollars)	(dollars)
Windham County	1, 900	188, 270	40, 744	590	4, 642	11, 879	43, 358	36, 160	38, 465	18, 447	11, 459, 425	7, 288, 074	4, 119, 362	902, 417
Ashford town Brooklyn town Canterbury town Chapith town Eastford town Hampton town Filamied town Piatmied town Puthant town Sterling town Sterling town Thompson town Windham town Windham town	121 173 29 79 140 134 185 182 69 85 184 78	16, 665 12, 694 18, 636 5, 773 5, 661 11, 957 13, 987 21, 615 8, 854 7, 623 16, 229 15, 837 5, 999 21, 589	2, 678 2, 455 3, 118 964 979 1, 767 2, 326 3, 640 5, 236 2, 394 1, 652 2, 394 1, 976 3, 517 1, 355 6, 540	5 49 28 3 20 42 66 58 31 32 55 5 5 1 124 2 74	5 362 41 100 96 501 703 284 679 535 89 89 115 583 141 408	587 793 765 234 745 374 1,049 689 2,164 810 820 60 794 191 1,805	8,950 1,452 2,214 1,923 3,150 1,954 2,505 3,205 2,454 1,768 3,068 3,068 3,153 3,268 1,517 4,794	1, 270 3, 364 8, 450 572 2, 670 1, 461 3, 170 3, 207 1, 028 1, 485 2, 073 3, 874 740 2, 743	2,538 2,853 3,120 1,780 2,626 2,626 2,400 1,652 6,386 1,701 279 8,018 3,791 992 4,457	632 1,266 780 287 1,617 1,450 1,189 1,308 586 168 853 386 961 768	586, 572 728, 816 722, 640 279, 545 216, 850 531, 160 705, 290 886, 650 1, 827, 000 506, 617 405, 700 1, 061, 850 500, 429 1, 577, 407	$\begin{array}{c} 313, 847\\ 426, 295\\ 476, 505\\ 164, 100\\ 117, 200\\ 323, 400\\ 445, 625\\ 508, 650\\ 402, 180\\ 402, 180\\ 402, 180\\ 231, 020\\ 704, 350\\ 364, 802\\ 937, 900 \end{array}$	166, 375 265, 300 302, 250 105, 800 62, 250 180, 700 235, 050 239, 150 670, 075 325, 990 229, 310 122, 350 873, 100 199, 842 591, 820	41, 230 66, 039 70, 774 10, 755 16, 785 42, 460 60, 249 73, 242 123, 120 50, 510 33, 615 32, 746 77, 879 52, 480 145, 533

NUMBER OF FARMS, FARM ACREAGE, AND SPECIFIED FARM VALUES, BY COUNTIES AND MINOR CIVIL DIVISIONS: 1930-Continued

setter the gap operation of the set of the

DELAWARE

Counties, Principal Cities, and Rivers



AGRICULTURE-DELAWARE

88			A(3RIC	ULT	URE-	-17151	4.05. 11 4				-	MANON	-
NUMBER OF FARI	MS, F	'ARM A	CREAC	iE, A	ND SI DI	PECIFI VISIO	ED F NS: 19	ARM 30	VALUE	es, by	COUNTI	ES AND	MINOR	CIVIL
สมหรักข้องการผู้สุดทรงการการการการการการการการการการการการการก			LAND IN FA		1	the second s					1	ED FARM VAL		
COUNTY AND MINOR CIVIL DIVISION	Num- ber of farms April	All iand	C			anna a casa ang a ta mbar I	sture lar		Wood- land not used for	All other land in	Farm land and buildings	All farm buildings	Farmers' dwollings	Farm imple- ments
	1, 1930	in farma (scres)	Crops harvested (acres)	Crep	Idle or failow (acres)	Plow- able (acres)	Wood- land (acres)	All other (acres)	pasture (acres)	farms (acres)	(dollars)	(dollars)	(dollars)	and ma- chinery (dollars)
THE STATE	9, 707	(80768) 900, 815	407, 609	8, 505	88, 147		16,070	28, 628	187, 628	86, 375	66, 941, 747	31, 711, 364	17, 870, 169	7, 285, 130
Kent County	- and a specification of the	302,006	137,001	4 639	24, 227	35, 803	4, 418	9, 377	60, 053	27, 088	17, 470, 375	7, 015, 605	8, 965, 070	2, 233, 386
District 1 District 2 District 3 District 4 District 4 District 6 District 7 District 7 District 9 District 9 District 9 District 10	131 288 280 394 65 410 949	25, 496 39, 315 34, 173 35, 186 4, 659 41, 814 19, 569 24, 444 46, 630 369, 729	10,405 17,983 15,456 13,915 2,714 17,853 13,451 17,853 13,431 14,057 17,786 13,321	211 845 198 510 34 1,208 467 271 86 189	1, 261 3, 283 2, 552 4, 808 445 719 1, 438 969 5, 771 2, 981	3, 860 4, 042 5, 541 347 2, 714 1, 106 4, 147 5, 343 3, 332	20 331 927 851 192 616 86 40 1, 116 239	57 1, 632 1, 154 460 13 3, 567 172 248 365 1, 709	1,998 4,058 6,660 7,748 494 12,922 2,314 3,382 14,313 6,169	7, 089 7, 121 1, 685 1, 523 331 2, 215 555 1, 330 1, 850 2, 789	$\begin{array}{c} 1,246,100\\ 2,436,834\\ 1,817,875\\ 1,957,339\\ 006,800\\ 1,408,867\\ 2,488,850\\ 1,740,900\\ 1,927,560\\ 1,779,250\\ \end{array}$	535, 800 927, 850 571, 755 767, 840 274, 250 730, 785 1, 026, 400 701, 775 938, 250 540, 900	$\begin{array}{c} 295,700\\ 521,175\\ 250,550\\ 427,678\\ 183,200\\ 380,255\\ 571,550\\ 475,250\\ 531,062\\ 328,650\end{array}$	145,739 297,088 205,470 235,088 70,250 207,298 303,645 251,820 323,855 192,553
New Castle County	1, 829	207, 323	94, 299	1, 369	16, 125	88, 233	8, 615	9, 608	21, 409	27, 724	28, 883, 065	14, 917, 489	7, 333, 969	2, 018, 374
Districts 1, 2, 3, 4, and 5 1 District 6. District 7. District 8. District 9. District 10. District 10. District 11. District 12. District 12. District 14. District 14.	3 211 158 345 129 152 206 61 197 189	$\begin{array}{c} 17\\ 12, 509\\ 13, 748\\ 23, 325\\ 11, 644\\ 14, 781\\ 24, 644\\ 11, 246\\ 37, 732\\ 28, 685\\ 28, 992\end{array}$	8 4, 322 5, 322 11, 584 4, 479 8, 627 16, 213 5, 805 21, 219 12, 632 10, 319	294 183 36 105 97 130 41 230 240 63	1, 103 1, 107 2, 880 2, 472 894 4, 561 666 748 857 847	8 1, 842 2, 754 2, 669 1, 966 1, 961 3, 181 2, 357 6, 139 5, 513 4, 903	557 147 429 159 484 474 129 564 850 322	804 993 2, 369 342 767 1, 096 279 1, 514 470 974	1,907 1,905 1,978 1,858 233 3,713 81 2,128 4,109 3,942	$1 \\ 1, 680 \\ 1, 387 \\ 1, 385 \\ 823 \\ 2, 318 \\ 1, 276 \\ 1, 888 \\ 5, 190 \\ 4, 154 \\ 7, 622$	$\begin{array}{c} 27,000\\ 4,391,260\\ 9,279,006\\ 3,503,557\\ 1,437,250\\ 1,927,593\\ 1,895,517\\ 1,024,980\\ 2,551,000\\ 1,001,550\\ 1,244,350\end{array}$		$\begin{array}{c} 6,000\\ 1,141,800\\ 1,091,194\\ 1,202,175\\ 431,750\\ 518,250\\ 229,300\\ 607,750\\ 574,300\\ 414,300\\ \end{array}$	1, 100 254, 503 100, 122 377, 194 119, 170 203, 573 186, 851 96, 800 270, 444 161, 477 155, 140
Susser County	4, 994	391, 496	176, 378	8, 095	47, 785	15, 819	6, 087	4, 648	106, 166	31, 563	20, 588, 809	9, 778, 270	6, 071, 130	3, 035, 370
District 1 District 2 District 3 District 4 District 5 District 8 District 8 District 7 District 7 District 8 District 8 District 9 District 9 District 9	494 475 385 529 741 798 310 257	46, 810 46, 825 41, 475 32, 152 44, 614 52, 123 24, 298 29, 421 19, 712 47, 956	20, 915 26, 326 24, 062 15, 520 19, 849 19, 718 15, 604 11, 129 6, 337 20, 928	285 331 129 302 284 558 698 97 180 241	4, 523 1, 911 4, 772 3, 414 5, 509 10, 344 6, 154 2, 872 3, 941 4, 345	$\begin{array}{c} 3,105\\ 1,384\\ 1,068\\ 488\\ 447\\ 1,363\\ 1,949\\ 1,066\\ 423\\ 2,530\end{array}$	$217 \\ 157 \\ 176 \\ 4, 157 \\ 2, 655 \\ 128 \\ 330 \\ 38 \\ 45 \\ 134$	366 128 1,409 145 457 117 525 211 40 1,245	9,704 8,278 12,770 6,150 10,596 17,417 6,899 12,080 8,323 13,949	7,095 8,310 1,093 1,976 817 2,478 2,249 1,928 433 4,584	$\begin{array}{c} 2, 308, 185\\ 2, 249, 550\\ 2, 179, 709\\ 1, 279, 380\\ 2, 511, 290\\ 2, 128, 465\\ 2, 499, 525\\ 1, 352, 125\\ 930, 850\\ 3, 151, 250\\ \end{array}$	$\begin{array}{c} 1, 152, 746\\ 1, 061, 350\\ 1, 011, 665\\ 018, 650\\ 956, 250\\ 1, 079, 350\\ 1, 303, 535\\ 569, 950\\ 453, 975\\ 1, 510, 800\\ \end{array}$	$\begin{array}{c} 730,925\\ 713,260\\ 569,795\\ 397,800\\ 586,450\\ 704,075\\ 848,275\\ 370,900\\ 295,000\\ 854,650\\ \end{array}$	885,795 247,450 340,295 238,786 203,385 333,485 395,425 182,355 109,284 509,160

¹ Coextensive with Wilmington city.

DISTRICT OF COLUMBIA

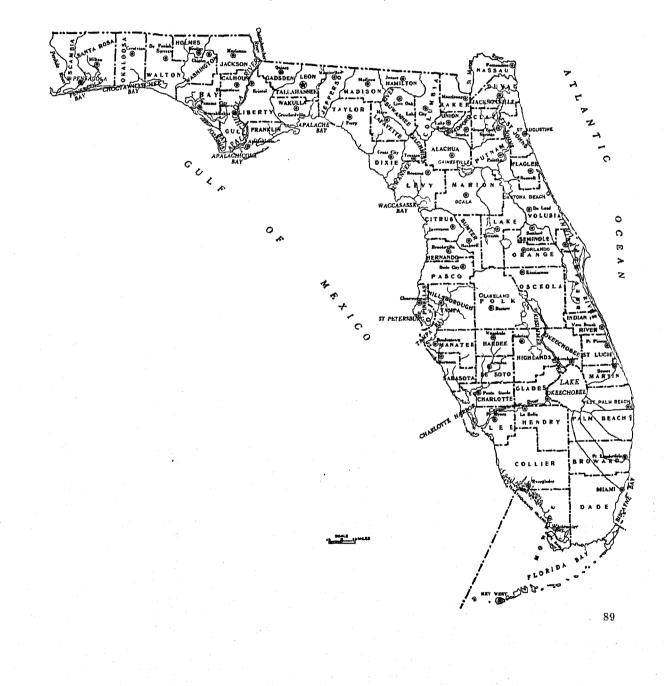
NUMBER OF FARMS, FARM ACREAGE, AND SPECIFIED FARM VALUES: 1930

	Num-	ALL I.	ANDS IN PA	RMS, AI	PEIL 1, 19	BO, CLASSI	FIED ACC	ORDING	TO USE IN	1929	SPECIFIE	D FARM VAL	UES, APRIL 1	, 1930
COUNTY AND MINOR CIVIL DIVISION	ber of farms April	All land		rop land	I	Pø	sture lan	đ		All oth-	Farm land	All farm	Farmers'	Farm imple-
	1 1980	farens	Crops harvested	Crop failure	Idle er fallow	Plow- able	Wood- land	All other	used for	er lands in farms	and buildings	buildings	dwellings	ments and ma- chinery
······································		(eeres)	(seres)	(acres)	(acres)	(acres)	(acres)	(acres)	(acres)	(acres)	(dollars)	(dollars)	(dollars)	(dollars)
District of Columbia	104	8, 071	1, 737	81	. 203	236	242	60	287	275	7, 143, 712	1, 003, 035	436, 500	92, 816

FLORIDA

.

Counties, Principal Cities, and Rivers



NUMBER OF FARMS, FARM ACREAGE, AND SPECIFIED FARM VALUES, BY COUNTIES AND MINOR CIVIL DIVISIONS: 1930

						v18101					CONCUMENT	O WI PH VAI	UES, APRIL	1 1020
		A.L.I.	LAND IN FA	RMB, AP	RIL 1, 193	O, CLABSIF	IED ACCOR	ding to	USE IN 192	9	SPECIFIE	J JARM VAL		
COUSTY AND MINOR CIVIL DIVESON	Num- ber of farms April	All land in farms	C Crobs	rop land	Idle or	Plow-	sture lan Wood-	All	Wood- land not used for pasture	All other land in farms	Farm land and buildings	All farm buildings	Farmers' dwellings	Farm imple- ments and ma- chinery
	1930	(1)	harvested	failure	fallow (acres)	able (acres)	land (acres)	other (acres)	(acres)	(acres)	(dollars)	(dollars)	(dollars)	(dollars)
THE STATE	58.966	(acres) 5, 026, 817	(acres) 1, 454, 254	(acres) 45, 664	469, 316	301, 432	840, 848	176, 310	1, 050, 995	687, 803	423, 346, 262	70, 491, 473	47, 557, 616	15, 446, 476
	SOLOGIAN COMPANY.				26, 792	29, 365	44, 485	5, 766	35, 676	21, 716	9, 303, 457	2, 153, 626	1, 521, 032	450, 260
Alachua County Pret. 1, Walds		239, 820	74, 167	1,913	964	186	11,027	 29 1	1,725	121 46	300, 894 334, 575	91, 785 118, 400	60, 905 75, 310	18,094 31,385
Prec. 2, La Crosse	- 111	8, 343 22, 842	3,998 11,104 12,987	104 83 101	712 3,060 4,929	329 4, 837 6, 472	3,003 2,226 2,075	292 158	$1,135 \\ 3,301$	105 534	810, 785 018, 534	192, 180 223, 360 118, 175	132, 115 155, 420 83, 425	31, 385 38, 725 43, 574
Prec. 6, Newberry Free. 7, Gainesville Prec. 8, Hawthorn	- 318 - 98 - 79	30, 557 9, 830 8, 916	1,988	46	1,000 794	1,030 1,209 209	2,075 2,587 2,629	10 234	2,649 922 513	490 278 591	309, 405 252, 400 198, 462	77,400	60, 325 34, 567	20,922 13,699 4,915
Prec. 9, Island Grove	- 58 - 107	2,916 11,759	858	26 203	515 2, 217 2, 557	201	488	716 569 1,074	3, 349 4, 716	2, 321 378	536, 960 1, 052, 195	100, 530 468, 335	67,850 394,850	31, 705 62, 454
Prec. 11, Archer	- 383	28,111 11,122	9,819 1,871	332 110	2,557 655 292	4,106 1,083 6	5, 129 2, 310 326	197	1,188 417	4,208 2,975	240,950 93,865	51, 875 13, 385	37, 275	10,943 3,629
Prec. 13, Fairbanks Prec. 14, Melruss. Prec. 15, Rochelle	- 27 37	4,663 3,986 8,531	608 1,101 1,148	25 97 77	397 658	43 239	125 3,197	45 155	2,002 556	176 2, 501	164,850 249,480	36, 550 60, 450 3, 075	38,925	7, 150 6, 796
Prec. 16, Evinston Prec. 16, Evinston Prec. 17, Hagae	- 7	699	128 1,948	208	75 535	682	103 1,620	90 223	199 1,649	104 179 63	15,000 283,175 109,950	55, 215 37, 550	43,010	265 17,333 8,105
Prec. 19, Orange Heights Prec. 20 High Springs		2, 765 7, 511	552 3, 736	52 64	378 667	48 1,338	509 1,085	637 41	526 479 1,246	101 201	134,740 120,850	41,860	30,655	7,998
Prec. 22, Campville Prec. 24, Bland	- 36 - 188	3, 345 21, 445	1, 199 8, 868	52 115	322 1,770 766	150 4,077 1,149	175 243 770	634 510	4,476	1,262 1,652	435, 150 2, 542, 055	119,915 173,430	72,995 87,685	42, 273 59, 619
Prec. 25, Gainesville Prec. 28, Mogniteocha	- 99	8, 625 14, 208 2, 169	3, 062 2, 651 351	72 74 52	2,506	365	2,638	10	2,596 1,135	3,368	238, 500	42, 975 38, 105	25, 380	5,156 5,960
Prec. 27, Gainesville Prec. 28, Gainesville	. 23	4, 028	579	9	553	1, 604	1, 059	115	-103	6	144, 215	9, 805		5, 550
Baker County		87,078	12, 191	465	3,704	583	10, 723	165	5, 508 3, 189	4,049	1, 175, 809 259, 100	45, 975		98, 889
Prec. 1, Sanderson Prec. 2, Obuside	. 34	10, 348 3, 068 5, 809	3, 552 898 2, 169	1 10	1,100 469 969	48 51	1,217	40	1,170	418 1,572	64,900 279,105	45, 975 26, 930 93, 850	21, 800 55, 025	2,850 20,810
Prec. 3, Maccienny. Prec. 4, Johnsville (Taylor). Prec. 5, Gien St. Mary.	1 73	7, 582 6, 416	2, 193	55	1,164 231	22 212	3, 146 2, 154	29 10	962	973 283	130, 500 361, 304	93, 850 72, 550 133, 960	53, 250 38, 435	35,785
Prez. 6, Haxter Prec. 7, Manning	29	3, 155 700	400 473	11	252 34		2,017		179	. 486 3	31,000 49,900	14, 600 4, 350		2, 295 730
Buy County	216	63, 037	4, 776	169	1, 386	973	8, 891	723	43, 745	2, 424	1, 140, 580	347, 665	185, 160	58, 249
Prec. 2, St. Andrews Prec. 3, Millville	17	430 475	114 114		65 103	99 49	160 14	15	6 95	3 25	68,100 106,500	33, 325	5 26,560	3,050
Prec. 5, Parker Prec. 6, Cosk	5 6	377 207	82		4	43 45	132	100	30	2	35,000 22,750	14,100	10,000	1,860
Prec. 7, Wetappo Prec. 8, Farmdale Prec. 11, Lynn Haven	4	262	28 12 87	6		40	89 493	20	741 244 113	100	20,690 8,500 108,100	3,675	5 1,600	1 937
Prec. 12, Majette Prec. 12, Bay Head	19 3 10	1,382	· 雅 · 71		70	. 1	9			- 7	1,660	750) 400	50
Prec. 14, Youngstown Prec. 15, Fountain	¥¥	7, 594	754	\$7	361 2	164	5,564	140 208	210	363 10	180,900 38,700	42,380	31,750 7,950	2,500
Prec. 16, Keunfina	14	45, 297	2, 281	9	300		. 555 . 1,430		40,071			78,600	3,950	14,090
Prec. 21, Pine Log Prec. 22, Panama City Prec. 23, Allenton	11	15	9	1 15	35		10	- 80		-	- 4,500 - 32,250	13,150	000 8,000	2,085
Prec. 28, Analasta Prec. 28, Callaway All other minor civil dive. (7	7	142	94		27	1 6			- 579	3) 8.050	0 3,400	4,625
Bradierd County						· · .								
Prec. 1, Lawtey Prec. 2, North Starke	- 234	10, 090	8, 78	3 127	648	133	624	67	2, 053		556, 800	173, 97	5 130, 280	5 24, 435
Prec. 2, North Starke Prec. 3, South Starke Prec. 4, Grabam	j 133	8.630	1.74	1 169		337	1,217	158	3,007	' 911	j 375, 210	130,07	0 164,48/ 8 101,580	3 23,090
Prec. 5, Hampten		3.245	69 51	1 2	676	194	212			147	115,598	5 41,90	0 31,88	5 5,370
Prec. 7, New River Prec. 8, Brooker		i s, spin	1,91 4,32	0		142	621	}	1, 628 4, 065	944	128,88	43,79	0 26,60	5 4,084
Brevard County		25,60	9,49	0 117	1, 119	468	52)	485	2, 650	10, 851	11, 376, 80	2 1, 402, 67	5 982, 80	201, 267
Prec. 1, La Grange Prec. 2, Titusville		80- 80	27	1 6		5] 2	10	5 61	175	302	480,000	0 70, 25 5 34, 96	0 58, 10 5 21, 30	ni 22.632
Proc. 3, City Point Proc. 4, Rockledge	Ø	2,35	1 1,10	3 10	134	110	255	2	- 149) 590 2 698	825, 350	$\begin{array}{c ccccccccccccccccccccccccccccccccccc$	5 147,72 0 112.10	5 17,698 0 3,950
Prec. 5, Ean Gallie Prec. 6, Melbourne Prec. 7, Malabar	- 31	1 97 1 1 44	【算 14			5 91		1) (3 264	184,00	0 22,75 5 59,12	0 19,50 5 31.15	0 4,7(0 0 9,230
Prec. 9, Banyan Prec. 10, Georgiana		5 42 1 09) 27	0 1	80 1 80 7 20	3			. 7	3 488 3 14(3 435, 92 492, 50	5 71,87 0 71,05	5 53,12	5 11,73
Prec. 11, Merritt Prec. 12, Haulever	- 2	1 36 1 1,36	8 10 5 24	8				. 1			350,00	0 105.60	0 89,00	5,75
Prec. 13, Canaveral Prec. 15, Constenay	2		1 1 76	8						1, 110 7 120 - 1, 080	3 36,30	0 5.95	0 5,42	0 17.85
Pres. 16, Minas. Pres. 17, Tillman Pres. 18, Micco		1 34	4 1 8	7 1 1	3 34	5 I I	5	- 7	2 1,00		5 2, 206, 23 2 52, 00	0 1 15.10	35 77,47 0 10,90	$\begin{bmatrix} 5 & 34, 14 \\ 0 & 2, 71 \end{bmatrix}$
Prec. 19, Audubon. Prec. 29, Orsino.	i	5 76 5 3,40	6 26 9 29	8	44 3 9		2			28	B 75,00 B 110,00	0 27,30	0 19,55	0 1,360
Prec. 21, Coussa Prec. 22, Artessa] 2		7 72	7 1	1 11	2		- 1	3	2,97 8 35	2 861,96	0 23,80	0 18,27 0 30,35	0 0,00
									0	1 12	7 92,40	12,40	0 11,00	W i 4,14

NUMBER OF FARMS, FARM ACREAGE, AND SPECIFIED FARM VALUES, BY COUNTIES AND MINOR CIVIL DIVISIONS: 1930—Continued

		ALI	L LAND IN F	ARMS, A	PRIL 1, 19	30, CLASSI	VIED ACCO	EDING W) USE IN 10	29	SD MADA	D PABLE TA	7129	1 1000
	Num- ber of farms		1	rop lan		1	asture lar		1		SPECIFIE	D PARM VA1 	UES, APRIL	1
COUNTY AND MINOR CIVIL DIVISION	April 1, 1930	All land in farms	Crops	1		Plow- able	Wood- land	All other	Wood- land not used for pasture	All other land in farms	Farm land and buildings	All farm buildings	Farmers' dwellings	Farm imple- ments and ma- chinery
Brevard County-		(acres)	(acres)	(acres)	(acres)	(acres)	(acres)	(acres)	(acres)	(acres)	(dollars)	(dollars)	(dollars)	(dollars)
Continued. Prec. 23, Indian River Prec. 24, Aurantia Prec. 25, Scottsmoor All otherminor civil divs. (2) ¹ .	6 23 16 7	126 295 786 546	55 192 261 190		20	10 20	15	5	61 493	26 37 32 336	44, 500 222, 620 312, 000 207, 100	13, 445 20, 545 700 22, 200	11, 750 19, 145 600 10, 100	1,710 4,880 1,790 4,490
Broward County	938	24, 139	11, 218	1, 232	2, 221	1, 495	60	542	804	7, 067	5, 302, 991	474, 621	282, 625	818, 544
Prec. 1, Deerfield Prec. 2, Pompano Prec. 3, Floranada Prec. 4, Fort Lauderdale Prec. 6. Prec. 7. Prec. 10. Prec. 10. Prec. 10. Prec. 14, Hollywood Prec. 16, Davie All other minor civil divs.(5) ²	139 303 57 63 17 16 213 24 11 44 43 8	2,406 10,606 2,455 1,396 22,072 2,072 2,072 2,072 2,072 1,020 1,772 710	$\begin{array}{c} 1, 398\\ 4, 287\\ J, 151\\ 614\\ 205\\ 279\\ 1, 508\\ 206\\ 71\\ 293\\ 1, 172\\ 34 \end{array}$	171 483 191 95 45 11 61 79 8 45 33 10	$596 \\ 159 \\ 300 \\ 184 \\ 223 \\ 183 \\ 184 \\ 45 \\ 88 \\ 186 \\ 63 \\ 10 \\ 10 \\ 159 \\ 159 \\ 184 \\ 184 \\ 10 \\ 10 \\ 10 \\ 10 \\ 10 \\ 10 \\ 10 \\ 1$	110 13 88 31 4 . 80 50 452 296 371	60	4 9 3 60 10 168 285	2 174 85 33 10	129 5, 486 716 415 11 109 119 6 12 34 30	$\begin{array}{c} 386, 035\\ 1,001, 366\\ 300, 900\\ 128, 860\\ 81, 560\\ 145, 900\\ 379, 045\\ 54, 425\\ 145, 300\\ 108, 500\\ 507, 400\\ 63, 700\\ \end{array}$	13, 170 48, 986 40, 025 17, 100 14, 500 10, 700 12, 000 30, 550 182, 500 26, 700	$\begin{array}{c} 6,035\\ 18,900\\ 20,750\\ 13,100\\ 9,750\\ 13,200\\ 25,640\\ 6,800\\ 11,000\\ 10,000\\ 92,550\\ 4,900 \end{array}$	51, 358 84, 108 34, 470 5, 660 7, 850 9, 025 27, 900 12, 281 10, 925
Calhoun County	579	43, 610	17, 660	282	3, 413	601	6, 633	490	11, 295	8, 286	1, 062, 985	820, 059	227, 582	70, 898
Prec. 1, Blountstown Prec. 2, Henderson Mill Prec. 3, Altha Prec. 4, Taylor Mill. Prec. 5, Chason Prec. 6, Camphead Prec. 7, Pippins Mill Prec. 9, Frink Prec. 9, Frink Prec. 11, Shiloh Prec. 12, Broad Branch	65 106 122 56 24 22 48 37 29 30 33 7	$\begin{array}{c} 4,765\\ 8,400\\ 9,535\\ 4,199\\ 1,781\\ 1,675\\ 3,319\\ 2,469\\ 2,175\\ 2,310\\ 2,587\\ 395\end{array}$	1,959 3,384 4,828 1,901 496 331 1,432 876 970 589 767 137	83 56 27 4 3 11 81 	$\begin{array}{r} 367\\ 1,013\\ 474\\ 325\\ 154\\ 111\\ 264\\ 144\\ 48\\ 189\\ 290\\ 34 \end{array}$	229 98 55 41 	824 256 854 1,069 869 1,161 1,433 36 59 32 40	17 130 63 11 125 80 35 12 17	1, 181 2, 823 2, 854 765 1, 110 951 716 695 200	105 640 380 83 134 69 179 73 58 703 805 7	$\begin{array}{c} 127, 170\\ 162, 200\\ 339, 400\\ 94, 250\\ 30, 700\\ 20, 950\\ 73, 150\\ 57, 165\\ 42, 650\\ 49, 600\\ 59, 100\\ 6, 650\\ \end{array}$	39, 050 62, 784 80, 725 28, 000 12, 650 9, 380 17, 435 18, 625 13, 625 13, 690 16, 990 19, 775 1, 625	25, 775 44, 455 60, 665 20, 880 9, 740 12, 290 12, 302 8, 485 12, 250 12, 075 825	7, 290 12, 988 20, 685 4, 490 3, 045 2, 280 6, 695 4, 316 2, 787 1, 485 4, 025 312
Charlotte County	98	7, 729	958	287	332	246	2, 901	164	936	1, 955	874, 070	180, 700	119, 700	29, 484
Prec. 1, Bermont. Prec. 2, Cleveland. Prec. 5, Charlotte Harbor Prec. 7, Punta Gorda. Prec. 8, Punta Gorda. Allother minor civil divs. (3)*	6 23 4 27 30 3	899 1, 352 124 977 1, 977 2, 400	29 339 9 158 382 41	15 13 149 47 13	91 69 2 70 97 3	32 22 144 40 8	89 187 100 287 95 2, 143	148 6 4 1 5	106 304 69 265 192	389 412 9 99 1,046	10, 400 276, 000 5, 700 160, 720 353, 250 68, 000	2,900 44,850 3,100 53,950 74,900 1,000	2, 400 29, 650 2, 600 43, 800 40, 350 900	555 11, 750 620 5, 660 10, 739 160
Citrus County 4	257	24, 024	4, 964	86	2, 649	2, 455	8, 859	1, 239	7, 700	1, 072	1, 121, 215	263, 295	185, 250	69, 089
Prec. 1, Citronelle. Prec. 2, Crystal River Prec. 3, Homosassa Prec. 5, Lecanto Prec. 7, Pleasant Grove Prec. 7, Pleasant Grove Prec. 7, Pleasant Grove Prec. 8, Floral City Prec. 10, Inverness Prec. 11, South Dunnellon Prec. 12, Red Level Prec. 14, Hernando Prec. 15, Holder (Hartshorn).	8 9 6 19 32 18 23 53 6 18 16 7	486 490 240 3, 861 1, 105 4, 937 2, 003 1, 300 4, 154 641 2, 058 2, 022 727	104 112 48 841 438 587 505 406 769 70 70 437 383 264	10 19 17 22 3 15	280 37 588 68 311 420 89 85 10 40 419 302	87 28 1 177 22 21 2314 231 251 796 38 152 290 68	5 170 678 85 363 307 208 269 130 1,294 340 10	71 15 804 15 17 317	110 2 1, 393 447 2, 474 496 282 1, 765 393 125 163 50	70 152 94 30 67 7 44 138 	$\begin{array}{c} 7,450\\ 31,500\\ 31,800\\ 114,220\\ 29,515\\ 125,830\\ 228,750\\ 43,525\\ 231,900\\ 145,700\\ 21,100\\ 98,525\\ 11,400 \end{array}$	$\begin{array}{c} 2,050\\ 6,400\\ 16,100\\ 9,800\\ 8,525\\ 31,235\\ 18,650\\ 10,750\\ 39,300\\ 47,950\\ 6,950\\ 23,925\\ 1,660\\ \end{array}$	$\begin{array}{c} 1, 450\\ 5, 400\\ 3, 100\\ 36, 700\\ 7, 290\\ 27, 350\\ 10, 600\\ 8, 515\\ 31, 875\\ 37, 150\\ 5, 750\\ 9, 525\\ 545 \end{array}$	$\begin{array}{c} 285\\ 5,075\\ 1,325\\ 8,919\\ 2,498\\ 5,600\\ 11,300\\ 3,455\\ 10,612\\ 900\\ 5,070\\ 12,850\\ 1,200\end{array}$
Clay County	452	146, 353	6, 712	768	2, 076	1, 942	25, 794	3, 456	17, 258	88, 847	8,002,116	926, 636	421, 855	154, 477
Prec. 1, Green Cove Springs. Prec. 2, Doctors Inlet. Prec. 3, Middleburg. Prec. 4, Highland. Prec. 5, Kingsley. Prec. 6, Fouts Mill. Prec. 7, Lake Geneva. Prec. 9, Rivers Mill. Prec. 9, Rivers Mill.	$ \begin{array}{r} 119 \\ 44 \\ 100 \\ 56 \\ 17 \\ 20 \\ 33 \\ 24 \\ 33 \\ 6 \end{array} $	$128,911 \\ 1,795 \\ 4,893 \\ 2,028 \\ 564 \\ 2,000 \\ 2,212 \\ 384 \\ 2,994 \\ 572 \\ 572 \\ 1,75 \\ 1,$	2, 671 815 1, 023 609 78 299 550 195 399 73	532 69 86 40 	841 56 370 184 2 35 144 417 21	1,409 212 193 17 	24, 338 30 442 107 370 282 8 8 9 128	3,049 18 150 219 20	9, 893 372 2, 487 773 198 501 634 634 69 1, 909 332	86, 178 223 136 79 286 795 499 85 52 14	1, 998, 311 238, 600 164, 110 106, 050 18, 300 20, 800 135, 230 101, 850 206, 865 12, 000	614, 381 71, 525 62, 405 29, 250 11, 200 8, 700 29, 080 40, 600 55, 795 3, 700	216, 040 39, 075 43, 785 18, 305 7, 300 6, 050 18, 800 31, 050 39, 400 1, 850	86, 288 14, 790 12, 575 7, 492 1, 050 1, 525 6, 225 4, 150 19, 742 640
Collier County	32	3, 002	416	20	180		80	2	4	2, 300	319, 535	34, 100	28, 325	67, 635
Prec. 1, Everglades Prec. 2, Deep Lake Prec. 5, Immokalee Prec. 6, Naples All other minor civil divs. (4)4_	11 5 5 6 5	1, 323 525 760 228 166	125 76 203 12	20	180		80	2	4	1, 323 400 424 23 130	107, 025 87, 540 67, 950 37, 475 19, 545	10, 275 5, 425 9, 800 5, 150 3, 450	6, 150 3, 200 6, 700 4, 325 2, 950	29, 250 16, 770 11, 400 3, 515 6, 700
	1, 193	178, 958	38, 474	1, 948	34, 097	19, 376	22, 696	8, 273	50, 844	8, 750	2, 598, 830	700, 288	511, 477	134, 271
Prec. 1, Columbia Prec. 2, Benton Prec. 3, Suwanee Shoals Prec. 4, Bells Mills	105 47 123 184 d 14, W	15, 654 28, 363 14, 812 18, 336	3, 608 1, 200 2, 660 4, 922	151 59 501 201	3, 901 2, 209 3, 941 6, 444	1, 312 533 1, 046 1, 477	517 9,471 1,616 1,239	45 156 109 608	5, 343 14, 554 4, 463 2, 788	777 181 476 707	150, 540 187, 050 325, 480 225, 990	31, 910 30, 043 71, 075 51, 650	23, 105 22, 550 50, 840 35, 550	7, 590 7, 909 22, 611 12, 575

No farms in precinct 4, Ozello.

Precincts: 3; 4; 7, Chokoloskee; and 8, Port Dupont.

No farms in precinct 11, Watertown.

NUMBER OF FARMS, FARM ACREAGE, AND SPECIFIED FARM VALUES. BY COUNTIES AND MINOR CIVIL DIVISIONS: 1930—Continued

		ALL	LAND IN F	ARMS, A	PRIL 1, 192	30, CLASSI	PIED ACCO	RDING TO) USE IN 19	29	SPECIFIE	D FARM VAI	.UES, APRIL	1, 1930
COUNTY AND MINOR CIVIL	Num- ber of farms		1	rop lan		1	asture lar		Wood-			1		Farm
DIVISION	April 1, 1930	All land in farms	Crops	Crop	Idle or	Plow-	Wood-	All	land not	All other land in	Farm land and	All farm buildings	Farmers' dwellings	imple- ments
	1920	(acres)	harvested (acres)	failure (acres)	fallow	able	land	other	used for pasture	farms	buildings			and ma- chinery
Escambia County	1, 214	62, 339	22,708	646	(acres) 4, 894	(acres) 2, 303	(acres) 5, 832	(acres) 1, 518	(acres) 21, 434	<u>(acres)</u> 3,004	(dollars) 3,777,013	(dollars) 1, 251, 552	(<i>dollars</i>) 907, 508	(dollars) 221, 312
Prec. 1, Warrington Prec. 2, Kupfrians Park Prec. 3, Millview	18 10	453 480	92 36	4 20	17 24	1 93	16 105	112	292 45	31 45	85, 900 80, 250	34,000 32,015	25, 300 26, 100	5,715 2,050
Prec. 3, Millview Prec. 5, Klondyke	19 24 92	720 1,352 5,167	189 516 1,160	61	45 61 732	93 77 61 322	45 351	100 5	102 62	$ 162 \\ 296 $	69, 550 210, 500	29,000 75,050	22,250 47,050	6,825 18,965
Prec. 5, Klondyke Prec. 6, Gonzales Prec. 7, Pine Barren Prec. 8, McKinnonville Prec. 9, Bluff Springs Prec. 10, Reillys Old Field Prec. 10, Walnut Hill	19 87	525 5, 809	140 1,747	21	44 156	105 137	375 15 327	722 60	1, 547 189 3, 170	248 32 191	496, 545 28, 760 269, 935	168,000 12,770 66,000	114, 140 11, 015 44, 690	32, 980 644 18, 770
Prec. 9, Bluff Springs Prec. 10, Reillys Old Field Prec. 11, Walnut Hill	55 85 108	2,676 5,076 6,005	$1,102 \\ 2,537 \\ 3,247$	11 31 32	110 223 319	5 33	134 461 326	77 3 61	1,079 1,688 1,888	163 128 99	119,400 168,935 255,115	25, 865 36, 397 68, 550	20, 405 23, 120 43, 250	2,801 8,592 11,300
Prec. 16, Pineville Prec. 17, Brents Prec. 18, McDavids	54 20 34	3, 341 800	1,104 153	115	330 120	90	30 289		$\substack{1,877\\12}$	21	50,752 146,350	11, 940 57, 925	7, 520 36, 690	2,840 4,250
Prec. 18, MelDavids Prec. 20, Flomaton Prec. 21, Muscogee	76 36	1, 335 4, 287 1, 512	591 1,591 388	54 10 127	38 312 347	244	1, 163 45	81	565 734 435	87 152 170	59,700 266,945 64,150	18, 100 103, 200 29, 300	$\begin{array}{c} 14,605\\ 66,850\\ 24,050\end{array}$	3,055 18,130 5,262
Prec. 21, Muscogee Prec. 22, Century Prec. 23, Creamers Mill Prec. 25, Van Pelts Place	6 49 70	968 1, 483 3, 830	$103 \\ 645 \\ 1,413$	35	15 76 511	$12 \\ 170 \\ 2$	780 21 18	18 5	474 1, 597	5 92 289	47, 500 130, 550 136, 400	9, 500 56, 880 50, 200	4, 300 49, 960 42, 953	5,262 960 6,470 13,662
Prec. 33, Bratts	57 139	1, 345 6, 668	466 3,763	5 31	247 122	275 14	90 238	15 5	1, 357 113 2, 245	$ 134 \\ 250 $	217,200 254,876	75, 650 68, 425	58, 630 48, 755	$12,480 \\ 9,878$
Prec. 35, East Pensacola Prec. 36, Cottage Hill Prec. 37, Ferry Pass	8 64 64	648 2, 797 2, 312	33 753 496	47 26	307 140 518	260 80 255	419 200	40 89 34	1, 030 633	8 239 150	$\begin{array}{r} 32,100\\ 227,100\\ 261,150\end{array}$	10, 850 105, 200 89, 635	9,050 81,200 75,775	1,835 9,837 16,701
Precinct 43. All other minor civil divs. (19).	17 3	2, 702 48	439 4	26 16	78 2	49 18	363 21	91 	1, 657	100 3	90, 500 3, 850	15, 650 1, 450	81, 200 75, 775 8, 650 1, 200	7, 100 210
Fingler County	144	13, 463	8, 597	26	847	840	1, 530	4, 678	1, 938	707	927, 125	282, 025	143, 450	81, 770
Prec. 1, Bunnell Prec. 2, Dupont Prec. 3, Haw Creek	43 8 28	1,269 270 6,075	285 61 1,469	14	124 80 35	113 2 25	75 65 146	15 14 3, 608	475 1 728	168 47 64	94, 925 35, 500 297, 300	33, 725 9, 700 62, 800	21, 975 4, 200 33, 400	7, 185 1, 425 26, 325
Prec. 4, St. Johns. Prec. 5, Espanola. Prec. 6, Shell Bluff. Prec. 7, Flagler Beach	25 19	1, 236 2, 494	476 692	2	88 20	110 169	$177 \\ 338$	15 1,019	333 124	37 130	111,200 162,200	62, 800 35, 200 43, 000	20,750 18,350	10,410 18,500
Prec. 7, Flagler Beach	11 10	871 1, 248	451 163	10		216 5	100 629	5 2	88 189	11 250	76, 500 149, 500	22, 300 74, 700	13, 600 31, 175	7,400 10,525
Franklin County 1	Δ	1, 022	37	1	- 7	80	10	180	415	292	14, 510	4, 500	2, 600	1, 300
Gadsden County		156, 852	49, 724 5, 243	460	8, 264	7, 642	22, 081	6, 179	39, 572	22, 930	4, 989, 981	2, 025, 345	921, 316	278, 165
Prec. 1, Quincy Prec. 2, Hinson School House Prec. 3, Concord	130 34 68	22, 669 4, 193 5, 839	1.436 2.278	73 43	3, 169 134 687	1, 690 315 661	5, 503 865 959	$1,342 \\ 25 \\ 178$	845 687 900	4, 804 731 133	870, 370 127, 300 213, 700	280, 600 59, 500 76, 750	114, 440 37, 650 49, 575	89, 955 2, 890 3, 523
Prec. 4, Havana Prec. 5, Midway Prec. 6, Wetumpka	90 100 83	10, 211 12, 317 11, 753	3, 408 2, 449 3, 248	19 8 10	210 586 390	835 290 420	1, 921 849 4, 400	$137 \\ 1,470 \\ 236$	2, 315 1, 830 2, 750	1, 366 4, 835 299	503, 298 208, 200 340, 250	198, 350 63, 625 166, 425	70, 375 31, 040 90, 600	18, 364 5, 617 22, 546
Prec. 7, Sawdust Prec. 8, Sycamore Prec. 9, River Junction Prec. 10, Mount Pleasant	141 103	16, 578 9, 927	5,670 2,568	50 5	640 427	299 259	1, 637 417	429 5	4,427 2,892	3, 426 3, 354	452,850	147, 925 79, 375	76, 360 41, 483	20, 990 35, 432
Prec. 10, Mount Pleasant	85 123 59	12, 795 9, 701 7, 304	3, 108 3, 953 2, 598 3, 647	160 13	257 241 343	675 238 403	1,967 106 484	1,096 306 S0	4, 340 4, 687 2, 100	1, 102 170 1, 283	284,960 223,775 211,075	81, 360 94, 675 118, 675	85, 885 56, 775 28, 680	16, 708 12, 973 32, 885
Prec. 12, Greensboro Prec. 13, Quincy Prec. 14, Hinson	114 193 43	8, 493 22, 181 2, 891	3, 647 8, 475 1, 553	$\frac{25}{54}$	216 755 209	249 1, 046 262	535 2, 237 201	$582 \\ 243 \\ 50$	2, 907 8, 489 403	1, 283 332 882 213	266, 090 952, 770 158, 100	118, 575 457, 860 81, 650	67, 288 185, 155 36, 010	21, 289 41, 415
Gilchrist County		70, 447	24, 095	186	8, 344	9, 722	6, 200	1, 154	12, 343	8, 403	1, 411, 419	419, 690	272, 715	8, 578 82, 862
Prec. 1, Trenton Prec. 2, Donnie	108 94	16, 226 11, 574	6, 170 4, 277 7, 391	20 30	1, 501 1, 187	2, 434 2, 271	887 745	322 63	485 2,030	4, 407	586, 490 232, 340	177, 550 89, 800	112, 640 64, 925	34, 361 14, 446
Prec. 3, Bell Prec. 4, Williford	$ 145 \\ 59 $	22, 575 8, 210	3,043	20 30 50 17	3, 277 1, 454	2, 820 970	2, 131 1, 042	264 345	6, 235 1, 074	407 265	232, 340 352, 270 94, 135 95, 984	96, 290 23, 615 21, 280	61, 575 14, 840	21,400 5,963
Prec. 5, Osceola Prec. 6, Leggett	44 26	7, 639 4, 223	1, 935 1, 279	$^{8}_{61}$	467 458	708 519	1, 100 295	160	2, 479 40	942 1, 411	95, 984 50, 200	21, 280 11, 155	12, 050 6, 685	$3,582 \\ 3,110$
Glades County ?	131	6, 195	1,038	377	746	1, 546	214	213	401	1, 680	476, 405	162, 250	126, 250	44, 510
Prec. 1, Moore Haven Prec. 2, Citrus Center Prec. 3, Moore Haven	33 9 9	868 142 660	495 30 70	181 20 54	104 53 78	30 1 55	18	9	2	47 14 402	141, 950 15, 955 22, 700	56, 100 6, 600 7, 200	45, 800 5, 450 5, 450	14,790 2,740 3,875
Prec. 4, Palmdale Prec. 5, North La Belle	5 13	340 500	3 10 29	10 26	98 3 59	26 265 2		40 40 55		163 156	14, 200 25, 000 19, 550	2, 700 11, 100	1, 100 7, 300	3, 875 570 3, 525
Prec. 4, Paindale Prec. 5, North La Belle Prec. 6, Moore Haven Prec. 6, Moore Haven Prec. 7, Lakeport Prec. 8, Elderberry. Prec. 10, Citrus Center Prec. 11, Muse	5 23 9	$161 \\ 1, 167 \\ 460$	258 85	62 8	160 151	55 126		32 37	15 14	600 39	76, 900 39, 500	11, 650 22, 950 10, 850	10, 050 18, 750 9, 500	1,425 5,835 3,925
Prec. 10, Citrus Center Prec. 11, Muse Prec. 12, Tasmania	4 6 11	162 400 1,070	4 10 38	1	9 31	106 266 349	46 46 146		69 300	47 191	10, 500 8, 800 20, 850	7, 950 3, 200 4, 450	5, 150 2, 600 3, 100	2,250 950 1,825
Prec. 12, Tasmania Prec. 13, Brighton	4	265				265			********	********	80, 500	17, 500	12, 000	2,800
Gulf County 3 Prec. 1, Wewahitchka	85 36	3,009	799 414	70	247 104	171	884 237		738	100 	129, 166	62, 085 33, 430	47, 115	8, 803 3, 783
Prec. 2, Ewings Still Prec. 5, Dalkeith Prec. 6, Overstreet Prec. 7, Port St. Joe	9 31	521 438 766	89 207 78 11	35 7	42 70 18	33 2 15	15 65 547		334 34 99	8 25 2 5	7, 850 23, 850 9, 745	2, 500 8, 900	$\begin{array}{c} 25,140\\ 2,150\\ 6,850\\ 2,375\end{array}$	870 1,775
Prec. 7, Port St. Joe		323		24	1 13	20	20	1	230		18, 680	4, 850 12, 405	10,600	1,125 750

¹ Of the 8 precincts, 4 reported a total of 5 farms. Not separately reported, in order to avoid disclosures. ⁴ No farms in precincts; 3, White City; or 4, Camp Parkwood.

70220 - 31 - 7

¹ No farms in precinct 9, Buckhead.

NUMBER OF FARMS, FARM ACREAGE, AND SPECIFIED FARM VALUES, BY COUNTIES AND MINOR CIVIL DIVISIONS: 1930—Continued

		ALL	LAND IN FA	ARMS, AI	PRIL 1, 193	O, CLASSII	FIED ACCO	RDING TO	USE IN 192	9	SPECIFIE	D FARM VAL	LURS, APRIL	1, 1930
COUNTY AND MINOR CIVIL	Num- ber of farms		c	rop land	1	P	asture lan	d	Wood- land	All	Farm land			Farm imple-
DIATBION	A pril 1, 1930	All land in farms (acres)	Crops harvested (acres)	Crop failure (acres)	Idle or fallow (acres)	Plow- able (acres)	Wood- land (acres)	All other (acres)	not used for pasture (acres)	other land in farms (acres)	and buildings (dollars)	All farm buildings (dollars)	dwellings (dollars)	ments and ma- chinery (dollars)
Columbia County—			(42,70)	(ucrea)	(ucrea)	(41763)	(46163)	146763)	(46788)	(ucres)	(4011473)	(4011413)	(4011418)	(4011418)
Continued. Prec. 5, Shalmanezer Prec. 6, Fort White Prec. 7, Mikesville Prec. 8, Mason Prec. 9, Lulu Prec. 10, Lake City Prec. 12. Prec. 13. Prec. 14.	84	$\begin{array}{c} 15, 409\\ 24, 561\\ 18, 761\\ 17, 990\\ 4, 012\\ 1, 362\\ 2, 341\\ 8, 513\\ 8, 844\end{array}$	$\begin{array}{c} 4,569\\ 6,772\\ 3,951\\ 5,014\\ 970\\ 196\\ 199\\ 1,923\\ 2,490\\ \end{array}$	146 469 179 97 3 2 4 94 42	4, 989 3, 488 1, 770 2, 628 300 330 2, 311 1, 473	$502 \\ 3, 180 \\ 5, 586 \\ 2, 766 \\ 440 \\ 71 \\ 110 \\ 918 \\ 1, 435$	724 1, 273 1, 304 1, 419 948 518 708 1, 070 1, 799	76 60 373 1,238 31 31 4 481 61	3, 325 8, 592 4, 604 3, 047 547 180 773 1, 166 1, 012	$1,078 \\ 727 \\ 904 \\ 1,781 \\ 760 \\ 64 \\ 213 \\ 550 \\ 532 \\$	248, 955 326, 660 283, 935 327, 310 59, 500 37, 650 48, 660 187, 300 189, 300	$\begin{array}{c} 64,780\\ 95,875\\ 83,010\\ 117,735\\ 14,350\\ 20,900\\ 18,375\\ 57,760\\ 42,825\\ \end{array}$	51,72568,15758,64087,94011,62513,8509,40046,92031,175	$\begin{array}{c} 9,568\\ 31,407\\ 10,335\\ 13,662\\ 1,700\\ 2,700\\ 1,430\\ 6,619\\ 6,165\end{array}$
Dade County		50, 620	23, 673	1, 851	10, 223	3, 671	1, 192	1,070	3,476	5, 464	12, 096, 890	2, 310, 741	1, 441, 725	879, 399
Precinct 1 Precinct 2 Precinct 2 Precinct 4 Precinct 5 Precinct 9 Precinct 10 Precinct 10 Precinct 11 Precinct 16 Precinct 27 Precinct 60 Precinct 65 Precinct 65 Precinct 65 Precinct 65 Precinct 67 Precinct 68 Precinct 67 Precinct 70 Precinct 72 Precinct 73 All other minor civil divs.(50)	21 7 17 29 4 8 17 5 4 9 9 15 33 42 5 5 15 33 106 162 294 15 15 15 15 15 15	$\begin{array}{c} 2, 665\\ 2,77\\ 81\\ 8,756\\ 320\\ 1,207\\ 1,207\\ 144\\ 204\\ 204\\ 204\\ 838\\ 81\\ 139\\ 98\\ 372\\ 2,598\\ 8,81\\ 372\\ 2,598\\ 8,372\\ 2,598\\ 4,178\\ 2,413\\ 3,472\\ 4,786\\ 8,326\\ 2,792\\ 1,089\\ \end{array}$	$\begin{array}{c} 1355\\ 74\\ 49\\ 634\\ 84\\ 517\\ 217\\ 24\\ 11\\ 13\\ 188\\ 86\\ 25\\ 4470\\ 3,861\\ 1,235\\ 1,654\\ 470\\ 2,429\\ 6,087\\ 2,453\\ 793\\ \end{array}$	2 2 1790 5 1 12 12 16 22 5 12 22 69 512 39 7 80 232 2489 100	58 64 7 7,253 7 7 2 112 2 112 4 8 1,221 233 209 250 413 209 250 413 201 40 6	776 45 45 167 9 120 5 335 300 5 300 5 320 9 11 18 309 53 32 21 277 90 31 30 0 283	810 	368 50 3 278 5 210 210 25 25 5 5 5 5 5 5 5 5 5	141 55 	375 37 25 55 13 42 6 	$\begin{array}{c} 320, 450\\ 106, 500\\ 43, 700\\ 218, 050\\ 95, 932\\ 503, 625\\ 67, 000\\ 48, 893\\ 1182, 150\\ 73, 500\\ 372, 500\\ 372, 500\\ 372, 500\\ 372, 500\\ 372, 500\\ 132, 150\\ 649, 250\\ 1, 365, 400\\ 1, 385, 400\\ 223, 350\\ 1, 255, 175\\ 283, 350\\ 1, 225, 175\\ 284, 840\\ 253, 350\\ 1, 255, 120\\ 253, 350\\ 1, 255, 120\\ 253, 350\\ 1, 255, 120\\ 253, 350\\ 1, 255, 120\\ 253, 350\\ 1, 255, 120\\ 253, 350\\ 1, 255, 120\\ 253, 350\\ 1, 255, 120\\ 253, 350\\ 1, 255, 120\\ 253, 350\\ 1, 255, 120\\ 253, 350\\ 1, 255, 120\\ 253, 120\\ 2$	$\begin{array}{c} 84,700\\ 11,100\\ 22,950\\ 55,200\\ 10,500\\ 10,500\\ 6,100\\ 24,750\\ 56,500\\ 56,500\\ 56,500\\ 56,500\\ 51,750\\ 31,750\\ $	$\begin{array}{c} 19,775\\ 5,500\\ 15,350\\ 19,400\\ 15,860\\ 59,050\\ 8,500\\ 8,500\\ 8,500\\ 8,500\\ 8,500\\ 8,800\\ 7,000\\ 13,105\\ 58,00\\ 10,853\\ 58,100\\ 168,750\\ 52,750\\ 333,785\\ 900\\ 169,750\\ 52,750\\ 333,785\\ 900\\ 17,100\\ 40,000\\ \end{array}$	$\begin{array}{c} 39,800\\ 4,520\\ 3,400\\ 21,790\\ 11,106\\ 85,025\\ 2,250\\ 0,817\\ 48,450\\ 10,200\\ 2,035\\ 1,535\\ 3,455\\ 6,000\\ 44,615\\ 31,600\\ 56,750\\ 67,450\\ 56,687\\ 210,847\\ 106,550\\ 14,725\\ \end{array}$
De Soto County	II	\$5, 652	10, 161	410	2,044	1, 225	5, 268	1, 187	9,477	5, 880	7, 301, 820	847, 705	584, 900	237, 926
Prec. 1, Pine Level Prec. 2, Bunker Prec. 3, Owens Prec. 4, Fort Windsor Prec. 5, Brownville Prec. 6, Avant Prec. 8, East Arcadia Prec. 9, West Arcadia Prec. 10, Nocatee Prec. 11, Fort Ogden	20 56 12 75	$\begin{array}{c} 4,050\\ 4,483\\ 0,813\\ 1,390\\ 3,307\\ 1,608\\ 5,586\\ 517\\ 6,746\\ 1,152\end{array}$	$\begin{array}{r} 844\\ 1,595\\ 1,956\\ 168\\ 1,060\\ 206\\ 1,568\\ 139\\ 2,222\\ 403\end{array}$	44 40 59 14 12 1 13 5 172 50	68 24 433 67 320 32 540 63 439 58	130 210 197 73 62 104 153 30 201 65	590 289 398 145 699 505 1, 128 1, 215 299	12 210 79 240 258 350 38	603 3, 532 912 1, 023 328 1, 079 I, 846 154	$1,771 \\ 2,313 \\ 28 \\ 11 \\ 52 \\ 432 \\ 865 \\ 22 \\ 301 \\ 85$	311,000 973,500 1,396,900 841,395 156,900 1,139,805 103,700 1,878,110 311,510	$\begin{array}{r} 36,750\\ 82,960\\ 122,445\\ 30,425\\ 111,375\\ 13,950\\ 168,950\\ 26,500\\ 205,450\\ 45,900 \end{array}$	26, 450 58, 400 80, 950 17, 825 67, 100 8, 700 135, 225 23, 650 128, 425 38, 175	$\begin{array}{c} 11, 485\\ 27, 670\\ 44, 715\\ 2, 455\\ 36, 325\\ 4, 020\\ 40, 335\\ 3, 600\\ 60, 676\\ 6, 645\end{array}$
Dixie County	i	11, 575	2, 482	79	1, 169	1, 553	3, 497	153	1, 649	993	193, 535	90, 265	65, 115	14, 416
Prec. 1, Fletcher. Prec. 2, Oldtown. Prec. 3, Prec. 4, Cross City. Prec. 5, Stelton Prec. 6. All other minor civil divs. (2)1.	18	2,953 2,566 1,713 3,264 102 380 597	1, 141 784 307 143 36 7 64	2 40 17 20	563 293 104 200 9	690 707 71 83 	406 453 575 1,861 	17 56 80	5 133 602 854 55	129 100 37 23 2 373 329	47, 050 56, 365 17, 510 52, 925 2, 285 6, 500 10, 900	20, 200 20, 875 11, 140 28, 250 1, 500 3, 400 4, 900	12, 260 13, 455 7, 700 23, 800 1, 300 3, 000 3, 600	5, 510 4, 536 1, 210 2, 585 575
Duval County		44, 608	5, 373	669	3, 915	2, 599	15, 428	981	11, 784	3,909	7, 522, 200	2, 496, 995	1, 632, 800	360, 606
Prec. 8. Prec. 13-A. Prec. 13-B. Prec. 13-C. Prec. 14-B. Prec. 14-B. Prec. 16- Prec. 16- Prec. 19. Prec. 20-A. Prec. 20-A. Prec. 20-A. Prec. 20-B. Hart Haven Prec. 20-B. Hart Haven Prec. 21. Dinsmore. Prec. 22. White House Prec. 23. Baldwin Prec. 24. Marville. Prec. 25. Prec. 25. Prec. 25. Hogan Prec. 26. Prec. 26. Prec. 27. Arington Prec. 31. Mayport Prec. 33. Mayport Prec. 35. Howard Prec. 35. New Berlin Prec. 36. New Berlin Prec. 37. Hines and	3 3 4 4 93 40 20 28 66 60 20 22 29 125 48 122 85 4 71 18 19 8 20 13	$\begin{array}{c} 148\\ 7\\ 4\\ 93\\ 162\\ 9\\ 723\\ 9, 061\\ 1, 203\\ 1, 203\\ 414\\ 807\\ 7, 537\\ 1, 355\\ 1, 781\\ 1, 355\\ 1, 781\\ 1, 355\\ 1, 781\\ 1, 355\\ 1, 034\\ 3, 105\\ 2, 179\\ 61\\ 1, 725\\ 633\\ 895\\ 2, 238\\ 1, 003\\ 1, 269\\ 2, 144\\ \end{array}$	$\begin{array}{c} 69\\ 2\\ 30\\ 9\\ 9\\ 125\\ 616\\ 286\\ 142\\ 112\\ 200\\ 489\\ 295\\ 180\\ 202\\ 188\\ 409\\ 151\\ 546\\ 377\\ 22\\ 189\\ 151\\ 546\\ 377\\ 22\\ 179\\ 38\\ 70\\ 93\\ 34\\ 165\\ 183\\ \end{array}$	3 4 73 26 6 8 3 46 6 37 55 56 96 90 10 32 13 91 110 12 15 21	42 42 234 56 56 86 104 457 131 273 197 59 140 52 463 697 10 178 697 10 178 697 10 178 697 10 177 24 463 65 65 7 10 7 10 7 10 7 10 7 10 7 10 7 10 7 1	9 3 2 10 10 11 5 251 3 3 251 40 68 96 40 88 96 96 96 96 96 96 96 96 96 96 96 96 96	88 5,365 41 255 5,284 420 280 122 396 614 66 26 295 333 10 626 144	92 16 137 43 151 10 150 150 14 24 4 13 50 5 120 144	10 2 2, 197 149 85 73 164 438 94 797 528 128 243 313 832 618 722 297 427 1, 686 201 421 1, 490	18 2 2 35 205 411 87 67 18 22 212 516 109 88 46 430 127 202 197 33 368 75 1 261 209 64 41 120 127 127 107 120 107 120 107 120 120 120 120 120 120 120 120 120 120	50,000 35,000 9,500 94,500 94,300 94,300 94,300 218,100 218,100 218,100 218,100 218,100 218,100 211,500 211,500 211,500 211,500 211,500 211,500 88,570 88,570 88,570 443,715 443,715 88,700 488,400 172,405 71,600 488,716 88,700 283,750	$\begin{array}{c} 11,500\\ 19,050\\ 3,700\\ 12,500\\ 12,500\\ 12,500\\ 207,700\\ 46,525\\ 24,500\\ 71,200\\ 46,525\\ 24,500\\ 71,200\\ 183,000\\ 181,000\\ 57,350\\ 36,425\\ 334,905\\ 3248,960\\ 312,495\\ 248,960\\ 312,495\\ 201,490\\ 2,550\\ 137,525\\ 331,700\\ 12,650\\ 33,050\\ 8,750\\ 31,700\\ 49,450\\ \end{array}$	$\begin{array}{c} 9,500\\ 16,100\\ 3,500\\ 11,800\\ 19,850\\ 133,425\\ 31,545\\ 17,515\\ 43,600\\ 111,255\\ 43,600\\ 111,255\\ 43,600\\ 111,255\\ 48,300\\ 111,100\\ 222,630\\ 118,150\\ 23,100\\ 212,630\\ 1165,700\\ 225,935\\ 154,450\\ 22,100\\ 105,500\\ 105,700\\ 225,935\\ 154,450\\ 22,100\\ 105,500\\ 105,500\\ 105,500\\ 225,935\\ 154,450\\ 22,100\\ 105,500\\ 105,500\\ 105,500\\ 225,935\\ 154,450\\ 22,100\\ 105,500\\ 225,935\\ 154,450\\ 22,100\\ 105,500\\ 225,935\\ 154,450\\ 22,100\\ 105,500\\ 225,935\\ 154,450\\ 225,935\\ 154,450\\ 225,935\\ 154,450\\ 235,700\\ 235,700\\ 235,75\\ 122,200\\ 235,200\\ 235,200$	$\begin{array}{c} 2, 300\\ 450\\ 460\\ 1, 010\\ 3, 750\\ 1, 550\\ 4, 275\\ 35, 830\\ 26, 3502\\ 6, 180\\ 45, 804\\ 15, 593\\ 8, 740\\ 6, 485\\ 23, 250\\ 6, 485\\ 45, 376\\ 14, 160\\ 40, 725\\ 16, 487\\ 1, 210\\ 17, 610\\ 17, 610\\ 17, 515\\ 9, 825\\ 1, 400\\ 8, 560\\ 6, 100\\ \end{array}$

¹ Frecincis: 7, Hines; and 8, Shamrock.

NUMBER OF FARMS, FARM ACREAGE, AND SPECIFIED FARM VALUES, BY COUNTIES AND MINOR CIVIL DIVISIONS: 1930—Continued

			land in Fa		FIL 1, 1930		ED YCCOH	DING TO	USE IN 192		SPECIFIE	D FARM VAL	UES, APRIL 1	l, 1930
COUNTY AND MINOR CIVIL DIVISION	Num- tær of farms April 1,	All land in farms	C.	rop land	ł		ture land Wood-	All	Wood- land not used for	All other land in farms	Farm land and buildings	All farm buildings	Farmers' dwellings	Farm imple- ments and ma-
	1930	and prior second	Crops harvested	failure	fallow	able	land	other (acres)	pasture (acres)	(acres)	(dollars)	(dollars)	(dollars)	chinery (dollars)
		(acres)	(acres)	(aeres) 1, 601	(acres) SB, B15	(acres) 4,994	(acres) \$4, 885	6, 997	20,086	7, 851	1, 996, 856	518, 325	353, 325	82,741
Eamilton County Pres. 1, Jennings	194	140, 489 23, 453	32, 369 5, 635	240	6,312	646	3,942	2, 578	2, 646 175	1, 459 639	377, 126 476, 860	69, 230 103, 830	56, 735 59, 310	14, 595 27, 435
Prec. 2, Janper. Prec. 2, Janper. Prec. 4, Beinwolt. Prec. 5, Marien. Prec. 6, Cortath Prec. 7, Beilville. Prec. 7, Beilville. Prec. 8, Beakers Mill. Prec. 9, Beakers Mill.	132 48 53 69 67 127	38, 640 7, 361 9, 453 10, 696 7, 672 16, 984 8, 326 14, 969 6, 911	6, 132 1, 725 2, 042 2, 817 2, 558 5, 284 3, 394 1, 457 1, 316	125 207 155 63 272 102 140 60 237	8,049 1,021 2,211 2,513 2,210 3,724 2,845 2,207 1,093	956 493 291 75 1, 565 315 422 231	18, 980 580 4, 307 119 250 1, 534 203 4, 942 28	584 430 100 682 105 1, 858 60 128 477	120 235 3, 376 1, 255 2, 090 1, 309 5, 426 3, 454	2, 985 112 520 347 827 60 327 75	117, 100 119, 665 195, 250 107, 230 220, 650 115, 350 163, 900 94, 725	$\begin{array}{c} 24,535\\ 32,410\\ 02,650\\ 44,430\\ 80,795\\ 33,510\\ 35,875\\ 31,080\\ \end{array}$	18, 500 21, 610 45, 700 38, 980 57, 550 21, 665 19, 775 23, 500	2,, 180 4, 090 5, 491 4, 383 8, 936 6, 254 8, 578 4, 230 3, 749
Hardee County	1,003	54, 508	14, 372	\$97	4,078	2,070	7, 774	682	21, 295	3, 893	7, 175, 480	1,084,960	829, 870	226, 110
Fra: 1. Wauchula. Prec. 2. Wauchula. Prec. 3. Wauchula. Prec. 4. Wauchula. Prec. 5. Fort Green. Prec. 7. Lify. Prec. 7. Lify. Prec. 9. Howing Green. Prec. 1. Lake Branch. Prec. 12. Popast. Prec. 12. Crewsville. Prec. 14. Coldo Springs. Prec. 14. Gardner. Prec. 16. Gardner. Prec. 16. Gardner.	92 143 18 75 45 34 145 50 25 131 45 84 131	1, 271 2, 157 4, 918 206 2, 977 3, 187 4, 639 983 4, 383 2, 442 2, 279 1, 457 2, 562 5, 317 1, 676 4, 082	$\begin{array}{r} 403\\1,104\\2,156\\110\\726\\951\\858\\242\\2,136\\675\\2,178\\551\\946\\856\\242\\2,166\\675\\2,178\\551\\946\\641\end{array}$	1 28 23 5 23 10 49 16 165 22 2 23	159 471 507 10 358 231 428 165 527 211 182 453 28 111 105 129	59 28 66 2 377 135 45 17 17 670 200 200 273 18 182	150 323 02 273 1,145 10 180 400 3,375 381 854 198 443	40 16 28 	$157 \\ 297 \\ 1, 333 \\ 3 \\ 1, 415 \\ 1, 580 \\ 2, 031 \\ 468 \\ 1, 491 \\ 1, 181 \\ 1, 335 \\ 2, 730 \\ 1, 405 \\ 2, 747 \\ 910 \\ 2, 212 \\ 1, 212 \\ 2, 212 \\ 2, 212 \\ 2, 212 \\ 2, 212 \\ 2, 212 \\ 2, 212 \\ 3, 3, 3, 3, 3, 3, 3, 3, 3, 3, 3, 3, 3, $	452 65 482 78 33 16 29 88 180 128 57 1,589 17 185 42 452	256, 950 652, 200 1, 277, 190 92, 900 343, 350 499, 605 362, 050 107, 960 846, 025 199, 100 9, 700 1, 860, 300 164, 900 512, 000 169, 550 231, 700	43,100 112,850 176,000 21,700 47,690 61,350 34,750 18,028 138,170 46,325 21,400 187,300 20,200 80,050 33,800 33,250	$\begin{array}{c} 81,475\\ 95,975\\ 142,700\\ 16,800\\ 34,725\\ 38,326\\ 23,680\\ 14,925\\ 110,210\\ 38,650\\ 16,650\\ 125,375\\ 22,205\\ 59,775\\ 22,6800\\ 25,600\\ \end{array}$	$\begin{array}{c} 4,036\\ 16,375\\ 33,145\\ 3,750\\ 13,995\\ 17,540\\ 10,005\\ 3,260\\ 19,520\\ 7,927\\ 2,080\\ 41,515\\ 11,460\\ 23,077\\ 7,150\\ 11,275\\ \end{array}$
Hendry County	- 149	116, 917	12, 112	230	625	8, 658	1, 181	2, 143	577	95, 841	7, 840, 633	334, 124	74, 440	1, 291, 931
Pres. 1, Clewiston. Pres. 4, Ford Denaud. Pres. 5, Felda. All other minor dvil divs. (3)	- 48	104, 450 2, 152 3, 410 6, 305	11, 108 611 353 40		118 190 189 128	25 623 8, 010	68 3 34 1, 028	60 10 73 2,000	53 436 88	92, 958 1, 262 1, 620 1	7, 126, 100 469, 250 68, 678 176, 605	219, 116 59, 650 21, 808 33, 550	3, 500 32, 350 16, 190 22, 400	1, 272, 516 8, 900 10, 205 310
Hernando County	561	26, 788	7, 867	69	8, 502	1, 895	8, 850	799	9, 748	1, 178	8, 504, 145	659, 886	491, 660	88, 889
Prec. 1, Crocen Prec. 2, Add Prec. 4, North Brooksville Prec. 4, South Brooksville Prec. 5, Bring Lake Prec. 6, Pewell Prec. 9, Hardsatta. Prec. 9, Harris Pend All other minor civil divs. (2)	- 104 - 104 - 149 - 149 - 72 - 24	1, 641 2, 533 2, 643 3, 660 7, 448 3, 495 1, 267 2, 291 710	276 649 1, 043 783 2, 650 631 957 638 230	7 15 87	85 2777 434 266 516 501 168 162 93	279 100 114 531 291 73 121 366 20	63 494 401 783 752 527 42 246 42	10 32 324 100 292 11 5 25	564 913	$ \begin{array}{r} 104 \\ 52 \\ 66 \\ 394 \\ 833 \\ 158 \\ 4 \\ 61 \\ 6 \end{array} $	64, 300 415, 450 665, 650 549, 740 1, 138, 900 190, 105 78, 600 331, 900 69, 500	$\begin{array}{c} 11,870\\ 136,400\\ 162,450\\ 147,365\\ 69,700\\ 68,100\\ 10,666\\ 42,900\\ 10,385\end{array}$	10, 400 65, 600 129, 550 126, 310 60, 020 54, 115 8, 950 27, 825 9, 300	2, 275 13, 340 23, 020 17, 325 11, 366 5, 415 3, 420 11, 828 350
Righlands County		46, 685	18, 589	181	408	478	22, 815	132	8, 824	5, 808	10, 107, 103	665, 165	497, 535	113, 760
Prec. 1, A von Patk. Prec. 2, Sebfing. Prec. 3, De Soto City Prec. 4, Lake Stearns. Prec. 5, Venus. Prec. 6, Hiceria. Prec. 7, Bassenger. Prec. 8, Brighton. Prec. 9, Istokpoga	- 87 28 - 14 - 11 - 10 7	528 1,025 581 442	1,316 99 234 131	9 32 3 5	6 19 7 7	108 28 144 91 83 9 19	349 21, 130 617 377 200 81 61	52	150	2,009 93 491	5,049,523 3,076,405 933,050 583,700 18,050 319,000 72,575 25,150 29,650	309, 525 71, 900 113, 150 37, 050 3, 825 7, 700 18, 825 8, 650 4, 540	75, 675 29, 950 2, 535 5, 350 16, 875 4, 550	49,731 16,779 8,875 17,190 3,215 6,620 6,615 3,575 1,260
Hillsberengh County			-		7,017	4, 918	14, 437	16, 504	12, 081	15, 261	16, 721, 990	3, 113, 009	2, 280, 989	609, 675
Prec. 26, Hyde Park. Prec. 28, Gary. Prec. 29, Gary. Prec. 34, West Tatapa. Prec. 35, Antioch. Prec. 36, Plant City. Prec. 38, Plant City. Prec. 38, Plant City. Prec. 38, Plant City. Prec. 48, Plant City. Prec. 41, Brandon. Prec. 41, Brandon. Prec. 42, Bloomingdale. Prec. 43, Bart. Prec. 44, Keyswille. Prec. 44, Keyswille. Prec. 44, Keyswille. Prec. 44, Rutskin. Prec. 46, Winsuma Prec. 46, Winsuma Prec. 46, Plant City. Prec. 47, Plant City. Prec. 49, Plant City. Prec. 46, Plant City. Prec. 47, Plant City. Prec. 49, Plant City. Prec. 52, Pert Transpa. Prec. 53, Ballast Point	3 8 100 10 - 12 - 10 - 10 - 10 - 112 - 31	9 90 15 4000 2 4 300 2 4 300 4 4 30 1 1 2 2 2 2 2 2 2 2 2 2 2 2 2 2 2 2 2 2	6 6 10 855 877 699 1,914 1,222 1,141 1,222 1,141 1,225 1,143 1,255 300 300 300 300 300 300 300 3	1 - 10 7 - 588 2 - 380 1 - 10 5 - 100 1 - 100	104 186 227 145 504 488 209 134 285 241 514 193 338 139 140	75 19 88 131 394 145 178 256 6 39 200 75 78 39 200 75 78 39 200 75 78 39 200 80 9 9 200 80 9 80 9 80 9 80 9 80		334 91 37 53 54 1,121 977 150 5 164 5 10,907 8	981 322 305 460 50 9 765 	$\begin{array}{c} 2\\ 2\\ 17\\ 159\\ 373\\ 481\\ 270\\ 336\\ 67\\ 134\\ 159\\ 115\\ 88\\ 63\\ 312\\ 128\\ 4,233\\ 312\\ 128\\ 312\\ 312\\ 312\\ 312\\ 312\\ 312\\ 312\\ 312$	$\begin{array}{c} 80, 500\\ 42, 000\\ 43, 100\\ 27, 000\\ 155, 240\\ 434, 950\\ 614, 630\\ 530, 125\\ 911, 600\\ 692, 600\\ 692, 600\\ 692, 600\\ 102, 600\\ 122, 150\\ 122, 120\\ 122$	$19,075 \\ 63,800 \\ 108,476 \\ 88,736 \\ 88,736 \\ 217,720 \\ 114,700 \\ 110,430 \\ 235,210 \\ 22,350 \\ 60,605 \\ 87,305 \\ 116,745 \\ 40,750 \\ 130,495 \\ 82,160 \\ 100,434 \\ 121,055 \\ 1,900 \\ 19,000 \\ 100,434 \\ 1,900 \\ 100,434 \\ 1,900 \\ 100,434 \\ 1,900 \\ 100,434 \\ 1,900 \\ 100,434 \\ 1,900 $	$\begin{array}{cccccccccccccccccccccccccccccccccccc$	6,075 17,744 32,307 21,835 22,022 26,452 5,322 5,325 19,26 3,122 19,26 3,122 19,26 3,122 19,26 3,122 19,26 3,122 19,26 3,122 19,26 3,122 19,26 3,122 19,26 3,122 19,26 3,122 19,26 3,122 19,26 3,122 19,26 3,122 19,26 3,122 19,26 3,122 19,26 3,122 19,26 1
		Precinctar 2;	8; and 6, 2	lears.		- . 0		•••••••••••••••••••••••••••••••••••••••		- 16	46, 200	13,200		76

Precinets: 3, Aripeka; and 7, Kaylon.

NUMBER OF FARMS, FARM ACREAGE, AND SPECIFIED FARM VALUES, BY COUNTIES AND MINOR CIVIL DIVISIONS: 1930-Continued

	1	1							· · ·	1.1.1.1.1.1.1.1.1.1.1.1.1.1.1.1.1.1.1.		Mining CO France (Marsource)	All the first and the second shares	
	Num-	ALI	LAND IN F	ARMS, A	PRIL 1, 19	980, CLASS	FIED ACCO	BDING TO) use in 19	29	SPECIFI	D FARM VAL	LUES, APRIL	1, 1930
COUNTY AND MINOR CIVIL DIVISION	ber of farms April	All land	C	rop land	1	P	asture lan	d	Wood- land	All	Farm land	All farm	Farmers'	Farm imple-
	1, 1930	in farms	Crops harvested		Idle or fallow	Plow- able	Wood- land	All other	not used for pasture	land in farms	and buildings	buildings	dwellings	ments and ma- chinery
Hillsborough County-		(acres)	(acres)	(acres)	(acres)	(acres)	(acres)	(acres)	(acres)	(acres)	(dollars)	(dollars)	(dollars)	(dollars)
Prec. 54, Citrus Park Prec. 55, Magdalene Prec. 56, Lutz Prec. 57, Sulphur Springs Prec. 57, Sulphur Springs	106 47 99 16 9	3, 893 3, 345 2, 325 129 438	1, 243 973 988 30 19	70 31 9	269 225 66 58 51	198 1, 090 11 1	420 58 42	15 15 14	482 25 4	1, 196 928 1, 191 40	1,003,625 532,100 963,900 62,190	174, 100 96, 925 159, 790 24, 630	126, 780 56, 975 133, 825 13, 400	31, 205 20, 065 18, 978 2, 275
Prec. 59, Thonotosassa Prec. 60, Dover Prec. 61, Seffner Prec. 62, Mango Prec. 63, Oak Park Prec. 64, Palm River	$ \begin{array}{r} 110 \\ 221 \\ 136 \end{array} $	5, 370 4, 800 3, 846 1, 818 1, 380 589	2, 686 1, 367 1, 341 347 775 76 17	58 37 53 21 17	127 510 717 174 41 15 26	126 96 249 236 313 28	88 124 903 312 678 136 153	414 56 112 159 6 173	116 567 1, 516 402 184 100	156 1, 268 315 660 19 92 44	18,000 1,422,400 716,495 770,700 258,375 572,450 148,975	2,000 220,375 149,515 209,660 68,300 54,200 75,900	1, 525 178, 475 113, 598 154, 670 33, 700 29, 600 36, 905	850 60, 176 48, 224 22, 875 10, 175 14, 540 12, 632
Prec. 65, Gardenville Prec. 60, Johnstons School House	23	87 1, 607	306		20 51		********	1, 250	40	4	26, 000 65, 390	5, 000 12, 550	3, 000 9, 845	150 5, 110
Prec. 67, Seminole Heights Prec. 68	3 15 4	10 221	3 88 17		10	2 58	24	5	8	5 28	2, 300 159, 375	1, 050 28, 935	850 19,100	430 4, 145
Prec. 69, Belmont Heights Prec. 72, N. E. West Tampa All other minor civil divs.(32)	25 8	28 420 85	98 54	2 5	88	67	17		31	11 117 26	18,000 133,100 114,750	4, 950 53, 200 29, 420	4, 200 28, 700 20, 900	300 4, 645 795
Holmes County	1, 569	115, 827	53, 380	1,044	6, 196	1, 864	7, 366	2, 178	26, 997	16, 604	2, 858, 020	970, 052	680, 122	136, 620
Prec. 1, Hickory Hill Prec. 2, Sandy Creek. Prec. 3, New Hope Church Prec. 4, Leonia Church Prec. 5, White Water Prec. 6, Mount Zion Church.	108 39 84 53 71 107	7, 890 3, 660 7, 587 4, 235 4, 402 5, 813	3, 252 1, 107 2, 991 2, 067 2, 943 3, 965	108 21 13 79 29 6	381 117 197 89 266 234	89 70 165 50	200 2, 037 125 7 18	65 34 204	2, 888 2, 176 1, 586 1, 183 932	916 135 394 642 225	147,60053,800159,25566,785142,900154,000	58, 350 20, 600 44, 957 19, 500 55, 800	38, 980 16, 350 34, 762 12, 625 39, 650	6, 117 3, 290 8, 010 3, 838 7, 020
Prec. 7, Live Oak Prec. 8, Ponce de Leon	68 81	5, 812 4, 405 6, 617	1,852 1,923	37	535 566	91 180	40 235	52 381	1, 290 2, 207	1, 570 545 1, 088	154, 200 135, 880 157, 069	49, 400 52, 970 73, 045	38, 750 39, 835 39, 900	4, 063 12, 073 6, 052
Prec. 9, Hurricane Creek Prec. 10, Newton Prec. 11, Westville	95 93 55	6, 617 8, 309 7, 848 6, 378	3, 729 3, 748 1, 359	10 15 41	123 408 456	526 23 268	2, 880	824 23 99	714 304 1.630	63 3, 327 2, 330	211, 705 161, 596 133, 825	67, 350 41, 150 40, 405	47, 630 27, 375 26, 360	11, 889 4, 864 4, 640
Prec. 10, Newton Prec. 11, Westville Prec. 12, Bonifay Prec. 13, Moores Mill	52 51	2, 987 5, 903	1, 589 2, 252	15 99	$\begin{array}{c} 207 \\ 165 \end{array}$	78 59	143 242	40 6	822 2, 041	93 1, 039	98, 200 89, 785	34, 750 25, 340 40, 200	27,825 17,125	4, 575 2, 850
Prec. 14, Bay View Prec. 15, Bridge Creek Prec. 16, Union	61 27 54	4, 715 2, 436 2, 904 3, 585	2, 590 688 1, 314	21 29 196	101 144 311		128 124	23	1, 875 1, 147 723	428 171	117, 400 40, 805 77, 350	40, 200 14, 575 33, 475	25, 875 11, 100 24, 525	5, 948 2, 635 3, 220
Prec. 17, Esto Prec. 18, Eleanor Prec. 19, Williams School	57 88	8, 585 5, 887	2, 227 4, 165	90	35 158	5 50	158 281	717	1, 159 41	1 385	100, 800 216, 560	44, 150 58, 475	31,650 37,725	5, 600 11, 252
House Prec. 20. Izagora	100 47	7, 617 2, 410	3, 496 1, 191	106 37	280 235	15 53	178 5	123 8	1, 747 718	1, 672 163	186, 750 69, 000	54, 260 28, 800	86, 410 20, 250	8,065 3,270.
Prec. 21, Noma Prec. 22, St. Johns Church Prec. 23	49 61 68	3, 311 3, 282 3, 378	2,008 1,382 1,542	37 55	132 494 562	35 46	253 62 55	82 45	290 1, 108 416	628 132 657	76, 525 130, 200 130, 530	28, 800 18, 350 57, 025 42, 125	13, 520 40, 925 30, 975	3, 397 7, 667 6, 285
Indian River County	425	47, 022	7, 728	505	2, 653	881	28, 6 40	135	4, 246	2, 234	6, 424, 875	750, 540	548, 515	146, 083
Prec. 1, Roseland. Prec. 2, Schastian. Prec. 3, Wabasso Prec. 4, Quay Prec. 5, North Vero Prec. 6, Vero Prec. 7, Oslo Prec. 8, Fellsmere.	11 35 40 98 56 105 36 44	107 1, 793 31, 696 3, 179 2, 548 3, 616 2, 879 1, 204	$\begin{array}{r} 46\\ 433\\ 1,500\\ 1,318\\ 898\\ 1,941\\ 864\\ 728\end{array}$	142 49 233 18 46 4 13	1 247 449 713 327 431 346 139	6 435 7 16 290 65 62	9 25 28, 505 6 77 18	90 7 22 6 10	83 698 593 824 956 332 595 215	18 242 75 71 811 493 1,005 19	58, 500 500, 525 900, 050 782, 150 1, 142, 000 1, 756, 300 798, 850 486, 500	19, 450 95, 400 103, 900 75, 030 144, 700 165, 435 52, 025 94, 600	17, 800 51, 850 69, 115 61, 550 111, 150 116, 350 39, 400 76, 300	1, 675 15, 339 41, 855 18, 563 12, 585 27, 210 11, 550 17, 306
Jackson County	8, 802	329, 992	163, 017	2,010	17,967	19, 177	80, 857	3, 749	74, 126	19, 089	7, 359, 083	1, 947, 854	1, 540, 592	433, 686
Prec. 1, Forks Creek Prec. 2, Campbellton Prec. 3, Kynesville	69 425 147	6, 596 28, 609 10, 481	3, 201 17, 834 5, 003	231	179 1,228 878	63 1, 401 1, 239	495 483 56	1 154 1	2, 476 6, 480 1, 987	181 798 1, 314	127, 130 549, 957 217, 725	29, 620 123, 384	19,770 81,960 29,213	9, 622 24, 303 - 9, 341 - 38, 530
Prec. 4, Richter Prec. 5, Mulberry Grove	174	11, 235 4, 602	6.557	56 5	314	73 59	607 532	65 143	2,081	1, 532	268, 310 72, 170	36, 550 82, 700 24, 950	57, 250 18, 350	3, 130
Prec. 3, Kynesville. Prec. 4, Richter. Prec. 5, Mulberry Grove. Prec. 7, Rocky Creek. Prec. 8, Shady Grove. Prec. 9, Carpenter. Prec. 10, Dellwood. Prec. 11, Neals Landing. Prec. 12, Friendship. Prec. 13, Greenwood. Prec. 14, Graeville. Prec. 16, Cottondalc. Prec. 16, Coupass Lake.	220 51 97	16, 604 6, 219 11, 552	2, 066 8, 478 2, 528 4, 308	24 33	919 227 437	1, 780 498 72	1,606 419 860	297 47 8	2, 102 2, 283 5, 653	1, 398 234 214	268, 310 72, 170 558, 182 183, 533 230, 336 255, 326	188, 488 56, 175 64, 675	81, 500 30, 700 46, 025	22, 976 7, 280 15, 269
Prec. 9, Carpenter Prec. 10, Dellwood	82 194 189	16, 977 24, 129	5, 304 9, 358	5	488 1, 627	110 3, 206	1,912	1, 127	8, 900 6, 680	263 822	292, 140	62, 750 91, 970 75, 700	46,025 47,425 61,135	15, 269 13, 210 21, 787 28, 155 36, 230
Prec. 12, Friendship Prec. 13, Greenwood	296 167	17, 712 23, 380 23, 721 25, 469	7, 791 14, 331 14, 328	144 105 937	636 1, 667 2, 699	1, 495 625 1, 441	3, 276 1, 827 1, 429	488 175	3, 308 3, 309 2, 374	574 1, 516 838	275,090 553,565 335,765	15, 700 152, 525 81, 625 284, 210 80, 620 166, 800 13, 550 60, 785 20, 019 19, 625	52, 185 106, 505 55, 211	16, 326
Prec. 14, Graceville Prec. 15, Cottondale Prec. 16, Sneads	377 235 286	25, 469 13, 828 26, 414	16, 104 7, 899 11, 735 1, 167 4, 107	12 54 310	753 1, 269 587	401 736 2,361	2, 584 1, 109 5, 741	248 24 717	2, 374 4, 843 2, 128 783	524 1, 109 4, 180	335, 765 998, 405 314, 003 527, 950 92, 300 158, 010	284, 210 80, 620 166, 800	55, 211 212, 160 59, 020 120, 025	52, 185 21, 915
Prec. 18. Bascom	96	2,848 5,618	1, 167 4, 107	22	36 131	10 313	10 527	10 32	1, 602 242	13 244	92, 300 158, 010	13, 550 00, 785	5 525	82, 085 6, 895 5, 912
Prec. 19, Cypress	60 31 134	4, 169 2, 516 9, 022	2, 256 1, 499 4, 289	15 26	288 142 567	125 75 30	108 7 121	7	1, 168 771 2, 595	229 1, 894	847, 500 219, 050	20, 019 19, 675 42, 875	41, 865 12, 725 14, 750 33, 788	5, 572 2, 200 5, 901
Prec. 22, Cove Springs Prec. 23, Parramore Prec. 24, Hasty Band	53 139	5, 026 16, 896 3, 074	1, 954 5, 294	15	94 1,406 202	1, 300 1, 384	888 3,459 900	6 127	430 4, 268 925	355 943	110, 750 214, 230	85, 875 73, 553	15, 810 54, 110	17, 335 18, 538
Prec. 22, Alord. Prec. 23, Alord. Prec. 23, Cove Springs. Prec. 24, Hasty Pond Prec. 24, Hasty Pond Prec. 25, Allance. Prec. 26, Silver Lakc. Prec. 27, North Marianna.	33 99 9	9,019 680	1, 047 3, 581 207	7	704 32	76	151	53	4, 164 386	290 48	88, 592 206, 210 19, 350	12,975 90,800 1,950	9, 175 59, 000 1, 160	2, 055 11, 975 285
100. 27, North Marianna	61	3, 536	1, 291	Ű	457	304 i	446	20	441	571	115, 325	23, 105	14, 300	4, 714

.

NUMBER OF FARMS, FARM ACREAGE, AND SPECIFIED FARM VALUES, BY COUNTIES AND MINOR CIVIL DIVISIONS: 1930-Continued

													TIPS ADDIT	1 1070
	Nam	<u>\$14</u>	LAND IN F	a Bibes, ai		io, classist			USE IN 191	20	BPECIFIC	U FARM VAL	UES, APRIL	1900
COTUTT AND MANOR (ITH. THTIMOS	ber of farms A pril 1, 1990	All land in farms	Crops	rop land Crop	Idie or	Ploy-	sture kan Wand-	All	Wood- land not used for	All other iand in farms	Farm land and buildings	All farm buildings	Farmers' dwellings	Farm imple- ments and ma- chinery
		(utres)	harvested	(herer)	ladera (acres) .	ntsir (aares)	kazvá (neres)	othor (acros)	pasture (acres)	(acres)	(dollars)	(dollars)	(dollars)	(dollars)
Jeffersen County	1, 994	134, 239		1, 540	17, 194	D. 693	0, 896	2,486	80, 590	10, 380	8, 557, 537	922, 078	637, 352	161, 987
Proc. 1. Ashville. Prec. 2. Linious Mill	84 137	17, 266 13, 684	4, 880 8, 630	28	3. 4洲	2. 200	2, 664 2, 094	38 479	4, 194 1, 657	267 898	334,450 930,982	96, 250 142, 200	50, 245 90, 300	13, 294 18, 877
Martin of Manufacture	133	11. 298 7. 246	4, 620 1 5, 383	225	2, 484 1, 1994 3294	2, 924 754 261	682 144	528	3, 076 696	285 434	178, 100 112, 415	59, 953 38, 920	42, 682 30, 542 43, 080	18,877 7,703 11,545 18,970
Proc. 4. Wheeler. Proc. 5. Liayd. Proc. 6. Mantheelle. Proc. 7. Driften	143 64 80	11, 348 6, 460 10, 338	5, 963 2, 470 2, 622	688 201 63	390 967 1, 597	484 281 779	1, 083 303 235	739 816 25	2, 284 822 3, 889	1, 794 430 937	293, 500 321, 165 302, 615	64, 460 99, 290 87, 465	75, 975 66, 275	12,200 20,005
Prec 5, Austila Prec 9, Lament Prec 10, Wanhonsh	187	14, 468 6, 469	1, 329 3, 185	55 71	1, 282 367	3890 4457	323 849	283 70	T, 709 431	$1,232 \\ 1,249$	200, 250 158, 845	66, 445 35, 985 81, 210	43, 088 26, 560 59, 500	13, 282 2, 995
Pres. 15, Wainseasu Pres. 11, Wastess Pres. 12, Strickland	24 171 98	13, 268 11, 419 2, 884	8, 370 4, 372 1, 914	17 34	1, 712 2, 296 464	1, 1986) 2018 201	1. 319 340 1(#)	198	2,660 2,572 600	$ \begin{array}{r} 462 \\ 1,597 \\ 775 \end{array} $	306, 215 319, 900 99, 100	109, 450 40, 450	79, 280 29, 825	21, 106 17, 400 4, 610
Lafayette County		64, 417	16, 394	2016	19, 184	8, 899	11, 185	658	16, 470	2, 281	1, 105, 185	320, 850	220, 810	79, 336
Pres. 1, Day Pres. 2, Mays	142 75	19, 635 13, 882	5, 346 3, 680	67 70	4,080 1,810	1, 748	8, 145 2, 363	245 183	3, 935 2, 709	899 144	831, 750 231, 885	95, 750 67, 675	68, 275 43, 810	28, 302 14, 558
Pres. 2, Albon. Pres. 4, Brassford. Pres. 5, Steinhaldhee	123 160	10, 266 14, 608 1, 956	1, 748 2, 100 274	184 5	4, 615 2, 125 590	2, 343 2, 408 2, 310 300	3, 728 1, 501 418	230	4, 347 3, 834 645	302 902 34	226, 000 281, 600 33, 950	67, 875 77, 200 12, 350	48, 400 51, 000 9, 325	12, 626 21, 100 2, 750
Lake County	1, 991	127, 087	\$1, 085	491	7, 049	5, 646	8, 899	8, 880	85, 884	\$1, 133	81, 963, 594	3, 100, 276	2, 350, 270	405, 491
Pres. 1, Astor Pres. 2, Abtoma Pres. 8, Pakley	18 67 62	609 6, 963 7, 613	46 1, 193 331	10 10	7 999 973	17 319 164	9 2, 494 369	345	137 1, 492 4, 910	193 477 292	52,040 631,850 254,500	12,095 102,940 51,425	10, 775 88, 695 88, 675	185 20, 448 14, 355
Pres. 4, Cassia Pres. 4, Sorvento	33) 438	2, 649 18, 619	2299	17 15	111 372	177	165 183	20 69	2, 795 15, 400	294 450	204, 300 2, 055, 000	85, 185 117, 521	31, 360 91, 640	4,955 26,832
Pres. 6, Eustis Pres. 7, Umetila Pres. 8, Grand Island	1988	7, 605 6, 997 2, 201	2, 142 2, 141 1, 248	58 23 30	524 164 134	208 208 107	249 305 214	2, 025 48 20	1, 317 1, 134 261	666 2, 074 178	2,008,700 1,677,150 1,038,000	422, 820 242, 350 119, 400	304, 550 210, 525 89, 600	82, 765 13, 255 13, 560
Pres. 9, Lisbon. Pres. 10, Leesburg	44 358	2, 798 12, 679	715 4, 358	22 13	132	1, 879 712	28	80	375 39	924 6, 730	693, 400 3, 726, 275	78, 350 618, 150	64, 850 545, 900	12, 112 28, 275
Pres. 11, Lady Laks. Pres. 12, Okabampka Pres. 13, Yalaha	188 187 41	2, 258 3, 228 1, 741	936 1, 848 777	9 10 26	122 1, 325 38	99 163 69	29 722 435	87 8	43 588 1,630	963 569 754	439, 300 458, 055 1, 167, 500	90, 900 72, 000 88, 875	65, 400 29, 800 54, 850	21, 875 27, 600 33, 375
Pres. 14, Massuite. Pres. 15, Clermont.	90 130	8, 192 12, 983	1, 444 3, 112	6	147 119	219 104	250) 150	26 133	71 2, 100	2, 985 7, 130	337, 250 2, 460, 650	87, 625 236, 900	73, 590 159, 500	18,867 36,640
Pres. 16, Montverde. Pres. 17, Astatula Pres. 16, Lake Gem.	19	2, 794 839 4, 128	1, 200 242 214	81 16	123 65 70	33 79 84) 09 2, 194	5 20	804 364 566	389 43 90	1, 176, 130 170, 700 172, 500	102, 600 6, 835 29, 650	44, 850 3, 400 21, 800	14,090 2,550 3,000
Prec. 19, Tarares Prec. 20, Mount Dora Prec. 21, Howey	關	1, 697 1, 854 5, 869	788	24 19	60 50	89 178	20 18	270 77	407 132	488 466	727, 385	56, 300 222, 500	45, 910 171, 490	8, 560 8, 105
Pres. 22, Minneola Pres. 23, Groveland	- 49 143	1, 288 8, 885	5, 108 632 1, 828	10	284 85 444	129 1 249	100 10	20) 5 78	35 160 464	183 207 2,506	8, 695, 959 398, 750 936, 650	39, 750 9, 800 112, 585	6, 450 7, 600 80, 885	30, 495 4, 135 17, 442
Proc. 25, Pruitland Park	:	4, 289	1, 447	- 44	139	358	6	4	100	2, 082	772, 150	148, 770	109, 175	12, 015
Les County	\$1	28, 134 4, 632	<u>6, 661</u> 1, 945	398 78	1, 497	885 87	4, 289	578 57	981 101	1, 315	5, 563, 515	789, 615	469, 465	184, 400
Pres. 2, Olga Pres. 3, Buskingham	28	1, 907 1, 208	484 729	5	168 127	13 68	315 238	51	28 18	27	401, 300 633, 000	70,050 52,400	81, 500 33, 550 35, 950	26, 135 5, 375 10, 670
Pres. 4, Bayshere. Pres. 5, New Prospect. Pres. 6, The	識	1, 313 1, 431 286	245 618 152	42	91 21 45	138 35 16	691 69 197	119 169 15	20 423	167 76 114	216, 375 204, 400 164, 150	46, 140 35, 900 35, 600	80, 450 19, 150	6, 205 13, 570
Pres. 9	1 14	449 612 703	1148	4		20	M	100		43	283, 500 546, 500	59, 450 3, 500	27, 650 37, 600 3, 500	4, 780 8, 345 6, 024
Pres. 11, Long. Pres. 12, Esters.	. 42 . 13	1,692 731	881 687 372	29 76 4	4.1 113 201	24	10 75 4	60 2	97 43	. 12 648 42	606, 500 387, 700 483, 000	37, 115 71, 550 85, 600	20, 400 28, 400 44, 825	24, 415 81, 235 16, 780
Proc. 13. Boudta Springs Proc. 15. Pinetand Proc. 16. Sanitai	4	712 104 223	327 129 61	25 2	164 14 52	61	7	5	180 10	5 17	\$21,400 72,000 27,050	82, 810 11, 700	54, 660 5, 900	13, 840 5, 200 1, 700
Pres. 19 Pres. 29	4	40 305	10	2		26				107 8 24	30, 300	22, 300	12,700 18,100 11,680	1.715
Pres. 21. Bedroelia All other minor sivil diva. (4)).	. 8	198	61 19			*******	55 10		18		24,000 7,000	3,050	2,750	5, 426 2, 275 710
Loon County	i norecenterio	148, 840	42, 648	811	19, 395	11, 787	16, 211	2, 458	48, 323	27, 287	3, 844, 395	1, 015, 291	617, 599	163, 790
Proc. 1, Morbine. Proc. 2, Mannings Proc. 3, Sills Pipe.	113	9, 202 12, 736 5, 162	2, 209 3, 098 2, 817	960 333 67	1, 781 3, 254 736	482 28 538	1, 690 61 340	796		592 3, 143	$214,725 \\ 236,049$	77,150		7, 500 6, 340
Pros. 4. Microsoftis	- TX	25, 663 4, 696	6, 423 2, 369	· · 66 135	1,279 327	4,651 272	4, 975 473	125 2	422 7,359 689	242 154 358	110, 520 423, 700 111, 001	86,740	74,055	4,965 16,876 4,356
Pres. 6. Chaires. Pres. 7. Pres. 8. Bradfordville	. 128 . 129	11,448 12,981 31,797	5, 791 3, 697 2, 552	81 7 80	1, 774 4, 333 838	540 388 335	1, 539 276 509	109 100 24	935 3, 600	$721 \\ 1,322$	550, 360 251, 770	73,465	58, 308 30, 750	13,847 18,780
Press, Branners and an and a second s	, 前行 一般	4, 880 14, 309	2, 304	28	830 687	374 140	315 788	192 248	13, 684 903 6, 624		487, 577 163, 716 207, 560	141, 745 56, 511 78, 745	31 026	18, 237 3, 651 7, 453
Press. 54	感激	10, 227 3, 109 4, 731	1, 563 1, 728 1, 609	42	1, 2014 272 570	1,586 1,6335 158	2,682 482 447	278 81 67	742	650 100	516, 952 195, 575	151,720	43, 550	25,054
Pres. 15. Pres. 16. Wasstrille Pres. 17. Spring Hill Pres. 18. Electrony		5, 974 5, 187	1,406	24	682 1, 879	343 339	1,006 140	3996		185	105, 185 67, 790	40,070	8,800 29,400	1, 443 8, 135 4, 290
All other minor civil dive. (6)	8. B	5, 137 1, 319		64 3		105 23	1, 127 111	280	1. 382	956	66, 100	27.875	23,050	5,455
- K 1/96	n netrikan ditak ditakan ditaka Analah ditakan d	14, M. Jaw	nandy 2.50 (JAP	ieiva; Billi	11.15。路谷镇	i litango.			3 197	ecinete: 1	2, 13, 19, 20, 4	nd 01		

² Precincts: 12, 13, 19, 20, and 21.

NUMBER OF FARMS, FARM ACREAGE, AND SPECIFIED FARM VALUES, BY COUNTIES AND MINOR CIVIL DIVISIONS: 1930-Continued

	Num-	ALL	LAND IN F.	ARMS, A	PRIL 1, 19	30, CLASSI	FIED ACCO	RDING TO	O USE IN 19	29	SPECIFIE	D FARM VAL	UES, APRIL	1, 1930
COUNTY AND MINOR CIVIL DIVISION	ber of farms April 1, 1930	All land in farms	C Crops harvested	rop land Crop failure	l Idle or fallow	Plow-	sture lan Wood-	A11	Wood- land not used for	All other land in	Farm land and buildings	All farm buildings	Farmers' dwellings	Farm imple- ments and ma-
		(acres)	(acres)	(acres)	(acres)	able (acres)	land (acres)	other (acres)	pasture (acres)	farms (acres)	(dollars)	(dollars)	(dollars)	chinery (dollars)
Levy County 1	900	97, 361	33, 422	617	11, 474	14, 090	18, 985	4, 910	10, 059	3, 854	2, 798, 818	556, 243	402, 945	119, 643
Prec. 1, Bronson Prec. 2, Levyville Prec. 3, Otter Creek (Ellzey).	35 78	3, 617 9, 836	762 2, 853	78 5	1,162 1,588	64 665	1,059 3,239	12 354	$317 \\ 679$	163 453	60, 400 155, 645	22,000 28,800	18, 700 21, 235	4, 530 4, 963
Prec. 3, Otter Creek (Ellzey)- Prec. 5, Lebanon- Prec. 6, Montbrook-	14 5 47	2, 256 637 4, 099	457 58 1,493		586 105 411	23 18	970 10	82 6	73 429	65 11	32,620 7,200	$ 6,100 \\ 2,550 $	3,750 1,600	830 710
Prec. 7, Williston	250 63	22, 974 7, 714	9, 746 3, 414	188	2, 113 798	$ \begin{array}{r} 688 \\ 3,412 \\ 1,117 \end{array} $	1, 033 6, 400 314	130 140 533	$ \begin{array}{r} 69 \\ 1,152 \\ 715 \end{array} $	269 11 635	103, 100 1, 009, 456 056, 370	40, 100 198, 203 52, 650	24, 950 136, 515 36, 700	10, 715 30, 369 10, 020
Prec. 9, Sumner Prec. 10, Judson Prec. 11, Raleigh (Shell Pond)	4 146 64	215 16, 241 5, 564	43 6, 281 2, 392	90 35	15 1,382 935	75 4, 388 213	$\begin{array}{c} 65 \\ 1,375 \\ 1,126 \end{array}$	670	1, 623	635 17 432	3,500 315,482	1,050	900 70,430	50 26, 475
Prec. 12, Red Hollow Prec. 13, Chiefland Prec. 14, Inglis	35 69	4, 282 8, 146	2, 392 1, 331 2, 306 170	70 105	705 746	416 1, 239	340 1, 123	405 173 589	107 1,061 1,139	351 186 899	98, 325 44, 910 145, 070	35,820 13,340 28,725	30, 920 9, 555 23, 590	10, 700 2, 522 5, 674
Prec. 14, Inglis Prec. 15, Janney Prec. 16, Gunntown (Gulf	15 56	1,177 8,982	1,755		431 346	7 1,605	275 1, 546	1, 726	$237 \\ 1,742$	57 262	31, 400 96, 090	9,445 17,725	5, 575 14, 625	$4,260 \\ 3,525$
Hammock) Prcc, 17, Tidewater	8 11	970 651	233 128	28 12	13 138	158 4	60 	90 	390 326	43	28, 050 11, 200	3, 800 3, 525	1, 830 2, 070	2, 3 10 1, 990
Liberty County Prec. 1, Rock Bluff (Oak	272	41, 414	5, 796	164	2, 851	851	22, 729	205	1, 767	7,051	548, 811	183, 750	123, 175	34, 824
Grove)	65 90	7, 291 9, 305	1, 090 2, 713	13	675 628	150 78	4, 634 4, 544	75	270	729 997	76, 610 235, 000	25, 125 75, 100 11, 085	19, 850 52, 645	6, 480 17, 870
Prec. 3, Orange Prec. 4, Hosford (Coe Mills) Prec. 5, Chesters School	36 22	5, 199 11, 154	660 593	3 25	109 413	461 155	3, 841 4, 785	130	45 1,408	80 3, 645	51, 046 75, 370	11,085 17,870	9, 235 12, 860	1, 855 5, 125
House Prec. 6, Telogia Prec. 7, Sumatra	11 18	3, 788 2, 093	178 320	123	391 364	7	2, 656 373		44	563 856	84, 300 16, 375 51, 110	6, 350 6, 820	4, 900 4, 660	$1,800 \\ 669$
All other minor civil divs. (2) ²	25 5	1, 444 1, 140	199 37		111 160		1, 181 765			3 178	51, 110 9, 000	18, 050 3, 350	16, 075 2, 950	100 725
Madison County	1, 428	170, 855	56, 069	1, 526	26, 443	10, 635	8, 380	1, 582	45, 399	11, 871	3, 158, 452	1, 062, 740	639, 385	189, 582
Prec. 1, Madison Prec. 2, Ellaville	271 32 99	35,474	13, 419 1, 200 3, 390	302 29	3,390 1,067	6, 044 30	2,019 20	340	2,560 1,359	7,400 184	1, 011, 320 51, 800	363, 650 14, 100 71, 400	166, 300 10, 850 52, 710	70, 185 1, 193
Prec. 3, Norton Creek Prec. 4, Moseley Hall Prec. 5, Greenville	110 194	11,686 9,914 24,868	3, 300 3, 453 7, 311	$159 \\ 199 \\ 274$	$1,932 \\ 1,245 \\ 2,432$	2, 263 364 3, 023	1, 635 817 546	384 288	2, 049 3, 404 10, 668	258 48 326	213, 045 138, 835 403, 985	71,400 30,565 103,600	52,710 19,200 63,900	1, 193 8, 978 8, 250 23, 553
Prec. 8, Hamburg. Prec. 7, Cherry Lako. Prec. 8, Pinetta (Withla-	164 130	18, 830 13, 632	5, 949 5, 582	158 111	3, 445 2, 028	1, 748 1, 955	537 252	55 51	6, 565 3, 265	375 388	293, 340 310, 295	115, 805 132, 325	81, 485 90, 600	20, 829 21, 578
Free, 9. Tuten (Harmony)	$ 154 \\ 115 $	19,683 12,101	5, 268 3, 780	38 31	5,059 1,514	1, 524 93	992 25	75	5, 814 6, 505	913 153	291, 163 150, 325	94, 045 61, 550	67, 680 40, 310	16, 269 4, 261
Prec. 10, Hixtown Prec. 11, Macedonia Prec. 12, Winquepin	45 86 28	5, 904 11, 995 2, 879	1, 572 4, 487 658	$213 \\ 12$	1,296 1,746 1,289	370 2, 079 144	1, 233 258 46	10 329	900 1,613 697	$523 \\ 1,270 \\ 33$	84, 344 179, 500 30, 500	61, 550 10, 350 58, 200 7, 150	4, 425 35, 950 5, 975	1, 351 12, 500 635
Manatee County		32, 275	10, 566	765	3, 113	1, 182	4, 135	1, 876	6, 097	4, 541	10, 083, 822	1, 535, 668	1, 087, 120	339, 681
Prec 1 Palmetto		1,949 2,260	1, 399	71 36		50 22	15	19	6	303	1, 928, 632 145, 300	116, 143	92, 100 24, 825	23, 730
Prec. 2, Oak Knoll. Prec. 3, Duette (Dry Prairie)_ Prec. 4, Myakka Head	43	1,898	876 377	37	111 30		120 	197	$1,179 \\ 1,346 \\ 591$	338 28 122	54, 650 83, 200	34, 325 16, 110 15, 675	11,950	6, 835 7, 345 5, 785
Prec. 5, Manatee Prec. 6, Bradentown Prec. 8, Sandy	100	4,020 580 997	969 196 181	$ \begin{array}{r} 75 \\ 24 \\ 2 \end{array} $	422 352 85	59 3 7	1, 510 2 54	296 160	270 494	419 3 14	1, 558, 550 383, 900 39, 300	15,675 180,200 99,000 5,435	10, 415 139, 275 78, 390 3, 640	28, 465 11, 065 3, 035
Prec. 9, Ellenton Prec. 10, Palma Sola	78 49	3, 586 1, 078	1,724 406	128 42	225 350	20 12	185 8	545 63	436	323 152	1, 567, 555 665, 650	128,050 108,075	34, 400 80, 790	55, 042 31, 290
Prec. 11, Parrish Prec. 12, Terra Ceia Prec. 15, Gillette	69 64 101	2,737 877 3,359	784 548 1,034	110 38 81	273 96 349	57 57 412	1, 149 540	59 2 188	14 120	305 122 635	553, 145 680, 680 638, 005	86,600 135,175 122,735	60, 700 96, 625 97, 695	16, 655 39, 290 24, 529
Prec. 16, Oneco. Prec. 17, Myakka City Prec. 19, Bradentown All other minor civil divs. (4) ³	115 38 26	3, 184 1, 783	1, 605 253	56	142 92	285	331 103	58 220	377 952	330	1, 204, 175 74, 150	261,970 10,225 211,150	151, 325 7, 665 193, 775	75, 790 3, 600
All other minor civil divs. (4) ³	26 12	515 2, 087	134 156	21 27	96 263	29 163	49 30	12 57	60 207	114 1,184	474, 400 32, 530	211,150 4,800	193, 775 3, 550	5, 000 2, 225
Marion County		204, 467	58, 410	2,051	28,072	19, 668	37, 448	11, 006	32, 688	17, 124	11, 958, 644	2, 397, 812	1, 573, 405	576, 406
Prec. 1, Ocala Prec. 2, Reddick Prec. 3, Flemington	76 176 90	9,614 8,881 6,594	2, 561 4, 648	73 80 25	777 2, 102 888	489 393 1,085	3,726 930 948	416 10 56	1,342 452 977	230 266 437	1, 293, 800 331, 125 169, 800	146,750 76,250 55,975	109, 250 63, 300 34, 325	40, 270 18, 765 9, 330
Prec. 4, Cotton Plant Prec. 5, Romeo	39 27	5,011 5,376	2, 178 1, 352 1, 528 460	1 93	615 1, 296	880 643	851 638	486	655 817	79 81	115, 800 98, 000 248, 856 493, 020	27,400 17,475	16,500 12,925 14,175	7,158 5,015
Prec. 7, Shady Grove	22 137 86	8, 104 13, 469 5, 093	1 3.969	35	500 1,585 641	58 1,325	1,086 2,231 225	1,533 1,286	2,394 1,023 587	2,069 2,015 699	248,856 493,020 415,280	102, 650 102, 690 100, 585	14, 175 69, 173 85, 375	5, 565 30, 210 14, 781
Prec. 2, Roddick Prec. 3, Flemington Prec. 4, Cotton Plant Prec. 5, Romeo Prec. 6, Camp Izard Prec. 7, Shady Grove Prec. 9, Lake Weir. Prec. 9, Lake Weir. Prec. 11, Grahamville Prec. 12, Balt Springes	26 46	3,199 9,444	1,486 549 1,787	170 33 175	232 1,094	1,285 251 60	1,930	62 3,610	177 770	1, 793 18	350, 900 775, 000	146, 730 76, 250 55, 975 27, 400 17, 475 102, 650 100, 585 72, 350 72, 800 54 400	42,550 49,850	12,990
Prec. 12, Salt Springs	34 3 44	4, 537 168 3, 079	490	14	463 34 471	363 2 203	783	276	1, 664 99 48	484 4	235, 300 4, 000 168, 125	54,400 1,500 45,700	42,950 1,150 32,625	11, 578 950 12, 185
Prec. 14, Orange Springs Prec. 15, Linadalo Prec. 16, Cinadalo	28 11	3,185	460	84 84	150 286	550 268	1,812 254	100	1,078	100	85,300 384,792	8,925 34,880	6, 565 20, 590	3,189 18,800
Prec. 17, Anthony Prec. 18, Martin	135 68 121	8, 181 10, 085 11, 372	1,744 2,856	77	749 905 2,079	342 1,353 896	171 3,262 3,302	41	573 1, 324 383	4, 311 211 141	379,050	126, 260 101, 185 160, 875	70,910 79,940 90,710	67, 465 28, 074 44, 550
Prec. 11, Grahamville Prec. 12, Salt Springs Prec. 13, Fort McCoy Prec. 14, Orange Springs Prec. 15, Linadalo. Prec. 16, Citra. Prec. 17, Anthony Prec. 19, Weirsdale. Prec. 19, Wirsdale. Prec. 20, Blitchton Prec. 21, Belleview	85 91	5,427 10,866	3.046	1 10	509 482	71 2,074	1,526	195	637 3,015	341 432	1, 231, 650 273, 475	239,000	153, 575 42, 338	54, 200 25, 983
¹ No farms in precin		U 5,207 Bdar Kevs			•	615 dias: and	406	1] 1,163		478, 450 ; 13, Cortez; 1			

¹ No farms in precinct 4, Cedar Keys.

* Precincts: 7, Waterbury; 13, Cortez; 14, Anna Maria; and 18.

NUMBER OF FARMS, FARM ACREAGE. AND SPECIFIED FARM VALUES, BY COUNTIES AND MINOR CIVIL DIVISIONS: 1930—Continued

		all.	LAND IN F	anda, al	PRII, I, 191	19, CLA991	TRE ACCO	riang t e) USE IN 191	219	SPECIFIEI) FARM VAL	UES, APRIL	, 1930
COUNTY AND MINOR CIVIL DIVISION	Nam- ber of farms April 1,	All Javari	, 1999 - 1999 - 1999 - 1999 - 1999 - 1999 - 1999 - 1999 - 1999 - 1999 - 1999 - 1999 - 1999 - 1999 - 1999 - 199 1999 -	rop land		Pa	sture lan		Wood- land not msed for	All other land in	Farm land and buildings	All farm buildings	Farmers' dwellings	Farm imple- ments and ma-
	7990	(819709)	Crops harvested (acres)	Crop Isiltare (scree)	idle or fallow (acres)	Plow- able (ccres)	Wood- hand (ccres)	other (acres)	(acres)	farms (acres)	(dollars)	(dollars)	(dollars)	chinery (dollars)
Marion County- Continued Pres 27, McInkoult Pres 28, Pedro Pres 28, Dagmeilon Pres 26, Candler Pres 26, Candler Pres 26, Candler Pres 28, Levon Pres 28, Levon Pres 28, Levon Pres 30, Martel Pres 30, Martel Pres 31, Patrond Pres 33, Assatzla	1000 100 100 100 100 100 100 100 100 10	50. 2266 2. 2866 2. 487 6. 3 16 7. 3460 9650 1. 7764 4. £932 7. 5294 3. 811 3. 811 7. 6898	3. 1021 1. 1082 3985 3980 2. 1087 1. 2087 1. 4983 2. 2087 1. 4983 2. 2087 1. 4983 1. 1. 10965	148 30 9 118 23 119 42 13 17 29	798 308 175 1991 1984 1,984 1,954 1,954 1,954 1,959	1, 125 355 846 468 185 185 464 65 185 464 658 115 855	632 304 952 114 437 486 1,386 1,486 1,386 1,667 2,387 2,387 865	219 3 1,791 42 183 65 110 143 31	1,716 95 306 4,485 999 113 406 726 1,369 376 213 2,702	1, 347 141 145 193 99 784 138 185 71 239	574, 122 105, 900 41, 800 140, 274 618, 750 15, 600 71, 510 206, 670 109, 800 235, 360 163, 400 201, 605	136, 700 34, 550 22, 825 97, 800 53, 440 4, 450 24, 175 92, 755 35, 515 55, 060 51, 355 46, 785	$\begin{array}{c} 03,130\\ 25,150\\ 17,500\\ 34,200\\ 35,420\\ 2,800\\ 19,150\\ 02,015\\ 28,520\\ 35,935\\ 40,625\\ 35,834 \end{array}$	24, 880 6, 220 7, 020 13, 003 19, 615 1, 550 3, 177 14, 650 2, 358 12, 010 12, 400 11, 615
Martin County	1690	7, 377	8, 047	705	615	393	491	206	670	1,450	1, 355, 835	299, 080	151, 775	74, 355
Proc. 1, Jehnen Prec. 2, Staart. Prec. 3, Staart. Prec. 6, Hoke Sound. Prec. 6, Hoke Sound. Prec. 7, Tropical Farms. Proc. 3, Ludian Town.	10 20 20	763 438 521 397 600 1, 020 1, 350 2, 453	259 206 93 187 280 446 262 1, 339	16 51 108 5 35 265 265	82 89 85 47 27 87 189 169	1 1 4 41 125 151	15 2 1 61 23 50 339	18 3 85 100	48 54 78 9 19 297 165	396 73 296 44 224 112 210 95	218, 300 78, 300 62, 830 120, 850 104, 700 184, 550 257, 300 329, 005	24, 350 12, 800 17, 750 52, 600 14, 725 49, 805 90, 950 36, 100	$11,770 \\ 9,950 \\ 15,100 \\ 26,550 \\ 10,650 \\ 36,905 \\ 22,000 \\ 18,850 \\ 11,700 \\ 15,100 \\ 15$	$10,075 \\ 2,550 \\ 4,000 \\ 10,325 \\ 4,565 \\ 16,860 \\ 12,925 \\ 13,055$
Monroe County	48	1, 859	432	13	70	5			452	857	289, 600	85, 050	65, 850	2, 810
Prec. 15, Upper and Lower Metacumbe Prec. 16, Key Large All other minor civil dive. (15).	7 33 3	124 1, 709 25	4 6 403 7	7	6 68 7				78 374	857	60, 800 204, 300 24, 500	29, 400 38, 850 16, 800	28, 800 31, 550 5, 500	10 300 2, 500
Natural County	464	67, 495	4, 402	236	807	667	8, 552	1, 461	47, 578	8, 802	1, 411, 425	575, 875	379, 915	85, 949
Prec 1 Prec 2. Prec 3. Chaster. Prec 5. Yukee Prec 6. Evergreen Prec 7. Kings Ferry. Prec 9. Lessis Prec 9. Automatic for the second Prec 10. Railinged Prec 11. Calladan Prec 12. Ecns Prec 13. Brycowilla. Prec 13. Brycowilla. Prec 13. Brycowilla.	24 29 8 44 20 20 20 20 20 20 20 20 20 20 20 20 20	1, 557 881 1, 777 19, 522 1, 275 2, 969 4, 642 3, 469 24, 562 3, 469 24, 562 3, 469 24, 562 3, 469 1, 369	$\begin{array}{c} 37\\ 178\\ 208\\ 207\\ 72\\ 580\\ 124\\ 624\\ 504\\ 1,963\\ 792\\ 65\\ 241\\ \end{array}$	3 18 3 65 74 28 4	58 71 8 44 130 14 36 215 183 27	27 66 55 10 19 33 341 81 5	509 128 676 2,629 419 881 6960 62 104 781 960 146 573	500 199 110 145 44 24 154 285	495 10 296 15,183 733 874 2,177 3,894 1,360 13,951 8,184 8,184 8,184	$\begin{array}{c c}13\\272\\349\\1,230\\7\\64\\134\\826\\412\\223\\43\\215\end{array}$	$\begin{array}{c} 16, 100\\ 79, 700\\ 05, 200\\ 219, 800\\ 17, 100\\ 75, 200\\ 47, 000\\ 52, 650\\ 236, 425\\ 408, 350\\ 161, 550\\ 11, 600\\ 80, 850\\ \end{array}$	$\begin{array}{c} 7,400\\ 44,000\\ 21,600\\ 8,100\\ 12,400\\ 12,400\\ 130,200\\ 130,200\\ 169,225\\ 56,100\\ 7,250\\ 15,200\\ \end{array}$	5,200 38,400 16,875 22,000 7,000 35,750 10,300 13,915 79,170 102,930 31,540 5,450 11,385	2,300 8,000 5,255 10,945 1,675 5,310 2,275 5,335 15,294 24,706 4,805
Okabosa County		74, 499	27, 116	697	\$, 890	2, 946	18, 467	2, 013	13, 182	6, 408	8,009,825	582, 855	399, 321	132, 640
Pres. 1, South Baker Pres. 2, North Baker Pres. 3, Beaver Creek Pres. 4, Cid Walton Pres. 5, Lasmel Hill Pres. 7, Blackmain Pres. 9, Blackmain Pres. 9, Blackmain Pres. 9, Black Creek Pres. 11, Desrhard Pres. 12, Garden City Pres. 13, Desrhard Pres. 13, Corate City Pres. 13, Corate New City Pres. 14, Corate New City Pres. 15, Crest New City Pres. 18, Pranklin Pres. 18, Pranklin	124 45 129 179 46 179 46 179 197 197 197 197 197 197 197 197 197	7, 243 3, 141 1, 989 1, 088 1, 088 1, 088 1, 088 3, 796 1, 266 1, 266	8, 545 5, 606 1, 339 2, 144 1, 802 2, 144 1, 802 1, 600 426 11, 120 800 800 500	20 50 19 3 10 9 25	224 60 49 62 1, 549 227 239 150 447 176 315 20 211	\$47 911 58 210 143 15 204 40 125 135 45 45 45 45 45 288	1,094 5,496 1,012 1,087 1,034 108 2,365 50 3,318 429 	163 173 10 585 277 20 312 1 129 30 	1, 043 1, 053 1, 674 1, 417	216 357 55 6 4,350 108 60 178 727 65 19 130 75	218,675 414,180 67,220 46,000 817,850 95,350 143,100 60,575 277,300 22,900 4,550 63,900 33,650 152,850 25,800 34,975	55, 830 76, 230 14, 695 12, 875 86, 355 34, 000 45, 640 26, 150 103, 855 4, 300 20, 880 20, 880 20, 880 20, 880 9, 650 9, 640	22, 375 75, 155 3, 140 2, 050 14, 715 10, 985 28, 800 4, 875	19,500 22,958 7,625 3,985 12,811 6,444 12,673 2,690 16,966 2,182 335 3,057 3,350 11,825 1,725 1,340
All other miner civil dive. (7) Okoeshabee (county	289		171 2,047	1.692	516	1, 196	300 1,004	12,266	- 275 919	8, 572	31,450	9, 730 255, 125		
Pres. 1, Port Dram Pros. 2, Bassenger	24		220	34	46 41	165 218	277	160	. 557		754,035	14, 400	215, 450 12, 700	49,851
Proc. 3, Pottara Proc. 4, Oksewholsee. Proc. 5, Utopia. Pros. 6, Ragio Bay Proc. 7	18 107 13	438 22, 191 396 1, 793	174 685 71 881 258	21 487 30 885	41 17 158 29 47 178	218 25 270 79 292 137	303 56 302 9 4 20	20	77 8 25	103 8,348 58 47 16	50, 010 41, 000 317, 425 30, 500 111, 500 148, 900	21, 500 15, 100 128, 750 11, 550 15, 400 48, 425	13, 450 112, 000 9, 000 12, 650	4, 195 3, 070 17, 435 2, 650 10, 000 4, 000
Orange County		and a second	28, 23)		8, 978	2, 292	5,219	25, 603	19, 783	16, 791	29, 024, 803	4, 063, 348	2, 866, 942	576, 617
Pres. 1. Searth Crianda Pres. 2. North Orlando Pres. 3. North Orlando Pres. 4. South Orlando. Pres. 4. Winher Park Pres. 6. Mastlond. Pres. 7. Lockbort. Pres. 7. Lockbort. Pres. 8. Fairville. Pres. 8. Clarensa. Pres. 14. Ocees.		1, 613 1, 257 1, 357 1, 326 2, 734 1, 649 1, 649 2, 638	1, 043 297 445 430 547 833 690 304 1, 549 H 2, 565	20 19 20 1 20 1 20 1 20 1 20 1 20 1 20 1	09 72 50 85 22 810 101 101 101 425	49 90 83 225 113 57 120 71 69	46 37 126 345 171 192 134 161 79 219	21 63 19 11 176 145 85 13 100	137 26 129 498 101 68 400	83 325 370 232 459 361 260 352	066, 795 781, 000 1, 452, 195 608, 003 341, 160 932, 400	187, 785 170, 135 163, 275 109, 300 370, 450 125, 925 86, 840 68, 030	160,050 115,300 121,400 61,100 292,150 90,122 62,550 46,380	11, 760 18, 074 18, 035 26, 020 24, 611 12, 275 11, 140

NUMBER OF FARMS, FARM ACREAGE, AND SPECIFIED FARM VALUES, BY COUNTIES AND MINOR CIVIL DIVISIONS: 1930—Continued

		ALL	LAND IN F.	ARMS, A	PRIL 1, 193	0, CLASSIE	IED ACCOI	IDING TO	USE IN 192	29	SPECIFIE	d farm vai	UES, APRIL	1, 1930
COUNTY AND MINOR CIVIL DIVISION	Num- ber of farms April	All land	c	rop land	1	Pa	sture lan	d	Wood- land	All	Farm land			Farm imple-
	1, 1930	in farms	Crops harvested	Crop failure	Idle or fallow	Plow- able	Wood- land	All other	not used for pasture	other land in farms	and buildings	All farm buildings	Farmers' dwellings	ments and ma- chinery
Orange County-		(acres)	(acres)	(acres)	(acres)	(acres)	(acres)	(acres)	(acres)	(actės)	(dollars)	(dollars)	(dollars)	(dollars)
Continued, Prec. 11, Winter Garden Prec. 13, Oakland Prec. 14, Gotha Prec. 14, Gotha Prec. 16, Windermere Prec. 16, Apopka Prec. 17, Bay Ridgo Prec. 18, Zellwood Prec. 19, Tatt Prec. 20, Pine Castle Prec. 21, Couway Prec. 22, Union Park Prec. 23, Bithlo	95 118 73 62 24 175 29 120 15 40	$\begin{array}{c} 4,759\\ 17,040\\ 6,474\\ 1,556\\ 1,382\\ 6,878\\ 1,746\\ 6,001\\ 1,385\\ 1,462\end{array}$	2, 908 3, 886 2, 379 921 951 1, 980 377 2, 173 127 373	20 12 13 18 8 38 	77 635 91 73 107 327 42 132	71 110 54 7 29 115 84 61 95	26 604 250 77 74 381 31 6 39	39 20 1, 188 2 2 8 57 1, 014 146	943 10, 996 1, 756 98 311 174 381 1, 341 1, 341 50 442	675 777 743 360 38 4, 167 538 2, 265 114 222	2, 252, 130 5, 439, 897 764, 126 529, 500 2, 453, 800 408, 650 2, 459, 424 78, 100 571, 750	194, 180 308, 203 75, 861 59, 000 66, 080 420, 693 35, 050 520, 001 19, 350 98, 350	$115, 100 \\ 166, 850 \\ 52, 985 \\ 53, 000 \\ 12, 700 \\ 265, 350 \\ 26, 875 \\ 450, 250 \\ 17, 000 \\ 75, 750 \\ 240, 800 \\ 800 \\ 100$	45, 549 83, 920 26, 080 7, 150 12, 400 28, 710 3, 500 57, 391 4, 880 23, 085
Prec. 24, Christmas Prec. 25, Barton Falls Prec. 26, East Orlo Vista Prec. 27, West Orlo Vista	40 10 4 17	4, 262 2, 626 416 3, 176 22, 256 236 1, 521	1, 616 334 103 245 75 13 988	33 40 10 32 	115 428 30 63 6 330	243 140 12 204 22	1, 164 637 142 111 35 99 33	404 58 20 22,007 5	180 134 349 67 21	$ \begin{array}{r} 507 \\ 855 \\ 119 \\ 2, 152 \\ 44 \\ 119 \\ 134 \end{array} $	1, 679, 700 349, 400 24, 000 218, 750 169, 000 27, 500 650, 500	389, 925 95, 420 7, 000 41, 100 6, 400 10, 525 34, 550	240, 800 75, 450 5, 800 22, 780 5, 350 3, 900 17, 500	25,035 44,055 9,457 115 16,230 1,525 300 6,254
Osceola County	497 	75, 608 1, 178	4, 566	398 	1, 171 53	2, 723 214	49,971	9,009	3, 046 78	4,724	3, 759, 625	691,705	463, 220	130, 136
Prec. 2, Shingle Greek Prec. 3, Campbell Station Prec. 4, St. Cloud Prec. 5, Deer Park Prec. 6, Kenansville Prec. 7, Kissimmee. Prec. 9, Iokosee Prec. 10, Lokosee Prec. 11, St. Cloud Prec. 12, Holopaw	49	2, 325 43, 931 3, 295 5, 336 1, 370 8, 027 5, 360 1, 623 2, 796 228	$\begin{array}{c} 120\\ 480\\ 591\\ 318\\ 54\\ 93\\ 1, 193\\ 469\\ 13\\ 400\\ 761\\ 761\\ 74\end{array}$	11 33 63 2 104 34 19 14 9 58 7	53 154 131 265 5 75 180 39 2 99 168	150 135 164 50 1,209 522 14 254 11	213 856 41, 241 1, 258 100 13 1, 762 4, 103 245 180	158 8 174 516 4,952 7 3,037 92 58 7	459 882 529 369 22 467 207 33	298 207 744 182 223 1,028 243 94 110 389 1,110 96	$\begin{array}{c} 224, 150\\ 394, 015\\ 349, 180\\ 260, 000\\ 123, 000\\ 79, 325\\ 1, 112, 910\\ 347, 505\\ 2, 550\\ 316, 660\\ 535, 530\\ 14, 800\\ \end{array}$	69, 170 51, 675 32, 900 58, 400 49, 530 16, 080 249, 050 39, 350 1, 150 23, 950 96, 650 3, 800	$\begin{array}{c} 38, 195\\ 41, 500\\ 26, 500\\ 42, 150\\ 16, 950\\ 9, 225\\ 163, 500\\ 28, 150\\ 500\\ 16, 000\\ 77, 825\\ 2, 725\\ \end{array}$	$12,761 \\ 12,310 \\ 7,040 \\ 13,700 \\ 2,805 \\ 2,035 \\ 29,925 \\ 17,700 \\ 150 \\ 9,415 \\ 20,590 \\ 1,705 \\ 1,705 \\ 12,761 \\ 12,761 \\ 12,761 \\ 13,700 \\ 1,705 \\ 12,761 \\ 12,761 \\ 13,700 \\ 13$
Palm Beach County	874	34, 576	13, 182	2, 740	4, 717	8, 536	604	987	5, 487	3, 393	6, 294, 689	1, 241, 575	589, 035	499, 703
Prec. 1, Jupiter Prec. 4 Prec. 17 Prec. 18 Prec. 20 Prec. 21 Prec. 24 Prec. 24 Prec. 24 Prec. 24	40 3 5 8 4 21 13	2, 674 75 40 116 8 146 17 4	646 5 18 22 5 18 36	$ \begin{array}{r} 118\\3\\4\\7\\2\end{array} $	451 52 18 1 29 5	3 48 79	360 24	858	94	144 15 4 89 3 44 12	510, 800 63, 000 76, 000 262, 000 18, 500 112, 400 114, 700	132,57849,20018,52545,00016,00059,95042,200	76, 200 42, 700 15, 600 28, 500 15, 000 39, 550 27, 300	43,770 1,050 1,500 12,650 25 6,962 9,825
poluxo Prec. 25, Boynton Prec. 26, North Delray Beach Prec. 28, South Delray Beach Prec. 31, Boca Raton Prec. 31, Boca Raton Prec. 32, Canal Point Prec. 36, Canal Point Prec. 36, Pahokee Pres. 37, Chesen	40 94 92 91	$\begin{array}{r} 446\\ 3,143\\ 1,270\\ 972\\ 1,112\\ 225\\ 1,022\\ 6,380\\ \end{array}$	64 138 596 573 8 227 804	34 19 60 42 38 128 5	228 303 483 313 486 2 45	120 2, 668 26 	20	1 30 60	7 20 5, 298	15 21 15 185 304 113	87, 500 284, 837 157, 000 92, 275 109, 600 119, 600 217, 975 1, 020, 000	55, 450 60, 992 37, 150 20, 650 5, 650 60, 400 49, 450 207, 500	49, 225 35, 125 28, 150 13, 500 3, 850 6, 800 81, 750 10, 000	2,400 15,553 22,575 17,260 18,404 3,300 4,585 16,160
Proc. 35, Canal Point Proc. 36, Pahokee Proc. 37, Chosen Proc. 38, Bello Glade Proc. 38, South Bay Proc. 40, Ritta All other minor civil divs.(18).	29 17 21	1, 586 6, 017 1, 187 1, 695 517 1, 544 4, 227	1, 241 4, 496 599 1, 047 327 585 1, 074	263 978 432 437 114 44 12	4 63 15 139 41 899 1,140	68 135 36 20 15 100		2	3	78 410 6 33 15 1 1,886	446, 800 1, 404, 077 275, 000 183, 200 106, 900 208, 450 424, 275	43,025 165,655 36,800 9,900 11,500 9,450 104,550	$\begin{array}{c} 26,310\\ 100,795\\ 24,330\\ 4,900\\ 3,100\\ 5,200\\ 1,150\end{array}$	32, 991 112, 458 24, 750 30, 590 10, 430 11, 240 101, 225
Pasco County Prec. 1, Slaughter	[36, 834 774	10,064	806	4, 728	1,738	5,000 46	569 35	7, 602	6, 833 393	4, 977, 575	906, 050 5, 400	668, 320 375	149,788
Proc. 2, Triby Prec. 4, Pasadena. Prec. 5, Richland. Prec. 6, Zephyrhills. Prec. 7, Wesley Ohapel. Prec. 9, Bay Head. Prec. 9, Bay Head. Prec. 10, San Antonio. Prec. 11, Pasco.	6 50 103 70 31 9 42 32 94 30	$\begin{array}{c} & 714\\ 1,368\\ 2,607\\ 4,671\\ 2,350\\ 592\\ 792\\ 1,414\\ 4,660\\ 5,006\\ 1,849\\ 1,264\\ 371\\ 1,769\\ 436\end{array}$	236 39 994 1,761 362 130 185 491 823 1,088 308 304 91 324 742 70	72 71 130 93 5 1 14 46 59 20 56 22	1,235 250 315 389 85 174 422 568 223 158 10 3 128	22 85 231 163 122 31 36 381 31 57 42 57	237 502 225 77 489 78 130 1,208 759 224 92 224 92	177 23 47 11 40 32 5 15	196 759 844 24 57 2,010 1,309 268 350 10 	597 950 227 138 27 529 587 361 245 100 197 44 839 41	33,776 301,700 737,150 206,900 97,050 16,400 201,805 309,000 624,830 78,800 228,200 31,100 131,500 826,900 30,600	6,900 63,400 137,580 60,835 38,000 6,250 28,780 48,650 152,390 12,620 5,785 19,200 8,000 8,950	$\begin{array}{c} 5,675\\ 50,160\\ 114,415\\ 40,345\\ 25,250\\ 4,600\\ 18,455\\ 34,675\\ 98,855\\ 9,995\\ 3,520\\ 17,100\\ 4,500\\ 44,250\end{array}$	$\begin{array}{c} 1,025\\ 1,225\\ 7,845\\ 21,710\\ 6,005\\ 6,75\\ 2,480\\ 9,981\\ 11,125\\ 27,982\\ 2,475\\ 2,083\\ 375\\ 1,226\\ 25,250\\ 2,937\\ 1,760\end{array}$
Prec. 12, Greenfield Prec. 13, Hudson Prec. 14, Odessa Prec. 16, Elfers Prec. 16, Crystal Springs Prec. 17, New Port Richey Prec. 18, Myrtle Prec. 19, Dade City Prec. 20, Bianton Prec. 21, Lacocochee Prec. 22, Zephyrhills Prec. 23, Port Richey	15 25 25 25 25 22 56 5	$\begin{array}{c} 235\\ 235\\ 1,588\\ 1,141\\ 1,181\\ 933\\ 1,303\\ 106\\ \end{array}$	102 657 341 370 281 339 26	16 5 17 132 19	27 60 271 179 69 105 6	12 21 59 63 50 271 4	10 50 9 5 120 446	10 4 26 121 19 4	2 90 452 387 154 17 1	56 701 9 134 6 87 65	93, 800 93, 800 315, 980 204, 460 165, 250 51, 500 154, 150 23, 200	16, 520 31, 700 29, 800 41, 800 32, 390 11, 250 72, 950 6, 900	11, 725 22, 050 23, 250 36, 560 27, 800 6, 275 53, 150 6, 300	1,750 6,850 4,655 6,965 1,070 4,100 100
Pinellas County		31, 321	12,909	264	2, 243	1, 212	2, 547 96	907 79	7,004	4, 235	15, 855, 650 163, 600	1,827,160	1, 263, 490	309, 807
Prec. 8. Prec. 10, Seminole Prec. 12, Anona Prec. 13, Cross Bayou	35 7 15 53 63	446 25 444 1, 756 1, 997	61 15 229 998 955	6 10 60 3	89 64 36 61	138 16 46 77	10 53 183	20 3	8	37 123	60, 100 420, 000	11,500	7,800 56,600 67,600	26, 262

99

Â.

NUMBER OF FARMS, FARM ACREAGE, AND SPECIFIED FARM VALUES. BY COUNTIES AND MINOR CIVI DIVISIONS: 1930-Continued

		etter and a service of the service o	land in Fa			. CLASSIV					SPECIFIEI	FARM VAL	UES, APRIL 1	, 1930
entry and missing CPVI. Lordmenn	Nam- ber of farms April	Ali land	- 1 (martine and an addition of the Constantion	rop isod)yayatan) manton argenye	sture kutel		Wood- iand not	All other land in	Farm land and buildings	All farm buildings	Farmers' dwellings	Farm imple- ments and ma-
	1, 1950	is fatros (acres)	Crops harvesled (scree)	Crop Linne (scres)	Idie or failtow (acres)	Piow- able (<i>aerer</i>)	Wond- land (acres)	All other (ecres)	used for pasture (acres)	farms (acres)	(dollars)	(dollars)	(dollars)	chinery (dollars)
Presilias Coursty Continued. Pres. 14, Largo Pres. 14, Badiear. Pres. 18, Badiear. Pres. 29, Duanschur Pres. 29, Duanschur Pres. 29, Duanschur Pres. 22, Palm Harbor Pres. 23, Wall Springs Pres. 24, Tarpen Springs Pres. 25, Tarpen Springs Pres. 26, Tarpen Springs Pres. 28, Tarpen Springs Pres. 28, Pres. 29, Pres. 20, Pres. 49, Pres. 40, Pres. 40, Pres. 40, Pres. 40, Pres. 44, Pres.	词	1, 384 3, 722 6, 22 2, 725 3, 448 3, 6, 652 4, 385 4, 3	863 2, 695 1, 627 1, 628 1, 687 1, 68	209 12 12 25 25 25 25 24 4 4 4 4 4 1 23 13 8 14 6 1 28 30 7 7 11	50) 506 24 96 1979 19 300 6 199 209 20 8 8 24 25 26 24 25 24 24 25 24 24 25 24 24 25 24 25 25 24 36 24 19 20 20 20 20 20 20 20 20 20 20 20 20 20	31 187 22 23 29 68 33 33 11 17 19 2 2 15 5 1 1 15 15 1 1 8 8 26 6 6 6 6 6 8 7 8 8 7 8 8 7 8 8 7 8 7 7 9 7 9 9 9 9	48 161 355 312 141 211 42 16 5 52 11 19 19 100 20 79 20 79 20 79 20 79 20 79 20 79 20 79 20 79 20 76 80	15 5 6 582 69 69 69 69 15 15 15 15 15 15 15 40 40 40 40 40 40 40 40 40 40 40 40 40	135 220 8 462 752 3,353 26 73 73 41 41 41 41 41 41 30 118 4 4 324 238 24 238 1	222 399 67 585 1, 188 330 93 217 4 30 124 1 10 5 7 22 24 30 120 120 127 177 9 9 89 17	$\begin{array}{c} 1, 005, 700\\ 2, 190, 600\\ 329, 000\\ 1, 175, 300\\ 1, 393, 600\\ 271, 500\\ 105, 300\\ 138, 600\\ 23, 500\\ 138, 600\\ 91, 500\\ 144, 500\\ 90, 000\\ 91, 500\\ 145, 600\\ 91, 500\\ 220, 000\\ 96, 000\\ 145, 800\\ 220, 000\\ 56, 100\\ 220, 000\\ 576, 900\\ 230, 000\\ 55, 100\\ 74, 300\\ \end{array}$	$\begin{array}{c} 105, 175\\ 219, 800\\ 46, 400\\ 129, 450\\ 129, 450\\ 144, 500\\ 153, 950\\ 84, 000\\ 18, 350\\ 17, 750\\ 46, 475\\ 7, 100\\ 32, 000\\ 39, 750\\ 11, 000\\ 9, 860\\ 18, 175\\ 25, 500\\ 16, 000\\ 9, 860\\ 97, 575\\ 31, 350\\ 9, 000\\ 24, 475\\ 6, 250\\ 6, 20, 500\\ 17, 000\\ 20, 500\\ \end{array}$	$\begin{array}{c} 79,075\\ 171,960\\ 28,000\\ 98,760\\ 103,000\\ 104,750\\ 50,350\\ 14,230\\ 14,230\\ 14,230\\ 14,230\\ 4,200\\ 4,200\\ 21,800\\ 14,875\\ 9,300\\ 7,650\\ 12,850\\ 8,350\\ 11,530\\ 11,530\\ 11,530\\ 11,530\\ 12,850\\ 11,530\\ 12,850\\ 12,950$	$\begin{matrix} 14, 125\\ 18, 895\\ 7, 675\\ 18, 105\\ 28, 440\\ 30, 225\\ 16, 140\\ 5, 285\\ 4, 255\\ 4, 255\\ 4, 265\\ 2, 439\\ 3500\\ 4, 300\\ 6, 780\\ 2, 515\\ 960\\ 6, 780\\ 2, 5495\\ 1, 100\\ 2, 160\\ 14, 485\\ 6, 295\\ 3000\\ 15, 125\\ 3000\\ 15, 125\\ 2, 200\\ 4, 915\\ \end{matrix}$
Pulk Granty	4, 667	818, 545	82, 815	1, 184	12, 673	5, 770	151, 309	6, 694	30,001	28, 103	74, 808, 889	6, 206, 818	4, 485, 549	1, 317, 726
Prec. 1, Brewster. Prec. 2, Fort Meade. Prec. 3, North Bastlow. Prec. 4, Mettalla. Prec. 5, North Bastlow. Prec. 6, Aubarnalaie. Prec. 7, Green Pond. Prec. 9, Bradley Junction. Prec. 10, Socialization Lakeland Prec. 11, Winber Haven. Prec. 12, Winber Haven. Prec. 13, Manas. Prec. 14, Hankelland Prec. 14, Hankelland Prec. 14, Hankelland Prec. 14, Hankelland Prec. 15, Muther Haven. Prec. 18, Manberry. Prec. 28, Haines City. Prec. 28, Manberry. Prec. 28, Manberry. Prec. 28, Southwest Lakeland Prec. 28, Tolkhanas. Prec. 28, Fourthwest Lakeland Prec. 28, Lake Mile. Prec. 28, Lake Male. Prec. 28, Sauth Lake. Prec. 28, Sauth Lake. Prec. 28, Sauth Lake. Prec. 28, Pieron. Prec. 28, Sauth Lake. Prec. 28, Northwest Lakeland Prec. 28, Northwest Lakelain Prec. 29, Northwest Lakelain Prec. 20, Northwest Lakelain Prec. 29, Northwest Lakelain Prec. 20, Northwest Lakelain Prec. 29, Lake Genfald. Prec. 30, Northwest Lakelain Prec. 42, Agricola.	985 311111 2955 3455 3457 2017 2017 2017 2017 2017 2017 2017 201	4, 4, 723 5, 723 5, 724 4, 725 5, 724 4, 725 1, 344 4, 725 5, 726 5, 726	1, 1, 328 , 460 , 100 , 288 , 100 , 298 , 100 , 298 , 200 ,		20) 1833 753 183 183 184 209 19 18 184 184 184 184 184 184 184	7 455 134 483 592 3 66 16 153 378 378 378 378 378 378 378 378 378 37	290 11,008 861 539 162 217 62 217 62 217 152 294 6120,807 152 294 61120,807 152 294 61120,807 153 294 6115 1333 2,514 60 219 9805 827 940 44 17 1,926 44	60 13 360 48 40	152 459 1,686 35 772 20 73 107 184 287 191 2,835 56 	678 616 973 973 146 51 97 97	878, 500 292, 550 1, 973, 550 3, 511, 200 1, 203, 500 2, 154, 000 5, 645, 550 1, 457, 650 1, 994, 600 4, 885, 200 6, 11, 994, 600 6, 12, 822 7, 675, 992 7, 675, 992 7, 675, 992 7, 675, 992 7, 775, 992 7, 755, 995, 995, 995, 995, 995, 995, 99	$ \begin{bmatrix} 157, 450\\ 23, 150\\ 18, 200\\ 282, 000\\ 174, 850\\ 118, 050\\ 98, 860\\ 300, 284\\ 300,$	$ \begin{array}{c} 1 \ 102, 470 \\ 107, 065 \\ 880, 105 \\ 120, 480 \\ 21, 200 \\ 10, 550 \\ 221, 675 \\ 127, 980 \\ 221, 675 \\ 123, 850 \\ 234, 323 \\ 123, 850 \\ 1$	$ \begin{array}{c} 34,800\\ 52,786\\ 28,031\\ 1,455\\ 19,115\\ 22,225\\ 8,540\\ 12,810\\ 12,810\\ 12,810\\ 12,810\\ 12,810\\ 10,17,615\\ 50,875\\ 6,822\\ 0,1,800\\ 19,600\\ 10,8,800\\ 19,600\\ 10,7,600\\ 0,7,84\\ 6,822\\ 0,1,800\\ 19,800\\ 19,800\\ 19,800\\ 19,800\\ 19,800\\ 19,800\\ 19,800\\ 19,800\\ 19,800\\ 19,800\\ 19,800\\ 19,800\\ 19,800\\ 19,800\\ 19,800\\ 19,800\\ 19,800\\ 11,800\\ 10,180\\ 1$
Patpan Cousty			- h-			2, 407	18, 801							
Proc. 1., Georgentown n. Proc. 2., Georgentown n. Proc. 3., North Pulatika. Proc. 4. Weikaka. Proc. 5. Satsampa. Proc. 5. Satsampa. Proc. 3. Proc. 13. Proc. 13. Proc. 14. Proc. 15. Proc. 15. Proc. 15. Proc. 15. Proc. 15. Proc. 25. Proc. 27. Prostoria. Proc. 27. Prostoria. Proc. 27. Prostoria. Proc. 27. Prostoria. Proc. 28. Prostoria.		1,72% 2% 2% 3,6,6,4,8,2 4,			195 8 53 184 225 495 495 495 495 495 495 495 495 495 49	84 10 106 15 15 61 198 463 427 167 255 353 460 466 864 415	114 200 358 358 356 743 386 743 386 743 386 743 386 783 386 783 386 743 783 886 1,928	22 100 15 22 11 150 385 885 885 885 885 885 885 885 885 885	10 750 10 133 2 83 2 1,123 1 1,422 2 1,112 2 201 2 201 2 201 2 203 2 103 2 203 2 103 2 103 2 103 2 103 2 103 2 103 2 103 2 103 3 1,777 4 5 5 1,077 5 1,077 5 5 1 536 1 683	$\begin{array}{c ccccccccccccccccccccccccccccccccccc$	$\begin{array}{cccccccccccccccccccccccccccccccccccc$	$\begin{array}{c ccccccccccccccccccccccccccccccccccc$	$\begin{array}{c ccccccccccccccccccccccccccccccccccc$	$\begin{array}{cccccccccccccccccccccccccccccccccccc$

NUMBER OF FARMS, FARM ACREAGE, AND SPECIFIED FARM VALUES, BY COUNTIES AND MINOR CIVIL DIVISIONS: 1930---Continued

		ALL I	AND IN FA	BMS, AP	RIL 1, 193(, CLASSIF	ED ACCOR	DING TO	USE IN 192		SPECIFIED	PARM VAL	UES, APRIL 1	, 1930
COUNTY AND MINOR CIVIL DIVISION	Num- ber of farms April 1,	All land in farms		rop land			sture land		Wood- land not	All other land in	Farm land	All farm buildings	Farmers' dwellings	Farm imple- ments
	1, 1930		Crops harvested	Crop failure	Idle or fallow	Plow- able	Wood- land	All other	used for pasture	farms	buildings			and ma- chinery (dollars)
St. Johns County	348	<u>(acres)</u> 22, 935	(acres) 10, 722	(acres) 669	(acres) 1, 443	(acres) 583	(acres) 1, 642	(acres) 374	(acres) 6, 033	(acres) 1, 489	(dollars) 3, 758, 061	(dollars) 814, 270	<u>(dollars)</u> 489, 845	264, 957
Pres 1. Palm Valley	10	244	30	3	68	17	105			21	12,106	5, 500	3, 500	600
Prec. 2, Sampson Prec. 3, Fruit Cove Prec. 4, Trout Creek Frec. 5, Bakerville	23	458 1, 727 221 382 64	65 229 58 94 33	10 83 38 3	17 84 61 35 8	50 43 10 42	188 5 55	126 45 10 69	896 27 20	2 342 104	11,800161,10011,00016,80035,270	3, 800 26, 775 3, 800 8, 000 8, 500	1, 500 18, 955 300 5, 350 5, 550	$\begin{array}{r} 335\\ 4,100\\ 175\\ 1,795\\ 3,250\end{array}$
Prec. 8, Elkton Prec. 9, Moultrie Prec. 10, Hastings Prec. 11, Matanzas	$ \begin{array}{r} 109 \\ 24 \\ 146 \\ 6 \\ 3 \end{array} $	8, 525 2, 063 8, 047 336 83	4, 194 496 5, 392 47 1	224 125 148 5	317 142 698 13	241 50 15 45 10	$566 \\ 285 \\ 428 \\ 1$	35 31 58	2, 608 868 1, 404 212	342 97 531 13 14	1, 359, 810 193, 300 1, 809, 975 20, 500 21, 900	292, 670 61, 675 346, 200 5, 550 7, 600	172, 45541, 125223, 6503, 8603, 000	90, 975 8, 717 131, 285 3, 650 675
Prec. 13 All other minor civil divs. (9)	. 4	185	83	30		40	9			23	102, 500	44, 200	10, 600	19, 400
St. Lucie County		19, 013	9, 123	113	2, 388	443	648	138	2, 109	4, 051	7, 710, 810	964, 765	684, 800 82, 225	184, 858 25, 225
Prec. 1, Indrio Prec. 2, North Fort Pierce Prec. 3, Walton Prec. 4, St. Lucie Prec. 5, White City Prec. 6, South Fort Pierce	91 17 18	5, 234 3, 551 551 123 4, 120 5, 384	2, 380 2, 238 282 76 1, 873 2, 274	29 28 10 36 10	197 725 126 194 1, 146	151 165 16 78 33	5 48 6 316 273	12 2 124	25 49 733 1, 302	2, 485 296 111 47 890 222	$\begin{array}{c} 1,653,800\\ 1,004,960\\ 247,000\\ 241,000\\ 1,932,550\\ 2,631,500 \end{array}$	128, 125 139, 550 55, 000 98, 000 297, 060 247, 030	104, 500 37, 000 85, 150 210, 475 165, 450	48, 550 17, 110 270 32, 098 61, 105
Santa Rosa County	1, 151	74, 935	34, 536	260	3, 990	897	6, 744	1, 780	23, 878	2, 900	2, 751, 232	720, 175	548, 781	112, 337
Prec. 1, Milton Prec. 2, Wallace Prec. 3, Coon Hill Prec. 4, Jay (Pine Level) Prec. 6, Milligan Mills Prec. 7, Kennedy Prec. 7, Kennedy Prec. 8, Pinewood Prec. 10, East Bay Prec. 11, Water Works Prec. 13, Allen Town Prec. 14, Fleming Prec. 15, Dogwood Grove Prec. 16, Bagdad Prec. 17, Robinson Prec. 18, Mulat Prec. 19, Sullivan Prec. 21, Pace (Pen Ridge) All other minor civil divs. (3) ¹	$ \begin{bmatrix} 101 \\ 87 \\ 310 \\ 20 \\ 7 \\ 46 \\ 90 \\ 90 \\ 10 \\ 10 \\ 10 \\ 10 \\ 10 \\ 10$	4, 205 5, 333 5, 523 20, 625 6, 273 1, 402 1, 300 403 2, 763 2, 763 2, 773 1, 040 1, 972 8, 108 2, 773 1, 040 7, 459 058 964 3, 093 331	$\begin{array}{c} 1,025\\ 3,075\\ 2,172\\ 11,404\\ 673\\ 5592\\ 144\\ 1,358\\ 108\\ 947\\ 3,302\\ 973\\ 355\\ 394\\ 3,796\\ 120\\ 410\\ 1,399\\ 115\\ 115\\ \end{array}$		$\begin{array}{c} 134\\ 196\\ 198\\ 108\\ 478\\ 160\\ 125\\ 54\\ 27\\ 340\\ 51\\ 26\\ 832\\ 372\\ 166\\ 166\\ 166\\ 18\\ 323\\ 277\\ 177\\ 18\\ 328\\ 27\\ 177\\ 15\\ 5\end{array}$	$\begin{array}{c} 41\\ 13\\ 20\\ 20\\ 19\\ 142\\ 89\\ 64\\ 14\\ 6\\ 6\\ 1\\ 37\\ 64\\ \hline \\ 5\\ 6\\ 33\\ 31\\ 1\\ \hline \\ 203\\ \hline \end{array}$	463 134 269 2,036 183 321 276 62 624 62 624 823 733 733 733 733 733 733 733 733 734 71 186 28 28 	563 23 141 180 2 44 	137	$\begin{array}{c} 74\\ 161\\ 166\\ 821\\ 185\\ 17\\ 10\\ 130\\ 114\\\\ 267\\ 303\\ 4\\ 20\\ 331\\ 86\\ 168\\ 388\\ 5\\ 5\end{array}$	28, 700 52, 500 276, 110 24, 500 19, 305 102, 850 27, 650	$\begin{array}{c} 46, 400\\ 47, 660\\ 40, 905\\ 210, 905\\ 47, 650\\ 11, 450\\ 33, 600\\ 9, 300\\ 24, 990\\ 8, 200\\ 8, 550\\ 56, 630$	9,400 4,975 29,250 4,575	9, 897 495
Sarasota County	1	10, 881	3, 674	805	746	634	1, 264	210	1, 313	2, 235		749, 400	387, 725	166, 065
Prec. 2, Fruitville Prec. 3, Beo Ridge Prec. 5, Miakka Prec. 7, Miakka Prec. 8, Frec. 10, Prec. 11, All other minor civil divs. (4)	- 17 - 27 - 19 - 9 - 14	2, 622 1, 485 1, 288 784 507 1, 713 1, 924 498	1, 204 598 160 369 202 49 1, 030 62	79 33 13 70 39 251	414 105 23 69 48 53 14 - 20	122 58 124 175 33 78 44	195 153 639 30 39 208		23	115 244 159 78 33 1, 504 63 39	716, 750 129, 800 523, 150 276, 540 176, 300 1, 117, 500	$\begin{array}{c} 109,495\\ 108,580\\ 11,850\\ 59,750\\ 63,550\\ 7,773\\ 225,100\\ 163,300\end{array}$	8, 350 36, 225 18, 950 6, 025 149, 800	16, 810 4, 025 12, 880 9, 670 6, 425 16, 510
Seminole County	1	34, 471	9, 769	387	1, 214	435	1, 570			2,872				
Prec. 1, West Sanford Prec. 2, Lake Monroe Prec. 3, Last Sanford Prec. 5, Oviedo Prec. 6, Geneva Prec. 9, Chuluota Prec. 9, Longwood Prec. 10, Lake Mary Prec. 11, Altamonte Springs. Prec. 12, Forest City All other minor civil divs. (2)	$\begin{array}{cccccccccccccccccccccccccccccccccccc$	$\begin{array}{c} 5,220\\ 10,884\\ 567\\ 1,074\\ 1,243\\ 1,614\\ 2,408\\ 1,190\end{array}$	951	$ \begin{array}{c ccccccccccccccccccccccccccccccccccc$	192 127 105 - 88 93 71 211	2 59 17 43 8 131 18 6 70 35	535 386 127 249 101 43		$\begin{array}{c ccccccccccccccccccccccccccccccccccc$	9 384 233 661 41 165 410 581 90 581 133	3,809,750 2,023,338 710,760 287,500 6 6 700,760 287,500 6 700,760 287,500 700,760 287,500 10,760 287,500 10,760 287,500 10,287,500 11,118,850 226,960	564, 50 252, 43 81, 96 88, 00 88, 25 88, 25 57, 00 241, 35 36, 91	122,900 85,950 390,400 102,800 5 64,600 70,000 70,000 57,400 151,900 151,900 23,55 34,75	$\begin{array}{c ccccccccccccccccccccccccccccccccccc$
Sumter County		55, 762	17, 40	9 523	5, 868	7, 570								_
Prec. 1, Sumterville Prec. 2, Oxford Prec. 4, Wildwood Prec. 6, Bay Hill Prec. 6, Webster Prec. 7, Center Hill Prec. 8, Bushnell Prec. 9, St. Catherine Prec. 10, Linden Prec. 11, Coleman Prec. 12, Panasofikee Prec. 12, Panasofikee	140 92 15 77 86 150 78 43 61 76 76 24	14,964 8,806 8,806 1,950 1,950 510 4,253 6,784 5,002 2,161 1,2162 5,002 5,002 2,226	$\begin{array}{c} 3, 19 \\ 46 \\ 14 \\ 1,88 \\ 2,21 \\ 1,65 \\ 78 \\ 88 \\ 1.09 \end{array}$	$egin{array}{c c} 9 & 193 \\ 9 & 74 \\ 2 & 12 \\ 0 & 3 \\ 6 & \\ 3 & 3 \\ 1 & 3 \\ 1 & 2 \end{array}$	$\begin{array}{c ccccccccccccccccccccccccccccccccccc$	4,68 32: 30: 32: 30: 32: 30: 32: 30: 32: 30: 32: 30: 32: 30: 32: 30: 32: 30: 32: 30: 32: 30: 32: 30: 32: 30: 32: 30: 32: 30: 32: 30: 30: 30: 30: 30: 30: 30: 30: 30: 30: 30: 30: <	$ \begin{array}{c c c c c c c c c c c c c c c c c c c $	$\begin{array}{c ccccccccccccccccccccccccccccccccccc$	$\begin{array}{c ccccccccccccccccccccccccccccccccccc$	$ \begin{array}{c ccccccccccccccccccccccccccccccccccc$	7 351, 88 7 501, 36 4 149, 80 4 10, 50 9 371, 15 3 380, 23 1 290, 35 3 196, 00 9 209, 80 8 218, 32	$\begin{array}{c c c c c c c c c c c c c c c c c c c $	$\begin{array}{c c c c c c c c c c c c c c c c c c c $	$\begin{array}{c c c c c c c c c c c c c c c c c c c $

¹ Precincts: 12, Oauley; 20, Town Point (Santa Rosa Park); and 22, Harold. ⁴ Precincts: 4, Paola; and 15, Osceola. * Presincts: 1, North Sarasota; 3, South Sarasota; 6, Osprey; and 9.

70220-31----8

NUMBER OF FARMS, FARM ACREAGE, AND SPECIFIED FARM VALUES, BY COUNTIES AND MINOR CIVIL DIVISIONS: 1930—Continued

Pres. 5. Pine Grove. 106 1.721 100 4.221 1.86 40.35 5.742 7.721 1.721 100 4.221 1.86 5.742 7.711 7.721 <th7.721< th=""></th7.721<>				lang an training an	ب	1 4 1010									
Computer Particle limit Particle limi			AIL	LAND IN F	ARM8, A	PRIL 1, 19	30, CLASSI	fied acco	rding T) USE IN 19	29	SPECIFIE	D FARM VAL	LUES, APRIL	1, 1930
Ling Hindright Frage Windright Hindright Hindrig		ber of farms April		C	rop lan	d 1	P	asture lan	id 1	land	other	and			imple- ments
Internance General Interna		1990	in farms							used for				-	chinery
Link Link <thlink< th=""> Link Link <thl< td=""><td></td><td></td><td>(veres)</td><td>(acres)</td><td>(acres)</td><td>(acres)</td><td>(acres)</td><td>(ecres)</td><td>-2</td><td>1</td><td></td><td> <u>-</u></td><td></td><td> <u> </u></td><td> </td></thl<></thlink<>			(veres)	(acres)	(acres)	(acres)	(acres)	(ecres)	-2	1		<u>-</u>		<u> </u>	
Trace Jack Los Jack Jack <th< td=""><td>-</td><td> </td><td></td><td></td><td>-Course Minuteres</td><td></td><td></td><td></td><td></td><td>·</td><td></td><td>[</td><td>· · · · · · · · · · · · · · · · · · ·</td><td>·</td><td></td></th<>	-				-Course Minuteres					·		[· · · · · · · · · · · · · · · · · · ·	·	
Pro: 1	Free. 2.	113	12.466	3.438	112	1,732	2,961	2,090	573	912	648	299, 625 244, 245	127, 050 70, 490	80, 405 52, 450	12, 601 3, 743
Proc. 5. Archards	Proc. 4, Suwannee Proc. 5, Falmonth (Union)	49	7,213	1,607 4,037		1,783	113	1,438 2,066	55	1,711 4,953	326	242,045	81,600	48,520	14,127
Trace i, Application Top i Top i <thtop i<="" th=""> Top i Top i<td>Pres. 6, Orange Pres. 7, Rocky Sink</td><td>路148</td><td>7,943 15,833</td><td>2,999 4,878</td><td>j 98</td><td>2,070</td><td>102</td><td>708</td><td></td><td>2,608</td><td>331</td><td>197,940</td><td>58,685</td><td>41,720</td><td>12,620</td></thtop>	Pres. 6, Orange Pres. 7, Rocky Sink	路148	7,943 15,833	2,999 4,878	j 98	2,070	102	708		2,608	331	197,940	58,685	41,720	12,620
Prov. 1, Auto.	Prec. 5, Linwishig Para	70	7,093 11,227	2,131			5579	440 630		1.944	194	165,050	47.075	80,650	8,097
James II, Sachandan J. et al. 1997. 1. 1992. 2009. 1. 1993. 1. 1992. 2009. 1. 1993. 2019. 201	Pres. 10, Nebo Pres. 11, Laraville	50 51	10,631	3,294	20	1,927	2,104	810		[307	110,485	52,025 25,170	16,700	8,290 5,373
James II, Standard Jack Jack <thjack< th=""> Jack Jack<td>Pret. 12, Kirkland Pret. 13, Pathock</td><td>102</td><td>11,479</td><td>3, 383</td><td>223</td><td>3,931</td><td>E33</td><td>2,701</td><td></td><td></td><td>775</td><td>188,360</td><td>59,050</td><td>39,050</td><td>11,987</td></thjack<>	Pret. 12, Kirkland Pret. 13, Pathock	102	11,479	3, 383	223	3,931	E33	2,701			775	188,360	59,050	39,050	11,987
Them if y definition 14 display 4.45 (solid) 1.33 (solid) 9.400 (solid) 1.33 (solid) 1.35 (solid) 1	Prog. 15. McAlada	67 148	11,823	3, 105	140	1,759	1,711	1.372		2,026	1,108	161,630		29,850	9,060
Tree: J. Biddenka	Prot. 16, Leona	114	16,247	4,935		3,507	1.456	135	9	6,046	159	224,150	71,475	50,900	11,483
Tree: J. Biddenka	Proc. 18, Rickery Sink	28	4,630	767		1,285	660	120	16	1,112	70	108, 570	19,025	13,925	5,246
Press J. Peter J. J. Peter J. J. M. Malker Pion J. M. Malker Pion J. M. Malker Pion	Proc. 20, Hildreth.	102 53		2, 848 1, 062	40	2,706 2,302	1,393 426			1, 390			24, 350	13, 475	4,755
The 5. Boundarder int 20 1.000 200 1.000 200 1.000 7.150 5.2000 1.200 Pres 4. Heldmann 5 5.000 5.700 <td>Taylor County</td> <td>438</td> <td>49, 809</td> <td>10, 248</td> <td>Nes</td> <td>5, 867</td> <td>6, 300</td> <td>4, 842</td> <td>1, 764</td> <td>15, 150</td> <td>5, 381</td> <td>1, 038, 894</td> <td>274, 425</td> <td>208, 650</td> <td>64, 200</td>	Taylor County	438	49, 809	10, 248	Nes	5, 867	6, 300	4, 842	1, 764	15, 150	5, 381	1, 038, 894	274, 425	208, 650	64, 200
The bases Source 1 1 2 2 2 2 2 1 2 1 2 1 2 1 2 1 2 1 1 2 1 1 2 1	Prec. 1, Perry Prec. 2, McMullen	154 20		4, 546 385	1					1, 598 544				94, 525 5, 250	22, 195 1, 890
Pres. 1. Bispinsar Ull. 8 CT0 670 1.5 1.6 1.700 4.500 1.700 1.500 4.500 1.700 1.500 4.500 1.700 1.500 4.500 1.700 1.500 4.500 1.700 1.500 5.500 1.500 5.500 1.500 5.500 1.500 5.500 1.500 5.500 1.500 5.500 1.500 5.500 1.500 5.500 1.500 5.500 1.500 5.500 1.500 5.500 1.500 5.500 1.500 5.500 1.500 5.500 1.500 5.500 1.500 5.500 1.500 5.500		1 1 1 2	2,972	167		89	55	100		1.384	277	21,400	4.325	4, 325	1,580
Pres. Pres. <th< td=""><td>Prec. 5, Stephensville Prec. 6, Lake Rived</td><td>8</td><td>676</td><td>69</td><td></td><td>55</td><td>25</td><td>40</td><td>~</td><td>472</td><td>15</td><td>15,700</td><td>4, 250</td><td>1,750</td><td>1,325</td></th<>	Prec. 5, Stephensville Prec. 6, Lake Rived	8	676	69		55	25	40	~	472	15	15,700	4, 250	1,750	1,325
Pres. 6, Cabhage Grave. 30 2, 107 408 7 161 215 80 277 83 400 15, 200 12, 600 274 35 46, 200 15, 200 12, 600 274 35 46, 200 15, 200 12, 600 25, 200 1, 450 45, 200 1, 205 45, 400 45, 200 1, 205 45, 400 45, 200 1, 205 45, 400 45, 200 1, 205 45, 400 45, 200 1, 205 45, 400 45, 200 1, 205 45, 400 <th< td=""><td>Pres. 7, Pleasant Grove</td><td>23</td><td>3,397</td><td>611</td><td>60</td><td>307</td><td>223</td><td>61</td><td>315</td><td>1.064</td><td>756</td><td>52,430</td><td>13, 250</td><td>8,675</td><td>4,694</td></th<>	Pres. 7, Pleasant Grove	23	3,397	611	60	307	223	61	315	1.064	756	52,430	13, 250	8,675	4,694
Pres. 12, Journal Guandy 495 6, 240 1.267 262 1.670 251 1.126, 275 126, 275	Free, 9. Cabbage Grove	243	2, 197	494		161	235	80		930	207	38,400	15,300	14,050	3,845
Union Counsty 607 68, 782 17, 619 1, 627 8, 468 3, 288 18, 146 2, 052 170 2, 409, 901 601, 133 333, 861 85, 811 Pree: 1, 134be 25, 696 5, 100 115 25, 696 5, 100 128 27, 696 5, 100 128, 120 126, 120 <td>Proc. 11. Merting Warther</td> <td>AS 1</td> <td>6, 240</td> <td>1,206</td> <td>198</td> <td>642</td> <td></td> <td></td> <td>32</td> <td>1,670</td> <td>831</td> <td>102,475</td> <td>28,975</td> <td>18,475</td> <td>9,323</td>	Proc. 11. Merting Warther	AS 1	6, 240	1,206	198	642			32	1,670	831	102,475	28,975	18,475	9,323
Preve 1. Lakes Burller. 165 10.400 120 10.100 <td></td> <td></td> <td></td> <td></td> <td></td> <td></td> <td>3 995</td> <td>18 145</td> <td></td> <td></td> <td></td> <td></td> <td></td> <td></td> <td></td>							3 995	18 145							
Jens, 5. Werthinston spanner, Prec. 4. Provinkesc. Jin Totalia County Jin Totalia	Prec. 1, Lake Butler	108	10, 400	3, 198	188							412.270	<u>`</u>	112, 115	18,638
Pres. 5. Primetisme. Primetis	Prec. 3. Worthington Springs-	121	11,434	3, 334 .	153	1,105	982 . 327	2.864	2,172	860	8,010	1, 253, 791 378, 245	110,630	54, 856 83, 530	22,486
$ \begin{array}{c ccccccccccccccccccccccccccccccccccc$	Pres. 5, Palestine	119 71		4,496 1,382	237 130	1, 595	1,700	743	209	8, 155	1,093	217,150	75,550	45,275	12,866
$ \begin{array}{cccccccccccccccccccccccccccccccccccc$			76, 681	18, 467	419	8, 818	4, 727	6, 424	1, 744	19, 797	26, 785	14, 894, 275	2, 600, 511	1, 752, 640	405, 212
jess 1, 19 333 2 20 66 27 17 11 363 554 550 112 550 112 550 112 550 112 550 112 550 112 550 112 1150 363 56 552 425 125 300 1363 3 6.125 221 3514 300 310 673 325 100 17 104 100 17 563 100 17 104 100 17 104 100 17 104 100 17 104 100 17 104 100 17 104 100 17 104 100 17 104 100 17 104 100 17 104 100 17 104 100 17 104 100 17 106 105 100 105 100 105 100 105 100 105 100 105 100	Prec. 1, Enterprise Prec. 2, Orange City	23 47			26 23						2, 377				
jess 1, 19 333 2 20 66 27 17 11 363 554 550 112 550 112 550 112 550 112 550 112 550 112 550 112 1150 363 56 552 425 125 300 1363 3 6.125 221 3514 300 310 673 325 100 17 104 100 17 563 100 17 104 100 17 104 100 17 104 100 17 104 100 17 104 100 17 104 100 17 104 100 17 104 100 17 104 100 17 104 100 17 104 100 17 104 100 17 106 105 100 105 100 105 100 105 100 105 100 105 100	Pret. 3. De Land. Pret. 3-A, De Land	24 41	1,170	582	8	88	15	80		103	344	937, 150	114, 860	59, 300	21,078
jess 1, 19 333 2 20 66 27 17 11 363 554 550 112 550 112 550 112 550 112 550 112 550 112 550 112 1150 363 56 552 425 125 300 1363 3 6.125 221 3514 300 310 673 325 100 17 104 100 17 563 100 17 104 100 17 104 100 17 104 100 17 104 100 17 104 100 17 104 100 17 104 100 17 104 100 17 104 100 17 104 100 17 104 100 17 104 100 17 106 105 100 105 100 105 100 105 100 105 100 105 100	Pres. 3-B. De Land Pres. 3-C. De Land	8	220	(A)	12	6		119		101	107	60, 500	17,250	13,000	4,430
Prec. 6, Emsorais	A PERI OF ALL AND LARREN AND ADDRESS	38 2	1,099	559		20	66		17		363	554,450	112, 550	80,400	18,860
17 464 165 1 15 64 1 15 64 13 76 77 136 63 131 156 661 39 47 303 061 64 2 04 353 131 156 662 29 47 303 053 157 66 364 36 662 39 47 303 053 156 663 364 36 36 16 20 36 <t< td=""><td>了了自己。名,他的双领领袖</td><td></td><td>7, 1922</td><td>830</td><td></td><td>155</td><td>30</td><td>158</td><td></td><td>6, 125</td><td></td><td>2, 875, 242 552, 425</td><td>312, 341 120, 075</td><td>128,050</td><td>88, 282 17, 375</td></t<>	了了自己。名,他的双领领袖		7, 1922	830		155	30	158		6, 125		2, 875, 242 552, 425	312, 341 120, 075	128,050	88, 282 17, 375
Tree. 4, Port Urange 20 1, 935 207 21 122 154 2	F TERE, Z. I. PP Productson	17 🖡	404	165	2)	1	21 38					677, 325 151, 850	160,700	155, 150	39, 895
Prec. 140- H, Newr Banyrna. 3 39 12 11 122 11 124 194 2 201 686 319,000 68,000 49,400 9,489 Prec. 11, Onk Hill	Proc. S-C, Daytona	11	116	64	21		8	82	652		47	308,050	57, 250	85,650	3, 545
Prec. 11, Obd. P111 66 16, 902 1,	Proc. 10-B, New Smyrna	31	200 1	12	81		132	184	2	551	686	819,000	68,000	49,400	9, 489
Leve. 1a. Creation 36 384 960 40 8 7 92 1,952,403 101,709 102,200 32,000 22,000 32,000 32,000 32,000 32,000 32,000 32,000 32,000 32,000 32,000 32,000 32,000 32,000 32,000 32,000 3,000 6,000 32,000 3,000 6,000 32,000 3,000 6,000 3,000 6,000 3,000 6,000 3,000 6,000 3,000 6,000 3,000 6,000 3,000 6,00	1766, 11, U48, 2113.	600	111, 1233 🕴		21	20		646 10		An	292	1, 198, 000	27,000	19,800	3, 650
Tree: 14. Listenden	Prec. 14, Lake Helen	35]		90		8	9	20	42	66	109	1,932,468 76,600	34, 300	23,450	2,050
Tree: 1, Consumption 48 1, 577 277 66 173 200 40 10 140 20 220 1, 664 1, 641, 818 322, 500 21, 500 20, 302 31, 500 31, 250 31, 250 31, 250 31, 250 31, 250 31, 250 31, 250 31, 250 31, 250 31, 250 31, 250 31, 250 30, 900 31, 350 31, 250 31, 250 30, 900 31, 55, 750 303, 350 119, 200 88, 400 18, 720 773, 255 200, 850 172, 725 37, 555 200, 850 172, 725 37, 555 200, 850 10, 400 8, 550 30, 400 8, 550 30, 400 8, 500 30, 400 8, 500 30, 400 8, 500 30, 400 8, 500 30, 400 8, 500 30, 400 8, 500 30, 400 8, 500 30, 400 8, 500 30, 400 8, 500 30, 400 8, 500 30, 400 8, 500 30, 400 8, 500 30, 400 8, 500 30, 400 8, 500 30, 400 8, 500 30, 400 8, 500 30, 500 1, 40, 600 20, 500 30, 500 1, 50, 500 <	l'roc. 14. Hermeterd i	66 ft			40	100	28	79	102	. 82	648	281,700	71,300	45,675	9, 085
118. 118. 5.766 966 7 253 67 72 2 3.99 303 350 119.200 86,400 18.720 Prec. 22. 24. Edgewater 30 1.486 280 6 77 64 32 178 305 554 139.750 48.850 30.400 8.790 Prec. 22. Ministein City 7 177 252 16	Prec. 17, Osteen Prec. 18, Holly Hill	48	1, 577	277	56	178	302	40		149		1,541,818 240,992		212,500 31,850	29, 180 3, 125
1 rec. 3, September 2, 12, 12, 12, 12, 12, 12, 12, 12, 12,		119 8	5, 709	950	7]	253		72		3, 999		303, 350	119,200	89,400 172,725	18, 720
Wakulla County 3 40 38	Pres. 24, Edgewater Pres. 25, Mission City	4	38 1	31		·		32	178		534	139,750	48,850	36. 400 J	8, 500
Wakulla County 348 37, 977 8, 756 366 7, 199 1, 082 1, 343 1, 046 10, 820 7, 412 622, 595 197, 695 144, 690 29, 304 Prec. 2, Crawfard ville 22 1, 225 537 10 648 38, 400 17, 700 11, 975 8, 705 Prec. 2, Crawfard ville 22 1, 225 537 160 106 200 648 38, 400 17, 700 11, 975 8, 705 Prec. 4, Supplication 25 1, 225 160 1, 360 106 320 7 5, 607 41 31, 105 15, 255 13, 120 1, 890 Prec. 5, Newlay Creek 28 417 228 500 7 5, 607 476 200, 025 45, 275 30, 730 3, 870 Prec. 7, Ivan 1, 305 457 645 333 2, 532 32, 703 10, 955 9, 050 3, 458 Prec. 7, Ivan 1, 2497 296 <	All other minor stril divs. (10)				1	52 					11	36, 700	12,000	2, 800 7, 300 3, 000	1,900
1 resc. 1, Vextuals 24 1,449 742 10 19 20 10 648 38,400 17,700 11,075 8,705 Prec. 2, Graw terd ville 21 1,225 537 102 1,869 88 100 648 38,400 17,700 11,075 8,705 Prec. 4, Spath Creek 18 4,147 218 1,227 102 1,869 100 648 38,400 17,700 11,075 8,705 13,120 1,890 Prec. 4, Spath Creek 18 4,147 218 447 109 645 333 2,532 32,703 0,955 9,050	1		*****		386	7, 199	1, 082	1, 343	1, 046	10, 820	7, 412				
Pres. 6. Meshart (Pigett) 18 4.147 218 419	Pres. 2. Crawford ville	21	1, 255	「「「」	20							38, 400	<u>-</u>		
Tree. 1.8 1.696 347 70 17 280 53,405 22,607 17,675 2,607 Pree. 1.8 1.696 1.695 1.695 1.695 560 77 1.70 1.70 1.73 280 53,405 22,607 17,675 2,607 Pree. 1.8 1.695 1.695 560 772 1.208 57 36,700 7,500 6,650 285 Pree. 1.4 5.664 1.2 2.17 4.5 374 290 1.585 527 63,200 15,800 12,175 2,607 Pree. 1.4 Spering Creek (Reh- 1.4 3.467 32 1.454 28 374 390 1.835 10,692 5.825 4.350 1.995 All other minuter civil Give. 1.32 1.42 3.2 1.43 28 19 826 57,870 24,920 21,220 2.841 3.841 3.30	Pres. 4, Smith Creek	28	\$, 364 j	1, 227	102	1, 200			7	5, 697		31, 105	15, 255	13, 120	1.890
Tree. 1.8 1.696 347 70 17 280 53,405 22,607 17,675 2,607 Pree. 1.8 1.696 1.695 1.695 1.695 560 77 1.70 1.70 1.73 280 53,405 22,607 17,675 2,607 Pree. 1.8 1.695 1.695 560 772 1.208 57 36,700 7,500 6,650 285 Pree. 1.4 5.664 1.2 2.17 4.5 374 290 1.585 527 63,200 15,800 12,175 2,607 Pree. 1.4 Spering Creek (Reh- 1.4 3.467 32 1.454 28 374 390 1.835 10,692 5.825 4.350 1.995 All other minuter civil Give. 1.32 1.42 3.2 1.43 28 19 826 57,870 24,920 21,220 2.841 3.841 3.30	Free, 6, Mediart (Pigett)	43 /	3, 408	1, 395		457			645	333	2, 532	32,703	10,995	9,050	3, 488
Tree. 12, Saturdard Streek (Each- Winkeld) 11 3, 119 247 2 217 300 12, 158 527 63, 200 15, 800 12, 175 2, 028 Pree. 14, Spring Creek (Each- winkeld) 61 3, 826 3, 467 32 217 45 374 890 1, 335 19, 662 5, 825 4, 360 1, 995 All other miner civil Give. (3) 4 122 14 28 19 826 57, 870 24, 920 21, 220 2, 841	Proc. 5, AFRA	13	1, 696	247	******	70 [14			173	280	53, 465	23.675	17, 575	2, 697
Winked)	Prot. 12, manual lines (Rob. 1					217	660		874	1,586	527	63, 200	15,800	12, 175	2,628
	winkel) All other minor civil dive (2)		1, 826 122	1, 467	32	1, 454	28		19		l II				
					********	43 1	30 I.			25	7				2,841 400

NUMBER OF FARMS, FARM ACREAGE, AND SPECIFIED FARM VALUES, BY COUNTIES AND MINOR CIVIL DIVISIONS: 1930—Continued

		ALL	LAND IN F	ARMS, A	PRIL 1, 19	30, CLASSI	FIED ACCO	RDING TO	O USE IN 19	29	SPECIFIE	D FARM VAL	UES, APRIL	1, 1930
COUNTY AND MINOR CIVIL DIVISION	Num- ber of farms April	All land	C	rop lan	d	P	asture lar	d	Wood- land	All				Farm
	1, 1930	in farms	Crops harvested	Crop failure	Idle or fallow	Plow- able	Wood- land	All	not used for pasture	other land in farms	Farm land and buildings	All farm buildings	Farmers' dwellings	imple- ments and ma- chinery
		(acres)	(acres)	(acres)	(acres)	(acres)	(acres)	(acres)	(acres)	(acres)	(dollars)	(dollars)	(dollars)	(dollars)
Walton County	1, 129	76, 349	30, 891	840	8, 219	2, 810	9, 282	989	19, 486	9, 332	1, 618, 966	613, 801	422, 389	107, 590
Prec. 1, Knox Hill. Prec. 2, Euchee-Anna. Prec. 3, Glendale. Prec. 4, Darlington. Prec. 6, Paxton Prec. 6, Stella. Prec. 7, Argyle. Prec. 8, Alaqua. Prec. 9, Gaskin. Prec. 10, Portland. Prec. 12, Red Bay. Prec. 13, Bruce. Prec. 14, East De Funiek	56 73 55 198 66 56 33 114 13 16 36 36 17	$\begin{matrix} 1,571\\ 4,417\\ 5,030\\ 4,489\\ 13,530\\ 4,541\\ 4,040\\ 2,700\\ 8,077\\ 1,302\\ 554\\ 652\\ 366\end{matrix}$	929 1,028 2,672 2,012 6,429 2,226 784 562 4,784 276 183 482 274	91 11 19 19 51 16 22 25 83 	157 259 244 117 768 6 188 210 21 135 35	15 408 82 115 310 37 180 11 10 24 10 12	49 366 192 165 1,268 765 115 382 986 60	39 94 17 10 49 43 48 3 22 90	$\begin{array}{c} 158\\ 2,049\\ 463\\ 630\\ 3,232\\ 2,070\\ 1,946\\ 1,467\\ 1,750\\ 30\\ 62\\ 177\\ 20\end{array}$	133 204 1,341 1,121 1,417 143 101 307 983 104 62 9	23, 440 76, 210 89, 847 53, 610 392, 865 71, 050 109, 305 42, 645 128, 718 13, 610 28, 000 23, 580 13, 150	9, 940 26, 575 31, 630 12, 825 18, 450 28, 800 14, 675 54, 735 4, 486 15, 050 10, 875 8, 550	7,525 19,680 21,915 11,540 89,060 12,895 20,955 11,490 40,405 3,300 9,400 8,156 6,600	1,435 8,100 8,834 1,398 17,491 4,135 3,608 1,597 20,670 2,100 388 2,300 575
Springs Prec. 15, Point Washington Prec. 16, Mossy Head Prec. 17, Ealum Prec. 18, Santa Rosa Prec. 19, Sandy Creek Prec. 20, West De Funiak Springs	8 5 59 59 7 48 42	475 486 695 4, 298 260 3, 913 3, 529	124 35 168 1, 809 43 1, 397 871	23 15 4 91 84	60 102 104 89 2 135 319	92 75 76 327 82	38 15 14 96	3 158 15	39 33 224 1, 932 399	160 200 100 111 39 1,698	26, 300 2, 600 9, 100 83, 250 12, 300 47, 855	7, 325 1, 475 2, 300 36, 920 4, 700 16, 211	5, 600 825 1, 700 10, 530 2, 825 10, 015	920 278 880 4, 612 100 3, 545
Prec. 21, Caney Creek. Prec. 22, New Knox Hill. Prec. 23, West End De	30 47	2, 104 1, 686	1, 289 985	130	49 117	195 24	473 73 49	398 	642 472 209	547 197 196	134, 510 85, 450 29, 459	62, 375 12, 170 12, 725	46, 600 8, 455 9, 338	9, 340 3, 101 2, 233
Funiak Springs Prec. 24, Upper Alaqua	19 71	1, 508 5, 826	258 1, 271	34 10	102	65 83	157 4, 019		888 288	4 155*	106, 500 65, 612	75, 850 16, 560	51, 350 12, 230	8,440 1,510
Washington County	1, 119	85, 844	\$1, 703	301	4, 583	1, 218	12, 568	2, 009	21, 599	11, 865	2, 684, 880	718, 745	476, 925	118, 260
Prec. 1, Vernon Prec. 2, Davis Mills Prec. 3, Caryville Prec. 4, Wausau Prec. 6, Duncan Prec. 7, South Chipley Prec. 8, Billers Ferry Prec. 9, Billers Ferry Prec. 10, Alma Prec. 11, Poplar Head Prec. 12, Greenhead Prec. 13, North Chipley Prec. 14, Mattos Springs Prec. 15, Panama Prec. 16, Midway Prec. 17, Gap Pond	109 54 08 133 43 92 28 28 28 141 43 15 87 87 87 87 57 10	$\begin{array}{c} 8,284\\ 4,998\\ 3,714\\ 9,403\\ 3,808\\ 6,974\\ 5,225\\ 2,284\\ 2,402\\ 9,482\\ 3,2266\\ 2,3266\\ 9,808\\ 6,150\\ 3,132\\ 3,748\\ 940\\ \end{array}$	$\begin{array}{c} 2, 802\\ 1, 651\\ 1, 230\\ 3, 595\\ 1, 575\\ 2, 906\\ 1, 870\\ 734\\ 521\\ 4, 120\\ 1, 274\\ 53, 015\\ 1, 987\\ 1, 504\\ 1, 873\\ 161 \end{array}$	25 6 39 57 2 	834 100 679 311 1256 129 774 230 115 115 115 115 115 225 167 122 142 4	99 35 4 114 8 308 156 32 30 15 15 15 201 81 100 67 18	$\begin{array}{c} 192\\ 515\\ 25\\ 1,053\\ 105\\ 2,575\\ 1,335\\ 58\\ 1,338\\ 1,614\\ 7\\ 7\\ 305\\ 1,993\\ 52\\ 1,015\\ 270\\ 116\end{array}$	78 1 200 44 886 121 12 290 210 26 689 20 20 112	3, 138 2, 290 1, 527 3, 119 1, 270 133 624 906 93 1, 226 1, 202 817 1, 682 2, 748 80 298 246	$\begin{array}{c} 1,116\\ 403\\ 209\\ 1,191\\ 583\\ 535\\ 227\\ 125\\ 2,122\\ 634\\ 63\\ 1,554\\ 1,081\\ 266\\ 1,008\\ 395 \end{array}$	134, 760 97,000 84, 300 139,850 69,190 279,850 279,850 37,950 278,500 60,500 60,500 633,100 318,450 117,280 91,200 130,900 9,100	48, 920 38, 350 20, 950 76, 350 27, 125 45, 031 104, 250 16, 520 94, 400 9, 195 12, 625 113, 440 23, 909 29, 260 41, 700 3, 500	85, 025 23, 865 16, 700 54, 280 84, 475 9, 585 10, 675 68, 550 5, 840 5, 840 5, 400 72, 450 15, 820 20, 428 28, 660 2, 575	10, 012 4, 085 5, 869 5, 115 6, 632 10, 023 10, 023 6, 112 3, 225 6, 112 2, 560 20, 763 2, 560 20, 773 2, 300 12, 330 5, 714 6, 995 8, 005 965

GEORGIA

Counties, Principal Cities, Rivers, and Mountains



NUMBER OF FARMS, FARM ACREAGE, AND SPECIFIED FARM VALUES, BY COUNTIES AND MINOR CIVIL DIVISIONS: 1930

nan mini sana mini aka kana kana kana na na na kana aka kana kana Naka kana kana kana kana kana kana kana		ALL I	and (n fa	EMS, API	111. 1, 193), CLASSI	FIED ACCO	BDING T	O USE IN	1929	SPECIFIEI	FARM VAL	UES, APRIL	1, 1930
COUNTY AND MINOR	Nam- ber of farme			rop land		1	asture lar	-	Wood-	All	Farm land	A 11 A		Farm
CIVIL DIVISION	A pril 1, 1930	All land in farms	Crops har-	Crop failure	Idle or fallow	Plow-	Wood- land	All other	land not used for pasture	other land in farms	and buildings	All farm buildings	Farmers' dwellings	imple- ments and ma- chinery
مرد میرود. مرد این میرود میرود این مرد این مرد این میرود که میرود این میرود میرود این میرود میرود این میرود می		(acres)	vested (acres)	(actes)	(acres)	(acres)	(acres)	(acres)	(acres	(acres)	(dollars)	(dollars)	(dollars)	(dollars)
THE STATE	255, 598	22,075,630	8, 237, 145	163, 591	1,945,881	980, 234	2,580,358	791, 035	5, 492, 579	1,487,827	577, 338, 409	182,446,649	123,456,241	31, 218, 549
Appling County.	1, 448	164, 127	44, 415	1, 474	5, 560	6, 360	11,080	3, 602	78, 767	12, 869	8, 455, 898	803, 486	485, 670	150, 839
Dist. 443, Tilikasa Dist. 436, Graham Dist. 437, Baxiey. Dist. 583, Thornton Dist. 1398, Surreney. Dist. 1398, Molton Dist. 1693, Molton Dist. 1693, Williams Dist. 1725, Johnson Dist. 1725, Johnson Dist. 1736, Wilson	300 191 77 153	19, 305 13, 991 23, 064 23, 427 11, 063 20, 306 18, 404 14, 489 12, 230 5, 738	3, 202 3, 699 7, 363 7, 204 1, 984 4, 790 4, 799 4, 799 3, 586 2, 961	139 269 191 96 326 326 51 23 202	564 452 1,424 584 259 741 170 122 453 791	931 444 712 966 429 2,069 24 41 317 427	2, 257 8 1, 127 204 397 6, 083 4 4 4	1,694 10 215 326 193 270 140 535 43	7,431 9,268 13,211 12,818 6,904 1,876 12,019 8,992 6,623 125	3, 186 22 782 1, 155 698 4, 705 1, 029 416 683 193	274, 675 263, 970 658, 815 474, 875 180, 330 583, 955 300, 650 257, 340 257, 655 203, 633	52, 510 81, 110 183, 765 108, 800 34, 710 80, 275 60, 576 59, 350 74, 525 61, 865	$\begin{array}{c} 31,880\\ 49,795\\ 129,365\\ 59,170\\ 20,790\\ 40,025\\ 45,025\\ 35,455\\ 35,455\\ 44,875\\ 29,290\\ \end{array}$	12, 153 13, 438 35, 130 12, 938 12, 085 10, 195 15, 210 9, 710 20, 260 9, 720
Atkinson County	720	120, 756	\$2, 390	652	7, 054	2, 507	8, 097	165	80, 623	4, 328	1, 847, 420	525, 100	381,755	85, 880
Dist. 1928, Willacoochee Dist. 1130, Pearson Dist. 1333, Axson	241 811 188	51, 787 43, 117 25, 852	7, 877 9, 931 4, 322	426 115 111	2, 696 2, 755 1, 603	1, 245. 536 726	1, 861 1, 162 74	150 12 3	34, 829 27, 347 18, 447	2, 703 1, 259 366	721, 720 746, 800 378, 900	201, 305 205, 635 118, 160	147, 295 149, 760 84, 700	23, 560 36, 415 25, 405
Bacon County	850	99, 612	25, 087	721	7, 088	2, 639	1, 467	2, 568	58,757	1, 315	1, 857, 599	563, 380	350, 135	109, 232
Dist. 1296, Douglas. Dist. 1228, Taylor Dist. 1728, Rockingham. Dist. 1729, Coffee. Dist. 1729, Coffee. Dist. 1731, Louisville Dist. 1731, Louisville Dist. 1732, Ware.	132 133 98 93	17, 188 19, 735 15, 903 16, 126 12, 379 8, 243 14, 638	4, 631 4, 520 4, 292 4, 132 2, 842 2, 579 2, 061	185 41 31 369 44 31	1, 547 765 1, 144 1, 794 500 773 565	277 667 499 1,006 48 142	288 15 99 236 252 477	91 33 990 1,113 291 50	9, 737 13, 691 8, 741 7, 087 8, 461 4, 475 6, 565	432 3 107 269 276 81 147	358, 400 291, 805 335, 219 329, 407 198, 445 165, 573 178, 750	126,000 84,070 87,410 99,600 56,450 46,525 63,325	87, 690 37, 090 58, 665 60, 315 36, 875 28, 100 41, 400	18, 765 20, 644 17, 272 23, 696 12, 480 7, 540 8, 845
Baker County	1, 269	198,868	64, 255	760	9, 281	8, 140	10, 375	4, 769	20, 841	5, 495	2, 207, 311	627, 430	386, 585	139, 678
District 900 District 907 District 971 District 1880 District 1880 District 1722	.) 2233	2, 110 12, 330 47, 369 21, 559 12, 494 13, 004	814 9, 805 15, 392 11, 296 10, 319 6, 638	40 6 504 58 29 123	322 6, 738 1, 288 883	70 60 833 134 311 1,782	200 435 5, 242 3, 361 140 997	23 904 2,767 1,075	455 1, 119 11, 172 5, 384 1, 701 1, 010	186 1 4,721 38 3 540	37, 550 191, 473 753, 040 529, 865 489, 200 206, 183	12, 350 57, 460 237, 775 125, 405 136, 700 57, 740	7, 600 44, 165 115, 950 55, 540 124, 690 38, 640	5, 040 13, 071 49, 855 25, 749 27, 130 18, 833
Baldwin County	994	97, 973	29, 814	508	9, 186	7, 581	14, 855	8, 460	15, 859	7,910	2, 168, 945	731, 997	405, 471	125, 031
Dist. 105, Genne. Dist. 115, Salem Dist. 218, Mertwether. Dist. 218, Mertwether. Dist. 329, Dist. 320, Dist. 320, Dist. 320, Dist. 321, Midway Dist. 322, Coopert. Dist. 322, Coopert. Dist. 1714, Scottshort.	180 145 29 66	6, 212 20, 798 15, 489 15, 609 749 6, 694 15, 678 10, 694	1, 751 8, 051 5, 177 5, 676 187 1, 894 6, 776 4, 392	60 104 14 31 172 125	. 766 2, 103 778 1, 907 39 1, 048 1, 757 788	107 1, 886 222 1, 881 319 888 1, 451 827	264 6, 597 1, 628 1, 156 93 1, 195 2, 072 1, 850	1, 152 1, 284 3,000 2, 456 35 245 112 176	1, 5313, 1263, 6321, 4361, 1, 1502, 6412, 142	641 3, 691 946 1, 143 44 264 697 484	75, 650 576, 670 276, 050 369, 425 110, 660 196, 288 315, 552 248, 650	26, 605 171, 375 77, 135 171, 550 36, 025 67, 970 113, 725 67, 612	16, 570 107, 225 55, 675 45, 375 22, 900 40, 165 73, 330 44, 231	5, 588 35, 791 15, 015 15, 871 3, 300 18, 187 17, 449 13, 830
Ranks County	procession and the second	129,154	41, 447	415	10, 883	5, 088	18, 988	6, 542	36, 472	8, 319	3, 184, 623	1, 117, 310	785, 041	170, 637
 Dist. 207, Dovids Dist. 208, Bushville Dist. 284, Washington Dist. 284, Washington Dist. 484, Galden Hill Dist. 485, Anderson Dist. 485, Anderson Dist. 485, Anderson Dist. 482, Poplar Springs Dist. 1240, Wilmots Dist. 1240, Hollingsworth Dist. 1380, Heilingsworth 	201 178 139 89 148 153 111 111	15,453 15,247 14,105 10,062 5,662 5,662 5,662 5,662 5,662 8,169 9,738 13,932 8,971 6,488 7,411 19,571	5, 781 4, 365 4, 365 5, 752 1, 693 2, 263 4, 921 3, 493 2, 986 2, 986 2, 548	51 72 36 6 95 46 1 30 78	1, 214 2, 119 1, 826 698 502 129 1, 259 679 814 440 838	275 237 438 383 264 243 779 545 412 618 449 445	1,008 1,395 905 999 710 977 1,927 2,427 335 482 1,630 1,193	1, 673 1, 032 1, 592 189 113 . 157 226 417 598 297 248	4,406 3,347 4,043 3,472 1,847 3,820 689 5,370 1,461 1,599 1,667 4,751	$\begin{array}{c} 1,045\\ 480\\ 929\\ 526\\ 391\\ 87\\ 1,067\\ 326\\ 1,856\\ 736\\ 406\\ 470\\ \end{array}$	464, 730 420, 878 288, 150 251, 600 134, 470 204, 370 264, 370 205, 976 164, 500 131, 510 329, 925	$\begin{array}{c} 180, 230\\ 140, 520\\ 126, 580\\ 84, 700\\ 42, 950\\ 05, 306\\ 127, 840\\ 81, 075\\ 70, 460\\ 60, 280\\ 52, 570\\ 84, 800\\ \end{array}$	$\begin{array}{c} 118, 110\\ 106, 400\\ 96, 160\\ 55, 765\\ 28, 875\\ 45, 985\\ 88, 815\\ 52, 013\\ 47, 775\\ 42, 493\\ 41, 865\\ 61, 285\end{array}$	24, 728 18, 211 12, 485 18, 213 7, 244 10, 324 22, 917 12, 205 4, 948 12, 387 4, 527 22, 448
Barrow County		91, 100	\$5, 058	550	7, 486	4, 367	7, 192	4, 150	15, 370	6, 927	3, 469, 607	1, 273, 635	932, 965	209, 479
Dist. 243, Heuse. Dist. 246, Chandler. Dist. 246, Beathlehem. Dist. 346, Beathlehem. Dist. 1749, Aubern. Dist. 1749, Aubern. Dist. 1743, Statham. Dist. 1743, Statham. Dist. 1743, Pentecost. Dist. 1744, Calus.	208 311 183 130 164 202 137	26, 284 10, 520 14, 225 6, 344 6, 344 6, 536 9, 639 8, 272 5, 382	10, 056 5, 604 7, 1022 4, 253 2, 007 3, 207 3, 207 3, 207 2, 212 1, 589	241 97 50 52 35 6 69	1, 655 711 634 1, 092 552 698 964 766 414	239 495 1,016 471 538 145 903 340 220	1, 164 1, 200 1, 143 766 478 454 179 990 818	$\begin{array}{c} 1,701\\ 182\\ 101\\ 303\\ 93\\ 589\\ 61\\ 671\\ 389 \end{array}$	3, 402 1, 354 2, 522 1, 663 1, 391 792 817 1, 752 1, 677	1,826 817 1,295 606 250 584 902 472 175	$\begin{array}{c} 1, 199, 157\\ 348, 885\\ 518, 940\\ 265, 695\\ 220, 330\\ 222, 920\\ 332, 080\\ 241, 100\\ 120, 500\\ \end{array}$	409, 130 136, 450 225, 260 106, 770 108, 725 75, 805 80, 125 87, 270 44, 100	302, 900 99, 925 158, 870 85, 400 86, 400 51, 715 59, 450 58, 900 29, 405	56, 457 30, 920 56, 270 15, 610 11, 575 14, 787 12, 115 8, 360 3, 385
Bartow County	frank and a second	185, 511	77, 468	2, 735	20, 239	7, 700	7, 702	9, 933	46, 698	13, 098	6, 880, 810	1, 845, 196		543, 718
Dist. 819, Allatosna. Dist. 823, Cartersville Dist. 827, Pime Log Dist. 828, Casarville Dist. 834, Etharies Dist. 834, Etharies Dist. 836, Adairsville Dist. 836, Sixth	482 261 267 243 219	6,772 31,898 15,582 23,787 17,629 12,568 11,925	2, 986 17, 286 6, 046 7, 123 10, 370 5, 042 2, 938	85 235 15 948 304 131 76	802 707 926 3,750 2,034 1,801 1,273	255 2, 174 574 639 595 456 280	970 986 228 1,000 644 296 86	974 536 1,081 1,368 1,019 470 1,150	2, 065 8, 644 4, 871 7, 201 1, 313 2, 942 4, 006	1, 618 1, 341 1, 360	214, 970 2, 187, 415 441, 150 722, 545 954, 390 366, 360	90, 875 548, 875 115, 730 194, 150 246, 450	64, 050 379, 575 88, 400 132, 900 154, 650 79, 000	10, 170 225, 850 54, 350 37, 846 47, 395 18, 468

NUMBER OF FARMS, FARM ACREAGE, AND SPECIFIED FARM VALUES, BY COUNTIES AND MINOR CIVIL DIVISIONS: 1930—Continued

	1	ALL T	AND IN FA	RVG IN										
	Num-		1			, CLASSI	FIED ACCO	DEDING T	O USE IN	1929	BPECIFIEI	FARM VAL	LUES, APRIL	1, 1930
COUNTY AND MINOR CIVIL DIVISION	ber of farms April	All land		Crop land	1	F	asture lar	nd 	Wood-	All	Farm land	111 6	17	Farm imple-
	1, 1930	in farms	Crops har- vested	Crop failure	Idle or fallow	Plow-	Wood- land	All	land not used for pasture	other land in farms	and buildings	All farm buildings	Farmers' dwellings	ments and ma- chinery
		(acres)	(acres)	(acres)	(acres)	(acres)	(acres)	(acres)	(acres)	(acres)	(dollars)	(dollars)	(dollars)	(dollars)
Bartow County- Continued.														
Dist. 952, Kingston Dist. 963, Stamp Creek	364 45 81	26, 447 2, 808 6, 812	9, 185 972 1, 643	368 3 113	4, 907 3 839	1,892 311 190	782 115 722	1,082 15 497	7, 172 1, 352 2, 595 1, 635	1, 059 37 213	636, 970 101, 350 173, 650	167, 255 23, 155 63, 350	127,990 17,750 46,600	36, 256 10, 725 13, 640
Dist. 952, Kingston Dist. 963, Stamp Creek Dist. 1041, Wolf Pen Dist. 1425, Emerson Dist. 1471, Iron Hill Dist. 1472, Taylorsville	71 119 270	6, 277 7, 045 14, 050	2, 321 2, 860 8, 687	242 36 82	373 1, 181 1, 583	251 46 37	357 495 961	254 452	1,663	844 312	280, 350 120, 755 432, 155	63, 350 35, 410	40,000 42,275 26,540 75,290	20, 152 9, 978
Ben Hill County	995	95, 724	42, 278	403	5, 520	2, 203	16, 717	1, 085 2, 637	1, 239 21, 475	376 4, 491	9.32, 100 2, 745, 818	104,005		31, 938
		16,259	7,094 5,587	6 125	190 1,748	421 479		957 279	2, 918	795	319,030	919, 935 127, 950	617, 512 80, 350	159, 164 21, 994 18, 425
Dist. 432, Dicksons Mill Dist. 433, Bowens Mill Dist. 1171, Williamsons Mill Dist. 1537, Fitzgerald Dist. 1658, Vaughn Dist. 1659, Ashton	154 313 84	17, 922 17, 634 12, 905 14, 634	7,038 9,843	5 232	1,447 981	403 350	3, 878 2, 072 2, 516 3, 555	297 799	4, 914 5, 948 557 5, 376 1, 762	1, 166 268 1, 317	329, 885 384, 648 1, 017, 225 283, 700 410, 830	98, 270 91, 810 384, 545	63, 390 60, 297 283, 170 88, 250	14, 156 64, 840
Dist. 1659, Ashton	172	14, 634	4, 629 8, 087	35	819 335	286 264	1, 263 3, 433	275 30	5, 376 1, 762	257 688	283, 700 410, 830	69, 855 147, 505	88, 250 92, 055	14, 190 25, 549
Berrien County	1, 892 867	187, 455 35, 977	59, 098	312	5, 291	4, 548	48, 605	2, 824	62, 920	4,057	4, 392, 577	1, 174, 682	791,060	219, 001
Dist. 1144, Rays Mill Dist. 1148, Upper Tenth	112 136 451	8,995 23,081 51,384 18,020	13, 304 2, 904 3, 319	66 15	607 297 612	1, 247 625 255	5, 464 4, 390 18, 521	174 144 88	14, 768 444	347 191 271	633, 592 238, 628 308, 750 1, 350, 625 495, 820 276, 286	148, 937 72, 115 91, 100 347, 570	105, 725 50, 720 62, 325	80, 427 11, 710 21, 575
Dist. 1329, Lois Dist. 1329, New River	190 148	10.887	6, 301 4, 653	89 12 21	916 125 668	1,926 115 15	8,009 10,037 468	1, 589 372	23, 897 842 4, 925	2, 123 216 137	1, 350, 625 495, 820 276, 286	347, 570 141, 700 68, 060	62, 325 223, 270 105, 950 40, 425 76, 025 81, 725	61, 455 23, 380 17, 769
Dist. 518, Alapaha Dist. 1144, Rays Mill Dist. 1148, Upper Tenth Dist. 1157, Nashville Dist. 1329, Lois Dist. 1327, New River Dist. 1642, Enigma Dist. 1647, Lower Tenth Dist. 1819, Jordan	187 165 186	14, 307 13, 621 11, 183	12, 835 6, 301 4, 653 7, 163 3, 897 4, 722	21 25 12 72	668 553 667 846	285 50 30	140 881 695	24 218 15	5, 827 7, 667 4, 550	290 229 253	442, 390 347, 400 299, 086	141,700 68,060 113,675 119,575 71,950	76, 025 81, 725 44, 895	9, 398 24, 402 18, 885
Bibb County		95, 600	28, 372	2,734	11, 326	14, 251	12, 234	5, 886	14, 289	6, 508	4, 597, 003	1, 549, 193	950, 814	186, 259
Dist. 481, Godfrey Dist. 482, Warrior	155 237	9, 772 23, 894	3, 882 6, 213	351 654	810 2,752 2,117	1, 185 4, 266	923 3, 936	529 1,632	1, 415 2, 455 1, 977	677 1,986	573, 714 396, 030	220, 595 157, 488	144, 435 113, 784 202, 680	26, 983 21, 673 42, 519 21, 155
Dist. 481, Godfrey Dist. 482, Warrior Dist. 483, Howard Dist. 514, East Macon Dist. 519, Hazard	139 54 172	15, 767 9, 011 12, 610	3, 882 6, 213 2, 855 2, 324 2, 292	295 169 163	856 2.407	2,807 662 2,801	2, 353 953 1, 592	2,032 815 585	2,737	1, 331 495 1, 215 493	396, 030 1, 291, 254 640, 755 410, 100	411, 840 188, 400 144, 345	100, 500	42, 519 21, 155 18, 047
Dist. 520, Rutland All other minor civil divs. (3) ¹	240 15	23, 424 1, 122	10, 706 100	1, 100 2	2, 286 38	2, 174 356	2, 254 223	233 60	4, 178 32	493 311	410, 100 1, 088, 050 197, 100	890, 425 36, 100	255, 775 26, 250	50, 357 5, 525
Bleckley County		111, 795	57, 865	911	4, 800	4, 945	12, 403	2, 237	27, 189	2, 195	2, 757, 583	783, 962	402, 950	136, 664
Dist. 348, Salem Dist. 386, Cochran Dist. 387, Trippville Dist. 388, Walkers Dist. 1462, Cary Dist. 1603, Frazler. Dist. 1573, Mannings Dist. 1811, Davidson	128 205 103	9, 041 28, 285 8, 546	5, 901 14, 907 5, 376	85 262 27	480 1, 631 80	$\begin{smallmatrix}&15\\1,527\\&21\end{smallmatrix}$	684 3, 486 699	120 126 30	1, 703 6, 030 2, 199	53 316 114	157, 930 1, 068, 206 177, 850	44, 315 322, 600 68, 000	21, 815 183, 350 45, 250	13, 067 53, 874 7, 397
Dist. 388, Walkers Dist. 1462, Cary Dist. 1503, Frazler	98 141 150	20, 266 15, 049 15, 480	6, 968 7, 014 7, 895	3 84 405	420 820 361	2, 116 264 758	3,989 1,517 1,531	731 286 375	2, 199 5, 322 4, 748 3, 488 2, 350 1, 299	717 316 667	369, 007 371, 790 302, 720	103 530 1	51, 050 58, 950 39, 745 15, 765 47, 025	53, 874 7, 397 21, 268 16, 977 14, 381
Dist. 1573, Mannings Dist. 1811, Davidson	100 97	8, 767 6, 361	4, 995 4, 609	15 30	459 49	282 12	265 232	439 130	2, 350 1, 299	12	157, 030 153, 000	93, 345 62, 967 25, 755 63, 450	15, 765 47, 025	5, 930 3, 770
- Brantley County	689	64, 440	12, 277	548	2, 292	1,766	7, 669	1, 553	24, 996	13, 339	964, 870	859, 180	237, 148	62, 579
Dist. 334, Waynesville Dist. 335, Lulaton Dist. 590, Schlatterville	46 46 162	5, 363 6, 590 15, 590	672 664 3,413	4 59 78	87 181 608	121 518 359	564 350 7	165	3, 847 950 7, 997	68 3, 868 2, 963	57, 225 51, 155 286, 350	22, 398 16, 940 108, 925	17, 373 14, 650 64, 240	1, 683 2, 322 17, 727 3, 539 2, 955 13, 313
Dist, 1808, Hortense	61 51 132	6, 947 5, 058	880 604 2, 431	109 19 80	204 265	272 126 341	213 1, 529	354 206 698	2 066	4, 746 243 839	54, 810 56, 875 210, 550	106, 925 18, 010 18, 460 73, 195 49, 110	9, 685 13, 685 45, 000	3, 539 2, 955
Dist. 1534, Hoboken Dist. 1565, Nahunta Dist. 1768, Hickox	83 108	14, 642 4, 048 6, 202	1, 501 2, 112	88 111	347 228 372	16 13	1,801 3,205	32 98	9,906 33 28	349 263	123, 755 123, 650	49, 110 54, 142	33, 340 39, 175	10, 487 10, 553
Brooks County	2, 447	230, 035	100, 275	577	19, 899	7, 645	84, 475	8, 123	56, 786	17, 255	5, 624, 559	1, 529, 565	1, 008, 931	320, 471
Dist. 659, Nankin Dist. 660, Morven	102 411 131	13, 580 32, 579 10, 904	4, 155 15, 857 5, 224	10 127	2, 491 2, 113 949	377 861 801	788 2,156 166	71 304 200	5, 346 7, 419	342 3, 742 3, 564	207, 791 839, 525 291, 283	57, 460 203, 941	83, 665 114, 641 23, 805	6, 331 48, 376 11, 360
Dist. 1198, Grooverville Dist. 1199, Quitman Dist. 1199, Day John	172 456	18,005 P	8, 014 18, 971 8, 719 8, 278	22 86 14	1, 646 4, 150 913	676 1,604 100	2,420	1,822 8	2,758 5,897	3, 564 2, 461 2, 114 433	324,000 1	98, 975 451, 838	60, 800 309, 180 79, 550	21, 580 75, 295
Dist. 1402, Dixle Dist. 1412, Hickory Head	231 212 142	46, 204 12, 990 17, 739 18, 863 14, 687	7,038	32 30	1, 092 2, 950 206	435 958	918 616 2,022	92 165	1,885 6,747 5,231 2,110	447 469	1, 507, 065 406, 155 387, 860 341, 170	106, 856 87, 205	73, 730 63, 580	25, 152 22, 255
Dist. 659, Nankin Dist. 760, Morven Dist. 710, Tallokas Dist. 1198, Grooverville Dist. 1199, Quitman Dist. 1190, Dry Lakce Dist. 1402, Dixio Dist. 1402, Hickory Head Dist. 1571, Barney Dist. 1571, Briggs Dist. 1712, Williams Dist. 1712, Williams Dist. 1718, Empress	189 97 195	14, 588	7,828 2,936 8,626	137 56 21	1, 303 213	894 185 381	1,791 475 546	346	9,430	1,815 203 1,246	472, 925 196, 050 423, 900 226, 835	57, 460 203, 941 60, 900 98, 975 451, 838 109, 850 106, 856 87, 208 114, 575 50, 310 134, 200 53, 455	70, 475 86, 990 104, 925	11, 300 21, 580 75, 295 28, 245 25, 152 22, 255 25, 250 15, 030 30, 850
		13, 517	4, 629	42	1,813	873	1,017	107	4, 617	419			36, 090	10, 747
Bryan County Dist. 19	522 188	103, 686	12, 641	501 110	4, 332	536 253	29, 880 15, 233	2, 364 961	51, 274 11, 823 3, 398	2, 158 241	1, 198, 035 388, 525	374, 300 138, 030	96, 830	53, 871 18, 730 12, 033
Dist. 19 Dist. 20, Way Station Dist. 1137, Court House Dist. 1380	75 115 144	9,671 30,923 27,711	1,027 2,492 4,286	27 83 281	405 700 1,303	79 14 190	2, 595 1, 532 10, 520	1, 282	3, 398 25, 431 10, 622	858 671 388	139, 985	138, 030 62, 525 84, 500 89, 245	48, 240 65, 810 62, 510	12,033 16,363 6,745
1 Districts: 564: 716: and											-	•		

1 Districts: 564; 716; and 1085, Vineville.

NUMBER OF FARMS, FARM ACREAGE, AND SPECIFIED FARM VALUES, BY COUNTIES AND MINOR CIVIL DIVISIONS: 1930-Continued

na provinskom na kalence na svenska na svenska na svenska politika svenska svenska svenska svenska svenska sven	sky manufacture for the second second				VISION									
	1	ALL LA	ND IN FAR	мя, арк	IL I, 1939	, CLABSIF	IED ACCO	RDING T	O USE IN I	.929	SPECIFIED	FARM VAL	UES, APRIL	1, 1930
COUNTY AND MINOR LIVEL DIVESION	Num- ber of forms April 1,	All land in farms	C Crops	rop land Crop	Idle or	Pa Plow-	sture lan Wood-	A11	Wood- land not used for pasture	All other land in farms	Farm land and buildings	All farm buildings	Farmers' dwellings	Farm imple- ments and ma-
	1930		har vested	failure	failow	able	land	other			(dollars)	(dollars)	(dollars)	chinery
Regarded and an advantation of the state of the		(45768)	(neres)	(acres)	(BCres)	(acres)	(acres)	(acrea)	(acres) 68, 253	(acres) 6, 429	8, 198, 254	2, 570, 135	1, 840, 823	(dollars) 398, 970
Bulloch Cousty	3, 190	282, 880	136, 939	875	11, 305	4, 356	43, 203 470	11, 520	3,920	183	607, 340	169, 725	126,095	45, 935
Dist. 44, Sink Hole. Dist. 45, Club House. Dist. 46, Leekhart Dist. 47, Brier Patch Dist. 1848, Hagaa. Dist. 1249, Statestoro. Dist. 1249, Bay Dist. 1249, Bay Dist. 1247, Emit. Dist. 1573, Bitch. Dist. 1574, Brooklet. Dist. 1573, Bitch. Dist. 1573, Bitch. Dist. 1573, Bitch. Dist. 1803, Nevila.	237 137 153 2900 845 486 130 268 298 196 473 196	$\begin{array}{c} 16,878\\ 12,039\\ 14,287\\ 35,898\\ 32,099\\ 41,354\\ 13,514\\ 23,434\\ 27,738\\ 21,148\\ 28,069\\ 16,436\\ \end{array}$	11, 559 6, 302 5, 640 16, 536 15, 003 24, 597 3, 841 16, 315 13, 459 8, 850 19, 611 7, 226	68 13 83 176 119 25 106 79 98 68 35	714 719 1, 026 2, 614 1, 408 1, 370 456 762 414 1, 100 110 612	60 519 1, 580 360 443 15 356 132 360 353 169	1, 149 394 6, 237 1, 816 8, 897 1, 969 12, 293 2, 613 3, 136 3, 415	48 408 8, 162 87 416 325 182 980 555 169 290	3, 615 6, 186 6, 189 12, 484 4, 922 7, 809 9, 630 431 6, 208 4, 286 2, 573	148 101 497 815 570 219 114 1, 369 327 2, 136	376, 700 333, 225 613, 800 769, 988 2, 069, 255 183, 800 787, 080 722, 730 606, 545 691, 816 431, 975	$116, 280 \\ 87, 700 \\ 173, 350 \\ 245, 716 \\ 653, 130 \\ 59, 015 \\ 263, 030 \\ 271, 625 \\ 171, 485 \\ 227, 565 \\ 131, 505 \\ $	76, 633 50, 760 126, 630 174, 640 464, 315 44, 550 212, 325 204, 200 112, 955 162, 405 75, 815	16, 835 22, 975 25, 585 50, 752 72, 590 8, 990 33, 285 81, 318 27, 559 44, 112 17, 037
Burke County	8, 673	277, 798	187, 613	2, 588	46, 471	5, 584	7, 189	5,017	50, 192	23, 184	6, 506, 588	1,971,454	1, 243, 786	348, 881
Dist. 60, Waynesboro Dist. 61, Munnerfyn Dist. 62, Waynesboro Dist. 63, Alexander Dist. 64, Fardes Dist. 66, Tarvers Dist. 66, MeNorfill Dist. 66, Green Cut Dist. 69, Keys Dist. 69, Keys Dist. 70, Cabes Dist. 71, Harrells Dist. 72, Gouga Dist. 73, Midville Dist. 74, Barkeamp	289 186 216 263 264 191 279 279 278 289 289 284	17, 484 16, 960 12, 129 14, 447 28, 783 16, 974 28, 948 28, 160 28, 713 13, 863 13, 863 16, 720 17, 352 23, 263 16, 785	10, 843 7, 809 8, 605 8, 387 9, 714 11, 349 8, 763 9, 302 12, 528 6, 299 6, 924 8, 680 12, 698 16, 143 6, 129	84 6 59 199 91 377 315 306 301 102 75 219 322 122	1, 234 2, 131 936 2, 702 4, 300 1, 378 5, 524 9, 042 4, 737 2, 517 1, 833 756 3, 927 4, 077	408 266 581 242 281 810 816 824 232 144 93 195 88 356 598	363 130 370 1,018 27 635 838 357 67 2 336 565 1,941 230	829 1,130 807 72 22 165 837 97 641 103 182 182 182 182 172 1,022	1,877 4,279 464 1,429 8,773 1,275 3,876 4,768 9,247 3,998 1,458 4,760 2,567 2,477 3,945	2,346 1,158 686 1,106 438 909 5,221 3,444 940 434 447 1,003 477 3,925 652	721,060 259,740 380,080 321,000 475,500 827,495 333,675 499,421 507,209 270,265 283,141 387,194 448,972 441,626 350,210	228, 676 77, 576 110, 445 142, 030 168, 010 205, 450 95, 630 131, 949 200, 396 89, 270 79, 605 107, 615 106, 556 110, 549 108, 700	$\begin{array}{c} 91,085\\ 50,495\\ 73,525\\ 86,950\\ 127,060\\ 151,895\\ 57,705\\ 81,130\\ 133,225\\ 57,080\\ 51,525\\ 57,080\\ 51,525\\ 77,770\\ 65,021\\ 79,690\\ 59,630\\ \end{array}$	$\begin{array}{c} 31,900\\ 18,982\\ 18,838\\ 21,175\\ 13,167\\ 17,218\\ 21,096\\ 25,350\\ 45,036\\ 10,783\\ 9,434\\ 33,132\\ 16,855\\ 25,826\\ 40,090\\ \end{array}$
Butts County	1, 941	85, 127	35, 464	814	10, 417	6, 692	7, 292	7, 192	11, 528	5, 728	2, 156, 139	828, 542	587, 979	185, 182
Dist. 552, Iren Spring Dist. 609, Dublin. Dist. 619, Towaliga Dist. 612, Jackson. Dist. 613, Goodys. Dist. 614, Indian Spring Dist. 615, Buttrill. Dist. 616, Wortzville	186	8, 982 7, 044 13, 426 14, 639 11, 816 6, 360 12, 688 18, 172	2, 803 1, 631 5, 901 7, 233 5, 461 1, 742 7, 052 8, 641	227 176 170 151 5 25 8 8 52	1, 308 852 1, 779 1, 216 281 1, 434 1, 913 1, 636	$1,166 \\ 933 \\ 240 \\ 1,249 \\ 1,595 \\ 285 \\ 695 \\ 529 \\$	888 695 1, 151 1, 948 580 471 420 1, 139	480 1, 912 894 717 465 1, 495 1, 059 220	1, 530 625 2, 714 1, 314 1, 263 666 971 2, 445	632 220 577 811 2, 166 242 570 510	200, 216 109, 200 330, 420 595, 453 216, 509 151, 635 356, 565 196, 141	78, 295 45, 100 130, 270 231, 970 71, 079 57, 550 136, 025 83, 253	55, 550 32, 950 82, 205 164, 790 40, 169 48, 340 101, 075 56, 900	12, 115 8, 975 18, 250 28, 032 11, 315 7, 239 36, 005 13, 251
Calbour County	1, 694	110, 370	62, 133	660	8, 918	1, 861	5, 671	935	27, 525	7, 667	3, 288, 884	807, 990	555, 225	188, 766
District 274 District 628 District 1122 District 1394 District 1316	414 225 498 91 416	14, 068 24, 490 33, 839 11, 713 26, 260	12, 145 12, 279 18, 524 3, 211 15, 974	41 820 51 173 75	487 568 1, 233 659 971	323 260 550 91 637	341 1, 443 2, 777 529 581	85 100 16 14 720		354 5 4,066 2,579 663	561, 390 903, 995 778, 872 180, 685 863, 942	223, 100 83, 005 228, 465 60, 775 212, 645	157, 400 49, 515 166, 050 31, 550 150, 710	27, 894 36, 410 57, 838 10, 542 56, 082
Camden County	366	108, 065	8, 585		2, 153	1, 265	52, 542	6, 924	19, 284	16, 897	1, 143, 120	276, 760	188, 610	29, 047
Dist. 29, St. Marys Dist. 30, Baileys Mills. Dist. 31, Satilia Mills. Dist. 32, Tompkins. Dist. 33, Wavefly. Dist. 33, Wavefly. Dist. 270, Terboro. Dist. 1666, Kingsland.	22 24 81 148	7, 945 3, 661 13, 604	347 166 219 224 853 1, 396 380	56 25 22 287	443 18 262 1, 121	223 32	27, 508 10 1, 970 145 15, 609 7, 300	1 3, 125 1, 065	278 8, 155 8, 540	1, 391 907 6, 489	267, 400 83, 500 208, 275 79, 250 115, 445 303, 750 135, 500	57, 245 18, 795 26, 935	21, 350 7, 455 37, 300 12, 815 24, 415 61, 125 24, 150	3, 452
Campbell County	1	·	29, 474			4, 869	11, 326	5, 755	88, 747	6, 352	3, 035, 278	1, 199, 780	903, 045	184.039
Dist, 499, Red Oak. Dist, 612, Palmetto. Dist, 731, Sandtuwn. Dist, 733, Campbellton. Dist, 754, Old Ninth. Dist, 757, Geodés. Dist, 157, Geodés. Dist, 1134, Fairburn. Dist, 1145, Rivertown. Dist, 1145, Rivertown. Dist, 1204, Union.	212 125 100 91 133 290 100 84 84	12, 058 11, 052 9, 701 8, 969 14, 102 16, 653 13, 878 4, 911	4, 847 4, 001 2, 285 1, 946 1, 917 5, 655 2, 214 1, 647 987	53 67 62 92 142	1, 623 989 1, 282 782 2, 442 1, 232 929	314 453 698 343 239 208	1,865 1,666 440 859 970 1,424 1,878 1,772 255 197	785 376 85 657 499 2,232 19 630	1,907 5,274 6,4,672 7,2,877 4,355 2,3,447 7,906 815	228 627 790 2, 270 632 404 285	685, 250 305, 375 279, 525 169, 168 232, 800 248, 040 637, 225 161, 770 160, 535 165, 600		249, 290 31, 075 54, 950	11, 605 13, 090 45, 264 13, 339 6, 642
Candler County	1, 180	106, 961	47, 788	674	5, 551	8, 134	15, 728	3, 655	21, 308	4, 128	2, 753, 550	1	540, 112	89, 327
Dist. 1685, Metter Dist. 1733, Lanier. Dist. 1734, Cilvetown Dist. 1738, Pulaski Dist. 1738, Aline. Dist. 1737, Evergreen	. 198 . 274 . 198	19, 362 9, 207 27, 246 17, 762	10, 686 9, 747 4, 125 11, 468 7, 927 3, 841	163 1 159 26 130	468 806 1, 324 654	705 703 128 5,228	4, 051 1, 688 1, 881 522 640 6, 940	408 678 156 1,828 536	2, 360 4, 924 688 5 10, 730 1 2, 580	310 988 1, 193 1, 223 61	601, 975 540, 050 206, 725 629, 870 495, 120 219, 810	173, 255 210, 325 62, 850 185, 685 129, 415	117, 390 134, 200 41, 750 129, 042 73, 585	18, 658 16, 886 9, 654 19, 467 20, 118
Carroll County	- Hopkins Granders		139, 222			14, 332	21, 146	9, 739	59, 780	13, 527	10, 365, 332	4, 071, 765	2, 878, 805	570, 767
Dust. 642, Villa Rica. Dist. 649, Temple Dist. 682, Whitesburg	2345 4346 2005	201 4003	8, 863 9, 971 4, 813	94	612	1,466	1, 599 1, 558 797	975	4,860	034	761, 595 701, 412 330, 072		179, 625 183, 460	33,041

NUMBER OF FARMS, FARM ACREAGE, AND SPECIFIED FARM VALUES, BY COUNTIES AND MINOR CIVIL DIVISIONS: 1930—Continued

5-12-2-2-2-2-2-2-2-2-2-2-2-2-2-2-2-2-2-2		ALL LA	ND IN FAI	RMS, APP	UL 1. 1930	CLASSI		RDING T		1020	RDFCIPITT	FIDS VIT	UES, APRIL	1 1020
	Num- ber of			rop land			asture lan							
COUNTY AND MINOR CIVIL DIVISION	farms April 1, 1930	All land in farms	Crops har- vested	Crop failure	Idle or fallow	Plow- able	Wood- land	All other	Wood- land not used for pasture	All other land in farms	Farm land and buildings	All farm buildings	Farmers' dwellings	Farm imple- ments and ma- chinery
		(acres)	(acres)	(acres)	(acres)	(acres)	(acres)	(acres)	(acres)	(acres)	(dollars)	(dollars)	(dollars)	(dollars)
Garroll County Continued. Dist, 713, Roopville Dist, 724, Carrollton Dist, 726, Cross Plains Dist, 1006, Smithfield Dist, 1111, Bowdon Dist, 1122, Fairplay Dist, 1122, Kansas Dist, 1163, Lowell Dist, 1240, Turkey Creek Dist, 1240, Turkey Creek Dist, 1310, New Mexico Dist, 1310, New Mexico Dist, 1346, Clem Dist, 1486, Slem Dist, 1486, Mandeville Dist, 1527, Victory Dist, 1533, Tyus Dist, 1541, Banning Dist, 1542, Hulett	857 221 132 335 129 112 162 167 71	$\begin{array}{c} 15,423\\ 41,187\\ 7,781\\ 18,818\\ 18,465\\ 11,454\\ 6,377\\ 15,172\\ 7,503\\ 7,903\\ 7,917\\ 8,105\\ 8,643\\ 8,643\\ 8,643\\ 8,428\\ 8,428\\ 8,658\\ 2,811\\ 5,767\\ \end{array}$	$\begin{array}{c} 9,198\\ 24,241\\ 3,359\\ 0,555\\ 9,547\\ 5,570\\ 9,633\\ 3355\\ 2,832\\ 4,460\\ 3,935\\ 1,391\\ 3,936\\ 5,295\\ 4,178\\ 5,293\\ 4,178\\ 5,295\\ 4,178\\ 5,295\\ 4,178\\ 5,295\\ 4,178\\ 5,295\\ 4,178\\ 5,295\\ 4,178\\ 5,295\\ 4,178\\ 5,295\\ 4,178\\ 5,295\\ 4,178\\ 5,295\\ 4,178\\ 5,295\\ 4,178\\ 5,295\\ 4,178\\ 5,295\\ 4,178\\ 5,295\\ 4,178\\ 5,295\\ 4,178\\ 5,295\\ 4,178\\ 5,295\\ 4,178\\ 5,295\\ 4,178\\ 5,295\\ 4,295\\$	50 172 100 45 63 49 86 19 73 10 0 0 2 5 8 8 37 22 38	$\begin{array}{c} 496\\ 1,502\\ 907\\ 1,423\\ 26\\ 336\\ 601\\ 601\\ 601\\ 462\\ 473\\ 462\\ 473\\ 462\\ 107\\ 573\\ 104\\ 647\\ \end{array}$	1,450 1,658 411 78 844 431 327 1,540 956 452 452 198 738 370 260 260 260 260 260 316	976 2, 878 965 2, 252 508 666 611 396 816 816 873 406 210 792 956 743 806 261 581	288 1,472 4 1,124 912 1,184 255 306 110 203 498 232 69 168 216 69 6 769 6 37	$\begin{array}{c} 2,473\\ 7,910\\ 1,948\\ 6,903\\ 3,605\\ 2,207\\ 1,418\\ 2,609\\ 1,948\\ 2,135\\ 1,328\\ 1,810\\ 1,103\\ 2,619\\ 1,828\\ 1,817\\ 905\\ 606\\ 1,515\\ \end{array}$	483 1, 354 187 883 1, 101 589 208 814 231 500 105 524 919 919 511 274 249 143	739, 100 2, 361, 775 420, 690 844, 695 415, 732 204, 100 204, 135 338, 780 274, 900 95, 180 275, 120 454, 270 329, 700 321, 330 122, 910 117, 560	$\begin{array}{c} 253,675\\ 1,018,025\\ 61,265\\ 155,450\\ 367,175\\ 124,110\\ 105,035\\ 195,175\\ 73,395\\ 96,425\\ 96,425\\ 124,775\\ 129,900\\ 32,870\\ 128,505\\ 127,745\\ 133,850\\ 142,505\\ 142,505\\ 67,800\\ 55,700\end{array}$	189, 450 650, 565 466, 756 102, 900 276, 030 856, 555 68, 035 139, 165 139, 165 78, 200 78, 200 78, 200 78, 200 97, 100 97, 100 122, 455 126, 175 100, 165 106, 750 43, 805	$\begin{array}{c} 21,708\\ 134,31.6\\ 8,34.3\\ 26,630\\ 62,725\\ 24,240\\ 12,115\\ 31,237\\ 17,375\\ 12,388\\ 14,686\\ 14,686\\ 15,158\\ 24,863\\ 17,378\\ 20,388\\ 26,625\\ 12,584\\ \end{array}$
Catoosa County	974	77, 817	21, 117	1,052	9, 591	8, 890	4, 170	2, 904	25, 052	5, 941	2, 854, 112	859, 630	595, 990	148, 055
Dist. 930, Ringgold. Dist. 1084, Graysville Dist. 1094, Chambers Dist. 1095, Blackstock Dist. 1096, Ninth. Dist. 1109, Catoosa Dist. 1110, Wood Station Dist. 1555, Boynton	208 86 110 135 51 159 129 96	16, 309 6, 066 8, 571 12, 304 3, 946 13, 129 11, 931 5, 561	4,519 1,752 1,770 3,795 1,152 3,080 3,228 1,821	41 300 72 49 358 5 67 160	2,830 1,114 585 969 576 1,700 1,518 299	835 249 2, 921 844 631 583 1, 350 1, 277	796 539 451 120 604 600 663 397	$120 \\ 389 \\ 326 \\ 190 \\ 145 \\ 1,046 \\ 346 \\ 342 \\ 342 \\ 342 \\ 342 \\ 389 \\ 342 \\ 34$	6, 466 1, 463 1, 963 5, 243 5, 060 3, 642 952	$702 \\ 260 \\ 483 \\ 1,094 \\ 217 \\ 1,055 \\ 1,117 \\ 313$	594, 285 316, 467 332, 000 260, 800 307, 535 371, 450 258, 700 322, 875	197, 270 72, 040 109, 525 62, 050 114, 645 120, 950 83, 450 99, 700	142, 520 42, 850 76, 575 49, 330 76, 275 81, 090 59, 275 68, 075	35, 180 6, 959 17, 800 12, 728 20, 015 21, 825 13, 378 20, 170
Charlton County		158, 415	5, 675	1, 115	3, 333	1, 891	80, 085	19, 287	87, 829	4, 200	1, 325, 000	246, 665	131, 870	57, 815
Dist. 32, Folkston Dist. 950, Galneyville Dist. 1142, Traders Hill Dist. 1193, Thick Branch Dist. 1220, Moniac Dist. 1254, Winokur	88 38 56 43 40 40	11, 706 28, 314 45, 193 5, 907 54, 367 7, 868	1,170 800 1,233 690 1,176 606	149 231 310 63 353 9	666 408 697 193 1,032 277	167 290 672 31 714 17	156 18, 891 23, 901 6 36, 766 365	37 1, 685 17, 330 235	9, 237 5, 043 409 4, 932 11, 691 6, 517	124 906 641 52 2,400 77	191, 800 280, 200 319, 800 55, 900 423, 000 54, 300	55, 580 40, 900 66, 410 16, 450 51, 050 16, 275	37, 480 15, 325 37, 100 10, 975 22, 500 8, 490	10, 075 14, 290 13, 850 3, 370 13, 665 2, 565
* Chatham County		39, 971	5, 928	286	2, 133	4, 235	8, 666	3,093	8, 678	6, 952	2, 630, 855	574, 010	322, 570	99, 829
District 5. District 6. District 7. District 8. All other minor civil di- visions (4)1.	41 80 65 88 7	3, 552 11, 324 9, 646 15, 409 40	537 1, 540 1, 438 2, 375 38	24 223 39	111 888 669 465	395 544 150 3, 146	981 1, 729 2, 470 3, 486	97 5 1, 761 1, 230	969 2, 653 2, 412 2, 644	462 3, 941 523 2, 024 2	794, 820 919, 200 294, 060 550, 610 72, 165	158, 950 164, 850 46, 645 150, 495 44, 070	98, 750 91, 750 29, 020 80, 300 22, 750	12, 265 15, 931 15, 748 44, 200 11, 185
Chattahoochee County_	299	51, 593	10, 831	35	7, 696	1, 660	6, 842	984	17, 138	6, 407	455, 181	144, 500	99, 105	43, 164
Dist. 678, Goblers Hill Dist. 787, Halloca. Dist. 104, Cusseta Dist. 1104, Cusseta Dist. 1107, Pine Knot Dist. 1153, Big Sandy	22 05 85 69 58	6, 802 8, 116 17, 757 10, 459 8, 399	1, 054 2, 168 2, 456 3, 022 2, 131	35	474 2, 237 2, 229 1, 701 1, 055	585 117 405 366 187	885 1, 053 3, 225 979 700	60 265 105 175 379	2, 832 1, 725 6, 837 2, 970 2, 774	972 551 2,500 1,211 1,173	65,010 71,245 135,270 98,280 85,376	19, 375 27, 040 35, 895 35, 830 26, 360	12, 635 18, 570 24, 475 24, 085 19, 340	8, 290 5, 745 9, 546 15, 803 3, 980
Chattooga County	1, 587	142, 609	42, 319	3, 282	14, 865	8,785	9, 230	5, 563	51, 418	7, 197	3, 773, 206	1, 174, 479	746, 103	259, 608
Dist. 870, Trion Dist. 925, Summerville Dist. 940, Dirt Town Dist. 9640, Dirt Town Dist. 961, Seminole Dist. 968, Alpine Dist. 1083, Coldwater Dist. 1083, Coldwater Dist. 116, Dirtseiler Dist. 1382, Haywood Dist. 1484, Lyerly	203 251 125 216 98 130 204 122 81 58 99	$\begin{array}{c} 17, 237\\ 22, 550\\ 12, 504\\ 20, 886\\ 8, 308\\ 13, 374\\ 14, 679\\ 14, 832\\ 5, 103\\ 4, 704\\ 8, 432 \end{array}$	5, 494 6, 140 2, 807 5, 979 2, 891 2, 737 5, 587 4, 267 2, 093 1, 285 3, 039	137 859 182 121 332 175 618 275 247 140 196	$\begin{array}{c} 1,308\\ 2,523\\ 1,220\\ 2,011\\ 160\\ 1,020\\ 1,741\\ 2,411\\ 760\\ 130\\ 1,581\\ \end{array}$	192 1,480 166 2,525 367 1,308 452 751 310 671 513	$\begin{array}{c} 874\\ 1, 107\\ 1, 701\\ 1, 094\\ 369\\ 526\\ 1, 593\\ 249\\ 294\\ 426\\ 997\\ \end{array}$	$\begin{array}{c} 1,399\\ 829\\ 1,043\\ 101\\ 294\\ 155\\ 1,129\\ 203\\ 214\\ 82\\ 114\\ \end{array}$	5,533 8,379 4,785 8,758 3,121 6,857 3,141 6,186 998 1,840 1,820	2, 300 1, 233 600 297 774 566 418 490 187 130 172	$\begin{array}{c} 536,781\\ 1,003,570\\ 193,000\\ 468,418\\ 138,200\\ 261,010\\ 520,778\\ 216,399\\ 105,950\\ 62,250\\ 266,850\end{array}$	216, 945 277, 633 42, 760 183, 383 33, 900 71, 200 157, 036 59, 617 30, 040 16, 580 85, 335	94, 965 187, 618 27, 485 121, 673 23, 925 52, 675 100, 470 36, 512 18, 080 12, 100 70, 600	27, 355 53, 450 15, 124 41, 074 9, 577 15, 715 46, 060 19, 937 10, 740 3, 120 16, 850
Cherokee Countr	0 /50	188, 475	50, 440	974	13, 767	7, 374	23, 479	8, 842	72, 584	11,045	4, 888, 195	1, 859, 680	1, 869, 745	287, 160
Dist. 792, Canton Dist. 792, Canton Dist. 817, Hells Dist. 817, Hells Dist. 890, Woodstock Dist. 900, Solacoa Dist. 900, Cross Roads Dist. 1000, Cross Roads Dist. 1008, Harbins Dist. 1010, Hickory Flat Dist. 1015, Lickskillet Dist. 1015, Kickskillet Dist. 1028, Fairplay Dist. 1028, Fairplay Dist. 1028, Fairplay Dist. 1028, Ball Ground Dist. 1174, Little River Dist. 1279, Sizes	$\begin{array}{c} 266\\ 125\\ 167\\ 229\\ 84\\ 115\\ 207\\ 142\\ 251\\ 164\\ 122\\ 78\\ 86\\ 149\\ 158\\ 109\\ \end{array}$	20, 555 6, 163 13, 116 11, 955 7, 858 13, 676 13, 426 14, 781 16, 648 10, 916 8, 939 11, 557 12, 157 8, 165 9, 580 8, 977	$\begin{array}{c} 4,971\\ 2,251\\ 3,762\\ 4,898\\ 1,828\\ 2,070\\ 4,432\\ 3,249\\ 5,173\\ 3,636\\ 2,810\\ 2,445\\ 1,810\\ 1,631\\ 2,847\\ 2,627\\ \end{array}$	237 35 18 94 46 19 3 165 88 139 15 5 83 16 16	$ \begin{array}{c} 1, 457\\ 679\\ 265\\ 879\\ 818\\ 707\\ 514\\ 1, 014\\ 1, 931\\ 1, 224\\ 753\\ 1, 224\\ 753\\ 1, 224\\ 753\\ 1, 294\\ 1, 063\\ 1, 002\\ \end{array} $	1, 126 253 651 669 320 25 403 508 911 39 952 807 170 163 50 80 327	$\begin{array}{c} 3,680\\ 1,165\\ 1,682\\ 1,412\\ 913\\ 754\\ 1,249\\ 2,282\\ 1,907\\ 318\\ 1,905\\ 1,318\\ 1,309\\ 1,348\\ 1,309\\ 1,348\\ 1,637\\ \end{array}$	$\begin{array}{c} 397\\ 116\\ 136\\ 919\\ 220\\ 890\\ 729\\ 254\\ 172\\ 2,260\\ 422\\ 265\\ 403\\ 567\\ 838\\ 254\end{array}$	8, 167 1, 267 6, 090 2, 393 3, 820 7, 351 5, 663 5, 925 3, 209 1, 771 4, 834 6, 563 2, 952 2, 952 3, 2, 952 3, 2, 953 3, 2, 955 3, 3, 655 3, 3, 955 3, 95	520 307 512 601 230 1, 833 417 101 464 1, 431 627 526 627 913 908 749	563, 940 182, 730 368, 700 855, 720 131, 340 188, 950 201, 340 201, 340 201, 340 201, 340 201, 340 201, 340 201, 590 231, 410 282, 850 318, 625 206, 950 263, 190	208, 565 00, 400 145, 100 243, 375 53, 700 060, 350 165, 775 84, 200 167, 285 123, 000 73, 805 58, 015 61, 690 169, 200 96, 400 88, 700	$\begin{array}{c} 131, 570\\ 43, 910\\ 121, 425\\ 200, 655\\ 88, 330\\ 41, 965\\ 135, 116\\ 58, 505\\ 116, 260\\ 85, 650\\ 47, 975\\ 34, 345\\ 40, 500\\ 141, 875\\ 69, 850\\ 58, 575\\ \end{array}$	$\begin{array}{c} 13,735\\11,145\\14,689\\35,535\\13,370\\17,565\\17,565\\19,015\\13,662\\380,952\\12,145\\16,780\\20,415\\15,161\\13,961\\13,961\\13,924\\5\\11,750\end{array}$

¹ Districts: 1, 2, 3, and 4.

NUMBER OF FARMS, FARM ACREAGE, AND SPECIFIED FARM VALUES, BY COUNTIES AND MINOR CIVIL DIVISIONS: 1930—Continued

	i -	ALL LA	NO IN FAR	M8, APR	1, 1, 1939	, CLASSIF	IED ACCO	EDING T	O USE IN	1929	SPECIFIED	FARM VAL	UES, APRIL	1, 1930
COUNTY AND MINOR CIVEL DIVERDN	Num- ter of farms April	All land in farms	Crops	rop land Crop	Idie or	Pi Plow-	wood-	All	Wood- land not used for pasture	All other land in farms	Farm land and buildings	All farm buildings	Farmers' dwellings	Farm imple ments and m chiner
	19630		unr- Vested	failure	fallow	able	land	other (acres)	(acres)	(acres)	(dollars)	(dollars)	(dollars)	(dollar
Bartheligh an		(BCTES)	(ecres)	(geres)	(acres) 7,547	(BCTER) 2,066	(acres) 5, 153	2,157	9, 814	4, 370	3, 475, 150	1, 223, 810	797, 575	199, 8
Clarke County	1,041	57, 667 3, 786	26, 259 1, 966	<u>901</u> 87	267	340	495	148	211 1, 519	274 144	558, 405 260, 535	207, 710 75, 500	107, 120 40, 050	50, E
Dist. 216, Athens Dist. 217, Georgia Factory Dist. 218, Puryears Dist. 218, Sandy Creek	87 77 182 143	5, 881 5, 881 12, 224 7, 297	2, 165 4, 931 3, 653	23 21 19	297 1, 642 1, 142	238 648 72	1, 324 1, 238 91	171 146 639 215	1, 519 3, 339 1, 145 839	259 536 629	656, 445 314, 640 763, 210	75, 500 214, 925 124, 735 331, 080	40,050 135,300 90,900 247,615	14, (34, 2 21, (39, 1
Dist. 220, Bucks Branch Nat. 241, Bradberrys	285 182	11,013 7,550	6, 698 2, 513	53	1,671 1,107	377 175 139	621 584 589	298 447	941 1, 344	1,612 467	268, 075 522, 390	78, 575 129, 210	50, 190 89, 150	8, 22,
Mar. 1347, Kenneys Mat. 1467, Princeton Fac- lery	113 52	7, 386 2, 548	3, 158 965	98	1, 144 277	139 77	211	93	476	449	131, 450	61, 575	37, 250	8,
Clay County	987	78,999	48, 245	224	3, 164	8, 979	5, 208	1,118	12, 187	5, 878	1, 808, 385	592, 685	426, 705	107,
Dist. 431, Town Dist. 749, Cotton Hill		10, 487 30, 852 17, 340	9,000 14,669 13,889 8,687	66 82 10 72	604 2, 166 331 63	193 1, 885 336 565	517 2, 314 811 1, 564	$ \begin{array}{r} 15 \\ 760 \\ 118 \\ 223 \end{array} $	98 6, 148 1, 650 4, 291	2, 828 195 2, 855	341, 400 507, 060 499, 375 400, 550	148, 850 158, 690 161, 470 123, 675	116, 630 117, 240 122, 510 70, 325	13, 33, 35, 25,
Dist. 1579, 26010	1/4	18,320 63,751	25, 414	751	11, 989	1, 748	3, 939	5,038	8, 242	6, 635	3, 735, 010	1, 227, 240	901, 245	169,
Clayton County	55	65,157 7,382	1, 657	19 112	1, 180	355 202	468 472	345 432	337 867	796 532	99, 655 359, 195	42, 305 107, 850	26, 800 78, 865	5, 11,
Dist. 548, Riverdale Dist. 1698, Jonasboro Dist. 1189, Adamson	169 297 178	21,310 7,883	7, 305 3, 405	821 82 50	3, 616 1, 681	605 200	1, 417 411	1,302 823	4,236	2, 508 243 319	833, 850 387, 450 235, 800	295, 375 166, 310 75, 000	214, 975 122, 715 55, 150	34, 36, 7,
That LANG WILLING WEIGHT		4,923 5,632	2,064	94	1, 117 1, 150 488	166 14 43	155 427 127	700 534 684	352 114 826	1,378 177	769, 200 613, 590	182,475	55, 150 136, 090 204, 600	24, 25,
Dist. 1446, Oak Dist. 1446, Parest Park Dist. 1651, Lovejoy	165	4,875 6,589	2,490 3,115	40 53	1,440	158	462	218	472	682	436, 270	118, 925	62, 050	24,
Clinch County		59, 864	6, 835	180	1, 285	2, 195 72	36, 289	1, 356	11, 139 10	585 13	641, 920 15, 800	216, 395 5, 475	170,015	32,
Dist. 976, Magnolia Dist. 1983, Cogdell Dist. 1141, Wiregrass	18 15 19	1, 924 1, 862 3, 081	240 325 373	3 10	117 73 54	48 47	635	360	735	35	15,800 10,225 40,800	2, 810 17, 050 26, 150 103, 600	4, 190 2, 190 8, 875	29
Dist. 1219, Fargo Dist. 1224, Homerville Dist. 1286, Du Pent	24	619 12,442	77 1,356	3 53	346	97 188 346	4, 032 6, 998	83 882	. 345 6, 232 459	23 152 58	36,900 275,200 89,300 4,800 125,710 43,185	26, 150 103, 600 25, 700	22, 500 87, 200 16, 750	11
Dist. 1289, Du Pent Dist. 1365, Withers Dist. 1389, Argyle Dist. 1766, Arabi	40 40 41 81	9,973 81 21,310	905 49 9 184	74 	251 24 127	1, 183	0, 998	002	400	138	4,800 125,710	25, 700 1, 800 20, 880 12, 930	16,750 1,550 17,295	1
Dist. 1766, Arabi	57	8, 572	2, 184 1, 326		219	210	3, 460	30	3, 168	159			9, 465	45
Gebb County		170, 368	68, 420	1,094	15, 297	9,869	15,754	8,452 59	33, 524 435	17,858	8, 874, 498	3, 186, 700 27, 415	2, 183, 910	405
Dist. 845, Ruswell Dist. 845, Powder Springs Dist. 851, Acworth		1, 421 16, 551 14, 743	488 7, 571 5, 781	66 142	1, 281 936	626 500	1,883	1,380	2,873	871 396	62, 600 842, 055 515, 225	262, 130 246, 125	201,045	30 24
Dist. 881, Acworth Dist. 887, Cattes Dist. 897, Merritta. Dist. 998, Marietta Dist. 991, Gritter Dist. 991, Big Shast y. Dist. 991, Critter Dist. 992, Lemons Dist. 1292, Sanyraa Dist. 1292, Sanyraa	. 231 . 161	10,002	4, 537	. 2	1,240	83	655 492	850 406	1, 375	509	617,450	250, 500 61, 635 692, 635	154, 900 47, 360 362, 060	32 3 96
Dist. 998, Marietta Dist. 911, Gritter	. \$84 . 376 . 301	28, 983 17, 298 13, 899	12,045 9,481 5,306	108	2,922	3,076 271 216	4, 196 869 1, 403	1.873	2,655	2, 559 1, 131 1, 936	2, 269, 560 845, 280 488, 910 528, 230 199, 740 825, 650	280, 055	198,040	1 57
Dist. 982, Lemens.	79	4,195	月 1.141	1 94	1 137	402	1,408 651 183	167	1,523	1 250	528, 230 199, 740	259, 820 60, 315	147,950 42,180	1 17
Fight herein thereit			2, 585 3, 672 2, 668 2, 668 2, 468	32 5	267	948	606 366	107	753	3,229	1 198,000	1 41,140	286,800	1
Think I Rate Prost Charles	1 1593	1 3, 568	1,812	14	497	202	389 291	39	872	161	181, 600 282, 563	58, 425 105, 655	42, 900 87, 675	2 1
Dist. 1378, Anstell Dist. 1378, Howells Dist. 1396, Lost Mountain.	193 97 29	5,541	1,767 1,899 468	81	492	486	538 413 205	79	1,898	194	139, 630	62, 800 40, 350	87, 675 32, 250 29, 725 23, 350 46, 750	
Dist. 1548, Vinings. Dist. 1648, Mackland Dist. 1679, Fullers	112	5, 661	2, 191 1, 201	12	518	818	202		1, 321	. 1 591	202,030	00,200	46, 750 36, 620	
Coffee County	18, 046	\$68, 528	84, 581	1,080	12, 307	1, 895	47, 498	3, 198	89, 275	28, 774			1, 130, 820	
Dist. 437. West Grees Dist. 748, Douglas) 682	81,673	6, 57) 27, 585	236	1, 727 3, 452	580	687 11, 778	1, 51	25, 16	2,605	459, 190 2, 360, 200 907, 065 534, 480 882, 694 245, 650	127, 850 786, 530	87, 200 497, 220	17 141 50 16 51
Dist. 1127, Breaton Dist. 1176, Nicholis		80.347	20, 28 7, 10	71	362	193	20,458	3 120	8.824	974	907, 065 534, 480	786, 530 287, 850 197, 025	172, 525	50
Dist. 1556, Ambrose Dist. 1804, Bridgetown	- 82	13, 189	19, 737 3, 239	105			2,719	51	26, 62 	941 697	882, 694 245, 650	270, 120 84, 490	192,700	16
Colquitt County	for an and the second design of the					····				11, 485				
Dist. 769, Bridge Creek Dist. 1620, Robinson Dist. 1151, Monitrie		15,033	6, 45 7, 50 13, 13	1 24	537	86		7 22	7 4,89	3 367	504,760	106, 740 129, 900) 85,87	
Dist. 1124. Moultweet. Dist. 1134. Moultweet. Dist. 1134. Moultweet. Dist. 1373. Mill Crossk. Dist. 1373. Mill Crossk. Dist. 1374. Ty Ty . Dist. 1342. Thigpes. Dist. 1342. Thigpes. Dist. 1348. Hamilton. Dist. 1348. Hamilton. Dist. 1348. Hamilton.	214	1 10,005) 9,236	17,88	3 68 7 34	653 1, 210	3 1.58) 930	54	2 43	L 71	3 196	1, 161, 325	835, 080 145, 370 99, 040	211, 93 105, 50 54, 73) 2
Dist. 1374, Ty Ty. Dist. 1445, Autosyville		17,006	8,64 7,16		261	865	6, 32, 4, 976	5 1 41	3 49	1 387	572, 020	99,040 142,141 177,990	92,10	1 3
Dist. M82, Thigpen Dist. 1010, Hartofield		7 24,662	7,21	1 100 7 11	922	3 479 3 810	83/ 1.03	5 20 7 14	3 40 4 3,81	7 1, 13 5 53	609, 568 579, 190	148, 43	2 84,960 5 93,084	5 3
Dist. 1548, Marsh.		i 16, 481 i 14, 561 i 19, 555	8,81	1	. 100	576	42	5 12 4 1.02	2 5,76 7 84	2 370	552, 810	120, 714	99,65) 1
Dist. 1883, Degrun Dist. 1883, Degrun Dist. 1887, Croshand Dist. 1685, Norman Park, Dist. 1684, Lee		1	1,62		14	3 155	1,93	1 9	5 16	9 23 7 45	605, 10 174, 930	5 139, 21 51, 68	5 91, 302 5 33, 074	2 2
Dist. 1684. Lee. Dist. 1739, Funsion Dist. 1769, Murphy	14	8 14, 197	1 1,35	1 2	17	234	8, 41 51	0 8,75	7 64	5 i 98'	891, 76 355, 87 734, 89	5 203, 260 0 114, 00) 143, 610	<u>)</u> 3

.

NUMBER OF FARMS, FARM ACREAGE, AND SPECIFIED FARM VALUES, BY COUNTIES AND MINOR CIVIL DIVISIONS: 1930—Continued

	1	ALL L	AND IN PA	RMS AP	PTL 1 109	0 /1 100								
	Num- ber of		1	Crop land		1			O USE IN	1929	SPECIFIEI	PARM VAI	UES, APRIL	1, 1930
COUNTY AND MINOR CIVIL DIVISION	farms April 1, 1930	All land in farms	Crops har- vested	Crop failure	Idle or fallow	Plow- able	Wood- land	All	Wood- land not used for pasture	All other land in farms.	Farm land and buildings	All farm buildings	Farmers' dwellings	Farm imple- ments and ma- chinery
		(acres)	(acres)	(acres)	(acres)	(acres)	(acres)	(acres)	(acres)	(acres)	(dollars)	(dollars)	(dollars)	(dollars)
Columbia County		106, 230	33, 923	1, 219	16, 411	8, 822	15, 376	3, 771	18, 033	8, 675	2, 214, 818	874, 235	567, 765	172, 178
Dist. 125, Evens Dist. 128, Harlem Dist. 128, Harlem Dist. 129, Appling Dist. 131, Winfield Dist. 134, Dunn Chapel Dist. 135, Haren Dist. 1285, Grovetown	241 141 222 141 104 123 147 134	22, 431 13, 266 15, 731 14, 600 12, 894 9, 649 6, 984 10, 675	6, 048 4, 008 6, 271 3, 318 3, 790 3, 739 3, 361 3, 388	324 181 122 86 35 40 83 348	4, 349 1, 831 1, 349 3, 676 1, 292 419 1, 098 2, 397	981 1,094 2,257 759 987 1,479 855 410	1,750 3,463 831 3,363 2,901 1,326 320 1,422	933 754 397 193 909 466 119	4, 483 2, 414 2, 743 2, 142 2, 652 1, 187 233 2, 229	3, 563 275 1, 404 859 1, 044 600 568 362	597, 310 177, 076 402, 914 303, 670 220, 106 179, 595 83, 650 250, 497	224, 265 59, 620 155, 525 135, 265 90, 735 77, 575 33, 900 97, 350	110, 375 40, 850 118, 775 90, 535 54, 930 56, 275 25, 825 71, 700	09, 945 12, 693 15, 972 27, 425 11, 016 13, 840 3, 755 17, 533
Cook County		107, 086	41, 250	273	5, 181	1, 969	11, 791	1, 493	34, 630	10, 519	2, 847, 191	787, 415	473, 530	164, 661
Dist, 1145. Adel Dist, 1166. Lenox Dist, 1311, River Bend Dist, 1401. Cecil. Dist, 1487. Sparks Dist, 1487. Sparks Dist, 1064. Massee Dist, 1761, Greggs		15, 809 17, 644 9, 274 18, 360 18, 975 12, 730 14, 294	7, 120 6, 798 4, 522 5, 576 6, 904 5, 284 5, 046	124 71 14 32 32	1,008 1,189 171 831 942 373 647	386 530 22 210 364 125 332	2, 178 1, 862 62 1, 340 4, 352 125 1, 872	624 551 152 4 162	1, 492 4, 816 4, 264 6, 746 4, 901 6, 570 5, 841	3,001 1,774 233 3,434 1,494 221 362	552, 240 397, 917 173, 800 487, 655 545, 299 420, 030 270, 250	152, 350 90, 110 49, 050 124, 495 141, 795 97, 540 82, 075	94, 790 82, 025 37, 500 76, 260 87, 740 60, 365 54, 850	82, 337 17, 725 11, 687 25, 345 45, 285 19, 984 12, 298
Coweta County	2, 280	193, 965	73, 646	757	32, 194	8, 024	17, 175	8, 215	42, 139	11, 815	4, 879, 211	1, 762, 236	1, 245, 943	324, 243
Dist. 645, Sixth Dist. 646, Fifth Dist. 647, Fourth Dist. 693, Third Dist. 693, Third Dist. 742, Cedar Creek Dist. 746, Seventh Dist. 755, Hurricana Dist. 760, Second Dist. 902, Panther Creek Dist. 139, Grantville Dist. 1388, Turin Dist. 1388, Turin Dist. 1383, Haralson Dist. 1393, Haralson	192 143 179 201 211 133 137 170 259 179 155 103 86 132	$\begin{matrix} 14,554\\ 12,010\\ 18,805\\ 15,853\\ 18,608\\ 10,066\\ 14,435\\ 11,176\\ 18,386\\ 12,782\\ 14,248\\ 11,830\\ 7,129\\ 13,523\\ \end{matrix}$	6, 167 4, 361 4, 709 6, 633 8, 115 3, 797 4, 236 5, 594 8, 987 6, 195 4, 430 4, 052 2, 600 3, 770	13 56 128 119 150 57 29 29 43 43 85 11 44	2,988 3,299 2,113 3,141 1,865 1,469 3,286 1,119 2,892 1,590 2,047 2,347 1,218 2,822	71 481 423 846 1, 812 710 617 327 350 329 713 321 265 759	2, 155 1, 040 998 1, 238 1, 001 2, 597 1, 253 1, 068 1, 377 805 843 975 1, 279	182 323 2, 275 320 557 298 176 368 1, 447 910 332 164 261 604	2,687 2,210 7,270 3,103 4,154 2,140 2,583 1,066 2,934 1,914 3,049 3,720 1,590 3,719	293 240 1, 341 693 677 1, 194 911 1, 422 665 467 2, 829 348 209 526	260, 615 750, 652 370, 659 388, 787 233, 280 286, 765 330, 765 330, 765 330, 765 232, 280 232, 280 232, 350 232, 350 289, 591 131, 859 312, 650	117, 860 264, 166 126, 242 138, 242 138, 242 138, 242 138, 242 138, 242 138, 242 139, 242 107, 400 139, 242 100, 242 100, 245 100, 245 101, 300 93, 270 55, 330 111, 760	86,035 202,503 86,755 103,475 51,090 70,400 81,925 166,235 80,725 80,725 80,725 36,485 78,825	24, 644 40, 849 27, 691 19, 462 19, 462 24, 345 33, 611 30, 301 23, 045 14, 505 16, 802 7, 063 17, 086
Crawford County	959	181, 388	35, 474	3, 124	14, 958	6, 839	20, 331	4, 405	43, 025	3, 232	2, 303, 009	840, 791	473, 870	146, 181
Dist. 494, Beasley Dist. 497, Sandy Point Dist. 521, Hammock Dist. 522, Roger Dist. 532, Roger Dist. 533, Knoxville Dist. 577, Sowell Dist. 577, Sowell Dist. 630, Webb Dist. 1584, Roberta		15, 701 14, 245 13, 561 17, 798 18, 404 12, 477 8, 971 13, 935 16, 146	$\begin{array}{c} 3,603\\ 3,703\\ 2,122\\ 6,502\\ 6,297\\ 2,268\\ 1,785\\ 3,726\\ 5,468 \end{array}$	474 61 136 1, 113 693 41 40 19 547	380 2,834 1,957 1,692 1,291 1,384 2,052 2,090 1,278	1, 749 057 710 565 621 347 493 386 1, 011	2, 225 2, 421 3, 320 1, 000 1, 594 2, 164 1, 601 3, 177 2, 829	1, 467 755 409 487 155 775 149 208	5, 575 3, 155 4, 742 6, 311 7, 490 6, 142 1, 013 3, 978 4, 619	288 359 165 128 353 131 1, 212 410 186	$\begin{array}{c} 143,567\\212,327\\154,407\\674,585\\432,895\\152,020\\105,640\\245,153\\182,415\end{array}$	43, 465 89, 571 48, 760 237, 145 154, 000 64, 800 41, 750 79, 125 82, 175	$\begin{array}{r} 31,275\\51,975\\36,425\\98,470\\82,325\\46,430\\26,805\\46,800\\53,365\end{array}$	7, 217 13, 907 7, 145 40, 052 30, 895 8, 135 11, 353 15, 667 11, 810
Crisp County		140, 825	81, 594	599	7, 153	2, 597	19, 488	4, 828	13, 549	11,017	4, 603, 133	1, 219, 270	794, 810	230, 709
District 732 District 945. District 104 District 1040 District 1040 District 1040 District 1451. District 1607, Hatley	234 819 236 284 323 148	24, 218 24, 512 31, 121 22, 736 27, 598 10, 640	11, 647 15, 258 18, 143 12, 350 17, 920 6, 276	125 11 380 83	1, 245 567 821 1, 675 1, 989 856	195 337 839 474 680 72	8, 174 2, 366 1, 656 2, 816 2, 597 1, 879	741 561 145 2, 250 807 324	977 3, 493 3, 542 2, 276 2, 111 1, 150	1, 239 1, 805 5, 975 884 1, 114	417, 809 792, 964 924, 745 810, 025 1, 358, 915 298, 675	98, 600 260, 490 190, 040 223, 485 349, 555 97, 100	66, 260 174, 370 123, 415 132, 250 227, 290 71, 225	24, 327 48, 525 38, 530 41, 587 64, 445 13, 295
Dade County	486	45, 320	10, 633	609	3, 873	2, 961	4, 495	1, 040	18, 355	3, 354	1, 126, 902	\$18, 250	218, 140	63, 300
Dist. 873, Blygo Dist. 875, Mill Dist. 960, Trenton Dist. 974, Creek. Dist. 1037, Mc Mabon Dist. 1038, Rising Fawn Dist. 1038, Risy Fawn Dist. 129, Upper Dist. 1214, Mountain Dist. 1222, Cole City	32 49 70 63 58 58 14 72 29 43	4, 091 4, 856 4, 301 6, 553 4, 565 4, 948 3, 179 5, 735 1, 974 5, 118	$\begin{array}{c} 683\\ 1, 151\\ 1, 051\\ 1, 297\\ 1, 426\\ 1, 457\\ 340\\ 1, 838\\ 414\\ 976\end{array}$	7 50 10 282 48 54 27 89 7 35	606 223 376 392 452 356 567 431 199 271	208 463 275 533 557 350 90 272 132 81	58 231 596 1, 769 296 140 50 948 217 190	51 53 336 220 31 169 77 93 10	2, 377 2, 076 1, 050 1, 360 1, 625 2, 053 1, 710 2, 011 864 3, 229	101 609 607 700 130 369 895 69 48 326	66, 282 105, 650 174, 850 233, 900 159, 020 115, 900 37, 800 118, 050 53, 050 62, 400	13,000 32,300 62,640 58,400 36,445 31,550 7,700 36,315 21,300 18,600	$\begin{array}{c} 8, 175\\ 21, 375\\ 46, 275\\ 39, 225\\ 25, 250\\ 23, 000\\ 4, 450\\ 25, 715\\ 11, 675\\ 13, 000\\ \end{array}$	8, 190 4, 725 8, 107 12, 132 11, 341 6, 060 1, 325 8, 435 5, 240 2, 745
Dawson County	685	71, 377	18, 752	44	6, 700	1, 784	9, 273	766	36, 738	2, 820	947, 582	298, 155	208, 500	71,425
Dist. 820, Sanford Dist. 830, Amicalola Dist. 916, Shoal Creek Dist. 916, Shoal Creek Dist. 979, Gilmer Cutoff Dist. 989, Yellow Creek Dist. 1028, Baretisville Dist. 1022, Barretisville Dist. 1022, Kilough Dist. 1182, Dawsonville Dist. 1180, Purdy Dist. 11323, High Shoals	73 60 69 43 28 80 84 46 71 79 34 18	6, 008 7, 088 8, 524 3, 589 4, 281 9, 870 5, 465 5, 305 9, 621 4, 053 2, 590	1, 584 847 1, 314 1, 210 398 1, 643 1, 815 1, 070 1, 409 1, 553 654 255	5 5 5 5 14 3	541 786 898 268 387 1, 232 367 508 332 751 536 94	282 117 152 215 5 72 251 89 212 247 128 14	414 645 522 575 404 1,669 564 983 651 1,604 767 385	131 84 7 137 24 36 66 110 171	2, 869 4, 580 5, 573 983 3, 072 4, 671 2, 229 1, 959 2, 388 4, 771 1, 801 1, 842	187 29 53 201 15 547 198 303 189 431 167	92, 975 71, 100 105, 300 65, 550 29, 700 111, 650 103, 950 79, 550 84, 317 120, 890 59, 700 22, 900	36, 860 21, 625 35, 050 21, 950 10, 750 29, 150 41, 785 16, 150 34, 870 35, 675 9, 250 6, 040	25, 450 14, 350 28, 000 13, 300 7, 400 20, 200 29, 400 10, 700 23, 750 25, 775 6, 500 8, 675	8, 310 5, 735 6, 290 5, 300 9, 953 5, 623 6, 349 7, 750 10, 285 2, 120 870

NUMBER OF FARMS, FARM ACREAGE, AND SPECIFIED FARM VALUES, BY COUNTIES AND MINOR CIVIL DIVISIONS: 1930-Continued

a standard and the standard	- 		a daga na ana ang katalakan di k		ISION						COROTRINED	PADM VAT		1 1000
		ali, la	ND IN PAR	lms, apri	il 1, 1930,	CLABSIF	IED VCCO	EDING TO	O USE IN 1	929	SPECIFIED	FAISM VAL	UES, APRIL	1, 1930
COUNTY AND MINGR CIVIL LAVISION	Num- ber of farms April	Alliand		rop land			sture lan	d 	Wood- land not used for	All other land in	Farm land and buildings	All farm buildings	Farmers' dwellings	Farm imple- ments and ma
	1930	in farms	Crops har- vested	Crop failure	Idie or fallow	Plow- able	Wood- land	other	pasture	farms (acres)	(dollars)	(dollars)	(dollars)	chiners (dollars
an de fan de generalen an de en se de en sen an de sen ander en sen de se de sen andere andere andere andere an		(acres)	(acres)	(acres)	(acres)	(acres)	(acres) 73, 143	(acres) 8,158	(acres) 56, 894	6, 222	4, 672, 201	1, 383, 252	798, 917	242, 4
Decatur County		236, 575	72, 104 5, 198	394 162	16, 879	7, 521	7,025	409	5,432	1, 693 308	535, 880 565, 860	158, 220 231, 325	90, 305 100, 390	28, 0 23, 6
Dest. 694, Athapulyus Dist. 694, Athapulyus Dist. 694, Facev ilit Dist. 744, Facev ilit Dist. 1968, Belis Dist. 1977, Belchars Dist. 1977, Belchars Dist. 1978, Kerovery Dist. 1981, Kerovery Dist. 1981, Citman Dist. 1981, Citman Dist. 1981, Brinson Dist. 1981, Parkers. Dist. 1985, West Bainbridge.	112 91 114 251 154 95 70 233 167	23, 442 15, 762 12, 694 11, 163 20, 777 16, 479 14, 607 28, 130 22, 941 13, 942 35, 964 11, 469 2, 988	3, 6635 3, 4845 4, 1869 11, 753 7, 2447 3, 0860 2, 9658 8, 157 2, 8844 11, 243 4, 8555 2, 446	4 19 15 39 15 48 20 64 57 100 65 55	$\begin{array}{c} 1,052\\ 1,575\\ 1,575\\ 1,574\\ 1,215\\ 1,622\\ 1,622\\ 1,693\\ 775\\ 1,570\\ 1,393\\ 775\\ 1,570\\ 1,339\\ 743\\ 160\\ \end{array}$	1, 231 299 92 200 216 285 216 495 484 699 1, 241 503	3, 146 195 4, 489 1, 551 3, 820 595 16, 915 3, 280 2, 734 21, 493 2, 886	8 22 3 319 675 228 1,060 141 73 220	6,348 7,014 707 5,183 2,257 8,284 6,159 7,122 4,688 950 1,901 849	181 123 457 627 319 459 1,088 384 67 427 80	305, 357 424, 585 479, 505 284, 010 247, 730 105, 200 397, 400 349, 240 542, 894 194, 740 149, 740	79, 660 91, 505 136, 825 94, 120 57, 607 43, 550 103, 840 140, 530 158, 270 50, 880 38, 870	52, 280 55, 500 99, 900 55, 875 38, 662 31, 360 77, 105 58, 615 78, 050 34, 005 2 <i>e</i> , 700	26,55 13,55 35,4 20,7 15,55 11,2 24,4 18,6 25,8 11,2 7,3
Do Kalb County	2, 398	112,428	33, 262	1, 199	15,043	10,019	10, 758	5, 994	21, 417	7,738	10, 286, 305	2, 846, 441	1, 930, 197 40, 715	396, 8
Dist. 487, Phillips. Dist. 524, Shallow Ford. Dist. 535, Decatur. Dist. 536, Panthersville. Dist. 530, Diamond. Dist. 637, Evans. Dist. 637, Evans. Dist. 637, Evans. Dist. 637, Cross Keys. Dist. 648, Cross Keys. Dist. 648, Cross Keys. Dist. 648, Cross Keys. Dist. 1680, Stone Mountain Dist. 1327, Christon. Dist. 1328, Mill. Dist. 1328, Mill. Dist. 1328, Melliams. Dist. 1448, Doraväle. Dist. 1466, East. Atlanta. Atlanta eity (Dart) ⁴ . All other minor civil divs.(2)	207 213 118 187 199 142 138 141 132 198 85 85	5,478 5,649 9,628 15,399 6,139 6,139 6,139 1,645 7,309 4,830 5,860 6,721 6,353 4,056 5,665 2,632 8,24 24	1, 600 1, 854 3, 434 4, 366 2, 107 3, 525 3, 629 3, 729 3, 725 2, 747 2, 341 1, 202 1, 725 47 1, 725 47 1, 81 8	98 84 82 29 167 167 296 54 70 40 40 40 40 18 73 20 54 29	533 553 940 2, 624 925 962 1, 046 1, 955 890 936 936 936 936 695 406 639 639 639 639 657 3338	199 11, 307 1885 797 733 904 901 523 36 511 1, 684 802 37 427 170 883 1	496 395 944 1,061 887 825 1,315 484 616 587 776 806 200 279 980 296 777 1	966 3933 3400 1,798 435 877 3999 1066 501 5677 677 2922 71 4377 1100 261 34	2, 228 1, 700 1, 737 2, 648 1, 830 1, 110 1, 141 1, 068 1, 578 902 1, 214 1, 234 1, 234 1, 448 285 14	461 844 2, 259 138 346 484 556 629 410 324 220 195 105 318 81 104 8	377, 300 2, 297, 405 1, 058, 015 141, 650 966, 100 540, 480 400, 590 815, 800 340, 480 1, 166, 660 562, 320 255, 620 417, 010 165, 870 432, 300 389, 600 61, 800	$\begin{array}{c} 55,416\\ 120,700\\ 586,967\\ 290,255\\ 64,190\\ 217,650\\ 133,250\\ 106,392\\ 326,510\\ 106,392\\ 326,510\\ 106,645\\ 93,050\\ 106,645\\ 93,050\\ 60,002\\ 103,065\\ 69,050\\ 30,200\\ \end{array}$	83,850 362,652 180,180 47,265 108,100 87,545 105,225 97,728 73,770 241,960 102,260 83,075 59,650 40,250 60,076 50,600 26,500	$\begin{array}{c} 7, 24\\ 24, 0\\ 50, 7, 1\\ 67, 1\\ 8, 2\\ 19, 5\\ 7, 1\\ 19, 5\\ 8, 2\\ 0, 0\\ 29, 4\\ 13, 2\\ 20, 2\\ 20, 2\\ 20, 2\\ 20, 2\\ 20, 3\\ 6, 1\\ 17, 6\\ 3, 5\\ 6\\ 1\\ 7, 6\\ 3, 5\\ 6\\ 1\\ 17, 6\\ 3, 5\\ 6\\ 1\\ 1\\ 1\\ 7, 6\\ 1\\ 1\\ 1\\ 1\\ 1\\ 1\\ 1\\ 1\\ 1\\ 1\\ 1\\ 1\\ 1\\$
Dodge County	. 2, 619	210, 474	120, 801	1,008	19, 422	3, 726	14, 197	4, 659	36, 328	10, 243	5, 575, 159	1, 657, 165	1, 143, 198	285, 7
Dist. 217, Rawlins. Dist. 339, Pondtown. Dist. 349, Lees. Dist. 384, Mitchell. Dist. 384, Mitchell. Dist. 384, Eddins. Dist. 1254, Chaunecy. Dist. 1458, Chark. Dist. 1458, Sones. Dist. 1456, Empire. Dist. 1466, Mullis. Dist. 1674, Younker. Dist. 1674, Yunker. Dist. 1769, Plainfield. Dist. 1781, Milan.	- 321 313 - 221 - 158 - 72 209 - 126 - 126 - 126 - 128 - 128 - 138	28, 278 29, 305 22, 793 15, 051 7, 040 15, 597 10, 268 9, 805 10, 957 9, 781 17, 786	5, 263 11, 604 16, 887 14, 484 12, 020 6, 322 3, 625 9, 585 5, 783 6, 474 6, 904 7, 046 8, 337 7, 756	200 127 76 7 103 35 10 79	1, 538 1, 239 2, 654 1, 858 1, 915 832 974 837 399 180 3, 563 1, 041	$\begin{array}{c} 322\\ 1,639\\ 454\\ 700\\ 85\\ 64\\ 522\\ 514\\ 116\\ 173\\ 54\\ 65\\ 124\\ 124\\ \end{array}$	$\begin{array}{c} 385\\ 1,872\\ 1,185\\ 1,222\\ 1,392\\ 358\\ 1,902\\ 932\\ 1,908\\ 199\\ 265\\ 499\\ 763\\ 1,365\\ \end{array}$	37 829 226 13 746 6 104 1,615 188 10 25 65 387 408	1, 801 581 1, 653 3, 088 1, 246 4, 340	$\begin{array}{c} 469\\ 2,579\\ 1,239\\ 727\\ 1,080\\ 464\\ 493\\ 714\\ 666\\ 425\\ 222\\ 676\\ 153\\ 336\\ \end{array}$	296,897 740,700 901,200 461,872 526,854 297,110 169,935 398,250 197,540 188,402 217,400 325,524 406,025 351,830	80, 355 184, 475 320, 870 154, 345 189, 335 105, 625 44, 310 102, 575 68, 810 64, 985 53, 100 87, 025 103, 755 103, 755	57, 345 123, 480 211, 220 120, 085 134, 980 81, 073 29, 380 49, 775 44, 635 43, 405 38, 245 63, 710 76, 600 69, 175	$12, 4 \\ 16, 3 \\ 69, 1 \\ 35, 4 \\ 24, 0 \\ 14, 7 \\ 8, 3 \\ 18, 3 \\ 8, 2 \\ 11, 4 \\ 12, 4 \\ 15, 8 \\ 25, 2 \\ 14, 2 $
Dealy County	2, 523	1 86, 899	194, 601		7, 297	5, 236	12, 687	1, 841		12, 790	5, 430, 495	1, 561, 850		800,7
District 546. District 556. District 556. District 633. District 649. District 1649. District 1646. District 1646. District 1479. District 1552. District 1671, L439.		33, 494 23, 687 13, 608 20, 360 22, 024 22, 024 34, 389 15, 193 9, 228	6, 614 22, 263 17, 729 8, 141 10, 744 13, 724 13, 921 11, 11+ 7, 286 11, 089	2 64 3 185 6 40 1 466 3 27 1	575 732 791 1,504 1,414 312	127 142 288 1,122 1,220 238 105	565 322 2, 928 1, 509 1, 684 560	109 165 26 006 296 134 155	2, 552 3, 757 734 4, 123 2, 474 2, 762 2, 038 155	826 2, 668 1, 416 619 1, 573 797 846	916, 380 273, 330 390, 119 578, 569 601, 336 446, 335 300, 500	198, 005 63, 940 97, 365 202, 750 161, 740 119, 520 119, 475	250, 840 124, 580 40, 415 65, 925 122, 220 110, 635 73, 800 71, 285	85, 35, 11, 29, 41, 27, 33, 17,
Bougherty County	-Statestickelorg													
District 639. District 943. District 1097	. 18	3 37, 764	16,00	7 1,288	10,777	2,386	4, 317 4, 534 2, 120	88	9,667 1,420 8,738	1, 116 1, 190 3, 033	3, 188, 315	382, 510	30, 145 222, 690 234, 190	27, 84, 110,
Douglas County	strols_catheresis													
Dist. 730, Douglasville. Dist. 736, Chaptel Hill. Dist. 736, Chestaat Log. Dist. 1228, Compers. Dist. 1228, Fairplay. Dist. 1271, Middle. Dist. 1272, Crombile. Dist. 1273, Sait Springs		9 14, 215 8 7, 642 1 13, 764 1 12, 535 7 8, 177 1 12, 565 1 12, 565	2,23 1,98 6,25 4,11 2,74 1,21		6 632 1,110 1,401 980 2 1,263 5 724	084 324 208 80	962 361 1,476 1,940 962 1,322	671 663 419 116 592	4, 201 3 2, 526 3 3, 042 3 4, 640 5 2, 061 2 5, 532	752 997 830 475 448 617	192, 958 127, 850 474, 708 213, 130 173, 350 173, 350 236, 640) 96,41) 76,49) 110,16	63,412 63,412 8 86,844	9, 5, 34, 17, 12, 5, 23,
Early County								-		9, 139	4, 757, 80	1, 604, 99	3 1, 121, 96	
Dist. 430. Cedar Springs. Dist. 510. Rockhill Dist. 854. Damascum Dist. 866. Blakely		1 12, 41: 8 22, 67) 7.90 13.30	出 7. 第 16	2 756 8 825	1 55 911	1.38	3 9	2 3,457 0 4,599		L 299, 62 561, 10	5 113, 55	0 87,40 5 118,52	15, 15, 15, 15, 15, 15, 15, 15, 15, 15,

Bennainder of Atlanta sity in Fulton County.

* Districts: 1379, Edgewood; and 1586, Kirkwood.

NUMBER OF FARMS, FARM ACREAGE, AND SPECIFIED FARM VALUES, BY COUNTIES AND MINOR CIVIL DIVISIONS: 1930—Continued

		ALL L	AND IN FA	RM8, API	UL 1, 1930), CLASSI	FIED ACCO	RDING T	O USE IN	1929	SPECIFIEI) FARM VAI	UES, APRIL	1, 1930
COUNTY AND MINOR CIVIL DIVISION	Num- ber of farms April	All land	C	lrop land	l	Р	asture lan	ıd	Wood-	All	Farm land			Farm imple-
	1, 1930	in farms	Crops har- vested	Crop failure	Idle or fallow	Plow- able	Wood- land	All other	land not used for pasture	other land in farms	and buildings	All farm buildings	Farmers' dwellings	ments and ma- chinery
		(acres)	(acres)	(acres)	(acres)	(actes)	(acres)	(acres)	(acres)	(астев)	(dollars)	(dollars)	(dollars)	(dollars)
Early County Continued. Dist. 1140, Urquhart Dist. 1435, Arlington Dist. 1435, Arlington Dist. 1535, Colomokee Dist. 1572, Jakin Dist. 1592, Lucile Dist. 1760, Freeman	200 250 321 209 162	16, 442 11, 074 18, 392 22, 391 11, 137 7, 948 22, 883	11, 9757, 72711, 38314, 6117, 5655, 62611, 732	10 20 10 11 41 60 178	324 210 403 1, 546 565 394 941	446 117 411 71 369 802	323 181 3, 048 3, 044 694 312 2, 087	$470 \\ 58 \\ 80 \\ 604 \\ 261 \\ 11 \\ 460$	2, 104 2, 743 3, 262 1, 719 1, 751 502 975	790 18 206 445 189 674 5, 708	385, 620 348, 480 416, 820 543, 175 312, 120 227, 470 575, 523	115, 965 113, 800 160, 735 170, 700 101, 955 87, 930 176, 813	86, 925 84, 240 116, 700 99, 165 77, 645 67, 235 127, 500	18, 962 11, 435 30, 650 26, 195 11, 081 21, 768 31, 347
Echols County		55, 178	6, 836	105	3, 860	2, 267	20, 137	1, 204	18, 617	2, 152	515, 225	136, 425	93, 265	35, 085
Dist. 719, Tarver. Dist. 904, Howell Dist. 1058, Statenville Dist. 1211, Wrights Chapel Dist. 1306, Mayday	21 52 53 83 37	9, 174 10, 213 11, 855 16, 352 7, 584	277 1, 088 1, 492 3, 443 536	13 30 5 57	138 874 1, 051 1, 341 456	472 656 49 621 469	641 402 8,070 10,209 815	100 62 907 135	7, 223 5, 822 60 265 5, 247	310 1,279 221 338 4	80, 525 125, 550 94, 075 144, 175 70, 900	22, 300 36, 125 20, 050 33, 675 24, 275	$\begin{array}{r} 14,075\\25,015\\15,225\\23,225\\15,725\\15,725\end{array}$	6, 885 6, 965 6, 595 10, 675 3, 965
Effingham County		130, 389	28,049	1, 524	7,002	2, 860	11,065	2, 692	82, 728	14, 469	2, 067, 247	656, 905	462, 150	117,058
District 0 District 10 District 11. District 12. District 1559	148 220 323 182 106	14,950 31,621 37,624 27,776 18,418	4, 157 5, 833 9, 471 5, 806 2, 782	99 292 658 470 5	1, 367 1, 428 1, 790 1, 991 426	240 631 239 1,719 81	260 5,390 2,505 2,710 200	156 1, 282 432 801 21	8, 496 10, 705 15, 978 12, 905 14, 644	175 6,060 6,551 1,374 209	221, 655 488, 206 565, 524 526, 662 265, 200	75, 560 171, 620 172, 305 161, 575 75, 845	46, 175 130, 095 126, 600 105, 125 54, 155	21, 180 17, 933 48, 565 14, 456 14, 924
Elbert County		184, 276	67, 236	1, 478	11, 731	9, 365	18,652	10, 224	29, 488	16, 102	4, 254, 940	1,653,000	1, 184, 799	284, 068
Dist. 189, Elberton Dist. 190, Longstreet Dist. 191, Eliam Dist. 192, Petersburg	112 182 248	6, 735 9, 609 22, 540	2, 980 5, 172 8, 943	71 26 224	795 193 1,911	1, 186 474 686	853 471 4,989	$133 \\ 1,671 \\ 722$	839 801 4, 436	378 801 629	297, 746 367, 810 589, 170	155, 510 137, 000 184, 760	101, 525 107, 500 120, 810	15, 140 19, 044 43, 350
Dist. 192, Petersburg Dist. 193, Wyches Dist. 195, Ruckersville Dist. 196, Moss	$175 \\ 129 \\ 121$	10,357 12,529 11,700	4, 907 4, 066 3, 896	246 180 70	445 423 254	$1,258 \\ 112$	599 1,268 1,793	1,012 1,518	1,023 3,330	867	283, 940 262, 815 178, 710 230, 610	131, 075 91, 775 78, 600	81,150 65,825	22, 209 25, 018
Dist. 196, Moss Dist. 197, Pike Dist. 199, Gaines	127 292	10,118 17,557	3, 849 8, 748	38 120	354 1, 528 1, 490	745 965 1,648	$1,042 \\ 1,623$	16 80 789	2, 341 1, 606 2, 095 2, 565	2, 585 2, 184 1, 006	230, 610 656, 780	114, 850 222, 370	56,925 80,750 157,090	13, 065 22, 285 30, 291
Dist. 201, Goshen Dist. 202, Webbsboro Dist. 315, Centerville	242 394 159 246	15, 208 19, 358 15, 215 13, 350	5, 350 9, 189 3, 968 6, 168	127 19 265 92	1, 490 1, 587 1, 277 1, 474	429 99 1,054 709	1,983 1,510 1,123 1,898	1, 168 1, 382 1, 054 679	2, 565 4, 509 4, 230 1, 713	2, 096 1, 063 2, 244 617	656, 780 311, 798 549, 795 213, 113 312, 653	129, 810 194, 460 85, 192 128, 098	97, 870 144, 765 68, 279 102, 310	13, 318 35, 974 20, 967 23, 407
Emanuel County District 49		260, 654	131,062	1, 579	17, 347	3, 167	44, 469	6, 821 207	49, 721	6, 488 258	6, 908, 296 407, 300	1, 907, 814	1, 301, 828	288, 981 22, 070
District 50 District 53	280 482	23,815 44,166	10,900 22,380	52 339	825 4, 163	115 424	3, 509 9, 507	600 892	7, 510 5, 810	304 651	583, 095 1, 312, 945	135, 505 289, 550	88, 545 218, 213	29, 279 33, 930
District 57 District 58 District 895 District 1208 District 1208 District 1429 District 1452 District 1452 District 1502 District 1500 District 1748	359 191 109	28, 581 20, 327 11, 563	14, 264 6, 940 4, 599	171 99 90	1, 937 2, 495 373	717 33 350 50	5, 234 629 4, 062	628 214 645	5, 126 9, 708 1, 250	504 209 194	653, 384 423, 333 325, 800	161, 030 138, 024 77, 030	111,900 86,700 40,200	32, 812 12, 785 17, 865
District 1208	274 149 195	17, 710 12, 797 14, 568	11, 526 7, 021 8, 529	12 32 46	1, 646 542 397	50 127 163	1,474 2,254 4,317	544 493 412	1, 250 1, 235 1, 683 100	1,223 645 604	467, 520 815, 550	150, 475 84, 600 140, 160	100, 385 51, 200 104, 420	29, 445 10, 195 29, 290
District 1452 District 1502	163 154	18,933 7,150	6, 501 6, 001	267 84	2, 066 356	300	1,560 5	500 30	7,240 261	499 413	885, 996 877, 535 212, 055	97, 200 63, 660	57, 525 51, 950	14, 665 5, 633
District 1748	404 165	32, 265 14, 903	17, 119 7, 166	307 80	1, 185 1, 059	793 95	4, 935 1, 991	1, 515 141	5, 640 4, 158	771 213	1, 096, 130 847, 653	861, 600 86, 830	250, 950 64, 215	42, 373 8, 639
Evans County	6 97 225	60, 453 15, 334	26, 916	570 269	3, 630 741	2, 106	4,775	830 375	14, 505	7, 121	1, 778, 478	557, 617	850,765	63, 253
Dist. 401, Daisy Dist. 1366, Haw Pond Dist. 1607, Hagan Dist. 1738 Dist. 1739, Bellville	98 115	9,770 10,848	8, 446 3, 918 4, 490	50 54	461 1,053	570 60 318	2,398 1,323	253	2, 229 1, 920 2, 920	2, 418 710 490	467, 663 234, 574 268, 915	150, 960 68, 270 85, 225	85,930 47,800 51,700	16, 630 8, 970 9, 558
Dist. 1739, Bellville	156 103	14, 532 9, 969	6, 050 4, 012	86 111	836 539	1,000 158	80 688	2	3, 243 4, 193	3, 287 266	465, 664 841, 660	156, 742 96, 420	97, 300 68, 035	12, 035 16, 000
Fannin County Dist. 844, Noontootla		130, 560	17, 628	287	8, 193	2, 275	14,980	3, 875	76, 387	7, 485	2, 161, 810	717, 085	542, 213	133,076
Dist, 913, Morganton	217	12, 683 17, 493 14, 271	1, 073 2, 503 1, 611	31 6	519 1, 222 1, 199	149 178 288	$1,073 \\ 1,542 \\ 501$	490 625 68	9, 105 10, 975 10, 271	274 417 327	152, 135 251, 200 179, 600	29, 815 90, 580 72, 950 25, 635 19, 280 47, 520	16, 505 75, 875 54, 900	9,738 16,168 11,259
Dist. 1025, Fairplay Dist. 1027, Skeinah	106 64 142	10, 176 7, 943 11, 813	1, 481 1, 183 2, 108	ī	34 196 101	15 114	1, 978 695 2, 568	211 61 79	10, 271 6, 054 5, 594 6, 537	403 99 420	76, 115 103, 780 126, 745	25, 635 19, 280	17,730 11,365 36,813	5, 911 4, 594
Dist. 1047, Sugar Creek Dist. 1130, Mobile	130 139	12,231 9,322	1, 721 1, 227 1, 142	122 36	1, 417 936	311 171	1,613 542	434 253 221	6,073 5,789 4,357 2,127	540 368	355, 810 156, 750 297, 205	65, 425	69,735 . 48,625	17, 423 8, 322 18, 595 22, 530
Dist. 1205, Fint Hill Dist. 1265, Toccoa Dist. 1308, Hemptown	127 74 107	8, 315 5, 593 10, 040	1, 142 347 1, 299	36 20 9	618 626 674	169 522 118	1, 532 1, 077 761	221 493 239	4, 357 2, 127 3, 381	240 381 8, 559	145, 145 86, 825	128, 500 84, 200 28, 915	108, 850 25, 800 21, 350	4.100
Dist. 1025, Fairplay Dist. 1027, Skeinah Dist. 1027, Skeinah Dist. 1047, Sugar Creek Dist. 1130, Mobile Dist. 1205, Filint Hill Dist. 1265, Toccoa Dist. 1308, Hemptown Dist. 1457, Mineral Bluff All other minor civil divi- sions (2) 1	81 43	5, 286	î, 246 687	18 8	444 207	179 61	541 557	62 139	2, 495	301 106	169, 250 61, 250	62, 210 10, 605	47, 330	6, 824 6, 723 5, 889
Fayette County		86, 768	41, 087	441	10, 614	4, 211	9, 261	1, 957	14, 682	4, 515	2, 319, 686	868, 445	663, 132	149, 068
Dist. 495, Starrs Mill Dist. 496, Fayetteville.	244	9, 898	5, 285 8, 382	70	247	903	786	341	1, 387 5, 833	879 1,411	2, 312, 050 224, 960 571, 581	76, 425 201, 290 132, 100	58,835 150,350 102,445	10, 955 23, 460 23, 285
Dist. 538, Woolseys Dist. 549, Rear Over Dist. 624, Shake Rag	104	10,032 11,367	4, 238 7, 292	88 54 58 5	2, 285 206	1,544 309 385	1, 128 2, 248 1, 423	300 415	1, 510	208 319	327, 695 350, 435	110, 615	102, 445 86, 475	28, 940
Dist. 1248 Hopeful	63	10, 997 3, 311 5, 991	6, 413 1, 448 2, 809	19 80	158 483 758	449 140 207	356 792	143 17 69	1, 505 758 1, 168 542	901 90 108	296, 255 67, 249 158, 571 107, 900	107, 085 27, 145 57, 945 35, 970 119, 870	86, 475 81, 453 19, 817 40, 620 30, 727 92, 410	18, 671 5, 242 12, 760 8, 615
Dist, 1262, Europe Dist, 1293, Brooks Station ¹ Districts: 1242, Rock C		3, 426 9, 132	2, 809 2, 010 3, 210	11 56	168 2, 086	62 212	311 1, 1 0 0	177 479	542 1, 535	145 454	107, 900 215, 040	35, 970 119, 870	30, 727 92, 410	8, 615 17, 140

¹ Districts: 1242, Rock Creek; and 1498, Stock Hill.

NUMBER OF FARMS, FARM ACREAGE, AND SPECIFIED FARM VALUES, BY COUNTIES AND MINOR CIVIL DIVISIONS: 1930-Continued

NUMBER OF FAR	1		-							929	SPECIFIED	FARM VAL	UES, APRIL	1, 1930
	and the party of t	ALL LA	ND IN PAI	ems, apri	IL 1, 1930,	CLASSIF	IED ACCO	LUING T	O USE IN 1					
COUNTY AND MISOR CIVIL DIVISION	Num- ber of farms April	All land		rop land			sture lan	d 	Wood- land not used for pasture	All other land in farms	Farm land and buildings	All farm buildings	Farmers' dwellings	Farm imple- ments and ma-
	1930		Crops har- vested (scres)	Crop failure (acres)	Idle or fallow (acres)	Plow- able (acres)	Wood- land (acres)	other (acres)	(acres)	(acres)	(dollars)	(dollars)	(dollars)	(dollars)
The sum of the second se	41 62 A**	(RCTES) 226, 595	73, 787	8, 687	27, 472	12, 727	23, 958	9, 371	55, 254	17, 349	6, 884, 485	2, 288, 668	1, 565, 125	508, 155
Flayd County	249	13, 828	6, 013	42	1, 220	532	1, 578	111	3, 568	764 1,071	492, 135 471, 575	173, 575 132, 325	123, 700 96, 450	25, 372 35, 700
Dist. 825, Cave Springs Dist. 825, North Carolina Dist. 835, Watteri Dist. 919, Roma Dist. 924, Ferns Valley Dist. 924, Ford Springs Dist. 924, Floyd Springs Dist. 948, Chulio Dist. 1089, Livingston Dist. 1089, Livingston Dist. 1089, Livingston Dist. 1120, Mount Alco Dist. 137, Feysett Springs. Dist. 136, Feysters Mill Dist. 1564, Howells Dist. 1569, State Line Dist. 1569, State Line Dist. 1589, Armuchee Dist. 1822, Riverside	178 286 34 103 149 84 287 2246 143 143 75 246 143 75 205 75 205 89 148 205 89 148 205 75 205 75 205 76 76	14, 862 14, 862 18, 686 11, 685 11, 685 11, 212 17, 867 17, 852 17, 852 17, 852 19, 683 19, 685 9, 504 8, 973 12, 661 13, 852 4, 220 4, 220 5, 988 8, 673 12, 661	$\begin{array}{c} c_{1}c_{2}c_{3}c_{4}\\ c_{2}c_{3}c_{4}c_{4}c_{3}c_{4}c_{4}c_{4}c_{4}c_{4}c_{4}c_{4}c_{4$	434 994 103 507 185 272 141 175 609 441 220 345 205 160 115 175 641 880	1, 203 2, 312 66 495 2, 305 1, 538 2, 978 4, 559 1, 538 4, 559 1, 120 992 803 926 2, 305 6	693 1, 253 164 822 644 636 246 1, 631 1, 631 1, 631 311 311 501 216 443 559 1, 633 188	3,067 1,813 122 613 613 613 746 1,170 2,823 3,080 2,059 1,091 1,091 2,455 1,123 606 1,405	360 571 15 528 525 305 201 892 391 34 1, 131 1, 312 84 878 349 4	3, 793 3, 924 4 5, 060 1, 401 1, 401 1, 121 6, 731 3, 300 2, 927 3, 684 2, 935 3, 089 1, 311 612 2, 340 3, 065 42	1, 071 1, 786 525 1, 487 1, 487 1, 487 1, 661 1, 661 1, 661 576 308 1, 595 524 591 1, 054 591 1, 054 802 961 55 55 55 55 55 55 55 55 55 5	14, 510 763, 590 141, 010 214, 050 254, 300 194, 650 194, 650 411, 177 582, 960 300, 420 638, 062 167, 025 165, 595 400, 600 360, 840 188, 421 184, 065 52, 060 88, 150	$\begin{array}{c} 253,710\\ 66,325\\ 66,130\\ 76,780\\ 71,450\\ 143,465\\ 210,625\\ 210,625\\ 239,376\\ 49,343\\ 51,675\\ 103,625\\ 103,625\\ 137,285\\ 79,725\\ 49,790\\ 89,075\\ 187,765\\ 22,650\\ \end{array}$	$\begin{array}{c} 178, 330\\ 44, 685\\ 43, 250\\ 44, 686\\ 43, 250\\ 44, 940\\ 104, 285\\ 153, 495\\ 66, 575\\ 154, 780\\ 36, 850\\ 33, 075\\ 74, 165\\ 87, 670\\ 59, 825\\ 87, 670\\ 59, 825\\ 87, 670\\ 59, 825\\ 35, 110\\ 41, 600\\ 117, 790\\ 22, 550\\ 100\\ 117, 790\\ 22, 550\\ 100\\ 117, 790\\ 22, 550\\ 100\\ 117, 790\\ 22, 550\\ 100\\ 100\\ 100\\ 100\\ 100\\ 100\\ 100\\$	36, 700 51, 634 8, 000 20, 760 7, 911 19, 242 31, 877 35, 483 32, 188 31, 355 33, 355 34, 355 34, 355 35, 483 32, 188 31, 355 35, 483 32, 188 31, 355 35, 483 32, 188 31, 355 35, 483 37, 910 37, 910,
Forsyth County	2, 169	117, 228	48, 048	600	8, 456	4, 015	10, 510	9, 315	80, 679	6, 600	3, 182, 361	1, 285, 205	922, 696	232, 930
Dist. 795, Big Creek Dist. 835, Hightowers Dist. 841, Chestatee Dist. 878, Barker Dist. 878, Curaming Dist. 878, Curanting Dist. 889, Vickery Creek Dist. 889, Vickery Creek Dist. 1251, Rohands Dist. 1251, Rohands Dist. 1251, Bettendown Dist. 1437, Coal Mountain Dist. 1437, One Mountain Dist. 1437, Ducktown	114 212 122 305 189 126 145 120 120	16, 465 5, 035 7, 890 21, 234 7, 252 11, 193 5, 237 7, 227 5, 555 7, 513 6, 553 6, 553 8, 406	7, 901 2, 800 4, 315 2, 773 6, 856 3, 847 2, 339 2, 936 2, 550 2, 495 2, 896 2, 996 1, 843	27 8 66 91 134 24 14 39 143 11	1, 313 277 1, 180 1, 049 638 1, 315 326 530 202 947 634 126	632 78 662 319 468 513 207 387 54 111 354 161 69	2,750 260 1,118 949 1,095 534 916 336 441 337 900 593 281	1, 891 434 64 220 3, 552 230 751 163 671 433 243 302 361	2, 132 996 4, 486 1, 549 7, 064 1, 287 5, 187 809 1, 816 730 1, 761 2, 289 673	418 185 639 985 1,189 203 344 280 1,241 236 373 365 142	467,290 163,700 285,822 235,400 608,640 273,930 160,884 243,330 147,300 204,760 173,760 133,455 133,455	136, 815 71, 550 93, 080 103, 800 270, 385 111, 150 47, 385 109, 040 52, 410 52, 410 89, 900 49, 915 44, 275 55, 500	35,669	15, 165 22, 955 25, 307 14, 993 46, 481 10, 655 7, 080 20, 025 11, 974 24, 205 15, 147 5, 848 13, 002
Franklin County	1, 031	148, 655	67, 060	2, 046	18, 416	15, 480	11, 151	5, 967	22, 738	7, 811	4, 869, 249	1, 904, 410		201, 135
Dist. 206, Bryant. Dist. 219, Gunnell. Dist. 211, Fintewike Dist. 212, Red Hill Dist. 213, Gunlog Dist. 263, Doeley Dist. 264, Carnesville Dist. 264, Mankey Dist. 276, Mankey Dist. 127, Walhorn Dist. 127, Welhorn Dist. 1420, Middle River Dist. 1426, Ashland	- 170 - 200 - 168 - 140 - 374 - 163 - 163 - 163 - 163 - 163 - 178 - 189	13, 626 13, 371 19, 708 9, 501 11, 736 7, 049 17, 760 8, 500 18, 508 12, 528 8, 645 12, 020 6, 503	7, 593 5, 903 2, 710 4, 359 2, 445 4, 189 9, 454 3, 907 4, 202 7, 631 5, 185 3, 105	128 25 533 73 169 294 60 398 88 55	1,290 1,065 1,060 860 893 141 1,932 1,438 1,438 1,438 1,213 761	934 2, 504 1, 954 1, 056 73 1, 422 118 2, 185 1, 627 408 556 626	622 512 820 705 872 1,014 708 2,058 845 898 1,187 848	558 463 472 503 954 731 740 692 97 802 308 107 40	1,477 3,284 1,350 2,165 985 1,239 777 1,627 3,083	1,847 193 834 436 481 554 151 680	783, 590 249, 508 208, 140 369, 010 333, 550 312, 870	137, 965 93, 625 133, 075	96, 625 60, 625 119, 175 102, 300 92, 750 212, 780 58, 530 84, 800 101, 355 62, 568 101, 465	7, 610 20, 13 12, 910 11, 29
Fulton County		36, 734	10, 286		4, 898	1, 515	8, 597	2, 820	11, 254	2, 824	- ii	_		
Dist. 469, Cooks		6, 560 601 2, 509 5, 529 3, 578 1, 374 4, 3, 531 5, 555 1, 374 4, 351 5, 555 1, 374 4, 353 5, 654 5, 654 5, 755 1, 29 9, 3, 065 5, 29 9, 3, 065	1 69	41 12 30 55 765 765 760 99 99 760 99 760 99 760 99 749 28 810 810 14 8114	738 283 946 227 933 304 456 65 78 115 518	24 3 120	224 163 285 227 64 10 412 50		1,848 100 454 4,160 1,308 1,308 1,460 1,460 1,308 1,460 1,46	660 22 271 5 251 5 251 100 5 29 74 5 61 5 2 5 51 2 45 2 45 2 45 2 45 2 45 2 45 2 45 2 45	440,800 193,900 1,719,000 2,318,830 253,200 233,585 289,120 398,200 857,200 448,300 10,500 148,221 52,314,822 53,200 148,221 52,800 148,221 52,800 414,301 148,221 52,800 54,800 411,200	164,77(50,83(322,27(290,22(53,45(76,70(90,79(9272,72(151,85(73,90(53,45(73,90(53,75(0 73,90(5 35,42(0 2,00(0 16,20($\begin{array}{cccccccccccccccccccccccccccccccccccc$	$\begin{array}{c} & 36, 16 \\ 4, 40 \\ 30, 85 \\ 1 & 35, 70 \\ 1 & 35, 7$
Olimer County.		a					19, 87	5 2, 11	2 73, 49	5 25, 28	2, 086, 584	5 596, 27	6 435, 21	
Dist. 836, Eillay. Dist. 837, Tickanstley. Dist. 607, Hoardtown. Dist. 922, Carbosy. Dist. 928, Mountaintown. Dist. 908, Mountaintown. Dist. 1008, Tails Creek. Dist. 1008, Ball Ground. Dist. 1138, Town Creek. Dist. 1138, Cherry Log Dist. 1136, Cherry Log Dist. 1362, Coosawattee Dist. 1355, Alto. Dist. 1355, Alto. Dist. 1455, Alto. Dist. 1458, Bucktawn ¹ Reznalnder of Atlant		8 7,755 2 140,803 3 12,114 0 16,290 3 11,165 6 10,302 6 10,302 9 6,321 1 7,948 8 5,921 1 7,948 6 2,840 6 2,840 6 2,840		0 20 5 50 6 11 6 16 6 20 6 20 6 20 6 10 10 10 11 15 11 15 11 15 15 15 15 15	0 687 9 0 971 971 5 20 971 5 20 971 5 20 971 5 20 971 5 20 971 5 20 971 6 422 474 5 384 384 1 121 121 1 402 5 442	133 285 246 456 12 12 12 12 12 12 12 12 12 12 12 12 12	84i 1 1, 02; 1 83' 5 2, 20; 2 2, 09; 7 1, 46; 9 76; 9 76; 9 1, 22; 1 1, 12; 1 1, 14; 7 65; 7 24;	3 14 1 6 7 44 2 33 6 9 5 9 8 82 0 6 8 9 9 8 9 8 9 8 9 9 9 9 9 9 9 9 9 9 9 9 9 9 9 9 9 9 9 9	6 4, 97 5 64 9 7, 20 2 1, 76 0 7, 41 7 5, 36 0 7, 09 6 2, 55 2 57	3 10- 5 7,760 6 260 2 9,822 0 160 3 15 9 21: 6 8 0 6,38 9 3 2 9,32	4 71,90 5 128,40 9 240,90 1 197,64 8 87,80 22 206,85 8 103,10 3 130,90 0 131,55 4 33,30	21,57 38,27 75,63 0 75,63 0 61,82 0 20,63 0 44,22 0 30,92 0 28,07 0 36,92 0 36,97 0 5,76	$\begin{array}{c ccccccccccccccccccccccccccccccccccc$	3,3 3,3 5,2 5,2 5,5 2,7,7 60 4,4 00 18,4 00 7,4 00 10,8 00 10,8 00 10,8 00 5,3 00 10,8 00 10,8 00 10,8 00 10,8 00 10,8 00 10,8 00 10,8 00 10,8 00 10,8 00 10,8 00 10,8 00 10,8 00 10,8 00 10,8 00 10,8 00 2,8 00 2,8 00 2,8 00 2,8 00 2,8 00 2,8 00 2,8

NUMBER OF FARMS, FARM ACREAGE, AND SPECIFIED FARM VALUES, BY COUNTIES AND MINOR CIVIL DIVISIONS: 1930-Continued

		ALL LA	ND IN FAI	ims, Apr	TL 1, 1930	, CLASSIF	IED ACCO	EDING T	O USE IN	1929	SPECIFIED	FARM VAL	UES, APRIL	1, 1980
COUNTY AND MINOR	Num- ber of farms		C	rop land		Pi	isture lan	d	Wood-					Farm
CIVIL DIVISION	April 1, 1930	All land in farms	Crops har- vested	Crop failure	Idle or fallow	Plow- able	Wood- land	All other	land not used for pasture	All other land in farms	Farm land and buildings	All farm buildings	Farmers' dwellings	imple- ments and ma- chinery
		(acres)	(acres)	(acres)	(acres)	(acres)	(acres)	(acres)	(acres)	(acres)	(dollars)	(dollars)	(dollars)	(dollars)
Glascock County	702	69, 946	28,087	690	6,019	1,114	8,814	2, 568	13, 166	9, 488	1, 160, 851	875, 410	263, 801	59, 282
District 1167 District 1168 District 1169 District 1234	83 351 180 88	12, 697 30, 141 15, 748 11, 360	3, 997 13, 233 6, 971 3, 886	436 29 119 106	1, 614 2, 373 1, 769 263	274 279 450 111	2,797 2,461 2,449 1,107	261 942 1, 054 311	2, 692 8, 335 1, 980 159	626 2, 489 956 5, 417	215, 600 571, 470 274, 100 99, 681	63, 270 209, 600 79, 140 23, 400	40, 400 151, 006 58, 060 14, 335	7, 667 35, 350 11, 160 5, 105
Glynn County	169	47, 774	1,851	122	796	2, 433	19, 038	8, 426	9, 885	5, 223	1, 412, 880	266, 775	159, 175	52, 580
District 25, Sea Islands District 26 District 27 District 1356 District 1499	12 50 36 42 29	641 3, 381 7, 953 5, 911 29, 888	210 469 266 535 371	87 14 14 49 8	184 71 337 204	322 905 62 1, 144	57 83 845 2, 770 15, 283	2 52 408 357 7, 607	8 119 5, 263 1, 292 3, 203	5 1, 555 1, 086 509 2, 068	164, 500 327, 800 158, 480 144, 800 617, 300	42, 750 123, 700 25, 700 41, 000 33, 625	18,750 78,850 21,425 22,500 17,650	13, 500 17, 570 6, 085 5, 305 10, 120
Gordon County		171, 944	52, 326	4, \$40	23, 903	9, 766	9, 326	7, 439	47, 309	17, 542	5, 100, 422	1, 393, 605	980, 635	378, 434
Dist. 849, Calhoun Dist. 856, Lily Pond Dist. 874, Fairmount Dist. 973, Seventh Dist. 980, Resaca. Dist. 1064, Sugar Valley Dist. 1066, Sonoraville Dist. 1068, Sonoraville Dist. 1067, Twenty-fourth Dist. 1063, Eighth. Dist. 1064, Oostanaula Dist. 125, Coosawattee Dist. 1255, Blue Springs	80	22, 148 18, 119 14, 102 21, 180 9, 778 10, 607 12, 814 18, 474 11, 202 10, 887 7, 620 9, 855 5, 038	7,909 6,124 3,212 7,567 2,777 2,984 4,321 5,649 2,327 3,181 2,416 2,548 1,311	1, 370 405 131 366 330 133 476 368 311 130 318 202 80	2,766 1,798 1,409 3,916 1,687 1,519 874 4,204 1,052 2,063 891 727 727 997	1, 178 82 548 795 1, 378 955 1, 648 1, 100 90 169 960 80 774	1,962 965 366 912 609 1,284 110 213 670 949 191 797 298	$\begin{array}{c} 1,055\\ 1,313\\ 68\\ 977\\ 455\\ 245\\ 98\\ 1,074\\ 676\\ 635\\ 328\\ 479\\ 36\end{array}$	4,588 4,930 5,080 5,356 1,901 3,196 2,341 4,737 4,417 3,244 1,455 2,081 976	1, 320 2, 502 288 1, 291 641 351 2, 946 1, 129 1, 999 516 1, 052 2, 941 566	891, 650 377, 835 722, 115 288, 050 319, 250 280, 430 447, 172 214, 720 331, 075 128, 650 291, 725 123, 400	206, 395 147, 495 99, 945 174, 325 102, 510 101, 375 96, 680 147, 775 48, 265 97, 700 46, 315 71, 775 53, 050	143, 850 101, 980 69, 600 119, 795 77, 255 65, 060 111, 420 41, 190 67, 620 25, 965 43, 840 39, 528	50, 165 50, 225 16, 471 75, 020 20, 710 16, 915 47, 585 7, 615 12, 380 16, 255 12, 380 15, 035
Grady County		234, 253	79, 684	590	12, 328	13, 502	23, 382	7, 339	89,771	7, 657	5, 961, 284	1, 803, 060		319, 922
Dist, 553, Higdon Dist, 676, Duncanville Dist, 720, Whigham Dist, 720, Whigham Dist, 1258, Ragans Dist, 1258, Ragans Dist, 1679, Blowing Cave Dist, 1679, Blowing Cave Dist, 1658, Spring Hill Dist, 1658, Spring Hill	$174 \\ 104 \\ 105 \\ 169 \\ 646 \\ 149 \\ 264 \\ 258 \\ 178 \\ 134$	21, 465 30, 319 13, 075 21, 107 62, 073 14, 691 18, 395 18, 275 21, 234 13, 619	6, 604 4, 034 4, 492 6, 978 23, 249 4, 465 9, 815 7, 980 7, 464 4, 603	50 24 289 9 104 69 13	890 1, 633 522 1, 644 3, 335 782 14 1, 298 1, 317 893	265 4, 688 168 360 3, 854 907 1, 973 203 155 929	1, 811 1, 946 916 953 5, 641 728 1, 088 7, 432 1, 233 1, 634	335 5, 327 176 797 112 225 367	5,070	106 950 262	509, 769 413, 609 216, 400 2, 066, 316 347, 625 639, 455 495, 220 411, 465 321, 705	228, 190 147, 670 58, 725 148, 905 568, 525 106, 670 182, 000 165, 650 107, 975 88, 750	40,450 95,275 337,025 70,550 124,760 109,035 73,265	40, 267 13, 674 13, 090 28, 103 119, 403 14, 398 22, 550 29, 185 25, 557 13, 095
Greene County	1 .	143, 416	40, 211	1, 449	19, 087	9, 194	19, 999	10, 416	26, 621	16, 439	2, 277, 201	1, 013, 568	732, 175	172, 832
Dist. 137, Fluker Dist. 188, Woodville Dist. 141, Caldwell Dist. 142, Siloam Dist. 143, Greensboro Dist. 145, Greensboro Dist. 145, Greensboro Dist. 146, Oakiand Dist. 146, Oakiand Dist. 147, Schull Shoals Dist. 148, Penfield Dist. 148, Penfield Dist. 149, Wrayswood Dist. 149, Wrayswood Dist. 161, Salem Dist. 162, Ruth Dist. 163, Walkers	72	4,977 9,200 2,764 9,493 5,801 7,722 6,526	2,045	84 210 4 76 320 120 	877 1,497 774 1,294 951 405	583 1,037 157 2,028 588 721 204 537 602 45 93 93 98 120 806 494 4,081	253 219 623 1, 106 2, 776 1, 383 1, 745 303 494 66 628 1, 034 813 804 1, 963	160 421 287	595 610 1, 119 1, 650 1, 020 4, 078 3, 074 516 2, 988 93 2, 024 93 2, 024 93 1, 993	297 530 808 4,038 318 1,819 146 1,783 85 1,910 1,910 1,2,836 853	210, 675 151, 860 76, 000 138, 915 46, 300 114, 283 67, 530 109, 500 78, 400	49 575	55,560 49,450 51,075 90,975 104,210 73,585 39,425 23,525 1,665 27,275 34,315 1,6,100 30,075 80,100	17, 495 23, 725 26, 841 13, 351 5, 380 5, 380 5, 631 3, 793 6, 037 5, 350 7, 275
Gwinnett County		232, 298	92,011	2, 905	19, 185	13, 642	19, 593							332, 369
Dist. 404, Goodwin Dist. 405, Berkshire Dist. 406, Pinckneyville Dist. 407, Lawrenceville Dist. 407, Lawrenceville Dist. 407, Lawrenceville Dist. 407, Lawrenceville Dist. 407, Lawrenceville Dist. 408, Cates Dist. 408, Martins Dist. 550, Sugar Hill Dist. 550, Sugar Hill Dist. 550, Sugar Hill Dist. 1503, Duluth Dist. 1503, Duluth Dist. 1504, Dacula Dist. 1504, Dacula Dist. 1504, Carner Dist. 1504, Carner Dist. 1504, Suwanee Dist. 1604, Suwanee Dist. 1749, Duncans	- 327 - 182 - 149 - 124	15, 205 20, 598 23, 547 16, 717 9, 405 13, 203 12, 927 19, 363 12, 018 10, 395 18, 430 10, 884 8, 062 7, 393 5, 495 14, 208	10,446 6,365 5,552 5,522 4,922 5,522 4,256 5,509 9,405 5,069 3,71 2,28 4,53	$\begin{array}{c ccccccccccccccccccccccccccccccccccc$	$\begin{array}{c ccccccccccccccccccccccccccccccccccc$	862 1,077 857 635 60 334 2,972 219 952 2,135 568 828 828 856 678	2,504 1,407 856 1,492 1,142 278 940 1,284 1,872 756 350 322 1,226	1, 224 796 633 1, 070 211 492 614 107 1, 073 555 55 55 55 55 55 55 55 55 55 55 55 5	$\begin{array}{c ccccccccccccccccccccccccccccccccccc$	$\begin{array}{cccccccccccccccccccccccccccccccccccc$	224, 903 225, 040 246, 230 378, 350 515, 380 249, 805 448, 590 486, 194 301, 960 240, 100 213, 316 159, 956 306, 677	194,030 249,701 310,750 111,477 66,211 77,177 127,254 160,200 100,880 146,120 100,880 146,120 100,880 146,120 100,880 162,041 105,377 88,063 53,57 88,063	$\begin{array}{cccccccccccccccccccccccccccccccccccc$	$\begin{array}{c ccccccccccccccccccccccccccccccccccc$
Habersham County	1, 216	104, 228	26, 58	B 1,710		1								
Dist. 409, Clarksville Dist. 414, Mud Creek Dist. 422, DeeD Creek Dist. 501, Batesville Dist. 666, Cool Springs	- 144 - 122 - 85 - 85 - 42	7, 854	2,67		752 3 383 5 360	7777 263 173 428 385	1, 513 850 1, 990 1, 900 521) 17 5 1,81	5 2, 71 2 3, 88 7 7, 20	9 216 3 181 7 329	338,010 216,550 169,480	196, 60 117, 32 68, 21 27, 92 126, 51	0 125, 86 5 85, 19 0 46, 80 0 17, 40 5 18, 92	5 23,970 0 15,849 0 5,130 9 4,565 0 1,047

NUMBER OF FARMS, FARM ACREAGE, AND SPECIFIED FARM VALUES, BY COUNTIES AND MINOR CIVIL DIVISIONS: 1930—Continued

		ALL LA	ND IN FAI	ims, apri	1. 1, 1930	, CLASSI	IED ACCO	RDING T	O USE IN I	1929	SPECIFIED	FARM VAL	UES, APRIL	1, 1930
COUNTY AND MINOR CIVII, DIVISION	Num- ber of farms April	Ali land		rop land			asture lan		Wood- land not used for	All other land in	Farm land	All farm buildings	Farmers' dwellings	Farm imple ments
nd y 44. dra n gosennen	- 1, 1930	in farma	Crops har- vested (ecres)	Crop failure (acres)	ldle or fallow (acres)	Plow- able (acres)	Wood- land (acres)	All other (acres)	(acres)	farms (acres)	buildings (dollars)	(dollars)	(dollars)	and me chinery (dollars
Habersham County- Continued Dist. 752, Center Hill Dist. 977, Fairplay Dist. 1991, Fork Dist. 1891, Fork Dist. 1486, Cornelia. Dist. 1486, Demorest Dist. 1486, Giade Creek Dist. 1612, Baldwin Dist. 1612, Glade Creek	83 83	11, 754 9, 830 5, 226 1, 236 3, 929 2, 723 3, 589 9, 737	3, 293 1, 221 1, 334 237 1, 525 973 1, 592 2, 105	219 254 159 3 250 74 35 121	154 586 409 49 461 207 145 716	282 569 389 208 89 301 208 337	1, 148 1, 497 886 199 103 310 62 1, 277	206 65 524 4 262 63 223 216 216	5, 244 5, 315 1, 352 433 1, 084 692 886 4, 691 2, 104	408 323 103 152 103 38 271 160	380, 770 283, 800 87, 750 55, 200 370, 830 232, 695 200, 000 254, 040 794, 540	123, 275 93, 260 25, 830 11, 200 121, 350 97, 200 67, 150 84, 975 131, 650	91, 220 64, 625 18, 365 7, 350 104, 400 72, 825 37, 450 58, 330 79, 750	17, 1 17, 1 2, 1 15, 1 15, 1 16, 1 16, 28,
Fist, 1993, View	119	9, 242	4, 021	72	726	426	686 20, 524	387 8, 677	63, 425	16, 977	5, 048, 094	1, 701, 625	1, 171, 470	265,
Hall County	207	205, 254 18, 473	61, 555 4, 971	8, 059 65	16, 480	12, 537 905	999 725	1, 542 464	3, 815 2, 506	5, 029 200	418, 310 272, 370 173, 850	149, 550 81, 375	103 430	19, 14,
 Jist, Saf, Morgan. Jist, Saf, Giada. Jist, All, Giada. Jist, All, Giada. Jist, All, Chinesville. Jist, All, Koherts. Jist, All, Roberts. Jist, All, Roberts. Jist, All, Wilsons. Jist, 569, Bark Camp. Jist, 575, Port. Jist, 575, Port. Jist, 868, Big Hickory. Jist, 868, Folksville. Jist, 1376, Flowery Branchelist. Jist, 1398, Folksville. Jist, 1419, Friandship. Jist, 1698, Julians. Jist, 1698, Cambrid. Jist, 1698, Toin Bell. Jist, 1745, Chermont. 	128 107 119 96 178 109 209 102 175 86 109 72 156 109 72 156 167 141 141 141 141 102 922	$\begin{array}{c} 8, 729\\ 8, 672\\ 7, 500\\ 7, 455\\ 14, 512\\ 7, 966\\ 11, 619\\ 7, 312\\ 13, 202\\ 7, 612\\ 7, 312\\ 13, 202\\ 10, 286\\ 4, 638\\ 4, 638\\ 4, 638\\ 11, 131\\ 16, 732\\ 10, 733\\ 6, 831\\ 10, 733\\ 6, 831\\ 10, 733\\ 6, 831\\ 10, 733\\ 6, 831\\ 10, 637\\ 6, 836\\ 9, 630\\ 9, 639\\ 1, 539\\ 1, $	$\begin{array}{c} 2, 484\\ 2, 439\\ 3, 367\\ 2, 049\\ 3, 360\\ 1, 554\\ 4, 943\\ 2, 159\\ 3, 684\\ 1, 854\\ 4, 343\\ 2, 159\\ 3, 689\\ 3, 266\\ 3, 266\\ 1, 741\\ 3, 569\\ 3, 296\\ 1, 741\\ 3, 569\\ 1, 877\\ 3, 365\\ 1, 587\\ 3, 305\\ 1, 817\\ 1, 817\\$	451 299 135 367 208 200 110 148 103 169 314 80 80 80 80 67 399 2000 67 392 30	$\begin{array}{c} {\rm l}, 652\\ {\rm l}, 866\\ {\rm r}, 673\\ {\rm l}, 073\\ {\rm r}, 17\\ {\rm r}, 17\\ {\rm r}, 10\\ {\rm r}, 766\\ {\rm r}, 008\\ {\rm$	581 385 1,438 416 1,173 326 227 451 606 833 431 245 686 192 716 414 1,009 652 541 22 541 108	1,071 1,054 1,664 1,662 1,662 1,662 1,654 1,654 830 577 1,112 835 990 393 1,658 1,188 1,374 642 306 501 1,477 738 362	415 418 25 397 212 558 321 276 315 723 188 147 675 814 298 363 377 137 437 295	$\begin{array}{c} 2, 025\\ 1, 387\\ 2, 870\\ 5, 789\\ 1, 988\\ 3, 3181\\ 2, 309\\ 5, 708\\ 2, 404\\ 3, 408\\ 3, 408\\ 3, 401\\ 3, 990\\ 3, 941\\ 1, 034\\ 1, 031\\ 1, 034\\ 2, 083\\ 3, 090\\ 1, 031\\ 2, 247\\ 1, 227\\ \end{array}$	$\begin{array}{c} 242\\ 475\\ 316\\ 953\\ 1,929\\ 1,442\\ 108\\ 557\\ 460\\ 281\\ 126\\ 456\\ 388\\ 815\\ 1,055\\ 849\\ 309\\ 150\\ 309\\ 300\\ 303\\ \end{array}$	$\begin{array}{c} 173,850\\ 116,980\\ 163,015\\ 667,475\\ 119,085\\ 352,250\\ 150,085\\ 207,325\\ 148,575\\ 233,510\\ 127,074\\ 205,205\\ 245,005\\ 247,680\\ 245,005\\ 109,920\\ 175,875\\ 307,410\\ 177,640\\ 138,725\\ 324,620\\ 324,620\\ \end{array}$	$\begin{array}{c} 56, 555\\ 56, 300\\ 31, 965\\ 140, 325\\ 40, 650\\ 122, 675\\ 40, 540\\ 88, 405\\ 44, 520\\ 77, 185\\ 44, 402\\ 77, 185\\ 95, 500\\ 110, 400\\ 37, 100\\ 61, 325\\ 90, 376\\ 70, 570\\ 54, 775\\ 113, 200\\ \end{array}$	$\begin{array}{c} 105, 750\\ 42, 785\\ 38, 100\\ 24, 415\\ 112, 300\\ 25, 540\\ 87, 980\\ 36, 200\\ 55, 715\\ 21, 755\\ 50, 575\\ 30, 900\\ 36, 550\\ 74, 000\\ 89, 650\\ 24, 950\\ 35, 125\\ 64, 205\\ 38, 720\\ 35, 576\\ 80, 250\\ \end{array}$	10, 7, 6, 26, 7, 24, 10, 15, 7, 12, 6, 9, 14, 12, 12, 14, 13, 7, 16,
Hancock County		146, 174	58, 288	1, 721	12, 910	7, 715	13, 150	11, 814	25, 217	20, 859	2, 043, 885	699, 084	495, 070	118,
District 161	- 245 - 34 - 62 - 66	$\begin{array}{c} 7,467\\ 14,551\\ 9,157\\ 5,644\\ 6,284\\ 3,683\\ 7,943\\ 7,864\\ 21,612\\ 12,168\\ 6,157\\ 9,809\\ 27,286\end{array}$	$\begin{array}{c} 3, 130\\ 8, 324\\ 1, 056\\ 2, 760\\ 1, 735\\ 1, 719\\ 1, 651\\ 1, 371\\ 3, 597\\ 2, 607\\ 6, 288\\ 3, 552\\ 3, 847\\ 3, 749\\ 7, 962\\ \end{array}$	\$ 6 23 20 212 85 406 54 20 20 27	$\begin{array}{c} 460\\ 684\\ 74\\ 335\\ 569\\ 247\\ 946\\ 210\\ 66\\ 739\\ 2, 104\\ 2, 008\\ 398\\ 1, 226\\ 2, 844\end{array}$	124 100 10 1,295 493 25 194 	$ \begin{array}{c} 389\\ 308\\ 150\\ 2,069\\ 623\\ 150\\ 46\\ 60\\ 826\\ 600\\ 1,541\\ 567\\ 639\\ 1,537\\ 3,639\\ \end{array} $	446 1,897 61 1,834 398 1,748 1,140 1,231 335 417 460 79 308 430 518	$\begin{array}{c} 305\\ 1,065\\ 100\\ 875\\ 1,191\\ 1,121\\ 450\\ 566\\ 1,862\\ 1,678\\ 3,748\\ 4,701\\ 629\\ 1,485\\ 5,441\\ \end{array}$	$\begin{array}{c} 2,553\\ 2,059\\ 24\\ 49\\ 627\\ 78\\ 1,828\\ 225\\ 672\\ 1,115\\ 5,874\\ 957\\ 161\\ 551\\ 4,086\\ \end{array}$	85,465 399,210 24,050 99,625 92,500 55,887 68,940 36,051 148,655 128,160 284,593 100,700 104,575 118,275 237,052	$\begin{array}{c} 22,960\\ 118,085\\ 4,570\\ 11,400\\ 37,250\\ 26,248\\ 33,152\\ 13,840\\ 49,589\\ 39,215\\ 118,115\\ 55,170\\ 34,215\\ 56,050\\ 85,225\\ \end{array}$	20, 425 97, 040 4, 450 9, 500 27, 200 16, 550 21, 950 10, 135 14, 970 24, 470 84, 365 42, 840 28, 750 40, 225 52, 200	4, 12, 1, 2, 4, 9, 10, 2, 16, 8, 10, 5, 4, 11, 9,
Haralson County		140, 425	80, 697		13, 604		15, 410	3, 341	54, 314	- <u> </u>	8, 386, 873		758, 248	217
Dist. 653, Talhapoesa Dist. 653, Sevensh Dist. 1977, Mountain View Dist. 1978, Little Creek Dist. 1478, Buchanan Dist. 1235, Buchanan Dist. 1225, Buchanan Dist. 1226, Waco Dist. 1426, Waco Dist. 1475, Draketown Dist. 1475, Draketown Dist. 1374, Steadman Dist. 1385, Corinth	- 51 777 163 163 159 - 163 - 169 - 192 - 192 - 192 - 94	9, 357 5, 857 18, 317 25, 613 12, 884 7, 492 8, 547 7, 133 12, 630 4, 432 9, 129	2, 813 2, 131 1, 033 2, 426 9, 044 2, 509 2, 704 1, 923 4, 372 1, 257 2, 038 2, 456	139 64 330 58 29 101 159 145 136	2,406 1,148 561 831 1,742 909 1,164 752 1,245 907 464 609 776	1,098 194 409 817 801 455 295 481 817 196 423	1,586 646 5355 1,212 3,849 1,003 777 1,179 596 1,806 483 1,458 780	631 316 197 247 180 224 227 146 399 29 47	2,099 2,138 10,003 9,719 6,043 1,561 3,120 2,186 3,940 1,890 4,263	465 216 889 637 410 416 891 339 253 113 150	276, 500 133, 110 149, 450 255, 500 72, 900 125, 985	71, 950 21, 525 70, 175 211, 578 82, 980 139, 000 48, 380 04, 950 90, 685 19, 525 52, 405	49, 440 15, 120 27, 890 158, 035 56, 100 109, 270 33, 985 45, 630 61, 960 13, 995 36, 155	11 3 40 34 19 20 13 9 11 2 9
Harris County			89,487		18, 195		31, 442	7, 837			2, 211, 411			_
Dist. 672, Hamilton Dist. 673, Whitakers Dist. 695, Whitakers Dist. 695, Calcula Dist. 795, Goodmana Dist. 747, Lower Nitesteenti Dist. 747, Hue Springs Dist. 751, Davidson. Dist. 752, Minars Cross		6, 376 16, 343 13, 529 7, 939 15, 388 12, 946 10, 197	1, 301 2, 12 1, 28 1, 28 2, 20	1 26 1 6 1 146 20	909 1,697	214 1,490 359 478 618 2,724	2, 878 610 7, 307	639 312 670 1,330 190	1, 699 1, 745 853 627 2, 972 3, 028	121 5, 854 5, 104 478 1, 469 641	200, 980 244, 934 199, 705 99, 645 74, 965	28, 714 70, 280 94, 100 68, 085 39, 215 29, 275	17, 585 52, 655 67, 950 44, 425 26, 955 19, 840	
Reads Dist. 786, Valley Plains Dist. 820, Whitesville Dist. 634, Waverly Hall Dist. 1184, Upper Nine	- 34 144 94	19,647 10,592 7,923	8, 27 2, 87 3, 61	1 2 2 8 7 72	1,742	770	3, 628 885	11/	5 8,992 1,484	620 1,127 1,482	30, 999 205, 400 189, 800) 13,035 77,270 95,845	7, 180 52, 265 68, 225	
beenth Dist. 1247, Cochrans			58 6, 06		- 201 1,374		1, 481	18	5 560 L 1,959	475 2 1,727	24,930	14, 340 166, 350	10, 440	

NUMBER OF FARMS, FARM ACREAGE, AND SPECIFIED FARM VALUES, BY COUNTIES AND MINOR CIVIL DIVISIONS: 1930—Continued

											1			
	Num-	ALL L	AND IN FA	EMS, AP	RIL 1, 193	O, CLASSI	FIED ACC	ORDING 1	O USE IN	1929	SPECIFIE	D FARM VA	LUES, APRIL	1, 1930
COUNTY AND MINOR CIVIL DIVISION	ber of farms April 1, 1930	All land in farms	Crops	Crop land	I Idle or	Plow-	wood.		Wood- land not used for	All other land in	Farm land and buildings	All farm buildings	Farmers' dwellings	Farm imple- ments
			har- vested	failure	fallow	able	land	All other	pasture	farms	DUIIOIIIga			and ma- chinery
Hart County	2, 593	(acres) 134, 863	(acres) 66, 967	(acres) 813	(acres)	(acres)	(acres)	(acres)	(acres)	(acres)	(dollars)	(dollars)	(dollars)	(dollars)
		27,631	14, 228	120	10, 177	11,425	11, 123 2, 261	6, 873 2, 503	19, 881 3, 856	7,654	4, 463, 022 893, 986	1, 640, 953	1, 196, 040	239, 898
Dist. 1112, Town Dist. 1113, Ray Dist. 1114, Smith Dist. 1115, Reed Creek Dist. 1116, Hall. Dist. 1117, Shool Creek Dist. 1118, McCurry Dist. 1118, McCurry	408 218 282 247 314 373 205	18, 285 15, 307 15, 615 10, 559 16, 595 20, 357 10, 514	11, 545 6, 007 6, 072 6, 052 7, 898 10, 292 4, 873	11 351 58 55 42 17 159	$1,227 \\1,656 \\1,214 \\727 \\1,287 \\1,058 \\599$	1,958 363 1,301 1,126 2,099 2,196 897	2, 261 906 1, 733 1, 589 1, 080 935 1, 278 1, 341	248 1, 120 164 208 18 2, 174 438	1,659 2,982 3,910 928 2,139 2,511 1,846	731 1, 095 1, 307 383 2, 177 831 361	969, 660 539, 225 241, 576 401, 230 361, 434 708, 006 347, 845	355, 760 341, 150 161, 590 79, 510 186, 185 129, 648 245, 525 141, 585	263, 505 281, 575 109, 185 55, 250 146, 420 95, 515 195, 100 99, 490	35, 754 42, 147 24, 015 16, 639 18, 945 28, 864 54, 620 18, 914
Heard County		128, 916	48, 852	318	15, 596	5, 928	12, 401	8, 957	80, 818	9, 548	2, 562, 559	1, 155, 560	802, 130	217, 327
Dist. 693, Cooksville Dist. 702, Houston Dist. 71, Texas Dist. 77, Enon Grove Dist. 788, Franklin Dist. 792, Centralhatchee Dist. 938, Corinth Dist. 939, State Line Dist. 939, State Line Dist. 1817, Walnut Hill Dist. 1657, Glenloch Dist. 1678, Loftin Dist. 1785, Waresville	159 94 162	$\begin{array}{c} 7, 620\\ 6, 490\\ 11, 810\\ 11, 198\\ 15, 709\\ 9, 390\\ 6, 846\\ 7, 816\\ 14, 484\\ 8, 553\\ 11, 039\\ 9, 026\\ 8, 935\\ \end{array}$	$\begin{array}{c} 1,875\\ 1,437\\ 4,213\\ 2,844\\ 3,928\\ 4,234\\ 1,909\\ 3,464\\ 5,883\\ 3,119\\ 5,444\\ 4,432\\ 2,570\end{array}$	26 149 12 55 15 55 1 5 5 5 5 5 5 5 5 5	$\begin{array}{c} 2, 331 \\ 752 \\ 836 \\ 1, 280 \\ 2, 571 \\ 543 \\ 2, 220 \\ 476 \\ 1, 370 \\ 529 \\ 803 \\ 902 \\ 983 \end{array}$	48 119 556 361 432 539 137 241 581 878 655 716 663	5524531, 2917062, 8946333043241, 3089241, 0611, 015936	704 804 186 1, 624 1, 167 1, 189 531 1, 084 1, 044 140 28 287	$\begin{array}{c} 2,013\\ 2,493\\ 3,442\\ 3,796\\ 4,374\\ 1,692\\ 1,616\\ 1,489\\ 2,909\\ 811\\ 2,346\\ 1,225\\ 2,612 \end{array}$	97 406 1, 286 587 194 560 117 738 1, 334 2, 108 535 707 879	112, 861 52, 809 187, 935 134, 265 254, 525 234, 975 132, 904 126, 280 360, 205 178, 635 319, 100 296, 110 141, 955	49,090 25,620 95,060 48,985 105,300 135,590 63,650 54,035 130,150 77,850 159,220 128,400 82,600	36, 975 17, 100 65, 500 86, 125 92, 210 40, 850 35, 495 93, 510 52, 840 110, 510 82, 050 59, 360	4,115 5,860 10,227 7,640 17,553 19,617 7,060 13,830 28,170 16,727 44,974 44,974 429,139 12,395
Henry County	2, 554	162, 365	74, 209	861	14, 916	6, 774	9, 243	8, 865	35, 877	11, 620	4, 256, 680	1, 582, 055	1, 141, 881	267, 140
Dist, 480, Sixth Dist, 489, Tussahaw Dist, 491, Loves Dist, 498, McDonough Dist, 576, Locust Grove Dist, 617, Locust Grove Dist, 622, Brushy Knob Dist, 638, Beersheba Dist, 634, Lowes Dist, 723, Hampton Dist, 767, Sandy Ridge Dist, 767, Stockbridge Dist, 777, Stockbridge Dist, 888, Shake Rag Dist, 1477, Flippen	$151 \\ 206 \\ 158 \\ 343 \\ 257 \\ 167 \\ 100 \\ 150 \\ 179 \\ 304 \\ 140 \\ 159 \\ 125 \\ 115 $	$\begin{array}{c} 11,555\\ 12,165\\ 12,205\\ 17,375\\ 9,614\\ 10,741\\ 5,621\\ 11,261\\ 14,811\\ 19,761\\ 10,963\\ 14,150\\ 5,157\\ 7,310 \end{array}$	$\begin{array}{c} 4,286\\ 5,992\\ 5,399\\ 10,773\\ 6,969\\ 4,668\\ 1,921\\ 4,432\\ 7,696\\ 9,134\\ 3,697\\ 3,531\\ 2,390\\ 3,321\\ \end{array}$	3 124 50 42 41 19 58 7 390 4 7 4 74 41 8	2,279 868 902 515 402 787 370 997 3,041 552 2,169 795 677	$\begin{array}{r} 452\\ 300\\ 338\\ 568\\ 173\\ 180\\ 225\\ 3\\ 221\\ 2,013\\ 318\\ 1,281\\ 414\\ 282\\ 282\\ \end{array}$	1, 335 512 1, 251 598 639 354 415 91 935 459 426 1, 432 310 486	132 1, 164 120 975 374 882 306 1, 877 904 134 1, 265 396 331 5	2,837 1,635 4,236 2,704 3,851 1,194 3,959 3,491 1,751 3,670 472 2,352	231 1,570 249 813 249 715 519 260 2,829 1,620 1,603 404 179	260, 792 294, 290 374, 875 564, 826 325, 245 211, 605 128, 420 186, 793 410, 985 610, 815 168, 350 320, 819 189, 690 209, 175	109, 230 120, 625 136, 375 234, 875 151, 480 74, 930 74, 930 48, 750 76, 515 121, 875 204, 265 64, 850 68, 875 76, 335 94, 075	71, 390 94, 455 101, 164 181, 360 109, 385 59, 199 38, 460 38, 460 38, 460 42, 765 47, 765 47, 765 46, 275 73, 300	$\begin{matrix} 14, 295\\ 14, 405\\ 20, 785\\ 32, 070\\ 24, 610\\ 15, 260\\ 7, 927\\ 17, 474\\ 28, 007\\ 29, 177\\ 16, 665\\ 11, 362\\ 9, 305\\ 16, 798 \end{matrix}$
Houston County	l	160, 924	71, 422	1, 744	14, 349	3, 940	13, 494	4, 928	44, 366	6, 681	3, 872, 981	1, 168, 683	728, 225	201, 212
Dist. 500, Upper Eleventh Dist. 527, Tenth Dist. 541, Old Thirteenth Dist. 542, Tweilth Dist. 705, Upper Fourteenth Dist. 705, Lower Tith Dist. 771, Upper Fifth Dist. 920, New Thirteenth Dist. 928, New Thirteenth Dist. 928, New Thirteenth	68 110 104 110 121 76 152 145 167 66 122	10, 177 11, 711 12, 316 15, 903 15, 648 8, 043 12, 813 11, 632 23, 658 9, 109 29, 914	4, 201 7, 281 6, 476 6, 248 7, 574 4, 984 7, 267 6, 817 9, 619 5, 332 5, 623	37 337 73 259 286 89 51 165 130 212 105	780 529 1, 049 1, 524 2, 032 839 743 3, 306 566 2, 981	477 421 990 43 363 50 777 110 357 302 50	$\begin{array}{c} 2,976\\ 501\\ 1,096\\ 2,052\\ 952\\ 606\\ 1,126\\ 341\\ 2,175\\ 74\\ 1,595\end{array}$	$175 \\ 325 \\ 1, 126 \\ 755 \\ 68 \\ 275 \\ 210 \\ 293 \\ 980 \\ 165 \\ 556 \\ 165 \\ 556 \\ 165 \\ 165 \\ 165 \\ 165 \\ 165 \\ 165 \\ 165 \\ 165 \\ 165 \\ 165 \\ 100 \\ 10$	1, 473 1, 040 824 3, 945 3, 284 1, 769 2, 170 2, 214 6, 512 2, 267 18, 868	58 1, 277 682 1, 077 1, 089 270 373 949 579 191 136	211, 910 344, 900 215, 920 268, 875 526, 825 202, 390 293, 385 452, 780 772, 091 368, 125 215, 730	74, 550 105, 360 55, 810 78, 425 125, 915 90, 900 114, 008 155, 800 168, 650 133, 700 65, 565	45,025 62,500 28,250 51,930 91,950 32,800 72,295 97,500 98,025 96,375 46,575	11, 280 17, 555 21, 790 7, 088 24, 011 17, 580 25, 880 22, 422 28, 100 13, 259 12, 241
Irwin County	1,608	192, 961	79,184	372	3, 625	2, 404	59, 767	3, 237	89, 811	5, 061	5, 145, 870	1, 201, 170	720, 105	275, 079
Dist. 518, Old Fifth Dist. 501, Irwinville. Dist. 1388, Minnie. Dist. 1388, Minnie. Dist. 1421, Roberts. Dist. 1643, Osierfield Dist. 1643, Osierfield Dist. 1643, Osierfield Dist. 1662, Abba Dist. 1670, Fletchor. Dist. 1753, Holt.	63 118 125 132 504 145 131 108 135 147	$\begin{array}{c} 10,546\\ 22,896\\ 10,164\\ 24,479\\ 45,889\\ 18,306\\ 12,186\\ 13,321\\ 17,665\\ 17,509\\ \end{array}$	$\begin{array}{c} 3, 621 \\ 7, 599 \\ 5, 371 \\ 6, 409 \\ 20, 879 \\ 7, 112 \\ 6, 007 \\ 9, 094 \\ 6, 347 \\ 6, 745 \end{array}$	31 45 2 151 80 18 45	294 403 261 363 525 765 140 75 454 325	264 203 43 68 521 210 50 131 389 525	6, 337 955 2, 367 9, 565 16, 360 2, 303 3, 736 8, 582 8, 876	50 543 1, 797 459 83 30 245	30 13, 612 1, 358 5, 000 6, 002 5, 995 1, 914 3, 297 1, 179 924	43 221 1, 212 1, 111 1, 687 259 8 451 69	206, 250 689, 400 296, 050 539, 955 1, 392, 850 373, 375 335, 715 440, 120 465, 425 406, 780	55, 250 157, 185 65, 750 89, 460 319, 750 97, 900 79, 775 102, 050 103, 035 131, 015	35, 275 61, 060 48, 325 48, 170 209, 630 64, 340 48, 250 67, 850 56, 955 80, 250	12, 145 10, 980 21, 181 19, 641 66, 740 19, 366 20, 860 16, 755 35, 275 52, 136
Jackson County	2, 979	171, 416	80, 602	1, 515	17, 733	8, 562	11, 027	12, 251	28, 362	16, 364	5, 951, 808	2, 038, 381	1, 478, 251	263, 036
Dist. 242, Red Stone Dist. 245, Jefferson Dist. 248, Randolph Dist. 248, Newtown Dist. 253, Newtown Dist. 255, Minish Dist. 257, Harrisburg Dist. 257, Harrisburg Dist. 455, Miller Dist. 465, Wilson Dist. 1607, Hoschton Dist. 1607, Center Dist. 1747, Attica Dist. 1745, Porter	130 449 100 271 462 319 153 207 154 90 158 136 233 117	$\begin{array}{c} 12, 285\\ 20, 751\\ 8, 955\\ 11, 952\\ 24, 790\\ 19, 117\\ 11, 308\\ 13, 636\\ 10, 518\\ 7, 334\\ 11, 791\\ 6, 246\\ \end{array}$	$\begin{array}{c} 3,997\\ 10,917\\ 3,554\\ 6,081\\ 11,348\\ 8,896\\ 5,177\\ 6,700\\ 4,513\\ 2,462\\ 5,108\\ 2,995\\ 5,767\\ 3,087\end{array}$	314 177 111 51 27 121 123 34 41 158 160 159 39	486 2, 620 1, 390 809 3, 227 2, 378 1, 088 1, 888 783 43 649 1, 107 847 418	784 1, 354 989 97 1, 368 877 474 496 542 231 506 185 187 472	413 1, 674 435 737 1, 271 1, 874 713 703 476 217 630 485 852 547	1, 137 784 180 1, 475 2, 083 528 902 1, 423 1, 109 587 466 937 361	2,954 1,041 1,380 1,720 4,254 2,766 890 1,148 1,125 405 1,056 887 2,320 810	2, 514 1, 447 850 922 1, 188 1, 771 1, 937 1, 185 265 218 1, 824 1, 824 1, 049 722 512	364, 730 824, 940 225, 083 220, 845 940, 230 703, 435 321, 061 542, 219 320, 780 220, 980 280, 785 259, 718 259, 718 482, 087 244, 325	124, 350 343, 025 72, 800 98, 681 291, 840 235, 425 95, 860 175, 660 101, 475 78, 450 89, 510 85, 340 173, 040 72, 955	$\begin{array}{c} 72,500\\ 247,105\\ 44,020\\ 78,326\\ 193,115\\ 172,000\\ 71,630\\ 125,230\\ 79,425\\ 59,935\\ 66,030\\ 70,830\\ 142,005\\ 53,350\\ \end{array}$	$\begin{array}{c} 14,485\\ 31,010\\ 8,645\\ 7,987\\ 74,365\\ 25,693\\ 6,600\\ 26,440\\ 13,005\\ 9,230\\ 7,965\\ 9,230\\ 7,135\\ 21,256\\ 9,220\\ \end{array}$

118			\mathbf{A}^{\prime}	GRI	CUL	TUR	EG	FEO1	KG1A					
NUMBER OF FAR?	MS, F.	ARM AC	REAG	E, AN DIV	D SPE VISION	BY C	OUNTIE	3 AND	MINOR	CIVIL				
			NB IN FAI										UES, APRIL	
Count and Linge Claim Division	Num- ber of farms April	All land		'rop land			asture lan	1	Wood- land not used for	All other land in	Farm land and buildings	All farm buildings	Farmers' dwellings	Farm imple- ments and ma-
	1. 1930	in farms	Crops har- vested	Crop failure	Idle or fallow (acres)	Plow- abio (acres)	Wood- land (acres)	All other (acres)	pasture (acres)	farms (acres)	(dollars)	(dollars)	(dollars)	chinery (dollars)
	1 140	(86168) 100 418	(acres) 87, 216	(acres) 2, 341	(42788)	15, 696	12, 873	11, 265	20, 998	10, 804	2, 425, 028	979, 780	611, 516	172, 565
Jasper County 1	-	139,418	87, 810 979	305	3, 475	750	596	250	975 297	195 563	64, 450 92, 950	23, 150 37, 700	15, 610 24, 375	4, 280 8, 460
Dist. 289, Horeb. Dist. 289, Smith and Jordan. Dist. 299, Wyatt. Dist. 291, Blackwell Dist. 292, Headerson and	41) 58 93 43	4, 569 11, 179 7, 292 7, 445	1, 260 1, 890 3, 760 1, 661	80 362 1 325	439 3, 976 766 1, 552	1,020 772 916 1,043	15 862 565 640	795 875 579 1, 111	1, 719 555 464 524	703 150 649 106	128, 050 158, 750 132, 500 103, 330	43, 450 73, 425 56, 450 36, 305	24, 375 31, 700 47, 325 41, 075 20, 575	5, 725 20, 040 7, 605 8, 005
Gook Dist. 293, Hillsborg	60 46	4, 921 8, 803	2, 291 1, 482	74	227 738	886 354	494 1, 073	293 737	2, 674	1, 671	180, 950	70, 725	46, 600	8, 00a 9, 460
Dist. 294, Johnson and Ma- lone. Dist. 295, Monticello	1 8	9, 670 8, 794	2, 319 2, 894	40 345	933 1,770	397 1, 548	942 551	923 403	2, 269 922	1, 247 361	127, 400 294, 300	47, 550 118, 500	29, 825 72, 250	13, 610 14, 840
Dist. 296. Martin and		3,603	д, сога 963	71	370	195	734	411	635	234	48, 800	24, 125	16, 950	4, 520
Barney. Dist. 297, Thompson and Barnes. Dist. 363, Shady Dule	151	10, 301	4, 321	96	1, 147	1,494 1,405	882 90	701 1, 592	1, 390 344	270 1, 270	224, 763 195, 685	102, 535 82, 850	69, 940 43, 300	27, 505
Dist. 363, Shady Dule Dist. 364, Denegal Dist. 365, Lawrence Dist. 373, Gladeville Dist. 379, Minter and	49 46 105	8, 574 6, 579 6, 005 11, 913	2, 971 884 1, 444 2, 811	87 249 98 126	1, 021 155 1, 181	723 262 1, 870	1, 187 741 1, 976	198 425 273	1, 500 1, 713 2, 964	817 1, 167 712	195, 685 40, 250 157, 410 105, 660	14, 425 41, 900 42, 240	43, 300 10, 975 19, 960 30, 306	3, 912 10, 837 9, 875
Gilstrap. Dist. 280, Robinson and	. 84	9,079	3, 251	44	1,084	780	838 687	1, 257 442	1, 224 829	601 88	232, 550 137, 230	109, 150 55, 250	60, 025 30, 725	13,050 8,901
Kelly	- 82	6, 775	1,945	68	1, 505	1, 211			38, 703	2,739	2, 461, 874	822, 480	557, 655	126,658
Jeff Davis County Dist. 1384, Hazlahurst		108, 387	27, 784 10, 388	819 47	5, 615 1. 835	2, 573	22, 594 1, 704	3, 080 458	12,816	1,098	962, 750	381,000	267, 300	57, 635
Dist. 1894, Hazdanurst Dist. 1820, Whitehead Dist. 1821, Attamaka Dist. 1822, Occaulgee Dist. 1823, Blackburg	. 134 . 112 . 122	23, 933 12, 526 13, 504 15, 199 33, 225	4, 258 2, 696 3, 427 6, 993	143 40 52 37	1, 835 721 940 701 1, 418	68 275 142 1, 501	584 7, 251 4, 077 9, 028	199 2, 047 112 264	6, 379 10 6, 461 13, 037	224 243 227 947	270, 608 229, 045 271, 063 728, 410	81, 345 64, 750 68, 575 226, 810	53, 460 40, 825 43, 210 152, 860	13,897 9,697 14,344 31,085
Jefferson County	. 2, 560	234, 376	110, 840	780	27, 937	5, 819	19, 447	8, 416	54, 984	11, 153	4, 565, 291	1, 437, 716	966, 170	225, 408
Dist. 78, Stapletons Cross Reads Dist. 77, Stellaville Dist. 78, Grazge Dist. 78, Grazge Dist. 81, Wrens. Dist. 82, Louisville Dist. 83, Wadley. Dist. 85, Bartow Dist. 84, Alexander Dist. 1863, Szapleton. Dist. 1863, Svera Dist. 1892, Phillips	- 281 - 35 - 160 - 267 - 279 - 278 - 278 - 25 - 160 - 267 - 278 - 25 - 25 - 25 - 25 - 25 - 25 - 25 - 267 - 278 - 267 - 278 - 278 - 267 - 278 - 278 - 267 - 279 - 208 - 267 - 279 - 208 - 208 - 267 - 279 - 208 - 208 - 208 - 209 - 208 - 2	22, 206 25, 237 4, 546 24, 645 25, 677 21, 671 22, 802 24, 765 15, 671 13, 945 8, 600	9, 323 14, 560 2, 215 8, 160 11, 192 10, 937 14, 237 8, 321 11, 893 8, 707 7, 316 3, 689	5 73 48 94 55 53 119 144 118 144 10 47	3, 034 4, 418 1, 557	375 1,021 30 485 874 612 110 1,446 601 132 97 36	2, 535 346 220 4, 251 1, 232 4, 174 1, 231 1, 180 1, 499 928 1, 361 481	25 285 112 337 146 588 177 1,180 352 118 115 25	$\begin{array}{c} 7,575\\ 5,904\\ 1,015\\ 7,312\\ 6,107\\ 2,315\\ 3,394\\ 3,186\\ 6,993\\ 3,557\\ 3,586\\ 4,040\\ \end{array}$	709 1,004 232 1,201 1,550 033 875 2,370 891 658 641 233	279, 981 697, 560 79, 760 382, 571 452, 938 990, 705 433, 536 484, 379 450, 692 435, 652 315, 247 153, 250	33,700 86,960 161,410 145,610 141,785 144,965	58,210 131,320 23,100 61,995 114,835 63,365 97,515 85,075 111,170 115,930 76,500 27,155	19, 073 27, 572 4, 543 20, 925 17, 085 24, 822 26, 361 35, 288 16, 415 11, 250 12, 678 9, 390
Jenkins County	- J	128, 106	60, 996	748		2, 541	9,247	5, 148	83, 598	5,015	3, 178, 047	914, 947	611, 317	194, 516
Dist. 1634, Birdsville Dist. 1638, Millen Dist. 1638, Green Fork Dist. 1637, Bly Horse Creek. Dist. 1637, Shy Horse Creek. Dist. 1638, Santhore. Dist. 1639, Lewis. Dist. 1649, Butts.	- 294 - 195 - 97 - 160 - 259	28, 229 16, 713 10, 538 9, 837 19, 545	5, 705 10, 634 7, 232 3, 537 5, 946 10, 326 19, 596	196 55 22 105	3, 899 1, 165 833 244 936	130 574 722 193 193 460 269	857 1,512 8,262 1,821 422 1,098 775	1, 342 316 638	2, 421 3, 521 2, 235 6, 302	659 546 373 262 137 303 2,735	382, 319 643, 948 370, 190 207, 763 181, 624 418, 998 973, 205	193, 350 112, 310 49, 305 61, 747	120, 135 69, 265 32, 495 45, 917 80, 840	26, 552 17, 332 18, 504 22, 618
Johnson County	-	118, 680	70, 418			4, 588	11, 566	1, 527	11, 386	6, 163	2, 699, 248	845, 355	580, 485	118, 391
Dist, 55, Kite Dist, 56, Pallens. Dist, 1291, Wrightsville Dist, 1292, Buckeye. Dist, 1293, Fyy. Dist, 1394, Brays Dist, 1394, Brays Dist, 1396, Price Dist, 1396, Price Dist, 1396, Price Dist, 1396, Span. Dist, 1396, Moores Chapel.	- 62 421 - 61 126 - 128 - 196 - 132 - 74 - 198	7, 254 28, 662 8, 151 8, 114 8, 412 10, 911 9, 267 9, 267 7, 122	6, 099 3, 408 17, 898 2, 617 3, 876 4, 833 7, 898 3, 843 3, 192 6, 383 3, 436 5, 727	102 46 178 20 131	- 255 3, 230 92 1, 556 1, 004 395 1, 825 1, 825 1, 376 906	383 94 80 667 650 91 101 913	1,408 2,139 2,099 880 447 989 570 501 001 746 720 406	225 21 92 26 52 35 	2, 674 10 1, 603 767 1, 040 1, 278 - 945 504 704	400 535 269 255 246 273 206	200, 190 149, 150 767, 775 79, 175 172, 640 211, 125 237, 741 200, 955 114, 590 195, 640 198, 035 166, 832	41, 875 219, 025 37, 700 51, 600 71, 295 121, 520 86, 900 31, 925 47, 405	25, 600 152, 140 25, 225 33, 345 48, 350 81, 625 49, 645 19, 600 84, 780 39, 965	41,742 1,739 9,710 9,770 4,898 5,180 7,620 7,635 16,591
Jones County		-lt-	\$7, 587		23, 517	12, 380	22, 366	10, 538	36, 587	9, 184	2, 844, 724	816, 353	588, 769	146, 509
Dist. 292, Walkase Dist. 290, Finneys Dist. 200, Barrons Dist. 201, Tranquilla Dist. 201, Tranquilla Dist. 204, Roberts Dist. 207, Towles Dist. 209, Barden Dist. 209, Whites Dist. 209, Whites Dist. 209, Whites Dist. 209, Whites Dist. 209, Thanmacks Dist. 378, Ethridge Dist. 378, Ethridge Dist. 439, Davidson Jist. 439, Davidson No farms in district 50	790 493 	$\begin{array}{c} 10, 657\\ 14, 551\\ 11, 288\\ 13, 560\\ 7, 564\\ 5, 930\\ 13, 837$	605 937 584 3,040	19 478 233 105 3 3 373 174 140 111 5 88 150 150 25 176	$\begin{array}{c ccccccccccccccccccccccccccccccccccc$	960 1,477 1,048 2,471 278 241 703 846 228 2,198 225 271 45 36 36 36 36 36 36 36 36 36 36 36 36 36		470 947 351 30 30 30 30 30 30 30 30 30 30 30 30 30	4, 601 1, 906 2, 431 1, 503 1, 503 1, 553 2, 856 2, 856 2, 856 2, 856 2, 856 2, 856 2, 856 2, 856 1, 545 2, 856 1, 565 2, 856 1, 503 1, 505 1, 505	353 777 441 936 274 328 586 941 312 814 55 910 30 780	90, 790 190, 690 55, 450 46, 130 35, 400 195, 080	$\begin{array}{cccccccccccccccccccccccccccccccccccc$	$ \begin{array}{cccccccccccccccccccccccccccccccccccc$	$\begin{array}{c} 1,288\\ 1,2,764\\ 6,995\\ 1,2,704\\ 6,995\\ 1,3,140\\ 1,383\\ 0,30,600\\ 6,7,780\\ 5,2,304\\ 5,2,304\\ 5,2,304\\ 5,2,304\\ 5,2,304\\ 5,2,400\\ 5,2,400\\ 5,2,400\\ 5,30,600\\ 5,2,400\\ 5,30,600\\ 5,30,600\\ 5,30,600\\ 6,30$

NUMBER OF FARMS, FARM ACREAGE, AND SPECIFIED FARM VALUES, BY COUNTIES AND MINOR CIVIL DIVISIONS: 1930—Continued

	1	1												
	Num-	ALL I	AND IN FA	RMS, AP	RIL 1, 193	O, CLASS	IFIED ACC	ORDING 1	TO USE IN	1929	SPECIFIE	D FARM VAL	LÚES, APRIL	1, 1930
COUNTY AND MINOR CIVIL DIVISION	ber of farms April 1, 1930	All land in farms	Crops	Crop lan	d Idle or	Plow-	Yasture la		Wood- land not used for	All other land in	Farm land	All farm buildings	Farmers' dwellings	Farm imple- ments
	+000	(1)	har- vested	failure	fallow	able	land	All other	pasture	farms	buildings	Банальва	C. WOULDES	and ma- chinery
Lamar County	920	(acres) 87,014	(acres)	(acres)	(acres)	(acres)	(acres)	(acres)	(acres)	(acres)	(dollars)	(dollars)	(dollars)	(dollars)
-		13.017	<u>32,757</u> 4,937	580 187	10, 138 2, 091	8,448	8, 880	4, 223	16,991	4,997	8,049,075	1, 181, 885	799, 210	192, 280
Dist. 504, Johnstonville Dist. 523, Unionville Dist. 523, Barnesville Dist. 539, Redbone. Dist. 540, Milner Dist. 1494, Piedmont	[161]	12, 722 20, 276 16, 334 20, 200 4, 465	4, 142 8, 070 6, 411 7, 885 1, 312	10 275 108	1, 363 2, 963 1, 310 1, 903 508	1,306 1,716 1,650 1,240 1,159	1,857 1,335 2,267 2,459 74	350 2, 064 229 332 321	1, 342 3, 221 2, 454 4, 195 5, 475 304	1, 268 473 1, 399 272 798 787	428, 315 425, 115 891, 830 429, 900 783, 570 90, 345	204,770 139,440 284,225 176,600 334,175 42,625	114, 195 91, 340 226, 775 125, 950 220, 075 20, 875	29, 301 24, 206 45, 729 39, 995 49, 004 4, 045
Lanier County		80, 633	16, 375	148	1, 438	645	11, 222	1, 784	9, 271	39, 780	1, 866, 755	501,825	290, 330	106, 243
Dist. 586, Sirmans Dist. 1052, Stockton Dist. 1300, Lakeland	182 71 316	14, 753 13, 126 52, 754	4, 121 1, 311 10, 943	15 47 86	551 461 426	49 408 188	8, 101 476 2, 645	$124 \\ 608 \\ 1,022$	8, 292 979	1, 792 1, 523 36, 465	262, 570 115, 885 988, 300	83, 650 28, 145 390, 030	52, 270 17, 775 220, 285	21, 112 5, 005 80, 126
Laurens County		339, 527	183, 175	1, 589	26, 886	7,005	47, 780	5, 919	54, 325	12, 848	8,069,770	2, 263, 973	1, 566, 996	386, 226
Dist. 52, Smiths Dist. 84, Buckeye Dist. 341, Burgamy Dist. 342, Dublin Dist. 343, Pinetucky Dist. 344, Hampton Mill Dist. 345, Harvard Dist. 345, Harvard Dist. 1309, Jackson Dist. 1388, Oconee Dist. 1367, Lowery Dist. 1369, Reedy Springs Dist. 1369, Reedy Springs Dist. 1412, Carters Dist. 1412, Carters Dist. 1682, Cadwell Dist. 1682, Cadwell Dist. 1682, Cadwell Dist. 1720, Hockledge	$197 \\ 207 \\ 175 \\ 507 \\ 378 \\ 406 \\ 161 \\ 169 \\ 177 \\ 178 \\ 238 \\ 343 \\ 247 \\ 124 \\ 196 \\ 253 \\ 160 \\ 100 $	$\begin{array}{c} 13,454\\ 15,659\\ 15,348\\ 36,725\\ 19,976\\ 32,793\\ 13,605\\ 19,833\\ 14,807\\ 18,887\\ 18,887\\ 26,867\\ 36,974\\ 17,781\\ 13,307\\ 11,561\\ 11,670\\ 11,670\\ \end{array}$	10, 735 9, 846 7, 572 21, 295 12, 108 20, 827 9, 014 7, 750 8, 710 7, 426 9, 237 14, 525 12, 064 5, 001 8, 110 12, 871 6, 024	$\begin{array}{c} 2\\ 194\\ 267\\ 127\\ 183\\ 79\\ 3\\ 28\\ 68\\ 71\\ 215\\ 5\\ 121\\ 100\\ 161\\ 25\end{array}$	1, 576 1, 766 2, 078 2, 131 2, 139 207 538 982 2, 193 3, 719 2, 943 3, 719 2, 943 2, 427 1, 777 1, 150 1, 492 1, 768	$\begin{array}{c} 33\\ 354\\ 585\\ 1,066\\ 293\\ 291\\ 199\\ 462\\ 82\\ 1,068\\ 476\\ 135\\ 192\\ 164\\ 559\\ 280\\ \end{array}$	$\begin{array}{c} 1,112\\ 1,352\\ 1,861\\ 3,086\\ 2,791\\ 3,850\\ 1,889\\ 1,670\\ 2,466\\ 6,886\\ 6,999\\ 3,108\\ 8,236\\ 6,999\\ 3,108\\ 8,236\\ 473\\ 3,453\\ 1,879\end{array}$	$\begin{array}{c} 10\\ 7.76\\ 184\\ 817\\ 122\\ 13\\ 354\\ 705\\ 235\\ 235\\ 319\\ 887\\ 146\\ 122\\ 43\\ 405\\ 526\\ \end{array}$	$\begin{array}{c} 1,233\\ 1,364\\ 3,115\\ 6,224\\ 1,173\\ 5,146\\ 1,609\\ 8,192\\ 1,512\\ 4,073\\ 4,904\\ 4,904\\ 4,904\\ 1,578\\ 1,499\\ 1,585\\ 1,241\\ 1,578\\ 1,489\\ 1,585\\ 1,042\\ \end{array}$	$\begin{array}{r} 329\\ 391\\ 71\\ 1, 882\\ 698\\ 392\\ 162\\ 777\\ 708\\ 1, 974\\ 663\\ 2, 094\\ 655\\ 1, 280\\ 72\\ 574\\ 126\end{array}$	$\begin{array}{c} 317, 705\\ 801, 425\\ 386, 535\\ 1, 695, 056\\ 686, 754\\ 792, 915\\ 450, 150\\ 271, 475\\ 418, 560\\ 285, 420\\ 655, 935\\ 252, 570\\ 655, 935\\ 222, 700\\ 257, 570\\ 446, 290\\ 339, 200\\ \end{array}$	104, 572 92, 440 118, 585 328, 395 239, 841 240, 630 142, 445 60, 475 116, 540 42, 775 138, 865 128, 100 160, 970 57, 150 86, 505 116, 900 88, 785	65, 755 60, 975 76, 715 234, 520 162, 445 173, 840 85, 670 46, 790 33, 531 89, 720 81, 240 109, 605 44, 675 66, 795 79, 800 67, 130	18, 934 14, 491 20, 725 53, 655 61, 130 36, 642 22, 270 7, 949 17, 878 3, 868 22, 418 22, 605 30, 233 5, 847 11, 913 23, 602 12, 042
Lee County		142,690	61, 869	1, 125	16, 843	5,975	9,967	5, 540	25, 850	16, 021	4, 305, 194	938, 235	480, 080	231, 022
Dist. 738, Palmyra Dist. 915, Leesburg Dist. 975, Redbone Dist. 976, Smithville Dist. 1238, Chokee	237 189 215 214 814	29, 101 22, 618 27, 645 20, 300 43, 026	12, 867 10, 335 12, 831 8, 278 17, 558	120 292 50 389 274	6, 340 8, 159 416 3, 247 8, 681	1, 765 631 1, 315 693 1, 571	1, 678 2, 775 2, 093 735 2, 686	845 205 3, 320 918 252	4, 597 3, 668 4, 496 5, 176 7, 413	889 1, 553 8, 124 864 9, 591	1, 189, 365 1, 146, 410 557, 820 535, 119 876, 480	339, 628 159, 300 100, 687 161, 920 176, 700	128, 875 92, 175 52, 835 97, 185 109, 540	62, 406 43, 676 32, 798 48, 871 43, 271
Liberty County		180, 706	15, 106	963	5, 941	1, 941	48, 715	8, 745	46, 098	8, 197	1, 942, 803	635, 166	468, 665	91, 978
District 15. District 17. District 1359. District 1458. District 1476. District 1543. District 1543. Dist. 1756, Monticello	384 141 136 79 119 206 42	38, 571 19, 123 32, 405 4, 458 13, 643 16, 067 6, 439	3, 161 3, 164 1, 664 703 1, 553 4, 023 838	183 55 154 278 233 17 43	840 1, 441. 307 572 841 1, 708 142	361 231 618 37 623 89 82	15, 610 878 20, 423 85 5, 237 6, 275 207	154 1, 281 900 47 39 1, 099 225	11, 348 11, 608 8, 044 2, 547 4, 890 2, 741 4, 920	6, 914 465 295 189 227 75 82	544, 405 811, 290 280, 553 177, 600 265, 070 258, 435 105, 450	161, 185 113, 930 55, 976 102, 300 94, 125 67, 275 40, 375	131, 670 90, 060 36, 990 57, 980 67, 870 52, 770 31, 325	17, 343 17, 969 9, 616 11, 395 15, 595 12, 175 7, 885
Lincoln County	1, 481	92, 111	82, 563	869	9, 022	3, 795	14, 752	8, 648	21, 640	5, 822	2, 027, 875	799, 385	603, 975	188, 258
Dist, 182, Shady Hill Dist, 183, Salem Dist, 184, Samuels. Dist, 184, Samuels. Dist, 185, Sybert. Dist, 186, Lincolnton Dist, 187, Goshen Dist, 188, White Plains Dist, 269, Parks.	73 166 181 162 339 198 138 224	6, 372 9, 958 15, 228 10, 303 18, 760 12, 658 7, 244 11, 528	$\begin{array}{c} 1, 504\\ 2, 928\\ 3, 803\\ 3, 031\\ 9, 418\\ 4, 469\\ 3, 120\\ 4, 290 \end{array}$	4 98 38 238 149 211 131	954 811 1,403 1,497 381 938 1,647 1,391	593 381 290 175 1,585 289 174 308	692 1, 668 3, 081 2, 041 2, 787 1, 568 1, 213 1, 702	230 607 30 33 1, 376 984 221 167	1, 866 3, 131 5, 784 2, 962 547 3, 861 552 2, 937	533 428 739 586 2,428 400 106 602	105, 375 192, 250 292, 455 199, 670 532, 245 279, 296 109, 364 817, 220	33, 400 80, 470 116, 125 80, 555 191, 410 100, 835 48, 840 147, 700	24, 840 58, 110 79, 875 61, 125 151, 605 76, 825 39, 045 112, 550	2, 576 9, 118 17, 105 10, 720 60, 557 15, 119 4, 425 18, 633
Long County	468	57, 341	10, 824	840	2, 626	522	9, 587	2, 488	23, 617	7, 287	817, 400	346, 005	256, 073	50, 732
Dist. 16, Rye Patch Dist. 24, Ludowici Dist. 1132, Jug Dist. 1544, Tibet Dist. 1672, Beards Creek Dist. 1756, Oak Dale	117 94 117 22 70 48	21, 286 10, 591 9, 998 2, 970 7, 216 5, 180	3, 123 1, 819 2, 918 329 1, 530 1, 105	115 95 3 100 27	430 424 956 171 475 176	112 40 158 207 5	4, 810 8 36 233 4, 367 83	2,010 30 179 269	$10, 510 \\ 4, 854 \\ 5, 725 \\ 2, 058 \\ 268 \\ 202 $	176 8, 321 202 3, 588	227, 930 182, 160 181, 185 27, 950 97, 400 100, 825	72, 935 97, 925 75, 705 9, 900 43, 000 46, 540	53, 675 77, 490 51, 858 7, 900 31, 600 33, 550	17, 646 8, 448 13, 319 957 3, 910 6, 452
Lowndes County	1, 925	205, 258	60, 286	974	17, 093	5, 687	32, 252	5, 178	75, 806	8, 487	6, 922, 878	1, 625, 889	1, 062, 573	227, 320
Dist. 661, Naylor Dist. 662, Clyattyille Dist. 663, Valdosta Dist. 1246, Ousley Dist. 1246, Ousley Dist. 1267, Hahira Dist. 1268, Lake Park Dist. 1307, Cat Creek Dist. 1300, Dasher	110 174 491 128 541 119 237 125	26, 668 20, 221 44, 523 25, 642 36, 657 14, 082 23, 779 13, 686	3, 277 7, 075 15, 064 5, 315 13, 080 4, 258 8, 088 4, 129	105 18 179 101 345 14 98 114	1, 771 1, 638 2, 396 1, 594 5, 629 2, 096 845 1, 124	442 527 1, 340 508 1, 492 469 366 543	3, 429 5, 201 4, 296 2, 321 3, 803 5, 470 1, 111 6, 621	28 1, 087 99 1, 359 1, 274 238 485 603	17,0854,17119,56614,0367,5021,29011,428228	531 504 1, 583 408 3, 532 247 1, 358 324	348, 530 522, 800 2, 133, 855 757, 050 1, 075, 051 240, 875 589, 057 253, 660	94, 575 134, 225 639, 800 111, 770 301, 954 88, 425 155, 700 98, 850	$\begin{array}{c} 51,860\\ 104,000\\ 400,409\\ 70,625\\ 204,594\\ 65,205\\ 99,120\\ 64,700\\ \end{array}$	17, 588 13, 755 89, 309 18, 856 29, 525 10, 220 29, 697 18, 370

NUMBER OF FARMS, FARM ACREAGE, AND SPECIFIED FARM VALUES, BY COUNTIES AND MINOR CIVIL DIVISIONS: 1930—Continued

					/ISION				O USE IN I	929	SPECIFIED	FARM VAL	UES, APRIL	1, 1980
COUNTY AND MINOR	Num- ber of farms	All Iandi		rop land			sture lan	.	Wood- land not	All	Farm land and	All farm buildings	Farmers' dwellings	Farm imple- ments
CIVIL DIVISION	April 1. 1939	in formes	Crops har- vested	Crop failure	Idle or failow	Plow- able	Wood- land	All other	used for pasture	land in farms (acres)	buildings (dollars)	(dollars)	(dollars)	and ma- chinery (dollars)
Net was more particular and a first state of the State of		(80761)	(acres)	(octes)	(acres)	(acres)	(acres)	(acres)	(acres) 85, 894	4,781	860, 419	249, 050	183, 195	46,748
Lumpkin County	817	74, 306	18, 762	411	6, 166	4,923	6, 386	2, 793 89	2, 219	363	64,010	13, 125	0, 285	840
Dist. 821, Auraria. Dist. 821, Martins Ford Dist. 837, Daklonega Dist. 837, Daklonega Dist. 839, Nimblewill Dist. 939, Nimblewill Dist. 909, Yaboola. Dist. 999, Crumbys Dist. 1954, Waboo Dist. 116, Chestatee Dist. 1244, Frogtown Dist. 1244, Frogtown Dist. 1244, Frogtown Dist. 1252, Hightower Dist. 1262, Hightower Dist. 1262, Mill Greek Dist. 1415, Jones Creek Dist. 1451, Porter Springs	66 427643044 2285166 419928516 4199851 429951 429951 429951 429951 4295511 429551 4205551 4205510 4005510000000000000000000000000000	5,085 3,615 5,578 5,299 7,781 5,603 7,053 2,173 4,627 4,628 2,104 3,204 4,517 4,517 4,908 1,15 5,117	1, 234 878 1, 086 1, 314 919 970 1, 385 282 1, 341 541 502 615 385 748 840 83 867	44 15 6 43 45 5 63 17 7 105 12 2 40	464 412 235 649 524 474 710 101 871 130 263 198 321 527 46 241	341 535 170 494 691 35 106 50 921 155 450 20 158 641 4 4 22	213 1, 037 491 610 460 567 458 359 278 344 170 294 149 294 149 22 003	185 207 504 93 402 376 46 384 74 183 50 18 217	$\begin{array}{c} 1, 154\\ 2, 097\\ 1, 170\\ 4, 848\\ 2, 701\\ 3, 287\\ 1, 123\\ 1, 313\\ 3, 809\\ 2, 745\\ 1, 002\\ 1, 299\\ 2, 827\\ 2, 759\\ 2, 759\\ \end{array}$	$\begin{array}{c} 253\\ 140\\ 628\\ 96\\ 471\\ 13\\ 1,035\\ 2\\ 185\\ 291\\ 259\\ 40\\ 388\end{array}$	$\begin{array}{c} 41,850\\115,840\\75,500\\51,750\\90,050\\20,500\\20,500\\20,500\\20,500\\20,500\\20,500\\20,500\\20,500\\20,500\\20,500\\40,830\\20,754\\28,435\\18,800\\45,115\\57,200\\44,400\\41,175\\\end{array}$	0,075 27,165 24,975 16,200 16,375 33,715 5,950 30,525 8,520 6,925 6,920 13,050 22,250 12,850	$\begin{array}{c} 6,525\\ 22,375\\ 17,240\\ 11,500\\ 24,325\\ 5,350\\ 19,505\\ 6,545\\ 5,350\\ 4,555\\ 10,025\\ 15,800\\ 750\\ 10,325\\ \end{array}$	$\begin{array}{c} 625\\ 3, 850\\ 1, 861\\ 3, 830\\ 5, 295\\ 8, 797\\ 885\\ 2, 285\\ 2, 505\\ 2, 590\\ 2, 570\\ 2, 570\\ 2, 570\\ 2, 640\\ 125\\ 4, 108\end{array}$
MeBuffie County	1, 193	80, 803	36, 883	487	9, 872	2, 861	5, 947	4, 502	18, 893	10, 648	1, 500, 879 88, 615	541, 270 30, 800	373, 745 19, 750	90, 127
Dist. 132, Republican Dist. 133, Dearing Dist. 134, Thomson Dist. 152, Mount Auburn Dist. 274, Wrightsboro	121 387 304 185 196	9, 365 30, 431 22, 679 16, 843 19, 575	$\begin{array}{c} 3, 339 \\ 11, 020 \\ 11, 032 \\ 7, 070 \\ 4, 222 \end{array}$	132 122 31 107 95	1, 486 2, 949 2, 900 976 1, 561	876 142 409 256 1,178	526 1, 257 2, 939 581 644	147 1,836 674 1,534 811	2, 029 8, 857 3, 859 3, 233 915	4, 248 835 3, 080 1, 649	471, 963 571, 993 254, 105 114, 203	80,800 172,915 190,750 89,980 56,825	133, 020 120, 330 61, 730 38, 915	10, 730 26, 746 15, 417 18, 948 18, 286
McIntesh County 1,	266	35, 315	2, 065	77	2, 569	933	22, 120	58	5, 887	1, 586	531, 270	216, 510	185, 585	24, 265
Dist. 22, Pine Harbor Dist. 1312 Dist. 1480, Jones. Dist. 1314, Barrington Dist. 1315, Crescent. Dist. 1315, Crescent.	1 289	3, 314 16, 642 4, 502 4, 492 6, 254 111	783 49 445 231 443 34	39 1 5 18 8 6	410 33 142 1,612 302 70	75 504 81 224 49	530 16, 055 118 5, 417	5 18 35	1, 383 3, 671 833	89 40 1, 456 1	99, 725 118, 750 83, 125 61, 420 147, 150 21, 100	33, 980 40, 175 17, 775 24, 000 84, 080 16, 500	20, 195 10, 575 12, 160 13, 850 62, 305 16, 500	5, 937 3, 480 3, 350 2, 110 3, 888 5, 500
Maran County	1,917	223, 691	108, 269	340	18, 578	5, 572	28, 894	2, 588	48, 688	12, 817	5, 893, 041	1, 425, 785	868, 040	\$13, 895
Dist. 543, Marshallville Dist. 749 Dist. 757. Dist. 770, Montezuma Dist. 1692. Dist. 1692. Dist. 1692.	275 121 289 649 210 173	33, 718 12, 373 31, 234 70, 827 20, 247 17, 593	19, 744 4, 629 13, 108 40, 784 8, 551 9, 418 12, 035	129 65 7 98 20	3. 633 1, 190 2, 601 3, 998 637 431 4, 088	706 150 587 2,758 478 364 469	4,226 2,617 3,650 10,015 3,132 1,396 3,858	190 105 438 784 869 84 63	6, 002 3, 164 9, 395 9, 878 552 4, 875	1, 028 453 1, 448 2, 512 6, 008 1, 025 343	449, 833 2, 246, 222 429, 181 542, 945	361, 290 76, 225 151, 675 440, 555 113, 495 118, 835 163, 660	84,765 78,295	65, 958 12, 950 27, 055 135, 709 12, 002 26, 094 34, 127
Madison County			08, 152	846	11, 598	8, 316	13,235	5, 527	24, 883	5, 356	4, 204, 481	1, 389, 552	1, 013, 867	213, 035
Dist. 263, Fork. Dist. 264, Danislsville. Dist. 265, Broskline. Dist. 282, Pocotalage. Dist. 282, Grove Hill. Dist. 383, Filtanan. Dist. 483, Mill. Dist. 581, Harrison. Dist. 1616, Collins.	148 447 225 . 336 424 - 366 312	7, 073 20, 690 14, 547 19, 524 23, 765 19, 294 16, 372 9, 237	3, 130 10, 925 7, 906 9, 420 11, 238 10, 688 7, 531 4, 163 3, 134	86 1222 57 68 361 69 66 60 17	747 1, 890 1, 921 1, 165 2, 391 1, 318 958	724 2, 525 290 1, 276 1, 333 105 697	729 1, 265 1, 175 2, 025 1, 914 1, 697 1, 807 1, 104	194 175 989 1,089 1,220 1,278 470 107	745 2,983 1,609 3,740 4,406 3,744 3,887 2,112	718 802 600 741 902 395 950 228	241, 986 660, 373 416, 080 555, 035 929, 633 565, 160 493, 795 229, 585	92, 175 253, 026 124, 590 243, 665 238, 931 145, 320 165, 238 74, 085	58, 500 189, 735 94, 605 187, 745 170, 902, 105 92, 105 125, 095 5, 50, 905	44, 269 39, 425 29, 904
Marian County	. 1, 094	140, 888	41, 481	1, 091	27, 717	12, 602	29, 883	14, 251	9,714	13, 141	1, 701, 960	715, 280	451, 808	92, 101
Dist. 710, Kinchaloonee Dist. 807, Buena Vista Dist. 808, Tanewell Dist. 948, Brantley Dist. 955, Fort Perry Dist. 935, Fort Perry Dist. 1839, Pine Knot Dist. 1539, Doyle	191 125 177 137 137 137 138	5 29,672 15,209 7 23,665 7 17,633 5 20,948 5 12,814	7.68	1 116 5 212 7 9) 3, 637 5 9, 224 3, 094 375	3, 337 1, 045 290 210 2, 641 130	4, 543 933 1, 509 8, 475 3, 220	75: 2, 17- 3, 65 7 3, 310 7	4,339 4 805 1 340 5 275 6 969 4 65	2,09/ 1,26/ 52,17/ 52,17/ 52,900 52,900	5 508, 260 176, 180 240, 321 7 156, 000 3 207, 690 1 36, 200) 172,580 73,670 78,000 73,700 121,360	118, 468 45, 875 58, 730 48, 500 69, 890 22, 300	27, 569 14, 991 11, 577 12, 345
Meriweiher County	. 2,43	229,295	80, 28	1, 371	5 28, 940	7,678	20, 801	16, 82	3 44, 200	3 19, 17	5, 156, 98	7 2, 059, 09	1 1, 440, 005	379, 451
Dist. 657, Rocky Mount. Dist. 655, Greenville. Dist. 656, Woodbury. Dist. 704, Warne Springs. Dist. 705, Alvaton. Dist. 705, First or Red Bone Dist. 716, Odessa. Dist. 726, White Sulpha Roorings.	18 20 11 22 11 22 8. 4 19	19,762 21,763 4 11,763 5 12,857 6 4,431 3 24,162	6, 98 30, 38 5, 63 7, 29 1, 43 1, 43	8 10 0 134 1 185 2 44 0 3- 44 11:	2 4, 72(9 1, 991 3 902 0 908 4 383 2 2, 656	$ \begin{array}{c cccc} 1 & 42(\\ 1 & 18(\\ 2 & 61(\\ 3 & 18(\\ 3 & 36(\\ 5 & 2, 12(\\ 5 & 2, 12(\\ 1 & 36(\\ 5 & 2, 12(\\ 1 & 36(\\ 5 & 2, 12(\\ 1 & 36(\\ 1 & 36(\\ 5 & 2, 12(\\ 1 & 36($	3 2, 32 1, 915 1, 915 7 1, 16 2 1, 52 3 1, 26 5 2, 56	1,62 1,30 56 3 10 60 2,83	8 2,85 3 3,03 0 2,07 7 2,28 5 69 6 2,43	$\begin{array}{c ccccccccccccccccccccccccccccccccccc$	7 398, 15 599, 50 8 345, 82 6 321, 08 5 52, 58 9 404, 85	5 180, 36 5 180, 51 9 140, 04 0 135, 02 4 20, 45 3 127, 94	0 130, 18 1 106, 650 5 86, 024 0 108, 400 0 14, 850 5 92, 110	7 20, 772 56, 489 5 45, 215 1 17, 010 2, 270 26, 252
Springs Dist. 869, 84. Marks Dist. 1231, Middle Ninth, Dist. 1281, Lankersville. Dist. 1280, Gill Dist. 1490, Longe Mäll Dist. 1498, Midway. Dist. 1498, Midway. Dist. 1498, Marks City Dist. 1498, Chalybeat	··· 22 ··· 22 ··· 16 ·· 8 ·· 13 ··· 4	6 10, 126 8 21, 043 1 11, 643 9 6, 706 5 6, 814 0 4, 565 8 4, 285 8 4, 285 9 6, 814		9 1 0 2 4 4 5 10 10 10 10 10 10 10 10 10 10	$\begin{array}{c ccccccccccccccccccccccccccccccccccc$	5 5 8 20 4 47 0 31 9 69 5 12 0 3 20	0 19 1 48 7 99 7 81 8 85 5 80 3 7 8 63	$\begin{array}{c ccccccccccccccccccccccccccccccccccc$	1 2,84 1 2,73 5 1,67 7 64 9 2,26 18 92 8 1,18 9 79	$egin{array}{cccc} 4 & 30 \ 9 & 1,67 \ 2 & 1,39 \ 0 & 18 \ 5 & 69 \ 6 & 24 \ 0 & 17 \ 4 & 74 \ \end{array}$	8 171, 82 6 618, 00 4 308, 87 9 287, 69 8 210, 27 4 88, 70 8 67, 05 4 212, 10	0 83,40	0 62, 27 0 196, 44 0 100, 20 5 58 52	0 10,048
Eprings 1 No forms in district :	•••' 9		1 1,60	22 ¹ 1	.s 70	0 87	7 76	4 4	86 86					

韢

NUMBER OF FARMS, FARM ACREAGE, AND SPECIFIED FARM VALUES, BY COUNTIES AND MINOR CIVIL DIVISIONS: 1930—Continued

		ALL L	AND IN FA	RMS, AP	RIL 1, 193	O, CLASSI	FIED ACC	DEDING 7	O USB IN	1929	SPECIFIEI	FARM VAT	.UES, APRIL	1 1930
COUNTY AND MINOR	Num- ber of farms			Crop land		1	asture la							
CIVIL DIVISION	April 1, 1930	All land in farms	Crops har- vested	Crop failure	Idle or fallow	Plow- able	Wood- land	All other	Wood- land not used for pasture	All other land in farms	Farm land and buildings	All farm buildings	Farmers' dwellings	Farm imple- ments and ma- chinery
		(acres)	(acres)	(acres)	(acres)	(acres)	(acres)	(acres)	(acres)	(acres)	(dollars)	(dollars)	(dollars)	(dollars)
Miller County		107,053 46,050	57, 794 22, 699	1,023	5,001	7,579	5, 236	392	21, 041	8, 987	2, 642, 157	873, 020	562, 185	147, 842
District 903 District 1029 District 1160	358 547	23, 682 37, 321	16, 762 18, 333	576 68 379	1, 053 1, 361 2, 587	6, 203 816 560	1, 527 1, 315 2, 394	$\begin{array}{c}112\\280\end{array}$	10,086 2,826 8,129	3, 906 422 4, 659	1, 101, 351 609, 316 931, 490	324, 770 244, 930 303, 320	220, 225 141, 490 200, 470	61, 927 38, 645 47, 270
Milton County		69, 744	27, 818	781	4, 525	2, 824	6, 292	3, 970	19, 198	4, 336	2, 566, 218	856, 820	647, 581	113, 054
Dist. 823, Double Branch Dist. 842, First Dist. 842, Little River Dist. 1172, Newtown Dist. 1175, Crossville Dist. 1176, Alpharetta Dist. 1277, Big Creek	140 171	$\begin{array}{r} 13,214\\ 10,473\\ 6,786\\ 11,937\\ 7,761\\ 13,065\\ 6,508\end{array}$	4, 918 4, 627 2, 494 2, 966 4, 009 6, 289 2, 515	49 319 29 51 123 119 91	508 707 339 1, 381 437 575 578	81 704 357 588 398 491 205	304 855 597 1, 965 701 1, 299 571	2, 446 295 13 32 35 778 371	3, 407 1, 842 2, 798 4, 461 1, 930 2, 868 1, 892	$1,501 \\ 1,124 \\ 159 \\ 493 \\ 128 \\ 646 \\ 285$	336, 920 292, 043 275, 682 280, 710 501, 200 679, 353 200, 310	$\begin{array}{c} 146,400\\ 105,600\\ 93,700\\ 71,605\\ 140,425\\ 230,395\\ 68,695\end{array}$	100, 550 81, 425 82, 625 49, 995 114, 725 161, 361 56, 850	$12,062 \\ 24,933 \\ 15,146 \\ 16,669 \\ 10,393 \\ 16,086 \\ 17,765$
Mitchell County	2, 879	223, 643	131, 167	1, 522	14, 565	13, 041	30, 152	3, 767	18,048	11, 381	8, 248, 364	2, 127, 127	1, 403, 540	389, 637
Dist. 625, Baconton Dist. 791, Maples Dist. 1033, Branchville Dist. 1173, Camilla Dist. 1194, Pelham Dist. 1209, Parker Dist. 1248, Pabble City Dist. 1603, Sale City Dist. 1603, Sale City Dist. 1609, Hinsonton	881 416 255 143 203 136 103	21,042 18,936 21,955 58,099 38,028 22,440 10,434 15,217 8,830 8,662	15, 949 10, 539 11, 243 37, 466 18, 805 12, 943 5, 460 8, 437 5, 146 5, 179	159 10 38 730 132 137 100 65 148 3	$510 \\ 1, 172 \\ 825 \\ 3, 791 \\ 2, 442 \\ 2, 364 \\ 933 \\ 1, 572 \\ 608 \\ 342$	303 2, 120 2, 578 2, 855 1, 377 1, 580 700 708 620 200	2, 431 1, 118 5, 665 6, 833 4, 167 4, 358 2, 576 1, 620 797 587	283 173 782 1, 109 563 193 82 308 253 21	$177 \\ 1,560 \\ 353 \\ 4,109 \\ 7,733 \\ 505 \\ 184 \\ 1,887 \\ 721 \\ 819 \\ 819$	1,2242,2444711,2062,8093603996205371,511	1,719,445 729,850 455,110 2,004,147 1,389,831 395,650 393,635 578,466 209,990 372,210	204, 716 217, 820 107, 860 662, 410 416, 345 116, 175 101, 750 140, 775 65, 326 93, 950	118, 985 145, 555 69, 125 474, 190 247, 955 91, 130 74, 290 83, 320 42, 400 56, 590	49, 457 34, 245 23, 230 127, 593 49, 142 29, 605 19, 447 23, 079 20, 458 13, 381
Monroe County	1, 277	157,074	36, 429	1, 446	23, 637	20, 999	25, 620	6, 583	36, 487	5, 873	2, 341, 665	899, 118	626, 000	151,182
Dist. 466, Middlebrook Dist. 477, Cabaniss Dist. 473, Bentons Dist. 474, Kelsey Dist. 480, Forsyth Dist. 523, High Falls Dist. 554, Bruntleys Dist. 554, Bruntleys Dist. 556, Evers Dist. 509, Evers Dist. 509, Burgays Dist. 638, Burgays Dist. 632, Proctors Dist. 634, Cox	$102\\87\\.52\\63\\60\\53\\92\\130\\131\\126\\57\\73\\112\\139$	$\begin{array}{c} 10,257\\ 12,066\\ 6,463\\ 6,857\\ 3,731\\ 1,314\\ 18,152\\ 18,153\\ 15,664\\ 9,381\\ 14,278\\ 10,321\\ 14,024 \end{array}$	$\begin{array}{c} 2,254\\ 1,885\\ 910\\ 1,460\\ 1,679\\ 1,501\\ 2,760\\ 5,448\\ 3,507\\ 3,468\\ 1,733\\ 1,733\\ 2,481\\ 2,853\\ 4,492 \end{array}$	28 142 95 33 28 27 31 383 11 38 25 442 46 117	1, 193 1, 847 955 1, 009 427 1, 139 1, 601 3, 828 2, 091 1, 984 1, 094 2, 022 2, 187 2, 260	556 1, 582 625 502 628 2, 522 2, 007 2, 997 3, 451 682 1, 283 1, 038 2, 615	1,995 2,193 1,169 1,629 321 956 2,060 1,675 3,896 1,705 1,897 2,810 1,197 2,117	469 393 441 288 81 343 204 1,090 503 289 470 1,388 175 449	$\begin{array}{c} 3,563\\ 3,733\\ 2,051\\ 1,484\\ 447\\ 1,529\\ 1,694\\ 2,821\\ 4,596\\ 4,450\\ 2,821\\ 4,596\\ 4,450\\ 2,861\\ 3,370\\ 2,476\\ 1,352\end{array}$	199 291 217 503 186 290 442 900 552 251 619 482 349 592	187, 867 126, 360 76, 333 58, 900 181, 310 110, 653 159, 800 323, 240 202, 915 241, 180 87, 075 221, 984 180, 205 183, 835	68, 275 45, 160 18, 558 23, 840 93, 950 37, 625 65, 355 163, 650 74, 750 78, 900 37, 725 78, 900 76, 130 61, 270	47, 225 34, 625 14, 625 16, 670 55, 900 27, 250 48, 755 70, 150 55, 900 25, 825 56, 955 48, 330	$\begin{array}{c} 13,753\\ 8,017\\ 3,232\\ 5,410\\ 9,703\\ 8,040\\ 4,833\\ 28,040\\ 10,370\\ 6,009\\ 9,527\\ 15,089\\ 9,527\\ 15,089\\ 12,076\\ 16,483\\ \end{array}$
Montgomery County	1, 288	90, 293	49, 732	511	4, 347	3, 439	18, 230	2, ŏ17	5, 904	5, 613	2, 736, 438	718, 575	519, 015	107, 154
Dist. 275, Long Pond Dist. 1343, Mount Vernon Dist. 1667, Higgston Dist. 1677, Alley Dist. 1777, Alley Dist. 1781, Kibboe-Tiger Dist. 1781, Uvalda	174 182 150 144 181 190 267	8,388 15,837 8,534 11,911 16,661 14,147 14,815	6,786 0,476 5,706 6,026 7,366 7,662 9,710	15 241 40 51 64 100	123 981 274 1,063 445 538 923	551 595 592 285 493 666 257	7356,4891,4701,3164,8062,967447	74 106 756 284 1, 297	1477373131,75861,3241,619	31 244 139 1,306 2,789 642 462	339, 535 434, 860 352, 410 297, 278 458, 185 484, 050 370, 120	86, 925 125, 350 83, 500 76, 275 99, 675 138, 275 108, 575	65, 150 96, 465 61, 300 59, 460 74, 835 86, 625 75, 180	16, 257 12, 235 14, 753 17, 635 13, 969 20, 930 11, 375
Morgan County	1, 791	135,025	53, 872	598	17, 810	10, 842	12, 144	5, 799	28, 452	10, 508	8, 129, 268	1, 841, 195	889, 725	204, 694
Dist. 276, City Dist. 277, Martin Dist. 277, Martin Dist. 278, Kingston Dist. 279, Buckhead Dist. 280, Fairplay Dist. 281, Wellington Dist. 282, Adsboro Dist. 284, Harris Dist. 286, Harris Dist. 286, Mann Dist. 286, Durdin Dist. 397, Seats Dist. 390, Askew Dist. 400, Hello Dist. 463, Harwells	$\begin{array}{c} 144\\ 105\\ 101\\ 157\\ 98\\ 146\\ 174\\ 131\\ 108\\ 117\\ 79\\ 61\\ 134\\ 111\\ 73\\ 52\\ \end{array}$	$\begin{array}{c} 6,324\\ 7,975\\ 9,004\\ 14,349\\ 7,482\\ 9,598\\ 8,405\\ 7,327\\ 8,668\\ 10,817\\ 8,668\\ 10,817\\ 8,649\\ 4,620\\ 14,678\\ 5,188\\ 6,445\\ 5,496\\ \end{array}$	4,036 2,887 2,876 4,153 3,176 4,687 5,246 3,280 8,904 2,689 2,689 2,689 1,804 5,473 3,007 2,136 1,898	5 113 46 70 9 10 30 30 35 110 20 35 30 30 30 35 30 35	$175 \\ 602 \\ 1, 795 \\ 2, 940 \\ 1, 149 \\ 1, 240 \\ 200 \\ 606 \\ 794 \\ 1, 480 \\ 1, 041 \\ 1, 041 \\ 768 \\ 2, 816 \\ 118 \\ 1, 242 \\ 844 \\ 14$	$\begin{array}{r} 479\\728\\470\\696\\1,122\\1,406\\509\\1,150\\243\\449\\849\\250\\1,164\\357\\441\\529\end{array}$	325 459 1, 573 2, 193 8 64 768 861 1, 447 1, 045 930 228 848 848 173 825 397	$\begin{array}{r} 397\\ 670\\ 388\\ 229\\ 1,025\\ 7\\ 7\\ 1,534\\ 557\\ 134\\ 472\\ 29\\ 10\\ 60\\ \end{array}$	395 1, 108 1, 782 3, 408 481 1, 435 902 820 2, 015 2, 533 1, 671 1, 196 2, 953 1, 655 937	512 1, 408 74 660 512 756 578 495 238 1, 052 871 220 917 1, 213 206 796	281, 585 150, 750 203, 200 288, 256 201, 500 386, 420 217, 460 140, 430 190, 726 04, 415 304, 060 136, 970 118, 350 66, 221	117, 540 53, 500 99, 410 99, 750 155, 800 127, 400 103, 900 75, 650 84, 675 64, 975 29, 250 117, 400 59, 675 29, 250 117, 400 59, 675 29, 250	79, 530 29, 550 68, 140 78, 700 118, 850 83, 265 50, 660 55, 615 56, 550 33, 470 20, 150 20, 150 73, 150 38, 725 33, 925 13, 570	$\begin{array}{c} 16,330\\ 5,365\\ 7,240\\ 16,506\\ 16,586\\ 23,280\\ 19,075\\ 18,285\\ 11,864\\ 10,178\\ 8,190\\ 21,880\\ 7,290\\ 9,595\\ 5,231\\ \end{array}$
Murray County	1.498	120, 566	34, 953	1, 5ŏ8	10, 635	6, 162	8, 792	\$, 113	49, 767	5, 586	2, 999, 347	966, 894	666, 790	247, 639
Dist. 824, Town. Dist. 825, Ball Ground. Dist. 827, Doolittle. Dist. 972, Doolittle. Dist. 984, Eighth. Dist. 1011, Alaculsa. Dist. 1013, McDonald. Dist. 1039, Shuok Pen. Dist, 1230, Bull Pen. Dist, 1201, Bull Pen. Dist, 1506, Doogan. Dist. 1507, Coosawattee	247 08 175 88 129 60 190 264 93 28 62 94	14, 496 16, 191 13, 094 8, 265 13, 188 6, 239 15, 494 12, 084 6, 091 3, 280 9, 019	6, 158 2, 496 4, 440 1, 672 3, 506 1, 086 4, 343 5, 767 1, 544 359 1, 127 2, 455	354 120 87 222 107 26 58 284 175 2 30 93	1, 819 155 2, 076 848 143 454 1, 418 1, 807 913 324 446 232	1, 297 818 553 352 1, 224 79 608 227 182 47 50 725	423 1, 380 1, 603 711 169 337 1, 522 825 778 825 778 708 160 181	$ \begin{array}{r} 10\\529\\889\\260\\140\\108\\35\\630\\223\\51\\129\\109\end{array} $	3, 905 10, 208 3, 171 3, 818 6, 461 2, 964 7, 113 2, 420 1, 994 1, 709 1, 433 4, 571	530 485 275 382 1, 438 185 397 724 287 80 150 053	490, 250 187, 700 382, 500 159, 750 207, 450 107, 425 435, 738 641, 354 81, 850 64, 200 93, 580 147, 550	$\begin{array}{c} 190, 275\\ 62, 650\\ 105, 235\\ 50, 235\\ 84, 350\\ 39, 000\\ 131, 124\\ 172, 900\\ 34, 100\\ 11, 800\\ 27, 475\\ 57, 750\\ \end{array}$	$\begin{array}{c} 136, 225\\ 30, 775\\ 70, 330\\ 34, 025\\ 66, 555\\ 25, 300\\ 86, 550\\ 123, 005\\ 123, 005\\ 22, 425\\ 7, 225\\ 18, 900\\ 46, 475\\ \end{array}$	47, 410 14, 003 46, 515 10, 700 16, 767 7, 500 17, 104 53, 115 10, 820 4, 510 6, 665 12, 530

NUMBER OF FARMS, FARM ACREAGE, AND SPECIFIED FARM VALUES, BY COUNTIES AND MINOR CIVIL DIVISIONS: 1930—Continued

	ļ	ALL L	AND IN TA	RMS, API	eri, 1, 1934), ('LASEI	FIED ACCO)RDING T	O USE IN	1929	SPECIFIEI) FARM VAL	UES, APRIL	1, 1930
COUNTY AND MINOR	Num- ber of fatms			'rop land			asture lar		Wood- land not	All other	Farm land	All farm	Farmers'	Farm imple-
CIVIL DIVISION	A peril 1. 1983	All land in farms	Crops har- vested	Crop failure	Idle or fallow	Plow- able	Wood- land	All other	used for pasture	land in farms	and buildings	buildings	dwellings	ments and ma- chinery
		(астеп)	(escres)	(acres)	(acres)	(acres)	(acres)	(acres)	(acres)	(acres)	(dollars)	(dollars)	(dollars)	(dollars)
Muscegee County 1	609	65, 686	16, 969	391	9,083	8, 653	11, 550	1, 145	8, 448	4,449	2, 342, 970	823, 360	562, 815	144, 421
Dist. 675, Upstois Dist. 772, McCrary	62 251	6, 024 24, 761	2, 437 3, 843	45 203	578 4, 749	1, 340 3, 593	456 5, 473	48 140	579 2, 583	541 2, 117	111, 500 1, 190, 640 394, 870	43,050 443,020 135,440	30, 175 324, 275 92, 865 99, 650	5, 130 79, 460
Dist. 774, Steam Mill. Dist. 921, Bozemans. Dist. 1128, Edwards.	168 92 36	18, 147 8, 707 3, 107	5, 062 2, 695 929	43 78 20	3, 604 441 311	1, 787 1, 686 247	8, 151 1, 730 740	615 226 116	3, 254 1, 471 549	1, 219 377 195	522, 760 123, 200	43, 650 443, 020 135, 440 180, 200 21, 050	99, 650 15, 850	26, 466 28, 768 4, 597
Newton County		127, 713	48, 969	561	17, 991	6, 112	11, 334	7, 665	28, 785	11, 296	3, 241, 117	1, 296, 085	941, 190	221, 518
Dist. 420, Brick Store	190	11, 690	5, 604 4, 215	67 7	1, 560 975	237 206	849 425	544 788	2, 278 1, 429	556 571	344, 430 251, 310	125, 145 107, 050	98, 530 77, 100 107, 275	15, 089 18, 540
Dist. 461, Stansella Dist. 462, Town Dist. 463, Wyast Dist. 463, Browers	127 95 99	8, 616 7, 394 6, 678	2, 945	57 13	209 677	1,071	822 268	541 307	243 1, 324	1,506	859, 575 114, 415 137, 850	148, 400 41, 360 70, 920	33, 550	18, 880 7, 140
T1488, 477, H278,	76 184	5, 150 13, 282	1, 481 5, 295	5	1, 072 2, 341 375	223 626	708 953	311 208	1, 243 8, 122	107 680 236	137, 860 249, 740 54, 500	107, 070 18, 300	56, 350 75, 770 7, 895 81, 095	5, 372 19, 764 3, 171
Dist. 348, Gaithers Dist. 547 Downs (Oak Hill)	73 85	3, 217 8, 693	1, 336 2, 800	10	771	255 518	565 1,140 1,247	132 672 1,369	308 2, 247 3, 053	452 514	201, 015 169, 340	94, 350 75, 775	47.365	17, 204 9, 620
Dist. 567. Rocky Plains Dist. 1249. Gum Creek Dist. 1261. Ceclar Shosls	116 134 72	12, 227 10, 010	3, 170 2, 681 2, 123	45 18 52	2,000 1,242 744	739 110 275	455	878 172	2,417	2, 209 102	157, 117 128, 850	70, 275	52, 790 34, 500	15, 138 21, 985
Dist. 1513, Leguin Dist. 1513, Leguin Dist. 1522, Newborn	101	4, 513 8, 223 7, 659	2, 123 3, 340 3, 798	0 4	664 1,059	306 599	733 580	366 105	2, 653 1, 349	255 165	185,790 221,135	75, 930	57,350	8,011 13,730
Dist. 1525, Orford. Dist. 1518, Mansfield.	90 126	8, 377 10, 598	1, 203 4, 845	151	872 1,460	82 707	836 1, 336	311 164	397 446	169 1, 489	146, 570 840, 855	79,055	66, 200 56, 625	5, 985 32, 235
Dist. 1717, Althons	130	6, 376	2, 189	59	1, 580	79	490	737	663	279	178, 625	81, 500 974, 060	61, 245	9, 649
Oceanse County Dist. 221. Watkinsville		92, 190 13, 416	43, 265 6, 357	234	11, 529	4, 817	8,496 826	1,982 592	2 254	4,709	2, 519, 533 458, 233	168,750	675, 485 117, 625	175, 720 30, 556
Dist. 221, Warkinston Dist. 222, Farmington Dist. 223, Scull Sheak Dist. 224, Dark Corner	134	11, 678	5, 476	73	1, 574	330 636	088 1, 310	615 13	2, 254 1, 538 2, 476	784 774	300, 530 135, 377 323, 048	99, 050 56, 685	68, 375 40, 885	21, 065 14, 795
Dist. 225. Wildebit.	203	10, 772 14, 502	4, 841 6, 712	13 51	$785 \\ 1.311$	135 1,050	1,729 1,471	53 31	2,801 8,465	415 411	419,715	86,790 214,115	65, 330 143, 425	18, 694 39, 075
Dist, 239, High Shoals Dist, 249, Bancousbe	145	12, 949 7, 951 7, 710	6, 768 4, 324	3 27	1,856 775	288 977	1, 179 529	221 81	2,280 624	354 614	452, 545 215, 075	207, 930 65, 525	134, 575 49, 950	30, 285 12, 343
Dist. 261, Salem. Dist. 1331, Mars Hill	169 55	7, 710 4, 642	8, 237 1, 859	28	1, 215 620	267 160	520 238	326 50	1,658 562	459 553	116, 795 98, 215	36, 515 38, 700	26, 525 28, 795	5, 935 2, 972
Ogietherpe County		190, 947	05, 889	1,990	22, 295	11, 937	18, 874	10, 575	39, 528	14, 189	8, 977, 124	1, 582, 571	1, 094, 589	285, 277
Dist. 226, Beaverdam Dist. 227, Wolfskin Dist. 228, Bawling Green	174 144 138	14, 944 12, 122	6, 889 3, 439 4, 855	238 373	1,848 1,988 2,215	794 151 1,062	1, 329 396 1, 135	701 1,524 612	1, 803 8, 358	1,342 893 1,119	474,800	138, 625 61, 880 104, 375	95, 215 43, 625	52, 245 18, 233 13, 300
That 220 Lowington	114 105	12, 674 14, 614 13, 848	5, 990 2, 954	200 112 411	1,108	1,511 746	1, 125 935 1, 797	80 198	876 2,920 5,424	1,358 695	245, 965 310, 275 237, 470	158,455	60, 475 125, 900 65, 500	13, 596
Dist. 238, Woodstock Dist. 232, Bairdstown Dist. 233, Simston	38 370	4,199 23,764	739 8,748	2 78	1, 623 790 1, 621	116 2,356	$\frac{522}{1,341}$	74 2, 917	1.5421	414 2,832	52, 485 357, 091	16, 205 120, 030	12,940 90,582	3, 363 30, 510
Dist, 234, Falling Creek Dist, 235, Pleasant Hill	193 84	17,059 8,015	4, 776 4, 240	271 90	2, 806 952	428 203	1,685 160	854 1, 297	3,871 6,277 403	962 670	305, 666 280, 860	103, 470 102, 800	72, 785 56, 800	22, 568 16, 625
Dist. 235, Grove Creek Dist. 237, Glade. Dist. 238, Geose Ford	249 169	19,897 12,707	7, 239 5, 023 6, 049	76 60	2,648	416	1,471 776	1,440	5,787 2,293 8,440	820 873	344,063 271,006	118, 651 114, 950	83, 492 75, 475	29, 239 24, 640
Dist. 1363, Crawford	221 178	16, 589 11, 715	4, 915	44 35	2, 416 2, 040	1, 541 796	1, 508 819	812 641	8,440 1,534	1, 279 932	459, 613 453, 980	175, 230 276, 050	137, 350 174, 450	29, 160 25, 168
Paulding County Dist. 832, Barnt Hiskory	2, 214 197	142, 562	46, 832 1, 661	791	11, 507	7, 120 974	17,651	6, 772	43, 612	8,777	2, 992, 235		818, 840	185, 278
Dist. 839, Ninsteenth Dist. 942, Weddington	120 151	7, 205 10, 636	2,684	147 117	478 471 683	596 87	837 420 966	282 56 1, 285	2, 144 2, 675 2, 531	1, 204 158 382	135, 625 118, 310	46, 425 42, 225 127, 900	30, 325 32, 825	9, 552 8, 418 16, 145
Dist. 951, Cain Dist. 1993, Acorn Tree	191 87	11,485 5,787	4, 139 1, 207	18 18	1, 258 663	174 146	2, 159 1, 299	372 139	2,502	828 230	263, 150 232, 500 103, 900	82, 450 35, 900	89,050 63,075 23,885	15, 440 6, 991
Dist. 1943, California Dist. 1980, Dallas Dist. 1981, Old Twentieth	261 249	10, 525 17, 256	1, 837 5, 830	45	361 2, 020	189 1,057 152	2,770	1,788 968	1, 334 3, 707	276 1,878	829,700 480,410	104, 135 204, 500	23, 885 77, 655 147, 365 29, 950	11,820 25,506
Dist. 1981, Old Twantista Dist. 1987, Punnykin Vine. Dist. 1287, Butch	128 97 95	11, 573 8, 613 6, 763	2, 455 1, 924 2, 202	6 15 5	510 539	268	2, 778 952	107 188	5,006 3,427 2,727	1,300	142, 350 89, 605	44, 500 30, 175	20,280	10, 177 6, 859
上生物红,主动主体,于多词无保守的"子"的"一"。	114 244	8,450 9,085	2,657	110 24	462 674 564	446 1,042 1,164	484 143 528	93 480	1,628	437 133	148, 195 155, 822	68,055 64,832 88,790	45, 625 50, 600	12,323 11,001
Dist. 1381, Hiram. Dist. 1414, Braswell Dist. 1443, Tallaposea	10 189	1, 275 8, 298	225 3,006	32	120	57 81	140 742	45	1, 626 712 2, 824	286 44 241	247,040 14,050 195,345	88,790 6,075 76,200	66, 375 4, 700 51, 230 44, 795	12, 576 1, 555 12, 577
Dist. 1551, Union. Dist. 1554, Ractoon	168 52	8,920 4,947	2,782 1,065	35	889 870 825	394 218	908 545	153 97	3.530	248 212	169, 848 66, 200 100, 185	65, 825 29, 700	44, 795 20, 405	9, 611 5, 750
Dist. 1896, Repains	97 ****	6, 462	1, 534	50	420	125	784	242	2, 258 2, 996	361	100, 185	30, 675	20, 695	8,977
Peach County Dist. 1813	785 379	78, 992 33, 460	42, 218	8, 794 2, 165	5, 844	1, 609 734	6, 272 3, 317	769	16, 270	2, 165	3, 471, 690	899, 905	506, 420	181,038
Dist. 1813 Dist. 1814, Pewersville Dist. 1815, Myrtle		10, 040 8, 640	5, 491 4, 042	6656 213 250	865 1, 464	146	1, 177 580	110 15	7,664 1,269 1,790	953 297 178	1,705,582 347,030	437, 175	229, 995 75, 575 58, 525	96, 905 18, 178 16, 023
Dist. 1816, Claude Dist. 1817, Byron	113 182	9,765 35,057	6, 510 8, 673	250 541	655 585	328 112 282	645 553	144 186	1, 790 1, 310 4, 237	178 139 598	336, 351 359, 242 723, 485	99, 510 122, 675 131, 370	58, 525 69, 375 72, 950	16,023 22,300 27,632
Pickens County	1, 073	100, 674	18, 051	933	8, 832	3, 555	9, 483	1, 897	55, 349	2, 574	1, 774, 420	608, 502	435, 347	100, 379
Dist. 794, Talking Rock Dist. 899, Dag Road	16% 127	19, 497 14, 696	2,001 1,723	171	681 883	736 227	1.030	181	5.274	423	142,715	47,862	33, 417	8, 608
Dist. 1036, Persimmon Tres. Dist. 1096, Truckwheel	一部	16, 386 10, 864	1, 327 1, 457	65 250	516 675	473 302	1,248 922 1,080	70 200 16	11, 607 6, 564 6, 211	202 319	213, 375 132, 500	84,050 44,130	62, 200 33, 000	9, 487 6, 350
1 No farma in districts: 6	R, Lowe	r Town; and	1773, Upp			024	-, 000	10	0,211	273	239, 950	69, 225	58, 475	13, 445

NUMBER OF FARMS, FARM ACREAGE, AND SPECIFIED FARM VALUES, BY COUNTIES AND MINOR CIVIL DIVISIONS: 1930-Continued

		ALL LA	ND IN FAI	MS, APR	IL 1, 1930	, CLASSI	TED ACCO	RDING T	O USE IN 1	1929	SPECIFIED	FARM VAL	UES, APRIL	1, 1930
COUNTY AND MINOR	Num- ber of farms		C	rop land		Pı	sture lan	d	Wood.	All				Farm
(IVII. DIVISION	April 1, 1930	All land in farms	Crops har- vested	Ctop failure	Idle or fallow	Plow- able	Wood- land	All other	land not used for pasture	other land in farms	Farm land and buildings	All farm buildings	Farmers' dwellings	imple- ments and ma- chinery
		(acres)	(acres)	(acres)	(acres)	(acres)	(acres)	(acres)	(acres)	(acres)	(dollars)	(dollars)	(dollars)	(dollars)
Pickens County Continued. Dist. 1098, Town Dist. 1091, Grassy Knob Dist. 1101, Jerusalem Dist. 1129, Townsend Dist. 1120, Sharp Top Dist. 1370, Ludville Dist. 1402, Sharp Mountain. Dist. 1408, Sharp Mountain. Dist. 1698, Big Ridge Dist. 1801, Hill District	$118 \\ 75 \\ 100 \\ 22 \\ 103 \\ 18 \\ 64 \\ 54 \\ 93$	7, 509 6, 541 8, 512 1, 206 2, 232 8, 172 1, 217 4, 883 6, 156 6, 479	2, 109 630 2, 186 404 205 2, 143 217 807 1, 228 1, 612	93 30 100 51 78 39	880 534 819 120 155 1, 623 163 543 750 490	226 193 417 16 28 208 33 137 63 496	619 494 594 372 202 392 113 604 567 646	323 110 284 15 3 404 1 30 205 55	2, 972 4, 490 4, 078 230 1, 595 3, 168 642 2, 298 3, 204 3, 016	287 90 104 49 44 134 48 413 63 125	$\begin{array}{c} 244,490\\ 107,500\\ 127,640\\ 59,600\\ 30,550\\ 144,310\\ 26,950\\ 128,950\\ 54,620\\ 121,270\end{array}$	76, 565 43, 635 46, 745 9, 250 41, 310 10, 375 49, 700 13, 629 45, 950	$\begin{array}{c} 45,400\\ 30,550\\ 33,480\\ 20,100\\ 8,325\\ 25,850\\ 7,125\\ 35,500\\ 8,275\\ 33,650\end{array}$	8, 569 4, 660 10, 090 5, 560 1, 940 11, 090 1, 635 6, 525 2, 825 9, 595
Pierce County Dist. 584, Blackshear	1, 248 483 321	128, 164 51, 055 21, 332	38, 419 14, 639 7, 974	365 221 66	1, 715 1, 179 176	6, 202 3, 661 1, 458	17, 645 14, 052 440	2, 181 269 410	58, 223 16, 291 10, 192	8, 414 743 616	3, 109, 030 1, 486, 725 643, 275	1,099,675 513,985 252,450	728, 808 333, 868 176, 460	187, 240 100, 965 26, 725
Dist. 584, Blackshear Dist. 1181, Pattorson Dist. 1260, Mershon Dist. 1330, Sweats Dist. 1330, Sweats Dist. 1491, Dowlings Dist. 1609, Walkersville Dist. 1604, Bristol	156 116 32 74 66	17, 117 14, 641 8, 888 6, 369 8, 762	5, 551 3, 967 767 2, 863 2, 658	61 15 2	279 76 5	142 458 39 426 18	242 1, 919 125 313 554	122 468 813 99	10, 551 6, 977 4, 176 1, 369 3, 667	169 761 3, 779 585 1, 761	320, 100 253, 940 75, 490 147, 650 181, 850	252, 450 102, 465 92, 700 21, 175 53, 300 63, 600	68, 855 58, 675 15, 825 37, 925 37, 200	21, 895 14, 395 3, 590 9, 695 9, 975
Pike County Dist. 505, Concord	1, 581 200 132	109, 474 13, 880 10, 557	55, 625 8, 561 5, 788	480 17 64	13, 207 850 1, 762	3, 825 81 190	7,607 1,080 99	5, 209 783 699	19, 313 1, 714	4, 208 794 250	3, 213, 150 624, 800 216, 850	1, 218, 561 217, 150 82, 025	835, 534 147, 050 55, 175	218, 667 33, 745 13, 220
Dist. 505, Concord Dist. 534, Hollonville Dist. 545, Williamson Dist. 551, Meansville Dist. 580, Zebulon Dist. 581, Eppinger Dist. 582, Second Dist. 1465, Molena	$ \begin{array}{c c} 132\\ 187\\ 221\\ 209\\ 175\\ 195\\ 242\\ \end{array} $	13, 468 11, 655 18, 393 12, 744 12, 627 16, 150	6, 151 5, 821 9, 626 5, 219 5, 684 8, 775	68 11 156 34 85 45	1, 702 2, 180 1, 062 1, 979 1, 455 2, 479 1, 440	190 191 498 1,445 400 375 645	854 943 1,787 1,237 332 1,775	866 164 525 141 1, 266 765	1, 705 3, 412 3, 074 2, 148 3, 500 1, 499 2, 261	230 246 82 727 758 907 444	216, 850 324, 090 490, 670 555, 390 344, 990 189, 850 466, 510	82,025 136,161 194,950 209,460 142,915 78,615 157,285	99, 214 137, 975 126, 105 108, 425 53, 065 108, 525	13, 220 26, 190 32, 323 47, 823 23, 440 12, 827 24, 099
Bally County	1 998	125, 809	50,071	1,904	15, 104	5, 127 618	9, 130 860	5, 618 96	34,083	4, 772	3, 726, 840 534, 205	1, 115, 517	792, 580	237, 835 33, 495
Dist. 1072, Bockmart Dist. 1073, Buncombe Dist. 1074, Fish Creek Dist. 1076, Cedartown Dist. 1076, Cedartown Dist. 1076, Hampton Dist. 1079, Esom Hill Dist. 1423, Youngs Dist. 1447, Brownings Dist. 1449, Blooming Grove. Dist. 1618, Antioch Dist. 1638, Aragon	97 133 368 203 94 138 79 83 154 157 218	7,486 8,773 21,823 13,757 5,901 11,889 6,455 5,114 10,137 9,859 11,134	2, 890 2, 925 10, 323 4, 657 2, 346 4, 166 1, 448 1, 906 3, 432 4, 057 6, 701	38 237 554 217 20 52 59 18 131 248 109	588 1, 404 2, 751 1, 034 755 1, 404 747 498 1, 060 2, 408 747	180 255 1, 523 466 354 119 137 187 349 234 705	475 1, 111 1, 707 637 460 516 680 341 900 934 509	405 222 1,424 403 71 1,370 590 85 528 150 279	2,501 2,462 1,983 6,077 1,562 3,895 2,584 1,825 8,435 1,418 1,705	361 157 1,558 206 333 307 210 256 301 410 379	$\begin{array}{c} 187,710\\ 192,795\\ 1,120,301\\ 204,025\\ 154,610\\ 312,300\\ 92,225\\ 122,170\\ 227,454\\ 254,016\\ 324,480\\ \end{array}$	51, 600 57, 815 300, 617 60, 975 40, 545 86, 875 31, 575 39, 165 75, 765 76, 760 132, 920	33, 775 38, 695 215, 130 44, 500 31, 130 62, 035 22, 080 26, 380 55, 665 55, 875 98, 095	8, 464 10, 102 42, 710 13, 890 15, 430 21, 210 7, 410 10, 790 20, 050 19, 403 34, 881
Pulaski County Dist. 364, Mitchells	170	104, 311 16, 715	50, 930 8, 695	589 179	19, 806	5, 742	8,163	1, 579 314	20,855	4, 147	2, 493, 695	712,080	435,055	148, 139
Dist. 384, Hartford. Dist. 351, Dupress. Dist. 542, Hawkinsville Dist. 764, Whitfield Mills Dist. 1238, Blue Springs Dist. 1677, Finleyson.	123 182 175	17, 776 12, 342 22, 785 6, 021 13, 031 15, 691	6, 651 8, 244 8, 163 3, 685 7, 278 8, 214	72 77 64 74 88 35	2, 089 853 5, 468 830 946 1, 267	1, 663 173 2, 608 81 333 628	2,622 581 1,997 410 689 861	91 109 166 9 759 181	4, 198 1, 748 3, 600 1, 340 1, 915 3, 797	890 557 069 92 1,023 758	368, 420 283, 225 579, 315 177, 450 321, 040 423, 450	92,900 101,685 179,380 54,075 84,510 114,375	59, 480 66, 775 111, 600 38, 575 55, 695 41, 000	22, 108 25, 075 17, 280 44, 015 7, 839 17, 377 14, 445
Putnam County Dist. 306, Glades	984	117, 618 5, 096	24,458	1,054	15, 252 1, 064 185	12, 652	19, 259 749	7,657	24, 260 863	13, 146	1, 840, 836 91, 345	784, 280	28, 325	
Dist. 306, Glades Dist. 307, Rockville Dist. 308, Poppastle Dist. 309, Tompkins Dist. 310, Donegal Dist. 311, Opposition Dist. 312, Garrard Dist. 314, Kinderhook Dist. 384, Kinderhook Dist. 386, Eatonton Dist. 374, Harrison Dist. 374, Harrison Dist. 389, Ashbank Dist. 389, Ashbank	95 50 72 75 47 29 46 23 136 46 23 136 47 55 55 96 37	5,090 10,382 9,373 5,822 8,662 4,971 2,291 2,478 15,105 6,601 4,447 5,048 13,389 7,290	$\begin{array}{c} 2,292\\ 1,833\\ 1,252\\ 1,651\\ 1,836\\ 1,801\\ 021\\ 1,190\\ 3,509\\ 979\\ 1,657\\ 1,226\\ 2,180\\ 1,400\\ \end{array}$	$\begin{array}{c} 122\\ 13\\ 5\\ 72\\ 47\\ 16\\ 57\\ 40\\ 29\\ 145\\ 21\\ 42\\ 65\\ 278\\ 4\end{array}$	180 1,738 819 1,508 1,991 500 334 2,010 659 10 1,069 2,993 342	478 1,977 568 709 643 672 60 423 218 1,809 402 268 310 2,419 481	2,237 1,720 1,246 1,246 1,569 828 381 904 3,519 9,519 615 563 1,821 864	1, 317 281 205 46 523 179 1, 627 449 830 449 830 449 830 12 340 1, 165	1,471 1,593 1,907 2,302 676 165 770 958 2,749 1,375 424 1,682 2,953 1,315	62 765 1, 554 843 121 405 1, 719	81, 295	21,900 101,765 27,675	8, 250 13, 700 8, 725 81, 250 12, 675 30, 700 16, 450 69, 150 15, 000	$\begin{array}{c} 12,072\\ 10,819\\ 6,275\\ 8,815\\ 10,695\\ 1,995\\ 6500\\ 1,579\\ 1,579\\ 1,579\\ 9,525\\ 5,077\\ 4,927\\ 5,110\\ 5,100\\ $
Quitman County Dist. 811, Georgetown Dist. 1195, Oak Grove Dist. 1196, Morris Dist. 1197, Bumbleton	061	68,411 35,967 13,831 7,204 11,409	18, 527 9, 609 3, 742 2, 397 2, 779	379 343 30 6		3,089 951 1,656 360 122	8,216 6,021 222 341 1,632	203 37 125 41	27, 499 14, 211 6, 099 1, 541 5, 648	836	92,800	360,700 235,080 47,050 31,335 47,235	246, 405 166, 225 26, 635 23, 475 80, 070	1 4.010
Rabun Gounty Dist. 436, Chechero Dist. 562, Warwoman Dist. 569, Tallulah Dist. 557, Clayton Dist. 567, Clayton Dist. 637, Presimmon Dist. 636, Presimmon Dist. 636, Presimmon Dist. 1014, Moccasin Dist. 1275, Stonepile	- 84 40 55 172 168 65 - 88 47	15, 347 9, 610 4, 687 2, 656 3, 856	10, 276 963 657 641 3, 629 1, 993 664 899 464 866	9 9 32 94 5 1	- 124 153 1,091 455 259 - 450 - 229	802 1,830 720 148 527	31 1,082 1,036 374 386	2,750 395 1,001 15 1,108 67 59 63 15 27	177 5, 280 5, 191	236 79 1, 295 54 59 23	91, 198 793, 670 686, 990 122, 100	684, 545 52, 950 27, 500 30, 900 160, 295 267, 025 33, 825 33, 150 19, 225 39, 675	19,825 102,850 199,290 27,225 21,900 13,300	5,405 3,433 38,778 27,357 3,188 11,374 6,090

124			А	GRI	CULI	CUR'	EG	EOI	<u>RGIA</u>			·~ • • • • • •	* <i>«</i> ፣ътоъ	ATTIT
124 NUMBER OF FARM	MS. F/	ARM AC	REAG	E, <u>AN</u>	D SPE	CIFIF	D FAI	M V ntinue	ALUES,	, BY C	OUNTIE	SANDI	MINOR	CIVIL
NUMDER V* -	х ы,			D1	/1810.5	5: 10-		RDING 7	TO USE IN 1	1929	SPECIFIED) FARM VAL	UES, APRIL	1, 1930
429	Num-	ALL LA!				1	asture land	1						Farm
COUNTY AND MIMOR	ter of farms April	All land	C	Crop land			1		Wood- land not used for	All other land in	Farm land and buildings	All farm buildings	Farmers' dwellings	imple- ments and ma-
CIANT DIATOR	1930	in farms	Crops Bar- vested	Crop failure	Idie or fallow	Plow- able	Wood- land	All other	pasture	farms	(dollars)	(dollars)	(dollars)	chinery (dollars)
		(acres)	(BCTES)	(acres)	(80768)	(acres)	(acres)	(acres)	(acres) 33, 833	(acres) 15, 372	(dollars) 4, 608, 596	(<i>dollars</i>) 1, 337, 407	981, 960	(<i>dollars</i>) 251, 615
Randelph County.	2, 227	183,058	89, 959		23,014	5, 165	9,259	5,675 912	9,971	4,359	828, 345 227, 075	247, 775 72, 625	176, 280 55, 410	23, 675 23, 115
Dist. 718, Cathbert. Dist. 777, Nachwäy. Dist. 934, Carnegie. Dist. 934, Gangie. Dist. 954, Springvale. Dist. 954, Springvale. Dist. 954, Farmers Academy Dist. 1131, Coloman. Dist. 1134, Shollman.	376 121 303 135	42, 419 11, 240 20, 793 30, 791 12, 094 21, 329 18, 744 13, 906 11, 842	15, 314 4, 181 11, 023 16, 015 5, 258 13, 888 6, 084 10, 326 7, 879	175 51 51 51 51 51 51 51 51 51 51 51 51 51	1, 611 2, 269 1, 629 171 3, 990 107	525 252 212 354 1, 160 698 693	084 1, 288 483 405 838 409 1, 685 334	54 369 1,160 306 252 2,582	2,008 5,899 8,976 1,119 383 4,242	$\begin{array}{r} 428 \\ 270 \\ 1, 625 \\ 2, 763 \\ 4, 607 \\ 604 \\ 414 \\ 302 \end{array}$	$\begin{array}{c} 624, 119\\ 854, 900\\ 142, 435\\ 740, 162\\ 176, 900\\ 660, 335\end{array}$	167, 360 233, 055 55, 745 166, 727 79, 380 174, 005	124, 190 159, 960 44, 425 131, 375 64, 325 119, 670	23, 110 33, 009 35, 290 16, 368 18, 860 24, 653 38, 665 44, 000
Dist. 1596, Benevius a	. (PUT	11,847	7, 870				6, 610	1, 878	34, 585	5, 703	8, 659, 141			246, 258
Richmond County District 119	47	07, 487 2, 706	1, 136	6 54	172	212	123 173	116 124	748 9, 195	1,057	262, 870	105, 570	79, 200 223, 240	37,020
Pistriet 123. Distriet 123. Distriet 124. Distriet 1269. Distriet 1660. Distriet 1660. Distriet 1660. Distriet 1760.	176 125 138 42 148 148 144 123	16, 894 16, 421 35, 523 3, 183 13, 383 6, 697 8, 485	4, 919 4, 090 5, 960 1, 180 5, 194 3, 812 4, 321	9 406 9 1,329 9 334 0 121 4 272 2 174 1 15	400 8, 243 205 2 1, 659 4 269 5 463	742 559 339 473 105 220	1, 251 2, 173 374 830 417 1, 269	838 190 65 252 271	$\begin{array}{c ccccccccccccccccccccccccccccccccccc$	366 987 600 1,093 673	514, 401 596, 350 341, 780 324, 300	147, 310 181, 575 140, 665 154, 975 98, 260	91, 865 87, 200 100, 700 108, 085 72, 800	29, 032 48, 775 35, 240 37, 440 24, 910
\$10728 (2) ¹	8		24, 504					2, 552	2 13, 148					
Bockdale County Dist. 475, Sheffield Dist. 476, Town Dist. 561, Honey Creek Dist. 1251, Lerraine	228 408 191	14.473 26,600 13.979 7,240	5, 55 10, 83 4, 73 2, 04	17 26 12 1.59 18 53 18 13	6 2,956 9 3,858 3 1,078 3 951	5 182 8 617 8 1,238 1 566	2 1,441 7 2,055 453 3 240	385 1,734 1,44 106	4 6,074 4 2,404 6 1,696	1, 291 3, 851 1, 620	1 053, 428 226, 750 1 101, 675	3 230, 872 123, 850 5 52, 925	2 162,705 39,185 5 39,875	34, 071 20, 065 9, 320
LYML ANIA, INCLUSION AND									14, 149	e 4, 869	8 1, 528, 092	2 456, 290		
Schley County Dist. 785, Lickskillet Dist. 882, Lacrosse Dist. 946, Patton Hill Dist. 941, Town	127 147 205	7 13, 229 7 19, 417 5 20, 047	5, 59 9, 17 8, 29	90 40 78 32 92 283	0 1.025 9 899 3 3,128	5 734 9 126 8 635	4 1,939 6 3,138 5 2,066	1, 292 1, 292 309 5 1, 023	1,730 9 5,414 23 4,138	D 879 4 314 8 382	4 548,145 2 220,062	5 130,960 2 70,255	0 87,695 5 53,965	5 21,676
Dist. 961, Town.					12, 878	8 9, 128	8 47, 561	1 8, 399	9 82, 292					
District 34	477	7 87, 704 3 79, 803	1 16, 02 1 13, 94	26 37 43 21	1, 856 15 1, 773	6 1, 358 5 615	8 14,834 5 5,018	8 216	16 2, 383	3 5,636	6 373, 410	0 112, 350 0 245, 850	0 74, 290 0 168, 875	5 28,461
District 35. District 36. District 37. District 58. District 58. District 259. District 259. District 268. District 1286. District 1633. District 1653.	443 84 76 24 171 200 300	3 33, 873 42 7, 667 9 17, 462 8 17, 463 72 14, 697 95 18, 636 15 22, 964 92 20, 344	3 16,02 7 1,86 2 3,61 3 8,66 7 7,36 9 8,96 4 11,9 4 8,16	$\begin{array}{c ccccccccccccccccccccccccccccccccccc$	17 3,067 51 5 94 1,817 45 1,001	17 135 5 820 17 1,593 17 2,633 135 447 135 403	5 2,710 0 5,927 13 4,213 10 4,806 13 1,500 17 4,244 13 3,348	0 155 7 5, 31: 3 1/ 6 35 0	4, 862 13 1, 575 16 900 51 100 	$\begin{array}{c ccccccccccccccccccccccccccccccccccc$	111, 375 60 543, 650 17 339, 233 20 309, 375 20 425, 810 36 466, 620 38 532, 200 39 317, 284	34, 625 34, 625 112, 649 111, 745 15 111, 725 15 121, 700 10 151, 177 20 137, 064 34 94, 070	24, 110 15 24, 110 15 80, 575 15 87, 373 15 92, 035 15 92, 035 10 89, 500 10 89, 500 10 69, 770	0 3,748 1 4,702 5 14,057 0 7,890 3 20,516 5 14,281 0 16,510 0 12,920
Seminole County													10 73,600	0 25, 869
Dist. 635, Spring Creek Dist. 1945, Donalsonville. Dist. 1387, Rock Pond Dist. 1430, Steam Mill Dist. 1431, Iren City		68 23, 42 09 20, 30 67 47, 84	は、11,3 第 4,8 10 9,4	346 46 834 24 438 51	82 2, 20 04 95 64 3, 66 519 1, 98 70 60	57 69 69 73 86 4,12	98 6,918 34 8,058	18 1, 36 58 54 4		21 1,31 10 13 90 19	15 037, 93 39 418, 52 93 530, 32 94 494, 54		80 161, 710 50 49, 755 25 61, 840 00 106, 840	55 14,680 10 26,360 10 24,345
Spalding County		100.000 Store of the second second second		••••••	17,08								75 136, 92	25 46, 59
Dist. 490, Cabin Dist. 1993, Town Dist. 1995, Orrs Dist. 1995, Akits Dist. 1997, Mount Zion Dist. 1998, Union Dist. 1998, Africa Dist. 1159, Line Creek		73 29, 38 24 1, 05 46 10, 16 189 18, 47 127 13, 10 186 16, 42 135 16, 42 135 18, 94 84 8, 16	55 5 61 4. 74 7. 60 5. 26 5. 49 5.	875 798 756 1 635	194 2, 78 21 2, 24 100 2, 97 21 1, 64 50 3, 75 85 1, 94 5 1, 54	257 66 977 2,45 994 32 789 19 965 1,11	176 2 169 1, 10 150 51 128 23 190 87 112 1, 87	20 10 05 21 17 2 31 8 177 2,0 173 2	164 10 294 49 275 3,52 812 3,09	08 3 95 52 25 87 97 1,58 96 1,52	04 551, 11 33 173, 25 522 602, 82 572 511, 82 81 311, 72 326 311, 50 381 834, 43 557 125, 72	50 81,60 25 259,00 20 183,12 20 137,37 500 154,60	$\begin{array}{c ccccc} 00 & 67, 58 \\ 00 & 175, 35 \\ 25 & 125, 15 \\ 70 & 93, 78 \\ 00 & 109, 82 \\ 201 & 186, 59 \end{array}$	80 4,80 50 42,87 50 28,97 80 21,87 25 23,65 95 46,55
Stephens County	for a state of the second				757 5,4									
Dist. 215, Big Smith Dist. 287, Well Pit Dist. 492, Currabee Dist. 449, Toecea Dist. 3473, Brand Elver Dist. 3473, Martin		183 13, 5 80 3, 5 909 27, 4 148 9, 8 173 6, 7		.843 1 ,062 , 549 2	107 61 52 61 398 2,0 25 1,3	624 2, 0 624 1 043 8 368 3	130 71 811 5,0 307 1,5	750 056 7 518 1	301 5, 59 292 2, 89 32 2, 77 719 9, 55 140 3, 5 20 3	306 1 771 569 1,3	595 333, 33 145 456, 22 97 100, 83 340 1, 099, 6300 300 277, 22 264 460, 56	$ \begin{array}{c cccccccccccccccccccccccccccccccc$	800 24, 10 795 197, 04 975 68, 78	010 25, 165 8, 143 54, 785 16, 100 9,
Sewart County	and provide all the				397 28, 8									
Dist. 725, Mineral Spring Dist. 727, Richland	g» 7	131 26, 4 193 21, 7 171 20, 3	741 8 7,	, 572 , 699 1, 781	- 36 - 3, 9	914 1,8	825 1,4	493 9	224 5,1	187 1,3	525 440, 4 363 337, 0 243 416, 2	065 116, 3	420 51, 4 375 92, 0 250 79, 6	010 17,

1 Districts 120 and 680.

NUMBER OF FARMS, FARM ACREAGE, AND SPECIFIED FARM VALUES, BY COUNTIES AND MINOR CIVIL DIVISIONS: 1930-Continued

<u>and an </u>		ALL L	AND IN FA	RMS, AP	RIL 1, 193	O, CLASS	IFIED ACC	ORDING 2	TO USE IN	1929	SPECIFIE	D FARM VAL	LUES. APRIL	1. 1930
COUNTY AND MINOR	Num- ber of farms		1	Crop land		1	Pasture lai	Anno 1997 - 1997 - 1997 - 1997 - 1997 - 1997 - 1997 - 1997 - 1997 - 1997 - 1997 - 1997 - 1997 - 1997 - 1997 - 1		1		1		1
CIVIL DIVISION	April 1, 1930	All land in farms	Crops har- vested	Crop failure	Idle or fallow	Plow- able	Wood- land	All other	Wood- land not used for pasture	All other land in farms	Farm land and buildings	All farm buildings	Farmers' dwellings	Farm imple- ments and ma- chinery
November 1997		(acres)	_(acres)	(acres)	(acres)	(acres)	(астев)	(acres)	(acres)	(acres)	(dollars)	(dollars)	(dollars)	(dollars)
Stewart Gounty— Continued. Dist. 780, Antioch Dist. 780, Lumpkin Dist. 801, Florence Dist. 810, Scienceville Dist. 966, Green Hill Dist. 966, Brooklyn Dist. 988, Midway	58 236 119 111 37 51 87	16, 979 37, 043 22, 747 14, 495 10, 058 13, 437 16, 034	1, 911 10, 729 4, 975 4, 581 1, 872 1, 818 3, 505	114 78 25 	3, 041 2, 866 2, 938 1, 472 1, 154 1, 553 2, 379	1, 126 2, 361 1, 499 1, 332 75 716 1, 090	2, 118 2, 516 2, 013 1, 471 1, 695 2, 635 1, 563	1, 106 3, 434 401 388 2, 418 12	6, 829 5, 849 9, 328 4, 516 3, 912 3, 454 5, 118	734 9, 210 1, 568 735 1, 350 810 2, 337	$\begin{array}{c} 155,040\\ 480,080\\ 274,350\\ 173,110\\ 99,345\\ 116,525\\ 215,220\end{array}$	39, 600 162, 680 62, 650 58, 925 21, 170 32, 630 47, 750	21, 950 114, 760 32, 750 39, 930 17, 425 25, 800 28, 700	5, 315 35, 206 8, 895 12, 393 3, 045 11, 840 5, 605
Sumter County		226, 188	118, 853	1, 456	20,476	7, 304	22, 407	8, 272	45, 882	6, 538	7, 252, 074	2, 102, 390	1, 288, 265	544, 304
District 687 District 745 District 759 District 789 District 884 District 884 District 993 District 1007 District 1185	234 281 440 234 334 212 137 189 143	16, 972 26, 206 40, 294 28, 183 35, 771 29, 290 18, 140 11, 861 19, 411	11, 501 15, 556 23, 064 11, 096 18, 869 15, 108 7, 319 8, 941 7, 401	40 193 176 729 215 10 28 65	988 1, 549 3, 581 6, 217 2, 698 3, 783 545 190 925	174 255 689 785 2,449 700 917 363 972	810 1, 333 3, 574 1, 853 4, 968 4, 228 3, 019 566 2, 056	182 51 85 120 1,724 111 390 609	3, 012 7, 279 8, 718 7, 363 3, 079 3, 721 6, 330 1, 094 5, 286	305 203 390 573 1, 255 1, 426 289 2, 097	536, 240 803, 115 1, 466, 540 483, 410 1, 916, 665 825, 810 459, 390 415, 390 345, 514	163, 800 158, 600 385, 255 153, 870 605, 900 218, 175 161, 750 140, 280 114, 690	104, 575 79, 850 242, 520 104, 750 373, 410 127, 940 83, 850 96, 250 75, 120	36, 552 31, 027 45, 842 38, 762 87, 904 34, 400 26, 577 19, 618 23, 622
Talbot County		130, 022	34, 456	409	13, 416	15, 384	31, 919	8, 042	15, 740	10, 706	1, 831, 595	679, 018	451, 475	119, 385
Dist. 681, Pieasant Hill Dist. 685, Talbotton Dist. 688, Box Springs Dist. 689, Flint Hill Dist. 877, Centerville Dist. 883, Prattsburg Dist. 889, Geneva Dist. 899, Geneva Dist. 894, O'Neals Dist. 894, Valley Dist. 904, Rough Edge Dist. 1765, Junction City	58 74 60 181 44 59 68 113 76 112 138 44 25	$\begin{array}{c} 6, 648\\ 7, 484\\ 9, 274\\ 13, 552\\ 7, 882\\ 8, 481\\ 14, 608\\ 8, 827\\ 12, 810\\ 19, 105\\ 7, 193\\ 5, 437\\ \end{array}$	1,941 2,366 1,722 3,578 2,181 2,554 3,094 4,699 1,966 2,700 5,322 1,367 906	88 2 139 7 51 20 74 28	657 1,527 573 3,087 250 130 270 1,064 248 2,467 2,093 930 120	666 497 345 831 1,354 1,781 1,354 2,482 1,078 884 2,014 1,013 435	1, 230 887 2, 555 1, 636 3, 360 2, 355 2, 274 3, 572 2, 401 2, 581 4, 826 2, 057 2, 175	181 519 600 1, 341 350 1, 190 310 600 816 1, 070 142 863	1,605 514 784 1,816 228 297 556 1,506 228 2,664 3,313 1,442 777	280 1, 172 2, 695 1, 124 149 167 303 474 2, 906 678 453 204 101	102,980 154,400 79,340 198,307 113,300 138,050 138,050 157,110 248,918 94,790 81,290 864,630 63,420 55,530	36, 825 54, 755 26, 305 77, 460 44, 200 56, 350 91, 818 36, 960 27, 375 110, 375 26, 155 21, 400	23, 850 37, 400 17, 345 43, 815 32, 625 42, 075 51, 950 65, 525 26, 750 18, 105 60, 280 16, 335 15, 950	3, 570 14, 645 2, 706 5, 288 8, 715 11, 000 12, 280 23, 813 3, 867 2, 845 23, 039 23, 901 4, 135
Taliaferro County		74, 554	22, 113	2, 082	6, 313	4, 936	10, 805	5, 988	9, 950	12, 417	1, 032, 400	374, 020	293, 064	56, 663
Dist. 172, Raytown Dist. 601, Crawfordville Dist. 603 Dist. 603 Dist. 605 Dist. 605 Dist. 606 Dist. 607 Dist. 608	202 77 00 73 120 71 91 113 118	16, 378 6, 029 3, 197 4, 829 9, 338 6, 719 8, 133 10, 128 9, 808	5,029 1,531 1,126 1,807 3,213 1,807 2,370 2,655 2,655 2,575	43 793 34 270 196 553 193	87 317 265 93 1,478 1,069 1,363 254 1,385	738 565 4 80 335 878 298 730 1, 308	2, 518 744 574 910 1, 115 1, 238 670 1, 746 1, 292	220 475 31 20 1, 139 524 1, 258 734 1, 437	413 1, 192 85 75 1, 629 1, 190 1, 777 2, 438 1, 151	7, 325 412 1, 112 1, 808 159 15 101 1, 018 467	217, 350 135, 115 33, 865 69, 230 102, 380 61, 795 89, 990 157, 365 165, 380	77, 120 63, 855 11, 900 26, 075 33, 995 23, 730 36, 780 56, 140 44, 925	63, 770 48, 240 7, 654 21, 925 24, 155 18, 540 27, 405 45, 525 35, 850	7, 141 6, 438 850 2, 435 10, 432 2, 265 4, 355 4, 255 18, 992
Tatinall County		177, 155	64, 398	566	6, 576	2, 214	44, 336	2,001	54, 421	2, 643	4, 459, 779	1, 383, 570	953, 360	203, 153
Dist. 40, Tyson Dist. 41, Reidsville Dist. 83, Oobbtown Dist. 1376, Manassas Dist. 1432, Giennville Dist. 1610, Collins Dist. 1610, Honges Dist. 1700, Mendes Dist. 1710, Birdford Dist. 1710, Birdford Dist. 1710, Jongview	$\begin{array}{c} 210\\ 185\\ 230\\ 104\\ 287\\ 280\\ 164\\ 156\\ 144\\ 156\\ 154\\ \end{array}$	29, 322 22, 020 9, 766 12, 792 21, 521 18, 018 29, 954 9, 750 14, 772 9, 240	6,906 6,627 6,964 4,156 10,112 7,430 5,604 5,914 6,256 4,429	139 58 64 15 165 10 15 15 15 70	1, 160 1, 318 87 570 712 463 1, 226 492 217 831	338 291 336 58 237 88 37 30 745 54	$\begin{matrix} 14,227\\2,817\\1,145\\1,070\\2,345\\808\\21,563\\210\\141\\10\end{matrix}$	277 199 759 215 337 55 70 19 40 30	5, 795 10, 235 264 6, 470 7, 309 8, 788 1, 439 2, 781 7, 240 4, 100	450 475 147 238 304 376 289 118 216	544, 522 459, 835 516, 000 221, 020 764, 816 484, 105 409, 501 408, 805 340, 290 310, 885	202, 490 155, 600 161, 310 56, 360 236, 940 138, 095 132, 770 316, 040 77, 600 106, 375	126, 755 104, 225 125, 125 40, 290 192, 855 93, 840 94, 790 84, 510 52, 070 68, 900	20, 446 19, 040 26, 075 11, 895 34, 263 20, 274 22, 460 13, 780 12, 456 22, 465
Taylor County		159, 781	57, 604	711	9, 637	8, 431	20, 059	2, 994	47, 696	12, 649	2, 725, 467	962, 335	653, 635	175, 080
Dist. 737, Daviston Dist, 741, Reynolds Dist, 743, Carsonville Dist, 767, Butler Dist, 768, Hanhandle Dist, 853, Howard Dist, 856, Rustin Dist, 1071, Cedar Creek Dist, 1656, Rustin Dist, 1772, Potterville	97 221 120 259 253 87 124 105 90	10, 949 21, 386 15, 081 36, 136 17, 892 15, 852 18, 156 16, 307 7, 422	8, 174 10, 543 4, 446 13, 064 9, 536 2, 993 6, 039 3, 899 3, 910	40 70 90 140 143 47 80 95	554 886 1, 375 2, 547 209 1, 729 202 1, 732 313	$\begin{matrix} 1,074\\ 1,300\\ 1,686\\ 1,651\\ 305\\ 1,153\\ 430\\ 743\\ 89 \end{matrix}$	1, 139 1, 739 2, 621 4, 099 5, 362 1, 937 1, 558 1, 206 398	213 480 842 513 178 55 590 123	4,973 5,504 4,832 7,794 1,811 6,691 6,953 7,455 2,183	85 1, 161 171 6, 043 426 1, 028 2, 872 602 311	118, 350 578, 198 185, 575 690, 680 474, 165 127, 989 170, 420 227, 950 152, 140	58, 575 172, 050 63, 140 207, 780 146, 255 74, 445 53, 715 113, 025 63, 350	46, 925 123, 865 45, 675 127, 140 101, 790 51, 380 35, 885 76, 475 44; 500	2, 531 34, 432 10, 427 39, 550 21, 692 22, 823 9, 855 25, 645 8, 125
Telfair County	·	171, 288	70, 231	1, 884	10, 922	8, 855	15, 086	3, 269	58, 557	8, 534	8, 768, 535	998, 415	678, 120	179, 761
Dist. 337, Lumber City Dist. 338, Jacksonville Dist. 338, Temperance Dist. 340, McRae Dist. 1284, Cobbville Dist. 1344, Milan Dist. 1357, Sootland Dist. 1350, Neily Dist. 1486, Towns Dist. 1486, Towns Dist. 1484, Mount Carmel Dist. 1530, Helena Dist. 1755, Thomas Dist. 1707, Sunshine Dist. 1755, Thomas	129 205 163 94 132 184 89 121 78 112 103 147 141	$\begin{array}{c} 14,806\\ 26,037\\ 15,710\\ 10,947\\ 12,161\\ 20,484\\ 7,528\\ 13,204\\ 5,772\\ 11,225\\ 11,033\\ 10,212\\ 12,169\\ \end{array}$	5, 153 7, 184 7, 673 4, 245 5, 488 9, 195 3, 933 4, 791 2, 694 3, 757 4, 325 5, 445 6, 348	108 37 131 220 155 45 139 57 278 40 57 25 42	773 1, 196 1, 278 840 1, 129 1, 348 535 878 148 20 1, 707 599 471	234 159 518 309 194 930 104 39 45 239 142 442	578 20 1, 237 2, 670 2, 361 1, 062 384 2, 672 1, 676 25 1, 499 205 697	93 1, 857 79 330 84 180 444 100 364 171 45 22	7, 584 15, 998 4, 417 969 2, 008 6, 766 3, 180 171 6, 975 2, 953 3, 200 3, 840	253 245 786 1,155 627 1,694 767 1,422 402 192 208 496 307	265, 221 390, 465 302, 675 343, 110 244, 524 456, 840 278, 965 327, 400 159, 150 231, 925 287, 455 264, 880 265, 955	55, 505 72, 750 84, 575 86, 180 68, 900 148, 640 79, 850 72, 645 45, 565 56, 630 86, 700 69, 675 68, 800	40, 705 50, 630 63, 165 63, 725 43, 165 106, 450 49, 190 46, 275 32, 585 33, 365 56, 240 46, 625 48, 000	$\begin{array}{c} 12, 523\\ 14, 415\\ 13, 278\\ 10, 90+\\ 8, 026\\ 24, 610\\ 8, 210\\ 12, 900\\ 4, 505\\ 23, 605\\ 16, 230\\ 13, 640\\ 16, 785\\ \end{array}$

70220-31-9

126			AG	RIC	ULI	URI	EG.	EOR	GIA				MINOD	0775
120 NUMBER OF FARM	MB, F/	ARM AC	REAGI	E, AN DIV	D SPE /1SION	CIFIE (S: 193	D FAI	RM V	ALUES	, BY (COUNTIE	US AND	MINOR	CIVIL
		ALL LA	ND IN FAR	MS, AFE	IL 1, 1930	, CLASSIF	IED ACCOL	IDING T	O USE IN 1	929	SPECIFIED	FARM VAL	JES, APRIL	1, 1930
COUNTY AND MINOR CIVIL DEVISION	Num- ber of farms April	All land in farms		rop land			wood-		Wood- land not used for pasture	All other land in farms	Farm land and buildings	All farm buildings	Farmers' dwellings	Farm imple- ments and ma- chinery
	1, 1980	BIT DOLETTON	har- vested	Crop failure	Idle or failow	able	land	other	(acres)	(acres)	(dollars)	(dollars)	(dollars)	(dollars)
and the second		(aeres)	(ecres)	(6cr68)	(acres) 10, 851	(acres) 6, 704	(acres) 5, 913	(acres)	22, 055	8, 202	6, 842, 469	1, 846, 606	1, 209, 125	321, 99
Terreil Gounty Dist. 811, Tweilth Dist. 1143, Brenwood Dist. 1143, Dover Dist. 1154, Town Dist. 155, Town Dist. 157, New Eleventh Dist. 1673, Sasser Dist. 176, Graves	975 201 292 145 471 41 212 380	133, 736 23, 705 16, 877 22, 522 12, 117 23, 134 5, 585 13, 635 22, 614 17, 187	96, 316 15, 051 7, 535 13, 123 5, 539 19, 129 19, 129 19, 259 15, 906 16, 774	440 101 71 63 152 53	1, 174 1, 159 1, 937 1, 312 1, 056 30 2, 849 538 266	507 639 1,052 1,965 987 40 251 353 908	1,025 205 1,095 985 419 476 859 534 815	379 195 170 11 283 70 66 205 376	3, 941 977 3, 948 1, 081 2, 069 2, 242 1, 368 3, 305 3, 124	627 137 1, 124 1, 161 1, 038 930 543 1, 718 924	$\begin{array}{c} 1, 042, 170\\ 437, 136\\ 1, 208, 360\\ 240, 790\\ 1, 904, 120\\ 119, 920\\ 405, 937\\ 804, 130\\ 679, 906\\ \end{array}$	249, 540 176, 100 371, 535 53, 720 439, 096 24, 300 124, 720 206, 435 201, 160	$169, 265 \\116, 600 \\231, 740 \\39, 060 \\281, 150 \\16, 425 \\89, 125 \\137, 010 \\128, 750 \\$	45, 56 40, 34 40, 64 9, 33 66, 33 7, 24 13, 76 44, 6 48, 1
Thomas County		270, 977	98, 965	737	18, 142	10, 701	50, 865	12, 708	75, 863	10, 898	10, 845, 948	8, 619, 672	1, 951, 685	360, 2
Dist. 627, Thomasville Dist. 724, Boston Dist. 722, Coolidge Dist. 1222, Coolidge Dist. 1222, Coolidge Dist. 1280, Meigs Dist. 1280, Meigs Dist. 1583, Pavo Dist. 1644, Merrillville Dist. 1643, Barwick	472 484 205 143 155 230 176 149	84, 370 48, 402 18, 111 16, 947 17, 177 24, 360 15, 342 14, 658 12, 052 14, 953 12, 674	29, 413 20, 018 4, 336 6, 595 6, 792 7, 781 9, 462 6, 415 5, 321 5, 226 5, 894	45 25 6 213 48 53 53	464	659 103 1, 709 346 224 856 281	23, 905 5, 029 621 1, 575 9, 457 2, 576 2, 576 2, 257 2, 080 1, 239 1, 452 474	7, 041 2, 324 638 373 600 195 80 608 171	597 3, 284 8, 235 6, 599	328 1, 259 1, 395 434 311	192, 410 502, 425 457, 930 641, 840 529, 180 396, 095 241, 650 293, 425 496, 520	286, 745 57, 825 120, 250 122, 650 148, 265 118, 860 114, 425 62, 860 89, 475 136, 850	56, 400 80, 500	158, 11 25, 4 16, 7 28, 6 27, 5 13, 8 14, 0 25, 8 13, 9 18, 6 17, 4
Tift County		122, 146	61, 064					1,977						260,0
Dist. 690, Chuia. Dist. 1125, Ty Ty. Dist. 1218, Desia. Dist. 1214, Tifton. Dist. 1534, Brighton Dist. 1632, Brockfield. Dist. 1632, Fender (Eldo-	127 143	12, 584 25, 045 12, 028 11, 876	10, 286 8, 885 6, 500 11, 541 8, 294 6, 044	1 27 3 55 7 130 5 25	1, 112 651 8, 585 711 2 345	88 247 698 7 160 5 114	5, 485 3, 705 3, 545	780 61 40	2,490 1,504 2,078 1,912 1,607	461 1,022 771 172 155	502, 020 502, 020 51, 408, 037 320, 305 320, 305 362, 814	171,855 109,250 444,891 2 87,485 5 113,250	119, 425 68, 675 266, 945 59, 726 78, 950	48, 1 21, 5 79, 1 13, 1 20, 0
rado) Dist. 1652, Ornega] 189		6, 94 5, 56	9 2 1 1	L 583			11		19		0 138, 018 0 126, 298	5 87, 095 5 92, 895	23,
Teem bs County														15
Dist. 39. Dist. 43, Cedar Crossing Dist. 51, Vidalia Dist. 1462. Dist. 1465. Dist. 1521. Dist. 1523. Dist. 1578. Lygoa Dist. 1715. Dist. 1778. Ehne Ridge	22	20,474 23,792 3 7,911 7 21,128 1 16,274 1 30,834 3 5,864	11,76 11,85 3,23 8,97 7,74 13,02	6 2 9 13 6 5 6 5 6 5	6 1,22 0 77 3 1,50 5 56 9 99	5 1,044 2 427 6 144 7 45 5 125 0 334 1 25	47(7 7, 583 4 765 3 12, 02 8 177 6 4, 536 8 4) 76 3 42 2 1,23 7 27 3 13 4 10	7 4,98 1 1,49 3 2,84 0 1,00 0 6,60 4 10,39	$egin{array}{cccc} 0 & 58 \\ 4 & 65 \\ 1 & 8 \\ 1 & 29 \\ 2 & 72 \\ 2 & 72 \\ 2 & 1,27 \\ 9 & 3 \end{array}$	0 549, 80 0 1, 050, 52 9 194, 05 2 638, 67 1 463, 85 9 1, 149, 72 106, 25 106, 25	$\begin{array}{c ccccccccccccccccccccccccccccccccccc$	5 57, 260 4 165, 709 5 38, 450 5 105, 511 5 78, 270 3 160, 621 0 23, 650	$ \begin{array}{c ccccccccccccccccccccccccccccccccccc$
Towns County	and the second s		-					_				_		
Dist. 833, Macidona. Dist. 918, Brasstown. Dist. 906, Hiwassee. Dist. 1128, Lower Highlor Dist. 1243, Elwassee Elve Dist. 1243, Upper Highlor Dist. 1465, Young Harris. Dist. 1465, Young Harris.	11 7 21 807 4 7 2 907 4 7 11	4 6, 740 2 11, 804 6 2, 81 6 6, 010 1 2, 82	1, 11 1, 44 1, 47 1, 74 1, 74	89 IS 86 80		7 1,23 5 19 52 25 58 9	2 93 6 47 6 22 9 29 6 27 12 41	7 25 0 5 6 15 8 7 9 0 3 7	30 3,22 18 4,91	29 11 10 11 11 51 27 11 14	78 214, 80 19 144, 30 57 399, 11 94 79, 33 70 129, 00 67 55, 90 16 208, 33 11 8, 80	00 35, 55 50 117, 67 30 16, 02 00 27, 50 00 15, 98 00 59, 42	27,26 5 79,99 5 10,75 90 23,42 90 11,29 25 43,03	$egin{array}{cccc} 0 & 3 \ 5 & 19 \ 0 & 2 \ 5 & 5 \ 0 & 2 \ 0 & 2 \ 0 & 11 \ \end{array}$
Treation County	}				77 6, 9									
Dist. 1221, Lethah Dist. 1386, Soperton Dist. 1687, Orland Dist. 1763, Gillas Spring. Dist. 1764, Ogistherpe Dist. 1760, Blackville	32	90 30,71	2 14,6 2 5,3 1 4,4 7 4,7	39 2 26 1 69 19	12 2,6 74 1,3 42 1,0	29 21 43	50 6,87 21 1,41	4 4 9 4 53 1	34 4,9 01 1,4 15 4,1 41 4,9	81 4 99 1,1 28 1 09 1,9	85 1 199 8	00 99, 2 15 393, 2 70 95, 5 68 41, 2 05 36, 7 75 112, 1	50 75, 20 25 286, 37 00 63, 00 45 30, 77 25 26, 22 30 77, 10	161 1
Troup County	from the second				68 33,0				i~	56 9, 9				
Dist. 655, La Grange. Dist. 673, Harriageville. Dist. 673, Harriageville. Dist. 697, Hongh Edge. Dist. 689, O'Neals Mill. Dist. 780, Hogansville. Dist. 780, Hogansville. Dist. 781, West Folmt. Dist. 785, West Vernen. Dist. 808, Anflord. Dist. 804, Long Cano. Dist. 804, Long Cano. Dist. 804, McLendon. Dist. 808, Kolos Mill. Dist. 1668, Salem.		102 10, 55 222 11, 57 105 10, 665 15, 665 15, 66 15, 665 15, 67 1554 14, 27 11 8, 56 14 7, 7 828 16, 57 828 16, 22 11, 25 11, 25 228 11, 25	74 3, 1 16 3, 1 16 3, 1 16 3, 1 16 3, 1 16 3, 1 16 4, 1 16	852 800 3 894 891 832 3 836 806 882 134 794		$\begin{array}{cccccccccccccccccccccccccccccccccccc$	$\begin{array}{c ccccccccccccccccccccccccccccccccccc$	81 5 67 5 59 1 47 1, 1 07 39 52 35 343 73	335 2,7 107 4,5 398 4,1 851 9 147 9	67 1, 5 10 1 32 9 67 83 683 6 108 1, 6 506 3 757 6 290 1	48 151, 6 882 378, 2 85 306, 6 339 247, 2 310 440, 6 351 300, 2 355 300, 8 355 300, 8 351 437, 12 101, 75, 5 531, 437, 12	$\begin{array}{c ccccccccccccccccccccccccccccccccccc$	$\begin{array}{c ccccccccccccccccccccccccccccccccccc$	20 2 45 44 50 44 50 1 60 1 80 2 40 1 75 2 50 10 10 2 15 90
Dist. 1669, Salem		28 I 11, 3		897	2,1	195 6 195 2			147 4	n de la composition de la comp	58 43, 470 245,	520 11, 030 90, 1	700 9,9 146 70,3	

Mar Store

126

<u>7</u>8

NUMBER OF FARMS, FARM ACREAGE, AND SPECIFIED FARM VALUES, BY COUNTIES AND MINOR CIVIL DIVISIONS: 1930—Continued

	Num- ber of	ALL 1	AND IN FA			O, CLASS	SIMED ACC	ORDING	TO USE IN	1929	8P ECIPIB	D PARM VA	LUES, APRII	1, 1930
COUNTY AND MINOR CIVIL DIVISION	farms April I,	All land in farms	[Crop lan	đ		Pasture la	nd	Wood- land not	All	Farm land	All farm	Farmers'	Farm imple-
	1930		Crops har- vested	Crop failure	Idle or fallow	Plow- able	Wood- land	All other	used for pasture	land in farms	and buildings	buildings	dwellings	ments and ma- chinery
Turner County	1. 331	(acres) 117, 024	(acres) 63, 672	(acres) 268	(acres)	(acres)	(acres)	(acres)	(acres)	(acres)	(dollars)	(dollars)	(dollars)	(dollars)
Dist. 1623, Sycamore Dist. 1624, Ashburn Dist. 1625, Rebecca	<u> </u>	19, 591	12, 585 11, 047	36	5, 254 924	4, 472 745	5,003	2,081	11,094	3,092 179	3, 486, 767 846, 474	962, 940 239, 505	618, 680 142, 530	239, 537
Dist. 1625, Rebecca	192	19, 867 12, 400 22, 193	8, 024 8, 808	48 30 27 80	560 892 1, 269	457 380 298	5,000	984 58 65	565 468 6,482	445 1, 083 244	654, 618 458, 050	239, 505 208, 120 133, 925 127, 335	183, 975 100, 800 75, 100	64, 233 38, 800 38, 595 22, 495
Dist. 1626, Amboy Dist. 1627, Dakota Dist. 1628, Hobby Dist. 1629, Clements Dist. 1721, Coverdale Dist. 1758, Davis	87 75 130	7, 976 6, 231 12, 196	4, 517 3, 500 5, 605	80 1 34	178 221 546	276 51 1,316	1, 615 2, 141	681 35 59	406	223 132	476, 660 233, 059 163, 900	38,665	28, 825 28, 375	19, 572 10, 397
Dist. 1721, Coverdale Dist. 1758, Davis	118 89	8, 576 7, 994	5, 339 4, 247	12	106 558	776	1,610	20 104	2, 246 528 205	436 197 153	252, 670 237, 961 163, 375	75, 200 55, 850 43, 140	28, 825 28, 375 47, 625 28, 450 33, 500	16,060 18,125 11,260
Twiggs County		113, 838	37, 906	931	9, 036	4, 669	13, 677	S, 874	29, 800	18, 945	1, 900, 175	643, 042	425, 300	126, 902
Dist. 323, Pearson Dist. 324, Ware Dist. 325, Jeffersonville Dist. 326, Shady Grove Dist. 356, Miggsville Dist. 356, McDonald Dist. 356, McDonald Dist. 359, Buiff Dist. 390, Tarversville Dist. 390, Tarversville	69 59 116	9,605 13,046 15,912	1, 708 2, 709 4, 807	27 18 99	816 604 1,627	222 681 459	1, 588 1, 196 1, 982	45 55	4, 210 7, 763	989 20	117, 060 174, 269	44, 585 26, 210	35, 825 18, 810	6, 709 3, 130 31, 753
Dist. 326, Shady Grove Dist. 354, Higgsville Dist. 355, Smith	180 168 79	16, 848 12, 417 6, 301	8,686 7,073	259 139	888 868	751 418 345	2,179	1,809 476 450	3, 897 2, 334 756	1, 232 1, 275 1, 277	288,008 368,900 307,337 98,220 121,780	110,040 123,700 117,235	76, 910 69, 740 72, 180	31, 753 23, 382 19, 390
Dist. 356, McDonald Dist. 372, Bluff	70 80	9,482 9,753	1, 467 2, 080 4, 431	150 210	860 1, 445 496	315 969	1, 262 960 109	49 186 5	1, 678 3, 506 1, 900	640 840 1,633	0 DEFUNS	42,650	72, 180 85, 105 41, 350 29, 710	7, 963 9, 763 11, 712
Dist. 425, Marlon Dist. 1322, Hammock	33 41 52	10,433 5,139 4,902	1, 898 1, 492 1, 555	26 3	60 451 921	323 81 105	1,762 345 858	751 48	2, 599 1, 157	5, 613 171 255	122, 465 42, 946 77, 285	52, 285 27, 880 13, 572 28, 125	14, 400 9, 865 21, 405	6, 965 1, 500 4, 645
Union County	1, 117	100, 486	18, 704	514	7, 127	4, 698	10, 359	3 , 631	51, 898	8, 755	1, 454, 816	333, 365	236, 730	71, 849
Dist. 834, Choestoe Dist. 843, Ivy Log Dist. 865, Blairsville Dist. 994, Canada	127 101 85	12, 191 10, 575	2, 164 1, 782	10 80	686 921	600 347	1,403 1,415	840 267	6, 011 5, 498	477 265	131, 246 204, 708 124, 940	20, 225 53, 970	14, 980 37, 645	6, 283 13, 746
Dist. 994, Canada Dist. 995, Gaddistown Dist. 996, Arkaquah	46 46 99	8, 179 3, 899 4, 647	1, 534 541 856	58	473 468 421	359 429 595	610 891 149	279 10 2	4, 460 1, 332 2, 524 2, 796	406 228 100	1 61.300	32,905 14,140 10,755	24, 765 9, 485 7, 860	2, 475 5, 325 6, 083
Dist. 1018, Upper Young Cane Dist. 1024, Gum Log Dist. 1050, Lower Young	91 120	7, 044 7, 848 11, 574	1, 745 1, 498 2, 112	22 5	292 135	405 522	515 679	895 78	4, 333	374 98	71, 500 88, 235 112, 775	17, 775 27, 045	13, 220	4, 199 7, 824
Dist. 1050, Lower Young Cane Dist. 1147 Bresstown		9.072	1, 506	12 66	745 876	454 162	1, 231 988	138 143	6, 492 5, 199	390 132	140, 150 157, 485	38, 340 39, 550	19, 590 27, 875 27, 815	8, 425 7, 839
Cane Dist. 1147, Brasstown Dist. 1165, Dooly Dist. 1162, Coosa Dist. 1241, Coopers Creek Dist. 100, Ordform	104 99	2, 235 11, 010 6, 738	477 1, 832 1, 477	5 45 11	38 966 574	52 175 233	154 1, 349 537	28 248 186	1, 395 6, 158 3, 595	86 237 125	83, 350 172, 296 97, 445	8, 650 37, 450	6, 650 25, 545 13, 525	560 6, 100 3, 907
Dist. 1241, Coopers Creek Dist. 1409, Owltown	21 59	1, 482 4, 492	225 955		149 383	130 235	, 403	517	943 1, 162	837	13, 800 45, 586	20, 850 1, 685 10, 025	1, 2 0 0 7, 015	450 3, 633
Upson County	1, 100 144	133, 218	43, 142	1, 198	12, 590	8, 196	17, 603	5, 016	\$1, 889	13, 589	5, 087, 410	1, 083, 835	640, 190	251, 382
Dist. 470, Jug Dist. 494, Blackankle Dist. 537, Flint Dist. 545, Blackankle	0	18, 756 6, 299 17, 227 16, 127	4, 025 669 5, 301	65 2 133	1,856 409 1,301	155 426	2, 506 1, 480 2, 372	1, 389	5, 707 3, 725 4, 169	3, 053 14 2, 862	266, 235 45, 850 336, 425 434, 745	83, 085 11, 950 136, 090	46, 635 7, 000 87, 000	17, 195 2, 355 81, 586
Dist. 537, Filnt. Dist. 555, Redbone. Dist. 555, Redbone. Dist. 588, Union Hill. Dist. 589, Hootenville	158 107 104	13, 975	6, 685 4, 913 4, 704 1, 771	241 34 200	1,310 2,135 664	2,429 1,131 489	1, 445 2, 250 1, 197	842 550 370	1, 570 1, 875 1, 414	1, 605 1, 587 8, 056	434, 745 698, 000 257, 785	152, 200 206, 300 102, 310	93, 940 108, 850	80, 592 54, 730 15, 304
Dist. 1577. The Rock	80	9, 884 16, 047 11, 664	1,771 4,162 6,862	20 155 208	641 1.841	1, 304 840	1, 372 2, 830 1, 167	125 607 380	5,911 4,409	44 739	96, 820 326, 900	21, 950 135, 950	67, 900 12, 850 74, 775	5,475 40,060
Dist. 1010, Atwater	135	11, 145	4, 050	135	1, 384 1, 049	1, 422	984	90	418 3, 191	405 224	895, 600 229, 100	128, 975 105, 025	74, 675 67, 565	88, 430 15, 635
Walker County Dist. 869, Chestnut Flat	2, 370 154	181, 944	47,096	2,253		17, 466 528	13, 525	4, 898 276	61, 27B 3, 356	9,778	6, 995, 828 205, 534	2, 272, 637	1, 462, 325	379,058
Dist. 871, Lalayette Dist. 881, Pond Springs	342 176 202	19, 333 10, 445 12, 766	6, 191 3, 131 4, 803	245 683 42	2,007 2,862 1,986 1,674 2,247 3,517 2,733	1, 261 2, 088 212	1, 204 829 494	835 119 1, 289	6, 315 1, 857 2, 685	920 302 1,617	205, 534 714, 195 549, 650 394, 134 648, 655	77, 875 244, 885 137, 569 124, 685 217, 355	55,061 164,207 93,245	19, 979 27, 261 38, 909 22, 586
Dist. 944, Peavine Dist. 953, East Armuchee Dist. 960, Cane Creek	217 188 195	16, 965 22, 128 16, 340	4, 803 4, 775 3, 873 3, 908	82 384 182	2,247	1,728 1,468 1,087	2, 377 1, 280 745	449 466 257	3, 880 10, 266	1, 427 874	844.810	217, 355 116, 340 97, 070	83, 480 138, 122 87, 300 65, 485 53, 090	22, 880 44, 567 40, 240 19, 552
Dist. 869, Chestnut Flat Dist. 871, Lafayette Dist. 881, Pond Springs Dist. 943, Wilson Dist. 944, Peavine. Dist. 944, Peavine. Dist. 900, Cane Creek. Dist. 900, Cane Creek. Dist. 1053, West Armuchee. Dist. 1161, Lookout Moun- tain	109 39	10, 664	2, 790 435	136	1,508	945 78	935	213	6, 709 3, 830	719 307	276, 040 235, 730	78,110	1	14, 925
Dist. 1501, Lisbon Dist. 1501, Lisbon Dist. 1808, Cedar Grove	122 45	2,052 7,377 10,946	1,652	20 153 36	789	1,169	797 354	138 220	871 1, 856 8, 313	163 823 215	88,150 997,600 116,310 225,010	42, 100 393, 225 20, 578 70, 200	24, 925 199, 520 13, 640	8, 635 32, 005 4, 005
Dist. 1809, Kensington Dist. 1812, Rossville Dist. 1818, Chickamauga	107 177 80	13, 256 15, 122 2, 894	2, 286 4, 628 874	15 88 6	2, 192 1, 428 391	1, 287 3, 208 405	809 1, 366 369	312 70 100	5, 507 3, 862 344	848 472 405	571,160	221,925	44, 840 64, 600 175, 975	10, 940 20, 517 25, 563 54, 374
Walton County	217	10, 781	3, 648	105	1,677	1, 885	833	204	2, 127	852	1,039,150	332, 675	175, 975 198, 775	
Dist. 250. Brantleve or	3, 025	176, 435	88, 616	1,043	18, 513	5, 097	17, 236	6, 557	28, 496	15, 877			1, 441, 285	411, 437
Tanners Dist. 415, Lindley or Vine- gar Hill	185 215	9,006 13,340	4, 845 5, 814	190 147	437 1,069	133 558	362 1, 642	921 192	1, 182 3, 088	936 830	446, 765 341, 565	125, 660 117, 995	94, 200 89, 785	23, 980 27, 595
Dist. 417, Buncombe Dist. 418, Social Circle	211 405 270	13, 043 22, 439 15, 344	5,800 9,904	40 238 90	1, 291 2, 881 503	146 468 50	1, 298 2, 009 438	758 474 637	8, 182 4, 257 1, 643	578	307, 412 565, 554 482, 210 612, 105	158, 188	120, 525 162, 440	26, 154 39, 259 26, 905
Dist. 419, Town Dist. 421, Brook	242 102 431	13, 723 8, 480 22, 809	8, 317 7, 348 2, 985 12, 981	90 18 52 96	996 1, 590 1, 112	1, 800 56 881	371 1, 111 2, 264 1, 907	360 92 1, 197	1, 397 2, 338 2, 360	2, 208 3, 666 1, 433 256 2, 418	149, 190	223,020 38,315	116, 825 154, 110 26, 955 172, 225 71, 975	69,673
Dist. 416, Lindley or Vine- gar Hill	163 256 246	12, 308 13, 577	4, 180 8, 201 8, 892	87 45	1,336	80 584	1, 907 1, 489	60 327	3,630 1,568	1,028	662, 665 220, 085 502, 765	141, 985 223, 020 38, 815 246, 345 92, 815 147, 255 182, 215	116.150	53, 518 17, 295 38, 720 35, 285 16, 460
Dist. 1663, Booths Dist. 1675, Whatleys	246 129 170	14, 094 8, 314 9. 958	8,892 3,490 5,859	45 25 15	827 257 298	393 271 177	1, 489 1, 855 1, 259 1, 231	303 902 334	1, 189 1, 139 1, 573	590 971 471	570, 067 213, 470 290, 295	182, 215 89, 030 130, 690	146, 775 65, 780 103, 540	85, 285 16, 460 25, 195

NUMBER OF FARMS, FARM ACREAGE, AND SPECIFIED FARM VALUES, BY COUNTIES AND MINOR CIVIL DIVISIONS: 1930—Continued

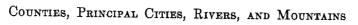
		ALL LA	ND IN FAR		1810IN 1. 1, 1930,	(flower)		RDING T	O USE IN 1	929	SPECIFIED	FARM VAL	JES, APRIL	1, 1930
COUNTY AND MINOR CIVIL DIVISION	Num- ber of farms A pril	All land	****	rop land			sture lan	d	Wood- land not used for	All other land in	Farm land and buildings	All farm buildings	Farmers' dwellings	Farm imple- ments and ma-
	1930 1	in farms .	Crops bar- vested	Crop failure	Idle or fallow	Plow- able	Wood- land	All other	pasture	farms	(dollars)	(dollars)	(dollars)	chinery (dollars)
992 Security on 1944 1946 1946 1946 1946 1946 1946 1947 1947 1946 1946 1946 1946 1946 1946 1946 1946	*100*#7apatiotsco.**	(acres)	(acres)	(acres)	(acres)	(acres)	(acres)	(acres)	(acres) 79, 652	(acres) 44, 642	3, 134, 548	1,003,300	661,030	156, 178
Ware County	911	196, 272	<u>91, 998</u>	898	6,787	8,933	\$1,938	7,486	16, 854	105	310,600	105, 340		14.665
Dist. 451, Waresburg Dist. 1630, Haywood Dist. 1630, Blockley Dist. 1682, Glenmore Dist. 1231 Dist. 1236, Millwood Dist. 1236, Millwood Dist. 1404, Braganzia Dist. 1404, Manur Dist. 1469, Manur		20, 811 8, 396 17, 995 3, 405 83, 895 24, 053 5, 156 8, 338 16, 896 7, 223	2, 376 3, 183 3, 649 2, 967 2, 494 1, 471 731 2, 179 1, 456	193 48 74 86 854 74 84 18 75	928 531 579 52 1, 299 581 270 63 729 755	279 512 76 57 1,409 148 298 87 712 355	24, 181 695 133 29 6, 850 20	25 6, 556 360 79 319 71	3, 852 13, 420 2, 746 2, 710 19, 529 2, 709 7, 546 5, 878 4, 408	278 191 45 43, 329 172 162 69 133 158	329, 750 281, 509 49, 800 1, 088, 024 322, 495 320, 950 83, 700 191, 695 150, 025	$\begin{array}{c} 139,975\\ 82,060\\ 18,050\\ 316,325\\ 80,470\\ 104,200\\ 25,200\\ 69,930\\ 61,150\\ \end{array}$	$\begin{array}{c} 77,900\\79,965\\58,475\\14,200\\196,150\\61,735\\72,750\\14,255\\49,950\\35,650\end{array}$	20, 400 22, 837 1, 878 42, 193 11, 340 10, 555 4, 227 14, 355 8, 229
Warren County	1, 560	138, 802	51, 627	1, 120	17, 818	10, 949	5, 726	3, 650	28, 940	17, 972	2, 402, 655	701,905	506,060	131, 282
Dist. 156, Panhandis Dist. 153, English. Dist. 154, Jeweils. Dist. 154, Stag Hall. Dist. 157, Elim Dist. 158, Narwood. Dist. 158, Barnett. Dist. 428, Warrenton	284 194 119 208 114	10, 401 21, 698 31, 623 15, 902 9, 354 19, 129 10, 983 19, 321	3, 678 7, 866 8, 966 5, 504 4, 010 8, 703 2, 827 9, 139	71 30 680 193 64 27 25 30	1, 382 3, 495 5, 215 2, 641 1, 688 501 1, 549 1, 427	529 491 2, 012 658 490 3, 351 360 3, 055	1,754 402 725 885 60 752 25 1,123	$\begin{array}{c c} 20 \\ 1,455 \\ 1,662 \\ 361 \\ 60 \\ 47 \\ 15 \\ 30 \end{array}$	1, 381 4, 770 4, 165 4, 949 2, 581 2, 188 4, 856 4, 100	1,576 3,345 7,198 711 651 3,551 326 614	$\begin{array}{c} 119, 130\\ 314, 328\\ 499, 065\\ 342, 930\\ 110, 070\\ 353, 774\\ 128, 875\\ 527, 888\end{array}$	28, 195 99, 635 174, 790 80, 050 33, 675 92, 365 35, 375 157, 820	25, 875 74, 500 157, 460 51, 725 24, 750 65, 400 16, 950 89, 400	5,280 26,152 28,835 28,400 140 23,715 2,860 22,850
Washington County	3, 288	247, 311	114, 187	1, 983	81, 736	9, 572	20, 389	4, 303		8,955	4,870,084			276, 118
Dist. 88, Colsons Dist. 89, Wanmaek Dist. 90, Hodges Dist. 91, Harrison Dist. 92, Joseps Dist. 93, Sone Hill Dist. 94, Davisbore Dist. 95, Cate Dist. 95, Cate Dist. 95, Cate Dist. 95, Cate Dist. 95, Cate Dist. 97, Bandersville Dist. 98, Hebron Dist. 98, Hebron Dist. 98, Bennerste Dist. 196, Clays. Dist. 196, Cate Dist. 196, Cate Dist. 196, Cate Dist. 198, Riddivrille Dist. 193, Riddivrille Dist. 193, Warthen Dist. 1930, Warthen Dist. 1930, Warthen Dist. 1930, Warthen Dist. 1990, Warthen Dist. 1990, Warthen Dist. 1990, Warthen Dist. 1990, Warthen Dist. 1990, Warthen	- 142 - 294 - 294 - 287 - 287 - 287 - 287 - 287 - 187 - 187 - 187 - 187 - 882 - 882 - 262 - 262 - 262 - 262 - 1907 - 190	28, 492 15, 164 8, 637 10, 240 1, 801 7, 404 17, 684 9, 736 7, 198	4, 953 3, 961 1, 505 3, 570 7, 199 12, 995 8, 724 4, 732 5, 877 4, 283 5, 877 4, 784 5, 875 7, 627 7, 627 7, 627 1, 285 5, 595 4, 734 4, 411 11, 775	150 180 258 255 174 40 22 41 65 23 41 84 115 102	900 692 1, 303 104 828 3, 719 1, 162 210	1, 681 2, 382 820 356 279 372 167 80 154 50 279 254	3, 717 2, 090 1, 816 1, 189 232 244 650 1, 189 724 1, 185 724	422 17 1700 1866 705 1,142 133 133 133 133 133 133 133 133 133 13	$\begin{array}{c} 1, 039\\ -3, 733\\ 2, 205\\ -1, 3, 771\\ 3, 727\\ -2, 144\\ -1, 110\\ -3, 727\\ -9, 381\\ -3, 600\\ -3, 8, 400\\ -3, 8, 400\\ -1, 1, 140\\ -2, 283\\ -7, 1, 900\\ 2, 290\\ -2,$	69 84 671 629 702 1,366 1,155 524 0 3440 404 524 3 153 3 153 3 153 3 153 3 153 3 153 3 153 3 153 3 153 3 255 0 3335	158,667 171,325 773,415 302,406 114,522 167,977 303,586 202,138 1173,386 1177,460 112,709 8 111,279 8 131,222 5 295,73 9 232,827 7 148,53	$\begin{array}{c ccccccccccccccccccccccccccccccccccc$	$ \begin{array}{c} 68,770 \\ 19,075 \\ 38,872 \\ 75,185 \\ 197,645 \\ 85,951 \\ 37,335 \\ 67,076 \\ 85,951 \\ 37,335 \\ 67,070 \\ 61,107 \\ 101,376 \\ 31,227 \\ 31,277 \\ 31$	9, 625 44, 789 19, 974 7, 680 12, 124 12, 124 19, 092 23, 632 5, 317 9, 405 5, 7, 610 1, 3, 295 6, 717 1, 12, 421 1, 124 1, 124 1, 125 1, 124 1, 125 1, 125
Wayne County		151,810	34, 481	1, 192	6, 225	8, 223	6, 32	4,48	8 84,00	7 11, 87	L 2,754,42	2 842, 87	8 503, 249	2 133, 539
Dist. 233, Gardi. Dist. 553, Odum. Dist. 1217, Scroven. Dist. 1217, Scroven. Dist. 1218, Mount Fleasan Dist. 1318, Mount Fleasan Dist. 1519, Modray. Dist. 1526, Elten.	- 273 196 - 186 - 185 - 186 - 186	41,697 24,518 25,207 19,192 18,795	3,77 45 5,64	L 210 7 277 7 187 8 94 7 300	1,351 1,204 805 1,644	951 592 7 468 1 210 5 606	719 1,42 1,42 1,28 1,28 2,29 3 24	9 88 8 39 0 1,94 5 50 3 37	5 26, 43 1 6, 12 2 16, 17 4 13, 54 6 9, 44	6 69 8 7,58 0 58 9 2,05 9 52	2 742,76 0 577,55 1 426,90 7 94,90 7 388,22	5 232,71 0 165,15 7 134,86 0 17,70 0 131,30	3 129,74 0 106,02 5 79,32 0 10,39 0 88,57	5 80, 225 0 30, 802 2 25, 335 0 4, 354 5 22, 643
Webster County	- 72	70, 234	\$8, 39	1 420	9, 81	3, 155	8 6,40	0 1,48	5 11, 18	9 5,46	7 1, 022, 65	4 421, 12	3 253, 16	
District 892 District 973 District 1993 District 1993 District 1983		14,618 11,942 15,713	8,52 7,64 7,08		1,78 2,19 1,57	8 441 0 900 1 720	1 84 0 1,76 0 1,57	8 48 5 16 1 11	8 1,27 3 68 5 2,83	4 1,22 4 37 9 1,73	0 195, 91 6 299, 01 1 208, 28	0 105,21 0 141,30 0 67,97	3 39,09 0 98,24 0 46,57	5 20,540 0 32,077 5 21,745
Wheeler County	1, 28	1 102, 561	61, 19	0 63	6, 84	9 2, 49	5 14, 48	2 1,82	8 21, 46	0 3, 62	5 2, 729, 41	7 725, 22	4 490, 02	
Dist. 393, Alauno Dist. 394, McArthur Dist. 1417, Landsberg Dist. 1416, Erich. Dist. 1531, Gienwood Dist. 1531, Gienwood Dist. 1800, Springbill	20 20 21 21 16	4 13,110 5 19,860 8 21,065 7 11,940	10,27 5 8,04 9,27 5 5,94	2 4 10 2 19 6 6	1 46 5 1,18 7 2,17	6 69 1 60 9 12 9 4	2 48 7 6,82 7 5,84 8 54	$ \begin{bmatrix} 3 & 22 \\ 0 & 12 \\ 1 & 22 \\ 1 & 22 \\ 1 & 7 \end{bmatrix} $	80 38 84 1,88 85 2,78 70 4,00	07 1,07 58 41 17 11	6 568, 41 6 472, 53 0 657, 2	10 235, 10 32 92, 69 75 110, 10 75 83, 04	0 129, 20 08 71, 84 50 86, 81 15 67, 41	0 28,410 15 21,00 15 25,60 13 11,65
White County		1 84,921	5 17,05	8 51	1 7,64	5 5,49	9 7, 38	8 2, 94	18 39, 9	9 8, 23	1, 457, 0	53 468, 6	37 341, 25	
Dist. 423, Mosay Creek Dist. 437, Nacoschee Dist. 538, Teenstee Dist. 524, Town Creek Dist. 524, Town Creek Dist. 524, Town Creek Dist. 535, Shoal Creek Dist. 1439, Shoa Ridga Dist. 1437, Chattabooche		2 10,10 5 4,20 6 10,83 8 8,20	1,4 91 1,44 4 7 7 2,3 6 1,9 4	0 3 1 0 8 7 18 7 18 7 18 1 18 1 18 1	1 60 9 51 8 1,49 9 93 9 93 10 61 22 9 71	0 23 8 40 9 1, 39 97 1, 45 5 34 87 15 15 34 15 34 15 34 15 34 15 34	12 65 13 85 16 90 13 41 15 1, 34 14 1, 01 12 9 16 5	18 1 10 1 17 9 17 2 19 1 10 1 10 1	58 6, 22 53 6, 7' 52 1, 5 00 4, 2 53 5, 8 09 4, 0 89 4, 1 41 3, 7 94 2, 2 39 1, 1	78 2 43 5 81 4 63 2 12 5 28 2	50 385, 4: 19 213, 1: 35 84, 9 40 154, 8 24 80, 4 37 167, 7 63 119, 4 38 41, 5 03 153, 3 76 56, 1	00 65,9 65 16,4 80 76,1 35 43,7 40 12,0 60 46,1	05 49,00 50 23,9 25 55,7 95 11,4 00 62,0 37 29,3 95 7,0 80 32,6	33 8,36 75 6,14 50 21,53 10 1,64 50 4,04 35 1,65 65 3,31

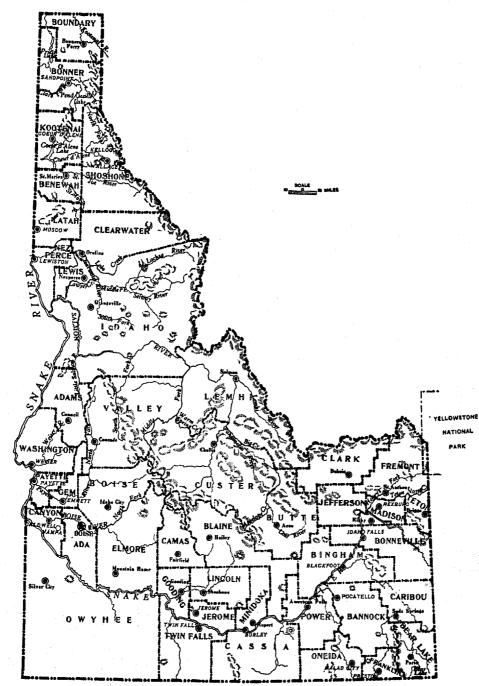
1.1 а

NUMBER OF FARMS, FARM ACREAGE, AND SPECIFIED FARM VALUES, BY COUNTIES AND MINOR CIVIL DIVISIONS: 1930—Continued

	1	1												
	Num-	ALL L	AND IN FA	RMS, AP	RIL 1, 193	0, CLA881	FIED ACC	ORDING !	TO USE IN	1929	SPECIFIE	D FARM VAL	LUES, APRIL	1, 1980
COUNTY AND MINOR CIVIL DIVISION	ber of farms April 1, 1930	All land in farms	Crops har- vested	Crop land Crop failure	I Idle or fallow	Plow- able	Wood-	All other	Wood- land not used for pasture	All other land in farms	Farm land and buildings	All farm buildings	Farmers' dwellings	Farm imple- ments and ma- chinery
		(acres)	(acres)	(acres)	(acres)	(acres)	(acres)	(acres)	_(acres)	(acres)	(dollars)	(dollars)	(dollars)	(dollars)
Whitfield County	1, 811	151, 279	\$9, 840	1, 256	26, 912	6, 987	11, 146	5, 523	50, 675	9, 440	3, 694, 910	1, 263, 400	855, 150	292, 994
Dist. 627, Tilton Dist. 628, Varnell Dist. 620, Lower Tenth Dist. 631, Ninth Dist. 863, Trickum Dist. 872, Dalton Dist. 1049, Tunnel Hill Dist. 1233, Mill Creek Dist. 1233, Mill Creek Dist. 1298, Carbondale Dist. 1208, Carbondale Dist. 1305, Fincher Dist. 1433, Rocky Face	104	8,930 13,324 9,886 13,927 13,160 26,089 6,340 7,668 12,843 10,129 11,891 9,176 7,926	$\begin{smallmatrix} 2,273\\3,806\\2,620\\3,672\\3,204\\7,734\\1,678\\1,200\\3,475\\1,972\\3,180\\2,565\\1,961\\\end{smallmatrix}$	147 166 210 283 32 88 51 25 196 58	2, 329 2, 283 2, 314 1, 993 2, 913 4, 132 986 1, 128 2, 073 1, 805 1, 854 1, 272 1, 830	324 354 203 276 955 1,010 381 525 795 456 809 245 654	589 1, 565 1, 255 978 427 2, 188 510 292 906 670 465 559 741	461 778 418 939 35 1, 182 288 78 126 128 272 593 225	1,997 3,844 2,860 4,787 5,206 6,579 2,251 4,028 4,028 4,797 4,190 4,761 3,090 2,257	810 694 186 1, 116 210 2, 981 214 321 620 883 549 656 200	172, 300 359, 680 206, 750 238, 115 254, 475 1, 046, 025 177, 620 100, 580 375, 765 192, 880 162, 700 213, 895	50, 475 137, 160 79, 775 82, 225 82, 000 384, 460 61, 925 31, 055 108, 000 45, 100 74, 700 74, 700 76, 555	25, 945 90, 690 53, 025 53, 025 57, 175 283, 450 20, 145 76, 660 29, 315 40, 510 37, 740 47, 920	13, 765 33, 080 11, 550 21, 260 16, 620 82, 175 22, 460 11, 978 10, 828 10, 939 16, 278 12, 274 19, 787
Wilcox County	1, 861	162, 857	. 82, 734	821	14, 479	3, 722	24, 941	8, 172	27, 289	ō, 699	3, 915, 491	1, 071, 450	784, 564	203, 255
Dist. 433, Forest Glen Dist. 1103, Seville Dist. 1138, Abbeville Dist. 1177, Ryles Mill Dist. 1424, Rochelle Dist. 1424, Rochelle Dist. 1646, Davis Mill Dist. 1646, Davis Mill Dist. 1630, Pineview Dist. 1630, Pineview Dist. 1630, Pineview Dist. 1630, Pineview Dist. 1678, Pope City Dist. 1768, Pope City Dist, 1782, Double Run	90 168 308 84 105 313 80 85 189 62 131 110 136	7, 532 13, 435 20, 737 12, 845 12, 599 22, 760 7, 833 7, 949 13, 170 6, 325 10, 375 10, 852 10, 445	$\begin{array}{c} 4,004\\ 7,471\\ 12,092\\ 4,352\\ 5,289\\ 12,194\\ 4,153\\ 4,409\\ 7,869\\ 3,210\\ 6,635\\ 5,330\\ 5,726\end{array}$	22 111 89 165 85 72 146 15 20 5 91	397 656 3,351 2,138 2,452 633 466 1,017 586 163 785 1,064	198 174 311 582 1, 337 127 52 144 564 92 35 106	1, 103 2, 358 3, 032 1, 871 2, 170 4, 909 4, 765 2, 440 1, 127 2, 418 779 813	93 1,442 228 184 514 288 64 15 29 78 137	1, 916 1, 860 5, 974 4, 008 1, 136 801 1, 588 484 1, 961 631 870 3, 459 2, 001	90 799 561 615 935 468 397 98 523 177 148 381 507	162, 512 384, 995 586, 350 187, 950 187, 950 248, 975 697, 983 119, 010 153, 315 478, 800 148, 815 268, 886 235, 300 242, 600	51,080 92,600 158,435 44,615 85,485 200,395 51,620 98,600 48,550 82,820 67,750 61,905	27, 640 66, 300 119, 900 25, 460 36, 51, 000 148, 746 21, 260 36, 590 65, 700 24, 525 54, 610 49, 708 40, 725	8,070 26,446 25,251 10,928 10,987 24,926 5,115 12,045 30,248 8,870 12,859 17,226 10,284
Wilkes County		176, 165	63, 031	1, 422	19, 106	9, 241	27, 177	9, 569	35, 8 54	10, 765	8, 825, 817	1, 371, 856	993, 731	178, 978
Dist, 104, Town Dist, 105, Newtown Dist, 106, Derbyshire Dist, 107, Mallorys Dist, 108, Donegal Dist, 108, Tyrone Dist, 174, Mackasookee Dist, 174, Mackasookee Dist, 176, Upton Dist, 177, Bussey Dist, 177, Bussey Dist, 178, Jenkins Dist, 178, Jenkins Dist, 180, Goose Nest Dist, 181, Broad River	$141 \\ 150 \\ 185 \\ 146 \\ 121 \\ 136 \\ 194 \\ 72 \\ 184 \\ 186 \\ 163 \\ 202 \\ 137 \\ 193 \\ 164 \\ 164$	7,951 11,064 17,555 8,867 9,152 13,532 14,296 9,972 14,858 10,748 10,748 10,748 15,390 12,455 7,906 13,065 9,354	3,232 4,503 5,971 8,822 3,962 4,008 4,719 2,889 4,477 3,704 3,921 4,371 4,202 4,711 4,202 4,711 4,19	96 5 10 173 10 186 5 108 242 100 248 44 10 132 53	$\begin{array}{c} 1, 163\\ 1, 420\\ 1, 712\\ 405\\ 628\\ 1, 813\\ 1, 350\\ 1, 212\\ 1, 797\\ 1, 211\\ 2, 357\\ 2, 462\\ 2, 450\\ 390\end{array}$	178 20 1, 222 1, 346 130 673 463 382 344 344 342 342 342 401 14 1, 590	1, 057 2, 072 2, 797 748 1, 724 2, 943 3, 483 3, 483 3, 392 3, 191 2, 308 2, 805 286 1, 872 412	831 478 226 384 606 976 910 345 443 870 1,069 944 872 466 149	629 1, 385 5, 289 1, 313 1, 780 2, 526 2, 489 2, 526 2, 489 2, 887 4, 473 4, 473 4, 908 5, 912 939 9, 39 1, 279 2, 711 1, 384	765 1,231 328 676 312 407 877 1,263 476 698 609 1,033 334 709 957	397, 060 206, 675 290, 287 201, 915 179, 548 152, 350 234, 300 160, 616 190, 149 150, 927 201, 601 329, 231 238, 820 229, 840 162, 390	187,088 102,655 115,066 69,160 79,605 55,280 88,795 60,485 60,485 60,485 70,475 136,165 104,325 80,210 64,895	146, 280 71, 790 85, 709 53, 710 61, 235 86, 795 58, 595 51, 595 51, 595 51, 595 44, 495 48, 824 102, 550 67, 025 61, 579 50, 550	15, 770 6, 619 21, 410 7, 728 9, 166 12, 618 14, 643 8, 970 11, 703 11, 221 14, 744 9, 803 9, 338 14, 495 10, 745
Wilkinson County	1, 808	171, 195	44, 791	1, 320	23, 348	12, 750	27, 107	6, 230	42, 809	12, 840	1, 896, 125	594, 946	489, 335	107, 102
Dist. 327, Irwinton Dist. 328, Bloodworth Dist. 320, Passmore Dist. 330, Lords Dist. 331, Ramah Dist. 332, Griffin Dist. 332, High Hill Dist. 352, High Hill Dist. 353, Turkoy Creek Dist. 1245, Bethel Dist. 1265, Ivey	168 310 78 158 126 108 101 116 45 98	19, 556 30, 702 13, 787 22, 354 15, 777 14, 142 21, 525 15, 854 6, 495 11, 003	6,079 8,615 2,542 5,366 4,540 3,899 8,316 5,030 1,775 3,629	175 18 70 290 67 102 335 104 29 130	2,698 5,725 1,282 1,488 2,341 1,583 3,078 2,411 956 1,786	2, 037 2, 296 435 1, 104 771 2, 061 2, 186 1, 343 349 168	2, 762 3, 199 3, 381 6, 686 1, 758 1, 290 2, 972 2, 873 952 1, 234	249 646 133 306 511 729 2,754 689 123 30	4, 854 9, 820 4, 705 5, 952 5, 631 885 2, 832 2, 492 1, 945 8, 693	702 383 1, 239 1, 102 158 3, 593 4, 052 912 366 833	234, 233 272, 659 137, 857 150, 320 198, 665 145, 990 245, 426 255, 505 65, 625 189, 845	75, 895 82, 395 36, 195 43, 441 76, 960 42, 600 42, 290 93, 400 22, 885 75, 885	61, 790 58, 535 26, 075 33, 800 59, 065 27, 975 27, 385 63, 735 16, 875 64, 100	6, 592 22, 363 6, 290 9, 130 17, 302 7, 181 5, 816 18, 506 4, 657 9, 265
Worth County	2, 978	211, 883	127, 600	511	10, 199	3, 731	85, 766	4, 091	18, 937	11,048	6, 609, 427	1, 820, 855	1, 225, 615	380, 152
District 512 District 512 District 1044 District 1121 District 1121 District 1124 District 1124 District 1248 District 1676 District 1690 District 1691 District 1694 District 1602 District 1724 District 1724 District 1724 District 1806	$\begin{array}{c} 124\\ 210\\ 242\\ 158\\ 247\\ 238\\ 198\\ 209\\ 113\\ 389\\ 246\\ 128\\ 153\\ 186\\ 57\\ 82\\ \end{array}$	$\begin{array}{c} 11,542\\ 12,748\\ 18,722\\ 19,114\\ 20,869\\ 15,490\\ 9,797\\ 8,948\\ 17,507\\ 11,534\\ 9,344\\ 11,506\\ 16,146\\ 4,886\\ 6,372\\ \end{array}$	$\begin{array}{c} 6,852\\ 9,168\\ 9,709\\ 7,290\\ 9,668\\ 10,704\\ 7,633\\ 7,169\\ 4,803\\ 15,199\\ 10,762\\ 6,074\\ 6,712\\ 10,716\\ 2,191\\ 2,990 \end{array}$	7 65 45 102 57 29 23 8 24 7 7 92 89 13	442 437 1, 201 8351 835 1, 304 1, 678 214 706 131 10 388 300 467 308 1, 367	646 183 143 251 135 206 248 484 488 221 38 221 38 76 498 401 136 27	642 2, 597 1, 956 7, 165 3, 340 3, 308 2, 757 1, 020 3, 074 1, 632 932 932 1, 732 2, 622 879 1, 389	569 31 1, 139 2249 226 157 259 37 80 5 5 107 447 598 60	2,070 196 56 3,005 5,665 1,206 1,489 494 162 54 80 1,381 357 954 718 450	821 129 4,393 280 475 1,287 1,499 134 60 77 286 1,428 349 81 149	215, 160 637, 347 381, 175 674, 430 681, 260 481, 370 405, 045 308, 550 270, 533 738, 995 464, 245 155, 300 344, 860 584, 750 174, 290 192, 125	52,075 185,210 169,125 132,350 123,050 129,050 101,125 89,820 81,385 165,740 92,510 10,810 81,385 165,740 92,510 110,810 109,705 51,575 63,225	87, 275 115, 870 119, 500 138, 500 85, 075 85, 075 85, 075 85, 995 62, 275 95, 145 47, 850 47, 850 47, 855 87, 445 115, 435 115, 435 46, 325	14, 500 28, 394 21, 735 23, 296 29, 300 24, 354 24, 730 10, 101 48, 840 25, 496 10, 925 20, 782 66, 872 66, 67, 175 6, 005







NUMBER OF FARMS, FARM ACREAGE, AND SPECIFIED FARM VALUES, BY COUNTIES AND MINOR CIVIL DIVISIONS: 1930

			LAND IN PA					ORDING TO	UBE IN 1	929	SPECIPI	ED FARM VA	LUES, APRIL	L 1, 1930
COUNTY AND MINOR CIVIL DIVISION	Num ber of farms April	All land	C	top lan	a	1	Pasture 1	and	Wood- land	All	Farm land	i An Bru	Farmers'	Farm imple-
	1. 1890	is: farms	Crops har- vested	Crop failure		Plow- able	Wood- land	All other	not used for pasture	land in farms	(dollars)	buildings (dollars)	dwellings	ments and ma- chinery
Annu an anna anna an anna		(80788)	(weres)	(acres)	(ucres)	(acres)	(астев)	(acres)	(астев)	(acres)		1	(dollars)	(dollars)
THE STATE	and the second	9, 346, 905	8, 150, 007	86, 951	836, 217	879, 451	786, 456	8, 275, 894	123, 452	758, 890	417, 249, 572	76, 993, 895		39, 748, 803
Ada County		177, 470	81, 698	1, 942	7, 785	19, 498	2,781	44,681	886	18,849	18, 817, 076	4, 544, 084	2,943,907	1, 365, 090
P166. 1	15	18	161 14 25			1				4 47	7,020 4,020	2,500	2,000 200	18,500
Pres. 8. descent and an and a second	5	9, 640 5	3,286		********					101 5	277,005	24,000	5, 250	4,750
Pres. 9 Pres. 14	7 10	473 128	351 100			20				53 8	59,005 18,040	15,500 7,000	9,700 5,000	5, 300
Pres. 14. Pres. 18. Soldiers Kome. Frec. 18. Intermountain	20% 19	8,717 2,865	1,212	123	245 56	490 73	114	1, 429 2, 100	11	104 6	776, 334 188, 906	286, 681 45, 321	210, 488 26, 373	40, 788 8, 183
Prec. 20, South Boise Barber precinct	77 Dfi	2,920 7,201	930 875	10	64 115	887 401	155 63	220 5, 574	12 96	652 67	609, 820 243, 240	138, 625 50, 700	96, 671 30, 350	34,862 10,330
Dry Creek precinct Fair Ground precinct Five Mile precinct	32 98	11,941 3,371 7,976	2, 225 1, 423	329 5	265 161	358 1,050	129 125	7, 510 265	120 15	1,005 328	305, 795 1, 112, 663	37,050 208,217	21,075 189,340	15, 980 63, 561
Five Mile precinct	126 85	1,886	6, 033 1, 039	43	378 40	1,970	9	84 14	6	544 132	1,048,825 758,800	261, 125 208, 350	158,060 152,120	101, 085 35, 275
Green Meadow precinct	24 198	6, 362 10, 466	8, 725 8, 253	115 112	395 975	318 1, 905	710		19	1,809 1,301	320, 405 1, 524, 941	73, 500 472, 450	41, 425 304, 750	27, 520 105, 018
Kum precinct	89 259	6, 801 20, 781	2, 655 13, 194	90 73	225 964	832 3,185	2	1, 244 123	1	955 8,289	606, 405 2, 158, 420	120, 590 403, 965	81, 250 253, 105	60,045 187,233
Melba precinct Meridian precinct	31 226	8,054 13,111	1,639 7,964	15	266 433	182 549	219	67 2, 987	46	894 907	210.670	48, 250 437, 525	31, 400 276, 585	85, 732 148, 914
Mora precinet Orchard precingt	46 22	4, 347 10, 195	2,001 1,865	239	542 1,071	449 434		844 5, 799	3	941 787	1, 759, 434 254, 345 125, 180	49,225 17,625	34, 250	25,770
Five Mile precinct Franklin precinct Grand View precinct Green Meadow precinct Hilkade precinct Metha precinct Mora precinct Mora precinct Ton Mile precinct Union precinct Union precinct	44 264	8, 896 18, 448	2, 277 9, 355	24 87 7	272 748	64 588	785	480 4,290	870	779	284,060 2,046,235	48,050 431,005	7,650	16,215 29,235
Ustick presinct	244 173	8, 725 16, 264	8, 329 7, 111		495	2, 222 2, 669	40 375	5, 205		547	1, 822, 580	565, 130	266, 165 407, 225	145,400 189,820
Whitney precinct. All other miner civil divs. (16).	- 62 7	1, 841 496	1,028	45 9	69 69	545		<i>b</i> , 205 16	102 85	856 89	1, 619, 613 560, 300	280, 750 147, 550	178, 675 103, 700	138, 614 21, 825
		100	256		ð	60				175	61, 015	17,000	8, 500	35
Adams County		218, 896	82, 504	509	4, 684	7, 918	51, 909	107, 517	827	7, 903	4, 256, 823	788, 684	\$78, 040	884, 172
Bear precinst. Council prediset. Fraitvale precinst. Goodrich precinst. Indian Valley precinct. Mess precinct.	120	7,717 51,292	1,035 7,285	107	20 54	120 1, 558	1,318 14,172	5,060 25,381	370	164 2,370	90, 940 1, 303, 679	9,950 216,575	3,600 106,075	8,100 87,298
Goodrich precinct	26 15	11, 459 8, 431	1,734 1,128 7,161		142	340 599	997 394	25, 381 7, 536 5, 747	30	740 588	210,090 95,650	45,250 15,900	26, 000 9, 250	17,745
Mesa procinct	85 73	29, 797 14, 990	3, 446	874 23	\$,797 195	888 1, 408	971 420	25, 782 7, 305		824 2, 183	613, 225 887, 746	112, 821 139, 479	59, 950	6, 350 63, 405
New Meadows precinct. Wildhorse precinct. All other minor sivil divs. (2) 1.	90 12	75, 352 8, 427 1, 361	10, 086 435	55	807 100	3, 037 50	33, 355 33	27, 852 2, 530	427	763	986, 455	178,059	66, 250 95, 790	129, 889 66, 660
All other minor civil dive. (2) ¹ .	19	1, 961	204		4	8	309	824		12	53, 550 15, 488	12,075 3,525	8,650 2,475	8, 875 850
Bannock County		125, 664	159,025	4, 267	78, 467	91, 954	18, 299	194, 375	1, 343	57, 934	16, 889, 714	2, 794, 955	1, 744, 582	1, 752, 763
Prec 1, Pocatello	81 148	8,491 8,094	2,097 4, <i>56</i> 7	33	1, 207	290 178	46	4, 721 2, 651	12	130 592	525, 350 1, 208, 370	83,650 213,632	49, 200 127, 232 27, 000	43, 875
Pres. 14, Types	22 206	4,881 12,840	100 9, 085	80 75	709	511 103	1, 220	2,760	1	203 1,907	240, 900 1, 623, 515	37, 575 253, 990	27,000	78,072 5,490
Pres. 18, McCammon Pres. 17, Robin	101 123	81, 111 23, 175	5, 872 6, 711	107 84	2, 998 3, 047	2,522 2,016	1, 596 637	15, 651 9, 560	67	2,298	620, 560	84,220	140, 515 56, 725	176, 350 67, 210
Pran. 18. A rima	62 S	14, 982 28, 997	5, 573 8, 829	26 465	5,020 7,149	483 1, 189	80	1 000)		2,884	858,650 371,385	175, 235 69, 700	115, 790 45, 125	69, 755 46, 075
Pret. 12, Downsy Pret. 20, Lava Hot Springs	191 190	61. 150	20, 788 6, 235	627 91	15, 281 1, 657	901 821	115 7,280	9, 874		7,898 14,064	759, 205 1, 891, 795	164,050 266,860	118, 525 185, 585	70, 665 246, 987
Pros 21, SWEE LEES	43 45	35, 355 22, 397 15, 542	5, 714 4, 658	51	8, 274	261	1,200	19, 526 10, 480	259	2,486 1,377	790, 120 452, 100	123, 185 68, 200	76, 540 40, 610	65, 450 52, 360
Pres. 24, Land Pres. 24, Bangroft	34 1	11, 243 25, 886	4, 292 10, 226	28 17	2, 706 2, 184	803 283 876	880 102	5,950 3,576		1,127 839	529, 350 348, 060	83, 800 70, 590	51, 100 i	46, 060 60, 696
Pres. 25, Contral Pres. 26, Turner	45 52 41	14, 931 13, 691	8, 177 8, 077	63	6, 527 6, 040	444 .	428	5, 696 790		2,033 1,417	563, 255 671, 490	84,400 121,250	42, 725 49, 240 70, 150	106,457
Pres. 27, Grace	128 35	31, 176 14, 800	13, 324	101 847	1,730	989 2,420	884 457	2,422	457	2, 531 5, 520	377, 060 1, 310, 220	33, 975 226, 760	24,035	23, 985 125, 650 54, 715
Pret. 26, Clearing Pret. 28, Clearing Pret. 28, Clearing Pret. 28, Clearing Pret. 28, Livis. Pret. 38, Hawking Pret. 38, Hawking	17 22 14	13,400	4, 287 4, 020	405 50	1, 381 2, 188 1, 053	1,207	630 1, 740	6, 685	5	1,140	517, 940	117, 565	144, 505 84, 150	54,715
	14	8,690 11,693	1, 983 8, 588	270 210	1.692	220 180	******	2,886 5,123		2,548 840	283, 455 88, 100	39,000 15,863	23, 100 9, 580	48,005 12,353
Tet. 32, Thatshet	42 39	149, 733 21, 774	5, 480 5, 751	133	2, 180 2, 724	582 1, 287	665	9,071 10,743	20	1,569	209, 450 592, 320	54, 450 114, 025	27,650 68,100 35,700	27,050 64,225
Pret. 84, Lago. Pret. 85, Chesterfield. All other miner civil dive. (10).	45 56	20, 891 20, 642	4, 950 7, 881	218 226	1,656 1,836	1, 610 1, 477	879 505	10, 634 17, 048	25	1,186 889	382, 360 641, 960	78, 250 114, 800	35, 700 74, 950	88, 490 59, 850
	4	24, 839	15		********	194	******	24, 613		419 8	492, 780 489, 964	87, 430 17, 500	50, 250 6, 500	64, 665 1, 708
Bear Lake County	<u>915</u>	284, 669	89, 788	852	18, 908	18, 184	3, 4B1	142, 740	857	17,716	6, 380, 304	1, 213, 535	808, 235	588, 877
eenington precinct	65 20 64	24, 229 7, 895 14, 286	7,692 1,978 4,969	9 10	2, 493 423	863 466	81 50	11, 236 4, 710	244	1,611	529, 275	64, 915	42, 275	40, 570
lingie precinct	61	14, 235 29, 013 9, 258	8, 162	10 60	497	342 3,250	40 1, 292	4, 891	******	258 3,637	145,064 360,352	31, 020 63, 430	20, 900 48, 480	11, 810 30, 660
light Mile precinct	85 15	9, 238 15, 249 3, 618	4, 111 4, 182	74	642 577	41 1,540		3,898		568 292	613.044	118,050	76, 800 21, 200	56, 784 9, 420
eneva precingt	36 44	20, 203	1, 370	7	162 291	28 811	240 15	8, 098 - 1, 718 -		142 313	243, 955 187, 420 144, 144	28, 750 22, 220 40, 645	13, 450 32, 925	19, 175 18, 750
anerk precinct	61 200	11, 567 4, 251	4. (78	15	1, 106	613	83 757	19 459	108	1.850	841.643	66, 575	48, 130	11, 810 30, 660 56, 784 9, 420 19, 175 18, 750 36, 694 37, 985 24, 675 70, 199
CREATE THE PROPERTY AND A CONTRACT	41	11, 492	1, 571 2, 945	87	662 715		******	1,498	5	723	439, 135 174, 050	108,575	69, 905 28, 400	24, 675
found precinct	218	15. 366 1	4 19:279	1.6		1901	*******	7,235		199	004 0		20, 100	20 100
derty preciset.		16, 209 11, 792 21, 129	4, 337 4, 318 8, 214	15 23 174	815 755 1,039	487 -	******	0 000	•••••	183 455 162	295, 071 345, 100 264, 890	38, 120 81, 850 57, 030 59, 120	56, 150 32, 500 41, 550	30, 129 27, 780 27, 155

NUMBER OF FARMS, FARM ACREAGE, AND SPECIFIED FARM VALUES, BY COUNTIES AND MINOR CIVIL DIVISIONS: 1930-Continued

		1									If			
		ALL	LAND IN FA	.RMS, AF	EIL 1, 193	0, CLASS	FIED ACC	ORDING TO	USE IN 1	929	SPECIFIE	D FARM VAL	LUES, APRIL	1, 1930
COUNTY AND MINOR CIVIL DIVISION	Num- ber of farms April 1, 1930	All land in farms	Crops	brop lan			Pasture 1	1	Wood- land not	All other land in	Farm land	All farm buildings	Farmers' dwellings	Farm imple- ments
	1930	(acres)	har- vested (acres)	Crop failure (acres)	Idle or fallow (acres)	Plow- able (acres)	Wood- land (acres)	All other (acres)	used for pasture (acres)	farms (acres)	buildings (dollars)	(dollars)	(dollars)	and ma- chinery (dollars)
Bear Lake County-														
Continued. Pegram precinct Raymond precinct St. Charles precinct Sharon precinct Wardboro precinct West Montpeller precinct	47 91 27 25	20, 906 23, 924 21, 080 4, 692 10, 260 4, 231	5, 584 8, 492 4, 723 1, 869 3, 751 1, 477	25 20 17 21	1, 453 1, 044 691 526 1, 097 105	880 248 1, 302 123 186 342	91 100 622	11,46611,44213,1951,9104,2262,042		1, 523 2, 673 1, 058 164 361 244	323, 061 410, 452 472, 508 140, 700 257, 276 149, 015	47, 330 72, 600 119, 650 35, 085 54, 195 21, 700	20, 600 49, 220 84, 750 18, 100 30, 250 14, 400	33, 720 40, 785 58, 115 17, 000 23, 205 4, 000
Benewah County	534	125, 764	39, 699	600	10, 196	2, 907	58, 175	3, 932	8, 851	3,604	5, 109, 645	837, 905	403, 160	400, 988
Alder precinct Andrew Springs precinct	34	2,380 11,192	148 6, 393	120	21 1, 943	176 152	1, 512 1, 518	608	512	11 458	30, 750 687, 700 59, 900	11, 975 46, 950 9, 000	2, 925 26, 300	8,785 53,110
Benewah precinct	11 7 49	2,000 1,343 4,149	207 94 867	10	6 13		1, 749 324 2, 987	79	912 9	38 98	19,450	6 275	5, 980 3, 800 51, 990	1, 345 2, 085 17, 105 17, 400
Emida precinct	28 23 32	3, 452 10, 193 14, 423	1, 028 1, 233 7, 877	11 12 140	110 77 2, 714	22 325 49	1, 992 8, 412 2, 383	90 10 255	194 45	5 79 1,005	126, 950 222, 100 752, 080 969, 200	82, 500 30, 880 35, 190 59, 300	15, 255 19, 500 25, 650	14.530
Lovell precinct. Plummer precinct.	52 74	19,074 13,333	9, 183 2, 486	115 7	2, 494 546	190 298	5, 598 9, 018	656 126	823 380	515 472	969, 200 368, 640	60, 475 89, 975 24, 375	$\begin{array}{c} 15,255\\ 19,500\\ 25,650\\ 23,035\\ 55,325\\ 10,725\\ 89,250\\ 16,525\\ 19,325\\ 27,625\\ 0,000\end{array}$	58, 928 54, 124 33, 243
St. Maries precinct	15 67 26	5, 581 6, 121 6, 085	684 1, 528 972	45 103 5	87 326 47	233 246 111	2, 705 3, 281 2, 899	542 141 341	1,130 304 1,521	155 192 189	368, 640 129, 500 342, 950 118, 200 114, 300	127, 250 25, 150	89, 250 16, 525	9,775 29,605 9,923
Santa precinct Tensed precinct Treffry precinct	26 52 24	4,318 16,511 5,609	697 5, 877 425	5 27	91 1,710 11	28 788 180	2,571 6,480 2,746	148 647 289	659 732 1, 930	109 277 1	114, 300 918, 500 64, 500	29, 165 178, 145 21, 300	19, 325 27, 625 9, 900	13, 400 58, 580 19, 050
Bingham County		269, 288	127, 488	3, 592	8, 612	14, 112	5, 905	72, 062	1, 376	38, 141	21, 633, 397	4, 046, 520	2, 614, 825	2,070,284
Aberdeen precinct Basalt precinct	241 146	27, 364 11, 364	17, 740 7, 785	1,065 60	791 217	396 556	101	1, 771 268	5	5, 596 2, 377	2, 895, 585 1, 360, 540	418, 800 319, 235	262, 550 196, 130	296, 155 138, 214
Blackfoot precinct 1 Blackfoot precinct 2 Blackfoot precinct 3	77 70 45	11,086 8,352 1,915	4,438 2,902 1,383	15 3 25	50 211 34	837 35 231	1	4, 310 4, 956 54	2	1,435 243 188	1, 013, 250 595, 200 397, 400	232, 825 95, 580 127, 665	190, 130 154, 750 70, 750 83, 700 60, 705 24, 365 64, 925 162, 240 204, 740 204, 740 29, 700	55, 920 47, 960 24, 020
Blackfoot precinct 2 Blackfoot precinct 2 Blackfoot precinct 3 Blackfoot precinct 4 Fort Hall precinct Gibson precinct	47 67 124	2,466 3,769 7,083	1, 746 1, 779	9 12 50	142 805 1, 255	90 173	1	230 390 182	40	248 570 636	393, 625 269, 500 748, 680	88, 625 35, 325 79, 625	60, 705 24, 365 64, 925	30, 835 30, 245 69, 760
Goshen precinct	124 124 151	26, 770 10, 347	4, 955 8, 962 6, 076	384 68	733	5 2, 238 150	34 580	10, 578 2, 131	475	3, 316 1, 224	1, 353, 595 1, 152, 965	251, 620 309, 700	162, 240 204, 740	147.085
Jameston precinct	72 35 93	5, 291 3, 651 13, 227	3, 736 2, 277 4, 583	49 57 186	85 8 91	303 293 2, 583	24	171 479 4,614		947 513 1, 170	700, 600 297, 500 715, 905	113, 950 44, 150 163, 900		100, 562 71, 400 25, 200 72, 100
Rich precinct Riverside precinct	81 88	12,021	5, 311 3, 779	324 35	20 18	372	400 1, 777	1, 130 462		4, 464 878	710, 660 639, 075	107, 880 173, 515	110, 850 66, 935 112, 600	87, 310 44, 185
Rose precinct	70 72 157	7, 045 11, 304 10, 187	3, 163 4, 377 8, 449	35 15	342 47 172	343 24 97	2,434 209 1	5, 103 537	155	401 1, 544 916	555, 600 831, 805 1, 639, 900	86, 165 178, 305 319, 490	57, 900 101, 100 202, 175 81, 300	65, 443 91, 775 146, 672
Gibson précinct	64 88 173	10, 893 12, 333 15, 293	5, 759 5, 799	103 610 273	248 189 271	678 482 1, 335	80 12	2,066 2,671 360	26 668	1, 933 1, 914 3, 527	922, 467 1, 034, 395 1, 326, 815	133, 880 167, 310 258, 775	81, 300 106, 745 175, 365	80, 100 116, 941 153, 977
Willow Creek precinct	33	11, 428 27, 105	9, 515 6, 697 1, 180	105 130	52 670	1, 056 1, 780	199 50	2, 323 22, 690	5	991 605	1, 049, 350 254, 465	258, 775 175, 100 24, 175	101, 625 14, 175 89, 850	84, 050 14, 150
Woodville precinct	88 382	12, 080 158, 952	5, 097	14 3, 558	43 8, 152	5	2 4, 337	4, 414 94, 201		2, 505 8, 080	774, 520 3, 809, 632	142, 925 755, 655	89, 850 421, 810	76, 240 344, 065
Austin precinct Bellevue precinct	20	4,740	1.327	906	229	981		987		310	155, 600	32, 850 119, 450	16, 025 54, 800	
Carey precinct	39 113 11	6, 021 23, 052 10, 600	2,078 7,726 528	76 1, 195 285	164 1, 327 270	858 1, 441 290	1,095 523 200	1,094 7,686 8,619	44 8	612 3, 146 408	616, 976 966, 401 84, 860 461, 455	941 075	149, 175 10, 000	97, 559 11, 700
Gannett precinct	45 19 33	21,674 8,788 11,837	6,052 1,507 1,151	94 155 180	1, 673 510 24	2, 154 297 2, 203	148 19	11, 273 6, 089 7, 468	34	428 91 758	131,780 172,600	15, 300 83, 425 19, 000 26, 925 59, 600	50, 960 9, 500 16, 675	53, 206 10, 685 9, 760
Halley precinct 1. Halley precinct 2. Ketchum precinct	33 26 17	7,545	1, 756 980 1, 533	180 72 91	514 70	1, 221 498	1, 346 147	2,462 8,550	42	-132 143	225, 280 116, 981	59, 600 19, 400 38, 600	32, 450 8, 450 25, 800 16, 225 27, 150	17, 290 25, 915 97, 559 11, 700 53, 206 10, 685 9, 760 18, 590 8, 500 36, 020 19, 485 25, 475
Muldoon precinct	8 21 22	28, 710 10, 639 10, 347	1, 533 2, 375 2, 144 1, 226	100 309 95	328 207	$260 \\ 271 \\ 1,323$	2 857	26, 754 7, 180 5, 163		63 174 520	304, 380 211, 000 321, 344	38, 600 38, 100 53, 100	25, 800 16, 225 27, 150	36, 020 19, 465 25, 675
Yale precinct	8	4, 520			836	278		885		1, 295	40, 975	7, 930	4, 100	25, 675 9, 700
Boise County Banks precinct	214 5	94, 518	19, 452 84	489	1, 343	1, 617	12, 986 198	62, 030 1, 483	1,951	1, 650 13	1, 265, 294 15, 690 100, 920	382, 255 2, 550	194, 530	172, 156
Brownlee precinct Garden Valley precinct Holcomb precinct	30 54	11, 590 12, 713 2, 877 50, 044	2, 912 3, 559 374	31 165 20	533 391 75	551 224 37	233 5, 522 1, 949	1,483 6,948 1,609 373	279 466 3	103	395, 415	2, 550 27, 740 123, 100 6, 725	16, 330 69, 675 3, 975	12, 265 60, 483
Horseshoe Bend precinct		50,044 1,403 1,057	3, 800 197	226	189 55	351 265	1,970 241	42, 159 582	1, 083 40	46 266 23 52 215	504, 803 24, 398 47, 000	117, 390 12, 650	70, 250 9, 425	60, 483 4, 395
Moore Creek precinct Pioneerville precinct All other minor civil divs. (3) I.	9 23 5	1,057 10,190 720	258 970 176	30	59 18	13	747 1, 874 242	6, 969 150	 60 20	52 215 114	47,000 90,268 9,800	13, 550 21, 450 4, 300	7, 335 11, 940 2, 550	16, 670
All other minor civil divs. (3) 1.	- Ă	1, 965	122	17	18		10	1, 757		41	25, 700	4, 300 2, 800	2, 550 1, 800	1, 100 3, 000
Bonner County		155,782	27,093	1,860	5, 149	4, 641	84, 125	8,441	16, 273	8, 200	5, 155, 347	1, 525, 173	842, 910	461, 591
Algoma precinct Blue Lake precinct Cabinet precinct	70 27 12	9, 509 3, 609 1, 520	1, 335 941 279	33 3 21 32 2	334 135	128 297 29 341	6, 073 1, 980 618	181 130 270	1,239 185 59	185 73 109	309, 325 138, 450 56, 900	87, 150 38, 550 20, 750	55, 275 17, 000 9, 475	21, 375 12, 300 6, 510
Cabinet precinct Careywood precinct Cedar Creek precinct		7,110 1,297	279 933 191	32 2	249 66	341 30	5, 353 621		4 365	198 22	169, 900 24, 100	45, 150 12, 500	20, 050 7, 950	13, 980 2, 335

¹ Boise River, Placerville, and Quartzburg precincts.

NUMBER OF FARMS, FARM ACREAGE, AND SPECIFIED FARM VALUES, BY COUNTIES AND MINOR CIVIL DIVISIONS: 1930—Continued

linder der Werfelstein der einen einen einen seinen seinen sind geschnen under Beleinen der Geschlanden der Aussignen der Aussigne	}	ALL LI	ND IN FAR	ima, apr	EL 1, 1930	, CLASSIF	IED ACCO	EDING TO	USE IN 19		SPECIFIE	D FARM VAL	UES, AFRIL	1, 1930
COUNTY AND MINGE CIVIL DIVISION	Num- ber of farms A pril 1.	All land in farms	Crops	rep hud Crop	Idle of	Plow-	asture la Wood-	All	Wood- land not used for	All other land in farms	Farm land and buildings	All farm buildings	Farmers' dwellings	Farm imple menta and m chiner
	1990	(acres)	bar- vested (acres)	failure (acres)	fallow (acres)	able (acres)	land (acres)	other (acres)	pasture (acres)	(acres)	(dollars)	(dollars)	(dollars)	(dollar
Benner County-										264	153,900	31, 850	9, 375	
Continued setone precinct	19 31	8, <i>1</i> 989 6, 820	609 1, 437	418 53	133 78	340 706	5, 910 2, 736	308 612	107 799 222	309 210	234,850 103,500	61, 200 27, 400	25, 700 12, 550	9, 26, 7,
akterk presinst celalla precinst lingu precinst un precinst	19 28	3, 961 3, 465	626 7 <i>5</i> 0	22 20	251 158	54 125	2, 620 2, 130 2, 699	14 140	201 460	129 167	156, 890 114, 625	54, 600 39, 800	25, 925 23, 650	15, 10,
m precinct	23 18	4, 610 1, 724	929 274	24 12	66 26	42	953 2, 862	178	380 145	37 123	93, 700 151, 540	31, 100 26, 050	19, 300 12, 300	7, 14,
aver precinct. Semere precinct. Saira precinct. Saira precinct.	20 18	4, 549 13, 268	739 1, 213	250 87	222 645	225 38	7, 588		8, 663 901	147 167	247,700 151,500	44, 400 35, 680	7,750 19,325	8, 14,
units Trought	\$25	5, 142 4, 413	854 560	11 41	9 77	51	3, 501 3, 832	17	101	116 04	82, 425 93, 300	25, 700 24, 050	12, 300 12, 950	8,
muse Creek precinct	25 37	4, 641 3, 922	646 889	70	48 45	15	1, 317	723 167	150 95	713 86	128, 250 232, 520	47, 950 86, 825	34,700 67,075	13, 22
and belowed monocontracted	53 51	2. 491 2. 741	585 887	8 22	111 47	24 114	1, 325 987	413	60	211 64	255, 030 98, 300	103, 103 33, 050	61, 800 21, 550	20, 7,
stensi precinct	20 4	2, SHO 677	708 29	50 20	25	27 2	1,608 226	17	377	6 165	6, 400 94, 000	2, 600 33, 900	1,500 18,600	1, 10,
stehen preciset	17 58	2, 292 5, 635	528 1, 207	8 32	244 108	81 138	2,084 3,770 288	52 160	21 378	310 177	236, 100 42, 450	77, 300 12, 050	42,300	19
		1, 694 2, 567	276 651	22 21 26	240 211	184 79	1, 589	2 311	163	140 880	174, 500 41, 250	70, 150 16, 850	45,050 8,800	18
wintain View precinct wport presinct rthiark presinct rtheide precinct	11 16	1, 226 2, 024	289 521	44 8	59 191	122 49	200	149	463	446	87, 112 81, 500	24, 980 32, 650	8,050 22,800	13
rtheide precinct	21 47	1, 688 7, <i>200</i>	275 1, 816	20 10	46 230	5 94	1, 275	1,117	292 720	53 899 291	278.360 82,000	87, 875 15, 200	50,500	28
en precinct lest Lake precinct lest River precinct	72	2, 758 11, 646	470 1, 991	45 118	179 423	154 546	631 6, 095	265 313	1, 810	291 855 32	82,000 360,050 109,780	103, 475 39, 850	64, 975 25, 200	33
adpoint precinct	27	892 5, 556	258 1, 427	5 81	133 191	37 86	824 1, 806	941	480	584	250, 250 17, 800	59,675	28,900	24
est Firmch medict	10	657 3, 814	48 782)6 112	46 2	120	186 1, 495	845 527 99	665	16 151	° 126,490	34,700	16,725	14
estmond precinct	20 24	4, 180 3, 610	083 435	74 29	46 75	835 25	1, 013 2, 175	446	1, 331 409	699 56	89, 200 81, 400	18, 350 15, 410	10, 450 8, 485	l é
Bonneville County	1, 577	329, 983	151, 854	1, 230	49, 610	12, 508	6, 554	76, 720	*	30, 902	20, 356, 410	3, 708, 965	2, 258, 171	2, 025
amon precinct	140	14, 941 33, 193	9,782 14,475	72 60	58 9,014	45 795	11 3,096	2, 519 2, 803	35	2, 454 2, 915	1, 945, 000 859, 375	443, 630 59, 660	297, 155 28, 620	190
ewoul precinct	. 36	10, 212 12, 005	2,628 8,757	89	65 192	263 1,004	160	6,584			192, 840 1, 503, 190	31, 725 312, 240	21, 175 190, 776	24 163
alman previnet. ays previnet. abs Falls predict 1 abs Falls predict 2 abs Falls predict 3 abs Falls predict 3	. 44 34	3, 689 13, 940	2, 983 8, 698	80	3	251 30	130	9, 624		378	545,600	112,050	75, 450 25, 525	60 23
abs Falls precinct 1	- 28 49	1, 808 3, 531	1, 372 2, 969		11 30	188		38			300, 100 711, 390	67, 250 165, 850	39,700 103,500	29 38
aho Falla precinct 3	- 34	1, 745	1,403	1	20		5	66		- 6	368, 081 21, 000	118,500 6,500	69, 350 3, 800	84 1
abo Falls precinct 4 abo Falls precinct 5 na precinct.	- 82 83	1, 389 15, 516	987 7,775	64	36 3, 713	142		373		1.666	295, 600 904, 700	81,500	59,000 104,200	15
na preciset ekknile preciset neola preciset w Sweden preciset	. 24 34	6, 415 2, 874	1, 972 2, 698	134 21	150) 47	287	85	3, 226		293 144	139, 950 529, 050	32, 550 58, 125	21, 575 40, 325	27
		11, 254 18, 535	6,905	15 20	174	134	1	2,123			1, 557, 390 1, 318, 440	308, 250	173, 550 130, 400	120
sone presinct. limade presinct. plar precinct. vybar precinct.	41	44,063	11,240	324	9, 440 4, 525	2,095	255 2, 189	14, 254 11, 725		6.455	583, 320 1, 163, 971	41,950	24, 525 82, 900	97
plar precinct	- #8 74	33. 231 6, 767	9,877 5,061	110	11,082 125	496	587 27	9,029		2,050	647, 893 1, 030, 540	77,490	41, 840 129, 015	84
tyber precinct	61 90	8, 043 8, 297	5, 204 6, 619	50	20 159	401		1,141		1, 229	997, 350 1, 149, 350	152, 200	76,600	- 98
illow Creek precinct	. 111		13, 140 7, 501	62		1, 541		. 11, 201	26	2,062	1, 717, 765 1, 651, 800	276, 430	174,775	13 17
Boundary County	426	78, 043	84, 776	609	4, 678	1, 716	22, 298	3, 951	15, 770	4, 270	3, 453, 040	619, 300	326, 030	41
idie precinct	- 20 - 79	8, 557 11, 223	556 5, 924	16	502	178	1, 428 1, 711	10 1,441	708	168 688	89, 600 881, 745	23, 290 154, 800	13, 050 83, 300	10
nuder precinct	. 28	4, 560 8, 781	923 4,659	97	. 65 121	248	523 2, 205	875	. 2, 926	115 298	11 11151, 58(81	24.950	12,850 22,000	5
opeland precimet	- 43	12, 298 774	6, 017 83	11 17	726		882	888	3, 356	100	415, 250 500, 255 10, 660	91,025	38, 550	. 8
eofenal precinct eadew Creek precinct	48	9, 816 1, 814	1,490	48	354 15	15	6, 318 764	20	1, 264	331	321, 750 30, 005	70,050	35,955	2
aples precinct orth Bonners Ferry precinct	. Aā	8, 475	1, 018 3, 972	副	174 2,608	385	2,850	546	3 2,506	906	188, 950	49, 700 153, 425	27, 375	1
Bulle County	-	With Statematic Constant of Surgers for Sold State	28, 575		4, 784	2,006	704	26, 726	43	5, 898	2, 402, 485	399, 165	219, 400	
stelops precinct	。 鍜	18, 146	2, 148 7, 230 2, 861	500 2,686	427 322	293	20		5			39, 850 80, 200	46,900) 8
eraice precinct	. 87 4	2,623	8 4.54	1 99	2, 335 10(- 559	}	- 292	243, 800	39, 175	i 19,250 9,900	3
iyus precipitananaaaaaaaaaaaaaaaaaaaaaaaaaaaaaaaa	. 22	2, 320 8, 834	687	1 89	468	70		1,048	3	- 455	88, 500	7,900) 2,900	5
owe precinct. est Elver precinct. lartin precinct loure precinct	. 316 . 69	8, 221	2, 754 52(2, 671	3 40				1,056	3	- 183	213, 490 85, 805	48,090 13,200	29,900	
Cames County			61, 961							- 381				
laine precinet	. 20	24, 321	8. 374	477	5, 224 6, 054 6, 504 3, 817	8, 404		-		_		_		
orral precise:	. 58 80	38, 678 46, 452	10, 261 19, 454	[] 50	6.6%	1,10	155	13, 21	5	- 1,735	1, 044, 350	99, 578	1 00'00"	11

NUMBER OF FARMS, FARM ACREAGE, AND SPECIFIED FARM VALUES, BY COUNTIES AND MINOR CIVIL DIVISIONS: 1930-Continued

		ALL 1	AND IN FA	RMS, AP	RIL 1, 193), CLASSI	FIED ACCO	DEDING TO	USE IN 19	929	SPECIFIE	D FARM VA	LUES, APRIL	1, 1930
	Num- ber of		1	rop lane		1	Pasture la	-	1					
COUNTY AND MINOR CIVIL DIVISION	farms April 1, 1930	All land in farms	Crops har- vested	Crop	Idle or fallow	Plow- able	Wood- land	All	Wood- land not used for pasture	All other land in farms	Farm land and buildings	All farm buildings	Farmers' dwellings	Farm imple- ments and ma- chinery
		(acres)	(acres)	(acres)	(acres)	(acres)	(acres)	(acres)	(acres)	(acres)	(dollars)	(dollars)	(dollars)	(dollars)
Canyon County 1	3, 279	225, 270	138, 482	1, 306	8,916	8, 741	988	36, 959	512	34, 566	27, 336, 685	6, 156, 715	3, 936, 775	2, 494, 584
Apple Valley precinct Arena Valley precinct Center Point precinct Central Cove precinct East Caldwell precinct Farso precinct Franklin precinct Greenlead precinct Greenlead precinct Lake precinct Lake precinct Lake precinct Lake View predinat Lone Star precinct Marble Front precinct Middleton precinct Middleton precinct Moth Caldwell precinct North Nampa precinct Notth Nampa precinct Peaceaful Valley precinct Peaceaful Valley precinct Peasant Valley precinct Pleasant Valley precinct Roswell precinct Roswell precinct Roswell precinct	83 45 109 97 89 55 113 70 122 180 140 43 95 163 114 73 91 108 144 73	$\begin{array}{c} 5,761\\ 4,203\\ 9,478\\ 9,47,100\\ 4,105\\ 1,081\\ 8,474\\ 6,565\\ 7,210\\ 3,050\\ 8,438\\ 7,720\\ 3,050\\ 8,438\\ 7,770\\ 4,827\\ 7,230\\ 4,102\\ 6,334\\ 8,827\\ 7,106\\ 8,813\\ 1,653\\ 3,366\\ 14,813\\ 8,100\\ 6,274\\ 3,363\\ 14,303\\ 14,303\\ 14,303\\ 14,003\\ 0,031\\ \end{array}$	$\begin{array}{c} 3,450\\ 2,313\\ 6,648\\ 2,548\\ 2,548\\ 4,548\\ 5,847\\ 4,049\\ 1,909\\ 6,026\\ 5,897\\ 3,857\\ 3,603\\ 4,170\\ 6,030\\ 5,101\\ 4,777\\ 3,000\\ 5,101\\ 4,777\\ 3,000\\ 5,101\\ 4,777\\ 3,000\\ 5,101\\ 4,777\\ 3,000\\ 5,101\\ 4,777\\ 3,000\\ 5,101\\ 4,777\\ 3,000\\ 5,101\\ 4,777\\ 3,000\\ 5,101\\ 4,777\\ 3,000\\ 5,101\\ 4,777\\ 3,000\\ 5,101\\ 4,777\\ 3,000\\ 5,101\\ 4,777\\ 3,000\\ 5,102\\ 4,007\\ 5,002\\ 4,355\\ 4,007\\ 5,002\\ 4,355\\ 4,007\\ 5,002\\ 5,002\\ 4,355\\ 4,007\\ 5,002\\ 5,002\\ 5,002\\ 4,355\\ 5,002\\ 5,$	140 5 19 70 2 2 4 4 45 18 8 20 32 4 4 5 18 8 18 30 137 142 142 142 142 145 142 23 23 23 23 23 23 23 24 4 5 19 19 19 19 19 19 19 19 19 19 19 19 19	$\begin{array}{c} 167\\ 72\\ 135\\ 24\\ 108\\ 5\\ 233\\ 221\\ 12\\ 103\\ 113\\ 120\\ 123\\ 103\\ 3250\\ 070\\ 070\\ 070\\ 084\\ 81\\ 100\\ 033\\ 333\\ 333\\ 333\\ 5\\ 5\\ 222\\ 420\\ 2\\ 2\\ 178\\ 85\\ 55\\ 204\\ 310\\ 927\\ 2\end{array}$	1, 272 820 45 - 23 113 72 67 74 30 8 8 71 		$\begin{array}{c} 138\\ 842\\ 83\\ 5,224\\ 545\\ 232\\ 1,605\\ 543\\ 2,014\\ 372\\ 1,118\\ 433\\ 584\\ 163\\ 1,318\\ 640\\ 1,726\\ 530\\ 2,281\\ 460\\ 733\\ 437\\ 733\\ 3,312\\ 176\\ 451\\ 2,440\\ 7,50\\ 02,281\\ 460\\ 733\\ 437\\ 176\\ 461\\ 461\\ 733\\ 487\\ 1,733\\ 3,12\\ 1,76\\ 460\\ 2,281\\ 460\\ 733\\ 460\\ 733\\ 460\\ 733\\ 460\\ 733\\ 1,76\\ 460\\ 2,020\\ 1,82\\ 1,76$		594 1,001 1,775 803 145 608 608 1,403 502 660 1,403 502 660 1,403 502 660 1,403 502 660 1,403 502 660 1,403 502 660 1,403 502 660 1,403 502 660 1,403 502 660 1,403 502 660 1,403 502 660 1,403 502 660 1,403 502 660 1,403 660 660 1,403 660 1,403 660 1,403 660 1,403 660 1,403 660 1,403 660 1,403 660 1,227 730 1,975 620 620 1,975 620 620 1,975 620 620 1,975 620 620 1,975 620 620 1,975 620 620 1,975 620 620 1,975 627 730 1,975 627 730 1,975 1,975 627 730 1,977 1,975 7,970 1,977 1,975 7,970 1,977	$\begin{array}{c} 758, 096\\ 340, 550\\ 039, 075\\ 340, 416\\ 873, 300\\ 1106, 675\\ 1, 390, 175\\ 811, 005\\ 1, 010, 716\\ 311, 005\\ 1, 050, 280\\ 837, 873\\ 761, 800\\ 7536, 350\\ 1, 140, 510\\ 527, 635\\ 882, 160\\ 527, 635\\ 882, 160\\ 1, 445, 178\\ 871, 510\\ 650, 280\\ 1, 425, 178\\ 271, 510\\ 650, 280\\ 1, 425, 178\\ 271, 510\\ 655, 150\\ 1, 420, 415\\ 1, 063, 400\\ 655, 150\\ 1, 72, 800\\ 1, 712, 520\\ 7714, 407\\ \end{array}$	$\begin{array}{c} 137, 400\\ 73, 105\\ 199, 500\\ 90, 050\\ 61, 650\\ 80, 650\\ 347, 525\\ 116, 550\\ 228, 700\\ 63, 415\\ 182, 800\\ 156, 920\\ 173, 155\\ 72, 300\\ 173, 155\\ 72, 300\\ 174, 975\\ 194, 000\\ 257, 300\\ 212, 880\\ 323, 675\\ 85, 560\\ 212, 880\\ 283, 676\\ 259, 030\\ 132, 625\\ 149, 750\\ 134, 820\\ 144, 820\\ 144, 820\\ 144, 820\\ 144, 820\\ 144, 820\\ 144, 820\\ 144, 820\\ 154, 500\\ 145, 800\\ 47, 800\\ \end{array}$	73, 300 52, 700 52, 700 50, 250 52, 450 200, 575 73, 075 139, 450 30, 225 111, 440 90, 950 109, 110 104, 250 104, 250 104, 250 202, 220 211, 925 18, 650 144, 395 18, 920 178, 560 90, 400 81, 100 91, 710 217, 625 90, 035	$\begin{array}{c} 62, 400\\ 30, 300\\ 99, 600\\ 36, 776\\ 44, 077\\ 15, 642\\ 117, 628\\ 33, 248\\ 95, 440\\ 118, 922\\ 33, 248\\ 95, 440\\ 118, 922\\ 33, 248\\ 95, 430\\ 118, 922\\ 33, 248\\ 95, 35, 248\\ 95, 35, 24$
South Caldwell precinct South Nampa precinct Sunny Ridge precinct West Caldwell precinct West Nampa precinct Wilder precinct Young Nampa precinct Caribou County Conda precinct Crow Creek precinct	18 76 107 77 05 41 124 27 357 28 41	864 1, 801 7, 071 5, 726 2, 729 487 9, 252 1, 114 224, 692 12, 296 33, 000	160 1, 245 4, 809 3, 709 1, 803 229 0, 528 798 34, 477 2, 979 1, 705	6 68 17 52 1 70 1,285 1,285 160 40	30 54 173 80 2 31 22 8, 550 404 30	73 53 14 235 7 105 34 13,076 696 1,830	3 14 	156 244 600 251 786 178 1,169 127 152,986 6,181 28,854 2,172	4 2 8 623 280	50 197 1, 327 1, 327 1, 409 101 70 1, 341 133 7, 145 1, 065 182	03, 505 401, 555 787, 330 408, 750 290, 400 1, 420, 610 255, 700 2, 698, 210 108, 825 208, 540	135, 525 184, 550 77, 025 125, 850 109, 650 288, 150 05, 270 801, 390 27, 030	35, 950 91, 850 122, 180 45, 720 88, 500 78, 160 176, 950 32, 700 215, 590 10, 215 11, 440	11, 550 36, 125 87, 800 58, 275 34, 575 20, 502 110, 730 15, 945 244, 830 17, 370 14, 625
Davisville precinct. Freedom precinct Henry precinct Soda Springs precinct Ten Mile precinct Wayan precinct	17 27 20 20 141 23 25	4,200 6,609 32,218 13,958 83,682 25,415 13,158	1, 293 2, 141 1, 221 3, 780 13, 006 3, 826 3, 626	19 835 91 80 60	710 05 95 1, 228 4, 204 1, 504 130	181 2, 788 2, 227 2, 780 1, 439 1, 129	378 3, 470 640 65 80 991	3, 543 23, 843 4, 238 50, 098 18, 032 7, 025	30 313	85 252 488 1, 010 3, 472 304 107	94, 305 216, 209 195, 480 184, 490 1, 170, 200 244, 195 155, 900	27, 190 24, 200 69, 750 24, 470 24, 000 147, 550 15, 600 31, 600	14, 950 41, 650 18, 790 11, 000 84, 400 6, 425 15, 120	14, 915 24, 475 8, 580 34, 825 81, 010 22, 780 26, 250
Cassia County	1,407	271,938	108, 987 6, 060	1,942	25,158	18,495	1, 265	85, 204 13, 862	788 170	35, 101	12, 123, 304	2, 118, 505	1, 407, 790 43, 625	1,403,180
Almo precinct	48 6 37 10 81 37 51 13 37 152 17 75 58 63 63 63 63 63 63 80 70 77 78 26 101 89 9 9	22, 338 12, 551 16, 225 5, 886 3, 359 218 3, 501 13, 007 9, 826 13, 445 7, 014 9, 826 13, 445 7, 014 9, 828 13, 445 7, 014 14, 540 2, 020 14, 640 2, 020 11, 484 4, 721 5, 418 5, 707 10, 131 16, 324 8, 690 1, 551 8, 690	5, 735 3, 494 1, 862 2, 078 3, 494 1, 862 2, 078 3, 071 4, 750 3, 071 4, 750 3, 071 4, 750 3, 071 4, 750 3, 071 4, 200 4, 524 4, 524 4, 524 4, 5385 5, 570 5, 570 5, 577 5, 5775 5, 57755 5, 577555 5, 577555575755757	150 100 24 310 45 15 5 10 20 20 20 20 20 20 20 20 20 20 20 20 20	1, 458 13 15 1, 850 1, 850 13 3, 855 13 3, 855 603 603 603 603 603 603 603 603 603 602 1, 922 824 824 824 824 824 640 625 600 28 14 4, 556 500 1, 580	228 41 65 950 122 103 173 34 180 1,304 180 1,304 180 1,305 2,400 1,305 2,400 1,321 221 118 45 321 335	40 	$\begin{array}{c} 15,455\\ 495\\ 495\\ 8,578\\ 7,50\\ 128\\ 120\\ 128\\ 120\\ 128\\ 120\\ 128\\ 120\\ 128\\ 120\\ 128\\ 120\\ 128\\ 120\\ 128\\ 120\\ 128\\ 120\\ 128\\ 120\\ 128\\ 120\\ 128\\ 120\\ 128\\ 120\\ 128\\ 120\\ 128\\ 120\\ 128\\ 120\\ 128\\ 120\\ 120\\ 120\\ 120\\ 120\\ 120\\ 120\\ 120$	2 	$\begin{array}{c} 2, \ 501\\ 2, \ 501\\ 2, \ 505\\ 2, \ 505\\ 2, \ 505\\ 2, \ 505\\ 2, \ 505\\ 3, \ 505\\$	505, 100 370, 346 67, 005 308, 550 202, 600 610, 143 19, 000 43, 400 474, 650 141, 000 490, 505 1, 322, 380 144, 810 151, 500 151, 500 156, 500 300, 150 407, 355 801, 060 405, 610 85, 550 140, 900 450, 735 600, 500 142, 950 140, 900 145, 735 600, 500 140, 900 145, 550 140, 500 140, 550 140, 550 140, 500 140, 550 140, 550 141, 500 151, 500 151, 500 150, 50	$\begin{array}{c} 88, 200\\ 18, 700\\ 47, 800\\ 20, 950\\ 110, 785\\ 1, 500\\ 0, 100\\ 0, 100\\ 1, 500\\ 110, 785\\ 40, 400\\ 1, 500$	$\begin{array}{c} 32, 640\\ 5, 760\\ 32, 500\\ 17, 560\\ 77, 900\\ 65, 700\\ 65, 700\\ 865, 700\\ 865, 700\\ 865, 700\\ 4, 900\\ 22, 900\\ 22, 900\\ 4, $	$\begin{array}{c} 45, 478\\ 6, 400\\ 82, 001\\ 21, 070\\ 43, 735\\ 500\\ 43, 735\\ 500\\ 43, 735\\ 500\\ 43, 050\\ 26, 000\\ 81, 250\\ 103, 722\\ 31, 900\\ 103, 722\\ 31, 900\\ 103, 722\\ 31, 900\\ 103, 722\\ 31, 900\\ 103, 722\\ 31, 900\\ 103, 722\\ 31, 900\\ 103, 722\\ 31, 900\\ 103, 722\\ 31, 900\\ 103, 722\\ 31, 900\\ $
Clark County	124	183, 299	14, 415	845	3,048	346	1, 030	107, 281	140	6, 194	1, 816, 700	230, 115	111, 780	120, 275
Birch Creek precinct Dubois precinct Edie precinct Humphrey precinct Idmon precinct Jacoby precinct	8 12 12 11 14 6	5, 577 5, 890 8, 112 6, 877 4, 130 5, 150	1, 488 659 1, 499 1, 131 1, 726 468	28 241 115 40 35	084 95 410 225 557	100 116	20	2, 439 3, 491 5, 747 4, 953 1, 729 3, 975		1, 622 815 476 383 294 115	130, 200 56, 180 91, 640 73, 680 66, 780 20, 760	14, 400 21, 985 23, 600 14, 200 11, 900 7, 080	$egin{array}{c} 0, 200 \\ 6, 455 \\ 13, 500 \\ 6, 700 \\ 6, 175 \\ 4, 650 \end{array}$	4,000 13,100 11,000 10,200 8,250 6,000

NUMBER OF FARMS, FARM ACREAGE, AND SPECIFIED FARM VALUES, BY COUNTIES AND MINOR CIVIL DIVISIONS: 1930—Continued

		1. 1917 - 1. 11. 1917 - 11. 11. 11. 11. 11. 11. 11. 11. 11. 1			1810N			nan Albertanan inte Barrier in			SPECIFIED FARM VALUES, APRIL 1, 1930					
		ALL LA	IND IN FAR	ms, ape	IL 1, 1990	, CLASSIF	IED ACCO	EDING TO	USE IN 19		SI BOITIN					
COUNTY AND MINOR LIVIL DIVISION	Num ber of farms April 1, 1939	All land in farms	Crops har-	op land Crop failure	Idle or fallow	Plow- able	wood- land	nd All other	Wood- land not used for pasture	All other land in farms	Farm land and buildings	All farm buildings	Farmers' dwellings	Farm imple- ments and ma- chinery		
		(acres)	vested (acres)	(acres)	(acres)	(acres)	(act 68)	(acres)	(acres)	(actes)	(dollars)	(dollars)	(dollars)	(dollars)		
Clark Causty- Continued.	24	19, 975	1, 155	43	110	50	·	15, 952	60	603	432, 360	38, 750 61, 400	23, 450 25, 550	19, 325 35, 750		
Kilgere precinct. Medicine Ledge precinct. Spencer precinct. Township 10 N., range 32 E	4 1 4	14, 604 33, 826 4, 260	3, 092 614 311	245 27 51	384 525	20	10 1,000	10, 406 51, 071 3, 238	80	447 1,034 115	289, 340 580, 260 29, 500	10, 800 12, 200	4, 550 6, 500	4, 550 4, 800		
Winsper precinct and most- ganized territory	4	4, 220	272	20	题			4, 280		290	40, 000	13, 800	5,000	3, 800		
Clearwater County 1	499	92, 822	25, 675	689	2, 140	2, 847	89, 190	10, 773	7,484	4,084	2,742,150	663, 740 58, 790	358, 275	244, 992 14, 824		
Ahsahka precinct Big Island precinct Canyon Drechtet Canyon Creek precinct Dent predict Elk Fliver precinct	3 14 1 14	6, 295 544 2, 448 2, 099 2, 832 532	1, 624 114 569 205 269 31	104 18 55	175 189 8 61 4	208 15 8 52 74	454 208 300 1,718 1,040 175	3, 259 1, 141 63 10	162 136 1,240 182	214 11 61 56 84	6,000 47,400 39,360 34,400 5,900 70,500	1,400 13,000 8,550 9,525 2,200 20,150	800 6,500 4,950 4,375 1,525 11,850	350 4, 785 1, 904 2, 155 2, 500 7, 450		
Euroka pressint Fords Creek precision Fraser precision Gilbert precision Grangemount precision	18 14 34 48 19	3,036 4,235 7,917 10,683 5,935	586 608 2, 901 5, 227 734	88 75 4 17	50 82 133 495 34	26 343 185	2,236 3,256 4,199 848 2,046	45 287 2, 682 720	20 67 334 1,976	217 304 950 226 337	75, 180 310, 800 488, 785 121, 000 72, 950	22,000 68,200 90,000 29,300 10,655	11, 100 37, 400 50, 055 12, 550 4, 840	9, 840 34, 250 40, 044 14, 125 5, 515		
Grose precinct		3, 439 4, 239 1, 325 7, 254 8, 819	700 1, 133 127 1, 435 1, 452	126 8 214 15	14 20 109 169	104 107 4 412 361 80	1, 215 2, 780 620 4, 552 4, 513 860	858 20 5 114 1, 238 10	85 100 523 119 670 853	79 41 299 101 20	110, 400 16, 200 229, 350 191, 425 74, 200	31, 700 4, 900 69, 625 54, 175 17, 250	16, 930 2, 350 45, 800 31, 125 8, 775	11, 880 3, 025 18, 700 20, 315 9, 900		
Pierce precinct Teakean precinct Welppe precinct	11 69 34	2, 471 11, 683 7, 139	640 5, 084 2, 242	8 	174 423	261 607	5, 113 2, 937	22 299	550 467	459 154	420, 600 250, 820	70, 075 82, 245	87, 550 27, 010	31, 300 12, 070		
Custor County		121, 927	29, 294	3, 274	6, 357	4, 993	5, 831	54, 981	100	18, 817	3, 499, 850	698, 655	424, 065	846, 785		
Battle Ground precinct Challes precinct Rast Fort precinct Hooper precinct Maskay precinct Palasamarci precinct Stanley precinct Stanley precinct	. 80 27 . 14 . 16 . 66	22, 545 22, 964 8, 309 4, 283 6, 220 24, 687 12, 874 15, 538 3, 176	4, 689 6, 679 1, 369 833 2, 310 7, 699 2, 935 1, 844 845	1, 339 249 48 20 1, 535 40 60	2,068 1,129 35 1,937 830 20 338	460 899 317 170 1,056 679 40 402 300	740 1,745 09 190 137 748 1,400 185 117	10, 539 6, 345 6, 309 2, 266 2, 023 8, 560 5, 120 12, 737 1, 032		3,010 6,827 236 704 739 3,458 2,509 290 544	551, 900 740, 075 230, 750 97, 000 218, 640 816, 400 371, 640 367, 845 105, 600	95, 230 114, 505 78, 100 17, 950 24, 970 183, 850 49, 600 112, 225 22, 525	68, 800 71, 240 58, 050 10, 700 18, 400 126, 555 24, 450 29, 800 16, 070	55, 500 75, 565 18, 485 9, 825 15, 950 112, 698 32, 212 15, 670 10, 830		
Elmore County 1	. 393	168, 698	22, 302	523	5, 988	4, 263	2, 624	125, 066	1,019	6, 748	2, 488, 760	467, 798	285, 725	265, 290		
Atlanta precinst Big Cannes presinst Cold Springs precinst Featherville precinst Gioman Ferry precinst 1 Gioman Ferry precinst 2 Hammet precinst King Hill precinst Little Canns precinst Mayfield precinst Mayfield precinst Mountain Home precinst 1. Mountain Home precinst 2. Fine precinst. Smiths Prairie preciset	- 18 944 19 44 19 44 19 44 19 45 40 42 4 40 42 4	594 26, 653 7, 760 996 3, 192 4, 227 10, 880 11, 643 41, 098 3, 639 5, 295 17, 070 14, 663	90 2, 869 2, 869 2, 869 2, 867 2, 887 2, 855 2, 852 2, 852 2, 854 2, 243 439 1, 435	89 40 5 28 52 14 90 6 140 6 140 8 30	10 2,019 106 9 75 13 227 43 1,27 43 1,27 1,956 129 406 100 703	50 119 251 436 5 617 921 74 823	430 50 3 60 850	52, 854 380 1, 328 15, 204	585 275	81 178 625 85 14 313 521 2,571 182 513 1,147 203 132 283	12,000 186,200 133,440 78,550 78,850 115,600 231,505 283,200 113,415 307,210 325,655 387,455 151,190 151,190	5, 650 15, 963 24, 200 55, 930 51, 750 10, 200 05, 675 70, 050 83, 200	$12, 325 \\ 13, 000 \\ 2, 095 \\ 10, 600 \\ 15, 100 \\ 34, 550 \\ 5, 800 \\ 5, 250 \\ 35, 015 \\ 49, 450 \\ 40, 235 \\ 11, 230 \\ 1, 230 \\ 11, 230 \\ 13, 000 \\ 10, 000 $	33, 650 34, 815		
Franklin County	1, 181	200, 201	71, 460	2, 163	26, 704		-				11, 120, 396	2, 210, 415	-			
Banida precinet	+	14, 608 6, 190 19, 130 18, 675 26, 685 4, 367 2, 614 5, 424 1, 312 26, 205 5, 260 1, 379 7, 474	2, 670 2, 558 5, 558 5, 881 2, 839 4, 867 4, 263 1, 765 6, 287 1, 652 1, 765 5, 765 1, 765 2, 865 1, 765 2, 865 1, 765 2, 865 1, 765 2, 558 4, 624 2, 558 4, 625 2, 558 4, 265 2, 765 2,	39 120 410 134 151	2, 359 6, 585 402 2, 863	278 158 108 168 222 569 67 392 565 603 1,570 766 175 624	191 357 173 40 	- 3,584 - 1,647 - 2,400 10,122 - 5,822 - 4,381 - 2,122 - 787 - 556 - 44 - 6,211 18,763 - 1,311 - 1,371 - 1,371	03 19 3 6 202 82	597 1,114 407 827 248 - 599 - 468 - 169 - 680 - 538 2,866 - 596	1, 126, 916 219, 500 827, 450 430, 750 293, 000 496, 950	147, 695 196, 775 79, 475 190, 180 277, 275 28, 800 187, 400 122, 250	112, 625 123, 650 53, 200 124, 000	103,449 27,210 08,075 79,835 12,650 93,500 93,500 28,440 13,325 41,318 154,400 144,382 40,775 61,380		
Premont County	*	17. 140	118, 201 2, 280	1, 396	28, 540	3, 286	5, 388						_			
Ashtor predict. Drummand predict. Egin predict. Pall River predict. Parnum predict. Parnum predict.		14,852 21,202 4,092 8,284 16,584	2,280 6,229 11,742 2,493 3,858 8,770 act.	65	170 723 4, 424	170	- 160 - 20 - 10	- 63	1 10 649	2,128 1,957 783 1,978 1,373	660, 895 483, 300 318, 860	62, 200 65, 250 44, 700	65, 995 29, 250 42, 300 45, 050 23, 075	90, 235 70, 930 84, 425 47, 669		

136

NUMBER OF FARMS, FARM ACREAGE, AND SPECIFIED FARM VALUES. BY COUNTIES AND MINOR CIVIL DIVISIONS: 1930-Continued

a da any any ana any ana any any any any an	1	1					800	ontinue	a					
		ALL	LAND IN FA	RMS, AT	BIL 1, 19	30, CLASS	IFIED ACC	ORDING TO	USE IN 1	1929	SPECIFI	D FARM VA	LUES, APRII	. 1, 1930
COUNTY AND MINOR CIVIL DIVISION	Num- ber of farms April	All land	C	rop lan	đ		Pasture l	and	Wood-	All			1	Farm
	1, 1930	in farms	Crops har- vested	Crop failure	Idle or fallow	Plow- able	Wood- land	All other	land not used for Dasture	other land in	Farm land and buildings	All farm buildings	Farmers' dwellings	imple-
promotion of the second data because and the second data because and the second s	-	(acres)	(acres)	(acres)	(acres)	(acres)	(acres)	(acres)	(acres)	(acres)	(dollars)	(dollars)	(dollars)	(dollars)
Fremont Gounty— Continued. Grainville precinct Heman precinct Henrys Lake precinct Highland precinct Kelley precinct Marysville precinct North Balem precinct North Balem precinct Parker precinct Parker precinct Parker precinct Parker precinct Parker precinct 1 t. Anthony precinct 2 Equirel precinct	14 21 52	6, 424 4, 728 4, 221	3, 696 2, 793 2, 762	40	1, 321 320	87 131 8	110 665 223	502 156 436	184	718 479 792	216, 900 127, 205	24,750 18,750	12, 100 11, 525	32, 100 28, 250
Highland precinct	17 12 18 35	6, 536 5, 908 7, 102 12, 503	1, 575 2, 954 3, 023 5, 971	15 30	23 1,005 813 1,583	434 63 42 470	274 684 790	3, 836 483 1, 091	129 50	265 704 1, 263	469, 305 122, 550 150, 450 168, 120	71, 600 26, 500 13, 850 23, 275 38, 850	47, 100 9, 825 8, 400 14, 975	81,025 15,185 14,850 14,000
Marysville precinct Newdale precinct North Salem precinct	61 19 32	8, 744 4, 398 4, 708	6,071 3,284 2,982	5 96 7	423 195	353 85 89	695 75 260	2, 108 197 268 890	25	1, 726 1, 670 395 480	303, 265 517, 182 267, 450 331, 500	110, 300 21, 550	12,050 56,060 8,900	27, 075 68, 675 38, 500
Parker precinct	43 72 38 35	22, 796 5, 907 8, 639 2, 642	6, 165 4, 327 3, 302 1, 647	205 131	895 32	170 124	260 5	5, 030 736 3, 017		10, 071 715 2, 157	333, 100 691, 200 569, 500	46, 250 54, 390 88, 070 100, 800	23, 050 28, 675 60, 650 41, 300	25, 100 39, 410 52, 065 55, 759
Squirrel precinct Teton precinct Twin Groves precinct	23 43 37	9, 195 5, 396 4, 825	5, 243 3, 247 2, 182	187 22 7	1, 748 1, 440 205	67 95	490	514 841 289 1, 299		481 669 303	205, 700 399, 600 291, 060	45, 400 82, 500 43, 300	28, 900 46, 500 31, 950	21, 490 35, 400 38, 995
Twin Groves precinct	22 116 13 6	5, 109 18, 785 7, 180	2, 624 11, 858 160	465	642 2, 925	141 185	351 61 100	344 1, 147 5, 550	100 20	1, 132 907 2, 124 1, 370	255, 150 106, 900 1, 096, 840 31, 870	68, 450 11, 850 164, 355 2, 800 13, 000	48, 500 7, 000 110, 655 2, 100	39,300 24,550 184,020
	6 12 16	2,480 4,200 7,371 12,046	1, 778 1, 115		383 450	165	50	34 3,180 5,211	10	60 1,020 2,160	97, 130 11, 540 20, 840	13,000	4, 800	1,050 8,450
Township 11, range 43 Island Park precinct and un- organized territory	3 4	765	100				100	7,180 540 1,010		3, 201 125 70	63, 250 8, 500	8,100	1,800	5,200
Gem County	768	159, 764	34, 883	857	4, 738	7, 375	7, 472	96, 903	180	7, B61	3, 880 6, 403, 281	100 1, 492, 565	942, 130	634, 586
Bench precinct. Bramwell precinct. Gross precinct	99 101 20 125	20, 364 10, 113 12, 264 16, 783	5,658 3,824 1,125	10 28 97	954 861 175	1, 782 1, 782 10	50 40 296	10,504		949 2,040 126	855,000 583,600 102,579	190, 850 138, 425 19, 750	125, 200 97, 420 13, 450	79,650 74,885 11,987
Montour precinct North Emmett precinct Ola precinct	30 87 41	29,750 2,909 33,238	10, 749 1, 294 1, 713 3, 688	97 12 7 20	99 1,660 176 412	455 680 84 478	107 6,322 656	19,516 506		2, 540 266 478	1,599,605 307,800 518,200	284, 975 83, 275 152, 580	154,000 52,575 108,625	141, 985 28, 635 45, 662
Pearl precinct South Emmett precinct Sweet precinct West Emmett precinct	04	3, 929 3, 267 16, 725	125 1,818 8,104	11 30	10 97 619	517 249 762		27, 541 3, 265 954 11, 738	160	283 12 188 472	561, 490 17, 200 703, 350 392, 802	115,675 8,750 221,545	62, 480 1, 850 143, 750	54,779 1,800 74,852
Gooding County	137 931	10, 422 112, 596	2, 285 52, 105	142 5.066	170 6, 535	2, 236	1	5,006	20	562	766, 605	84,175 197,565	43, 800 139, 480	89, 995 85, 376
Bliss precinct	79 132	12,406 17,611	4,390	575 2,139	518 1,662	4, 968 992 564	<u> </u>	17,416 3,200 512	<u>317</u> 238	25, 869 2, 492 4, 046	10, 248, 497 900, 595 1, 532, 172	1,789,785 156,610 821,275	1,076,835 92,520 187,600	801, 880 66, 773
West Gooding precinct	143 55 286 178	17,856 5,635 26,053 23,095	4, 914 8, 635 15, 291 10, 035	29 98 2, 225	89 50 1,085	924 511 607	9 22	6, 766 40 2, 402		4,046 5,125 1,399 6,548	1, 556, 800 627, 370 2, 735, 930 1, 943, 425	816, 100 89, 550 426, 990	196,800 58,500 261,725	111, 512 116, 140 57, 886 202, 573
Idaho County	58	9, 940 666, 146	5, 212	1, 308	2, 667 464 43, 013	529 856	209 4	3, 543 958	41 88	8, 846 2, 418	952, 705	841, 760 137, 450	197, 440 82, 250	179,931 67,065
Big Butte precinct Big Cedar precinct	46 17	20,174	7,410		2,694	10, 470 22	107,084 742 1,976	9,116 430	9,897	27, 360 190 133	18, 452, 350 739, 800 39, 200	2, 664, 555 84, 000 7, 050	1, 831, 909	1, 504, 594
Control of the second s	47 79 15	12,262 26,681 29,708	3, 591 11, 963 627	138 94	259 4, 533 520	337 638 125	4, 558 694 12, 492	2,655 6,934 15,870	418 831 20	311 994 54	305, 340 1, 612, 470 183, 950	48, 490 252, 045 14, 400	3,150 23,195 141,950 7,000	3,616 30,821 127,107 11,060
Danyer precinct Dirie precinct Elk City precinct. Fairview precinct. From precinct. Forka precinct. Grongeville precinct 1. Grangeville precinct 2. Grangeville precinct 2. Grangeville precinct 4. Grongeville precinct. Harpister precinct. Harpister precinct. Harpister precinct. Seeph precinct. Seeph precinct. Seeph precinct.	33 7 15 80	15, 979 499 3, 802 35, 540	9, 168 53 1, 280 14, 917	20 97	8,426. 14 80 8,929	12 435 987	1, 732 3, 933	2,989 286 295 11,178	1	896 134 10 498	1,284,250 17,800 145,000	179,300	74, 900 5, 600 14, 650 108, 150	97, 485 1, 750 10, 000
Ferdinand precinct Forks precinct	82 87 29	14, 875 25, 719 22, 147 9, 903	8,001 12,785 2,115	150 28 3	2,316 6,171 723	84 517 55	50 1,330 3,229	3,829 2,903 12,423 3,253	156 618 1,000	339 1, 367 2, 599	1, 597, 785 972, 270 1, 452, 694 176, 100	28,000 223,650 101,485 174,075 80,175	42,700 93,325	173, 455 122, 761 114, 005
Grangeville precinct 1 Grangeville precinct 2 Grangeville precinct 3	39 14 27 31	4, 373 9, 445	2,258 3,091 5,101	188	104 427 981	10 98- 50	4,002 276 240	2,714		276 85 221 77	221, 550 293, 100 474, 500	43, 050 39, 300	15,275 24,275 21,300 27,600 26,000	13, 495 14, 150 29, 085 45, 675
Grangeville precinct 4 Greencreek precinct Harpster precinct	10 98 26	7,025 2,356 32,069 7,452	3,000 1,306 17,847	6 42 3	650 100 6, 676 210	133 31 415 205 233	1, 129 308 240 2, 911	1, 615 580 5, 030	415 20 791	11 1,028	346, 350 133, 300 2, 110, 035	57, 050 46, 250 30, 500 280, 525	26,000 12,600 132,100 14,400	87,100 10,825 167,042
Joseph precinct. Kamiah precinct.	16 29 78	4, 341 39, 152 12, 466	1, 547 1, 172 1, 667 3, 527	44 80 10	17 401 620	233 913 126	1,152 5,243	2, 372 1, 472 28, 773 2, 095	38 173 50 917	166 78 2,025 3,631	146, 600 89, 075 272, 460 504, 780	26,700 15,950 22,175	9,035	14, 135 5, 870 7, 935
Kooskia precinct	67 29 31	83, 547 6, 471 21, 798	6, 780 1, 459 6, 049	91 1 30 2	1,608 54 1,678	1,737 58 40	1, 540 6, 923 3, 085 1, 270	15,737 1,309 12,098	210 119 223	461 386 415	788, 230	61, 140 177, 745 24, 950 144, 400	89,925 89,800 12,925 52,250	82, 250 67, 768 14, 685 72, 450
Lowell precinct Lucile precinct	18 8 33 55	4,444 925 27,690	475 83 1,129	1	120 470	38 13 304 269	1,850 285 6,408	1, 026 19, 292	817 447	116 96 87	870, 500 85, 200 20, 600 278, 520	10, 500 2, 050 36, 950	52,250 6,550 1,100 12,850	3,970 550 15,520
Pleasant View precinct	21 13 17	13, 925 4, 245 19, 940 28, 132	5, 487 1, 203 454 701	3 10 23 4	1, 291 2 168 135	269 26 129 359	2, 096 1, 630 3, 464 6, 388	4, 842 1, 277 15, 702 20, 801	110 	327 97 241	583, 250 128, 900 150, 980 807, 250	74, 350 20, 800 87, 050	12,850 41,725 18,900 18,510	50, 105 8, 700 8, 235
Blate Creek precinct	9 14 29	26,970 20,520 7,038	449 709 2,496	23 8	248 270	170 410 105	1,042 1,353 2,380	24,149	800 120	1,160 104 187	121,060 201,700 159,700	57, 150 8, 675 26, 480 29, 550	36,850 3,265 14,830 15,309	16, 250 4, 000 10, 975 11, 100
Warren precinct Westlake precinct	44 8 26	11,401 1,480 11,814	3, 092 334 2, 637	1	171	133 50 406	3, 726 182 5, 868 1, 900	1,472 3,075 914 1,851	493 182	710 252	248, 715 29, 450 272, 315	40, 360 6, 400 50, 810	15,210 3,150 27,485	23, 305 2, 995 21, 871
Alia Aldge predinct	30 39 20 5	33, 467 13, 367 38, 508 957	1,489 4,642 727	80 26 1	630 365 25	440 852 85 20	1,900 4,028 4,964 420	28, 400 2, 437 26, 265 322	488	528 1,079 6,491	292, 600 442, 520 155, 526	83,600 82,000 16,025	10,760 42,865 6,750	14, 525 22, 790 8, 925 2, 160
Border, Florence, Red River	r, Ten M	file, and W	arm Spring	s precin	cts.) مدمر. 			80, 300	10, 500	8,400	2, 160

Border, Florence, Red River, Ten Mile, and Warm Springs precincts.

NUMBER OF FARMS, FARM ACREAGE, AND SPECIFIED FARM VALUES, BY COUNTIES AND MINOR CIVIL DIVISIONS: 1930-Continued

		analisa ang sa sa	912-002-02-02-02-02-02-02-02-02-02-02-02-0			r	ng tan an oo addoorin	numueu			SPECIFIE		UES, APRIL	1020
		ALL L	AND IN PAR	.M8, AP7	CIL 1, 1990	, CLASSIF	TED YCCO	EDING TO	USE IN 19		or EUIPIE	- FRANK TAL		
COUNTY AND MINOR CIVIL DIVERGN	Num ber of farms April 1,	All land in farms	Crops	op laud Crop	I die or	Plow-	wood-	All	Wood- land not used for pasture	All other land in farms	Farm land and buildings	All farm buildings	Farmers' dwellings	Farm imple- ments and ma- chinery
	1930		har- vested	failure	fallow	able	land (acres)	(acres)	(acres)	(acres)	(dollars)	(dollars)	(dollars)	(dollars)
	1 000	(80768)	(acres)	(SCT68) 2, 104	(acres) 4, 280	(acres) 11, 096	6, 728	59,475	677	17, 504	9, 560, 477	1, 757, 225	1, 131, 475	926, 417
Jefferson County		149, 912 5, 953	68, 048 3, 336	23	126	364	1, 292	168	170	474	541, 675 2, 100	124,750 1,050	83, 095 700	54, 136 600
A mais precinct. Ciarss precinct. Ciarsk precinct. Garfield precinct. Labelle precinct. Labelle precinct. Lowerso precinct. Lowerso precinct. Menan precinct. Menan precinct. Mul Lake precinct. Mul Lake precinct. Rigby precinct 1. Rigby precinct 1. Rigby precinct 2. Rigby precinct. Rigby precinct.	3 106 49 58 49 59 117 28 114 81	5, 250 8, 277 4, 419 5, 658 21, 985 5, 658 21, 985 14, 349 14, 349 14, 349 14, 349 14, 349 14, 349 14, 349 25, 536	29 8, 746 3, 341 3, 195 3, 194 4, 2908 6, 298 1, 545 5, 809 2, 569 6, 656 3, 950 4, 4727 10, 952	82 4 27 14 20 581 667 541 47 25 518	201 17 11 279 59 94 116 796 220 225 238 300 123 1, 375	214 25 3, 560 633 720 84 746 652 1, 254 5 5 466 1, 119 1, 304	115 10 1,414 139 246 1,803 66 116 1,396 30	$\begin{array}{c} 220\\ 639\\ 660\\ 673\\ 11,855\\ 1,614\\ 105\\ 2,063\\ 6,429\\ 4,949\\ 5098\\ 870\\ 1,461\\ 5,171\end{array}$	25 	1,329 372 969 3,015 207 1,157 451 2,472 10 529 358 936 1,228 3,997	2,100 750,362 422,150 555,600 480,640 413,600 1,011,990 210,750 898,855 204,105 719,200 510,445 629,905 677,375 1,531,725	2, 050 88, 87, 650 117, 650 101, 300 46, 635 195, 640 21, 850 66, 380 134, 250 134, 250 134, 250 134, 250 134, 250 134, 250 125, 496 197, 870	$\begin{array}{c} 104,050\\ 55,750\\ 76,025\\ 32,310\\ 03,550\\ 128,200\\ 128,200\\ 130,185\\ 130,300\\ 14,850\\ 40,510\\ 90,875\\ 88,150\\ 88,150\\ 83,225\\ 109,700 \end{array}$	89, 131 43, 030 69, 002 33, 900 45, 525 98, 060 25, 725 96, 440 25, 075 66, 246 45, 765 49, 658 245 122, 670
Jerome County		111, 180	76, 941	642 233	2,919	5, 311 610		8,170 55	5	22, 857 4, 642	13, 678, 970 1, 789, 560		1, 220, 550	1, 366, 746
Prec. 1, Grazdview. Prec. 2, Northeast Jerome Prec. 3, Southwest Jerome Prec. 4, Caryon Side Prec. 5, Pails City Prec. 7, Pails City Prec. 7, Hazedvan Prec. 7, Northwest Jerome Prec. 9, Southeast Jerome	78 115 86 168 159	$\begin{array}{c} 16,294\\ 4,319\\ 7,1932\\ 12,858\\ 12,686\\ 15,176\\ 18,338\\ 13,171\\ 5,382\\ \end{array}$	10, 717 2, 761 5, 620 7, 603 9, 209 14, 606 13, 049 8, 954 4, 337	11 130 141 8 5 57 33 24	269 436 974 383 188 389 229 15	124 612 1, 109 563 459 618 837 349	1 82 1	587 103 327 118 602 982 385 11		567 1, 031 2, 732 3, 405 3, 852 3, 251 2, 731 646	669, 580 1, 077, 600 1, 560, 355 1, 479, 260 2, 440, 320 2, 054, 755 1, 724, 690 882, 850	195, 260 117, 600 131, 950 225, 900 247, 175 421, 900 292, 800 249, 290 132, 450	132, 600 65, 600 91, 325 128, 555 125, 080 246, 500 186, 815 150, 125 87, 950	69, 938 79, 980 99, 371 142, 816 332, 574 253, 996 147, 148 94, 940
Kostenal County	1, 548	228, 099	58, 346	3, 092	22, 185	10,065	92, 693	14, 124		9, 558	9, 017, 493	2, 501, 120	1, 431, 749	795, 888
A theil precinct. Bay view precinct. Beingere precinct. Carlin Bay precinct. Carlin Bay precinct. Delton precinct. Harrison precinct. Harrison precinct. Hauser precinct. Lakeshere precinct. Lakeshere precinct. Lakeshere precinct. Medimoni precinct. Mica Bay precinct. Post Falls precinct. Rathfrum precinct. Ribis precinct. Bistic Line precinct. Signar Lake precinct. Situe Line precinct.	286 311 24 25 483 788 78 81 26 78 21 323 233 233 24 323 324 325 326 327 328 1266 277 323 326 327 328 1266 427 328 329 326 327 328 422 328 427 500 427 500 427 500 427 500 427 500 500 500 500 500 500	13, 617 1, 449 11, 178 5, 675 5, 675 2, 947 3, 235 12, 861 12, 861 12, 861 6, 876 6, 831 2, 389 2, 826 5, 425 2, 761 2, 584 4, 879 2, 584 4, 879 2, 584 4, 876 2, 259 4, 872 2, 761 2, 584 4, 876 2, 259 4, 876 2, 761 2, 584 4, 876 2, 761 2, 584 4, 876 2, 761 2, 584 4, 876 2, 761 2, 585 4, 876 5, 425 2, 761 2, 585 4, 876 5, 425 2, 761 2, 585 4, 876 5, 425 2, 761 2, 585 4, 876 5, 229 4, 876 2, 258 4, 876 5, 229 4, 876 2, 258 4, 876 5, 229 4, 876 2, 258 4, 876 5, 229 4, 876 2, 258 4, 876 2, 761 2, 586 4, 876 5, 229 4, 876 2, 258 4, 876 2, 761 2, 586 4, 876 5, 229 4, 876 2, 258 4, 876 2, 765 2, 258 4, 775 2, 258 4, 775 4, 775 4	2, 660 33 1, 211 962 4, 260 2, 468 1, 743 2, 377 718 660 2, 468 1, 743 660 7755 1, 068 3, 891 1, 379 9, 666 9, 660 14, 105 469	115 3 72 6 33 40 171 134 459 578 39 12 439 31 102 439 31 102 34 459 459 459 222 18 134 134 134 155 12 12 12 12 12 12 12 12 12 12	3,365 110 459 2566 5 91 702 940 914 996 814 996 814 996 814 996 814 996 814 996 814 996 814 996 816 916 916 917 925 816 916 917 925 816 916 917 926 816 916 917 926 816 916 917 926 816 916 916 917 926 816 916 917 926 816 916 916 916 916 916 917 926 816 916 916 917 926 816 916 916 917 926 816 916 916 917 926 816 926 816 94 926 816 94 926 816 94 94 94 956 816 94 956 816 94 956 816 96 816 96 816 96 816 96 817 96 816 96 816 96 816 96 816 96 816 906 817 816 96 816 96 816 96 816 906 817 816 906 817 816 906 817 816 906 817 816 906 817 816 906 817 816 906 817 816 816 906 817 816 816 906 817 816 816 916 816 816 816 816 816 816 816 8	307 782 45 99 523 2 1, 567 696 694	5, 656 874 8, 862 2, 675 2, 881 996 2, 2, 881 996 2, 2, 881 996 2, 2, 881 996 2, 321 1, 257 1, 836 935 1, 241 1, 257 1, 830 1, 183 890 1, 183 8, 188 8, 188	80 6 338 42 97 4, 723 259 28 49 336 168 188 188 183 774 158 885 885 859 188 188 188 274 737 737 737 737 737 737	1,02A 119 120 249 131 387 719 500 1,328 350 	$\begin{array}{c} 183\\ 13\\ 261\\ 42\\ 33\\ 122\\ 174\\ 271\\ 509\\ 110\\ 376\\ 179\\ 150\\ 922\\ 214\\ 60\\ 543\\ 228\\ 616\\ 399\\ 222\\ 214\\ 610\\ 344\\ 772\\ 772\\ 772\\ 779\\ 364\\ 7\\ 192\\ 188\\ 1, 151\\ 22\\ \end{array}$	264, 523 27, 300 264, 700 113, 980 148, 960 157, 700 401, 850 419, 000 402, 025 295, 650 160, 900 131, 245 125, 450 200, 525 128, 100 184, 800 184, 800 184, 800 251, 025 861, 515 183, 060 221, 600 75, 200 198, 550 100, 000 1, 727, 660 103, 560	59, 100 26, 110 171, 100 40, 700	$\begin{array}{c} 24,926\\ 4,900\\ 29,175\\ 19,925\\ 21,850\\ 24,800\\ 177,859\\ 48,100\\ 67,575\\ 70,000\\ 103,595\\ 71,076\\ 41,700\\ 26,785\\ 24,050\\ 44,900\\ 28,610\\ 30,000\\ 38,350\\ 45,260\\ 35,420\\ 35,$	38, 988 3,000 21,137 11,105 19,200 10,800 47,342 26,337 36,815 26,444 27,600 21,180 14,725 13,325 14,225 15,225 14,225 14,225 14,225 15,255 120,455 1
Latah County Bear Creek preciset		848,436 14,412	175,922	\$,007	\$6, 168 276		3, 916	25, 561		12, 788	21, 961, 837		2,004,255	1, 837, 587
Bevil presidet. Corra precinct. Corra precinct. Deary precinct. Bast Moscow precinct. Farmington precinct. Farmington precinct. Harvard precinct. Harvard precinct. Harvard precinct. Kendtick precinct. Lindon precinct. Lindon precinct. North Troy precinct. North Troy precinct. Path precinct. Path precinct. Path precinct. Southast Moscow precinct. Southast Moscow precinct. Toras Ridge precinct. Thora Creek precinct. Thora Creek precinct. South Troy precinct. South Troy precinct. South Troy precinct. Toras Ridge precinct. Thora Creek precinct. View Moscow precinct. View Moscow precinct. View Moscow precinct. New Moscow Preci	16 881	2, 145 14, 470 16, 465 18, 158 8, 313 12, 769 9, 929 2, 269 13, 269 14, 459 13, 269 14, 459 14, 429 14, 449 14, 429 14, 429 14, 429 14, 429 14, 428 11, 7, 448 6, 112, 124 13, 148 13, 148 13, 148 13, 148 14, 429 14, 428 14, 428 13, 448 13, 7, 448 14, 7, 448 14, 7, 448 14, 7, 448 14, 7, 448 14, 7, 448 15, 7, 7,	118 7,009 8,704 7,742 4,734 4,724 18,042 2,068 6,452 2,068 6,452 6,452 6,452 6,452 6,452 6,452 6,452 6,452 6,516 13,709 6,516 13,709 7,000	214 410 27 146 113 8 21 40 154 40 154 40 135 23 40 137 23 137	60 660 1,866 667 412 1,596 867 145 225 860 145 255 544 2,006 125 544 2,006 125 544 2,006 125 544 2,006 125 544 2,006 145 545 225 544 2,006 145 255 544 2,006 145 255 544 2,006 145 255 544 2,006 145 255 544 2,006 145 255 544 2,006 145 255 544 2,006 145 255 544 2,006 145 545 2,006 145 2,006 145 2,007 145 2,006 145 2,007 1,051 2,007 2	42 391 309 326 326 335 498 408 408 408 408 408 408 408 408 409 333 211 1511 55 823 400 401 67 853 400 853 400 853 400 853 400 853 400 853 853 853 853 853 853 853 853 853 853	1,452 4,671 3,974 7,190 2,045 2,045 2,045 1,043 2,455 1,643 2,454 1,178 3,909 5,386 1,082 1,643 2,457 8,202 1,643 2,457 1,643 2,457 1,643 2,457 1,643 2,457 1,643 2,457 1,643 2,457 1,643 2,577 1,578 2,577 1,578 2,577 1,578 2,577 1,578 2,577 1,578 2,577 1,578 2,577 1,578 2,577 1,578 2,577 2,577 1,578 2,577 1,578 2,577 1,578 2,5777 2,577 2,577 2,577 2,577 2,577 2,577 2,577 2,577 2,577 2,577	121 394 1,873 530 4,044 2,322 3,656 63 64 73 73 73 565 5 5 5 5 5 5 5 5 5 5 5 5 5 5 5 5 5	$\begin{array}{c} 50\\ 900\\ 387\\ 551\\ 834\\ 553\\ 410\\ 71\\ 184\\ 124\\ 888\\ 184\\ 184$	10 384 1, 282 317 167 96 794 863 89 540 433 702 260 251 - 587 382	$\left \begin{array}{c} 698, 800\\ 57, 520\\ 736, 410\\ 904, 910\\ 712, 650\\ 666, 035\\ 821, 784\\ 2, 707, 315\\ 461, 140\\ 02, 400\\ 896, 300\\ 680, 750\\ 664, 900\\ 680, 750\\ 664, 900\\ 681, 908\\ 894, 677\\ 1, 92, 200\\ 651, 968\\ 884, 677\\ 779, 810\\ 92, 200\\ 617, 970\\ 898, 940\\ 1, 567, 670\\ 1, 001, 500\\ 323, 395\\ 1, 674, 834\\ 682, 650\\ 323, 395\\ 1, 674, 834\\ 682, 650\\ 323, 395\\ 1, 674, 834\\ 662, 050\\ 323, 395\\ 1, 674, 834\\ 662, 050\\ 323, 395\\ 1, 674, 834\\ 662, 050\\ 323, 395\\ 1, 674, 834\\ 662, 050\\ 323, 395\\ 1, 674, 834\\ 662, 050\\ 323, 395\\ 1, 674, 834\\ 662, 050\\ 323, 395\\ 1, 674, 834\\ 662, 050\\ 323, 395\\ 1, 674, 834\\ 662, 050\\ 323, 955\\ 1, 674, 834\\ 1, 674, 1, 1, 1, 1, 1, 1, 1, 1, 1, 1, 1, 1, 1,$	26,000 174,090 175,300 155,040 175,150 99,400 311,222 74,300 134,050 149,100 64,600 776,750 202,760 224,650 110,100 134,055 270,550 110,000 234,650 110,000 234,650 110,000 234,650 24,550 270,550 110,000 233,290 0,900 233,290 133,250	66, 050 37, 250 39, 375 104, 700 120, 025 108, 550 11, 900 115, 276 54, 850 83, 920 114, 325	40, 502 74, 875 129, 940 68, 450 30, 076 163, 839 49, 055

¹ Coour d'Alene, Pleasant Valley, and Sherman precincts.

NUMBER OF FARMS, FARM ACREAGE, AND SPECIFIED FARM VALUES, BY COUNTIES AND MINOR CIVIL DIVISIONS: 1930-Continued

		ALL I	AND IN FAI	RMS, AP	RIL 1, 1930	, CLASSI	IED ACCO	RDING TO	USE IN IS	929	SPECIFIE	D FARM VAI	UES, APRIL 1	, 1930
COUNTY AND MINOR CIVIL DIVISION	Num- ber of farms A pril 1, 1930	All land in farms	C Crops har- vested	rop land Crop failure	l Idle or fallow	I Plow- able	vasture la Wood- land	.nd .All other	Wood- land not used for pasture		Farm land and buildings	All farm buildings	Farmers' dwellings	Farm imple- ments and ma- chinery
		(acres)	(acres)	(acres)	(acres)	(acres)	(acres)	(acres)	(acres)	(acres)	(dollars)	(dollars)	(dollars)	(dollars)
Lemhi County	541	163, 785	48, 756	648	1,716	1, 872	10, 058	71, 295	396	29, 046	5, 103, 024	905, 023	536, 640	473, 847
Baker precinct	49	21, 144 170	7, 299 29		360		2, 011 25	6, 665 113	40	4, 769	668, 930 10, 500	92,000 3,275	51, 805	66, 615 1, 570
Baker precinct Blackbird precinct Brooklyn precinct Carmen precinct Depot precinct	41 50 37	9,657 10,822 8,107	3,208 3,759 3,108	212 55 47	5 60 35	175 100 125 120	460 1, 271 1, 305	4, 604 2, 985 2, 295	20 220	993 2, 572 972	469, 450 529, 318 376, 240	110, 350 103, 650 71, 400 70, 500	2, 425 74, 025 58, 655 43, 150 38, 900	29, 775 60, 531 25, 900 30, 185
Depot precinct	29 12 9	10, 801 858 6, 426	3, 575 343 453	15 	191	120	952 220	4,470 178 5,722	Б	1,478 112 251	381, 400 51, 250 79, 100	15, 300 7, 325	8,850 5,450	8, 250 3, 525
Iron Creek precinci	20	5, 588 24, 793	1,417 6,002	$13 \\ 205$	487	60 448	133 676	503 12,032	9	3, 453 4, 943	122, 400 453, 755	23, 075 69, 875	16,725 38,650	16,020 42,627
Leesburg precinct	6 8	511 587	161 305		10		7 61	336 102		79	26, 400 33, 500	4,400 4,350	3, 270 2, 665 1, 650	805 1, 710
Nicholia precinct	6 24 32	2, 413 3, 895 11, 735	255 966 4, 214	7	62 9	11 67	782 760	2,060	51	98 868 1,328	21, 500 151, 100 347, 433	2, 950 37, 350 42, 875	23, 150 29, 600	2, 400 17, 450 30, 355
Patterson precinct	17 54	4, 360 6, 870	1, 939	60 11	9 47	150	122 277	5, 357 1, 642 3, 642	20 1	427	111, 200 405, 410	13, 175 83, 950	9,550 50,125	10, 450 39, 860
Singiser precinct Spring Mountain precinct	8	1, 330 2, 375	321 520	5	50 60	30		942 1, 708		12 57	33, 200 38, 000	6, 800 3, 340	3,400 1,620	2, 645 1, 980
Junction precinct. Leesburg precinct. Mineral Hill precinct. Noble precinct. Pahsimari precinct. Patterson precinct. Salmon City precinct. Singiser precinct. Spring Mountain precinct. Uyses precinct. Yearianville precinct. Yealianket precinct.	4 72	151 30, 415	36 8,448 152	18	340	455	55 894	24 14, 197		36 6,063 10	9,000 766,938 17,000	1, 500 130, 683 6, 900	775 68, 450 3, 750	680 78, 114 2, 400
		777					45	570	1 047		10, 622, 737	1, 151, 925	580, 495	730, 110
Lewis County		9, 178	96, 195	1, 100	34, 831 279	5, 541 264	21, 856 188	45, 779	1,057	7,715	408 400	58, 900		40, 635
East Nez Perce precinct	. 85	27, 954 27, 337	15, 302 12, 851	10	6, 605 5, 612	2, 221 334	553 2, 824	2, 638 2, 200 3, 671	205	858 2,045	1, 622, 645 1, 628, 990 659, 300 368, 820	191, 670 153, 915	26, 450 98, 910 77, 180	122, 485
Fletcher precinct	24	13,795 22,050	6, 451 4, 156	130 20	2, 752 898	878 82 107	179 2, 514	2, 593 14, 160	240	572 220	659, 300 368, 820 292, 140	53, 150 50, 015 38, 200	24, 700 24, 570 30, 625	56, 751 26, 565 20, 505
		7,959 19,276	2, 071 10, 274 6, 019	6 394	757 3, 963 2, 624	147	830 24 3, 117	4,047 3,946 2,669	30 75	134 498 205	1, 201, 500 588, 600	99, 965 65, 600	I 51 725 1	65, 927
Reubens precinct	- 37 - 20 - 40	14,788 6,068 13,346	3, 164	121	2 453	80 135 214	1, 015 2, 149	2,668 738 1,588	40 70	499 384	337, 080 674, 690	34, 790 91, 860	20, 700 38, 980	41, 185 20, 420 45, 995
Morrow precinct Reubens precinct Russell precinct West Nez Perce precinct Winchester precinct	40 79 88	28,476 23,847	15, 605 8, 465	180 229	6, 333 2, 199	307 772	1, 740 6, 723	3, 310 4, 220	160 90	841 1,149	1, 761, 850 988, 722	182, 350 181, 510	82, 375 20, 700 38, 980 78, 250 76, 030	115, 767 70, 185
Lincoln County 1		63, 173	23, 892	6, 184	5, 541	2, 210	392	14, 811	137	10,006	3, 391, 075	723, 124	383, 140	353, 687
Districh precinct	70	9,895 7,764 27,227	4, 003 3, 548	1,404 547	908 471	239 764	5	1, 902 811	5	1,434	606, 150 454, 305	147, 275 100, 374 285, 200	76, 800 51, 600	68, 765 41, 052
Dietrich precinct North Shoshone precinct Richfield precinct Shoshone precinct	142 57	27, 227 18, 287	9, 934 6, 407	3, 566 667	908 471 2,650 1,512	187 1,020	244 143	6, 938 5, 165	132	3, 581 3, 373	454, 305 1, 290, 510 1, 040, 110	285, 200 190, 275	159, 430 95, 310	151, 422 92, 448
Madison County	1, 079	213, 362	105, 182	6, 207	47, 041	5, 453	3, 834	20, 708	798	24, 139	10, 308, 277	1, 520, 035	946, 245	1, 130, 628
Archer precinct Canyon Oreek precinct	- 111 - 89	12,365 39,936	7,047	399 940	1,840 12,840	350 1,380	157 571	688 2, 953	517	1, 367 4, 712 2, 432	789, 807	147, 375 67, 275 81, 325	81, 575 34, 000 12, 825	90, 359 186, 875 79, 060
Herbert precinct	- 83	18,837 7,981	16, 540 8, 580 4, 077 8, 583	69 225	5, 625 81 879	291 1, 824	400 2 545	1, 680 1, 409 4, 412		2,432	426, 240 675, 370 1, 370, 620	128, 615 235, 750	12, 325 82, 660 132, 225	53, 830 113, 664
Independence precinct Lyman precinct Moody precinct	70	18,016 19,337 51,516	9, 247 26, 772	3, 320 819	4, 237 16, 424	348	329 466	979 1, 884	50	827 4,783	953,060 1,561,245 888,800	135, 050 153, 975	71,450 93,140	75, 550 205, 990
		10,909	5, 641 1, 959	36	235	162 56	10	2, 518 280		2, 552 295	331, 180	100, 725 53, 200	72, 325 37, 600	83, 825 20, 500
Rexburg precinct 2 Rexburg precinct 3	- 48 - 37	3,122 9,076	2, 172 4, 193	25 95 2 187	112 3,859	134	4	75	21	579 929	346, 250 270, 185	71, 045	54,675 3,975 87,050	29,726 20,750 62,540
Rathurg precinct 1 Rexburg precinct 2 Rexburg precinct 3 Salem precinct Sugar City precinct Thornton precinct	- 69 - 84	5, 391 7, 686	3, 183 4, 083 3, 105	187	158 615 136	160 248 132	12 1, 338	1, 247 1, 917 666		. 641 614 850	543, 165 906, 260 523, 060	71, 045 11, 250 124, 530 182, 325 76, 995	133, 350 49, 895	59, 503 48, 456
		6,317	46, 366	52	3,701	5, 305		2, 071		1	7, 799, 198	1, 791, 785	1, 238, 785	838, 460
Minidoka County		69,955 9,176	5, 860	55	3, 701	42		496		2, 401	825, 050 611, 705			1
Acequia precinct Emerson precinct Heyburn precinct Minidoka precinct	- 65 - 159	6,084 10,896	3, 674 6, 951	6	332	530	5	247 222	1		611, 705 1, 109, 650	208, 550 138, 400 240, 200	73, 525	61, 533 112, 075
		2,250 13,555	9,692	125	1,120	1.064		34		2, 611	8, 200 1, 459, 773	3, 500 223, 260 189, 070	152,725	1, 200
Rupert precinct 1 Rupert precinct 2 Rupert precinct 3	- 92 - 156	4,115	8, 087 6, 447	87	31 1,458	292 1,423 578		121 369 36		. 529	1, 109, 650 8, 200 1, 459, 773 702, 940 1, 186, 970 1, 006, 650 881, 260	303, 000 253, 055	213, 680 182, 825	86, 699 61, 533 112, 075 1, 200 140, 215 72, 050 134, 740 124, 290 105, 646
Rupert precinct 3	117	7, 135 6, 431	5, 366 5, 009	34 15	210 57	317	8	26		1 000	881, 260	232, 750	169, 350	105, 646
Nez Perce County		417, 901	137, 174	1, 251	52, 351			169, 163			17, 872, 985			1, 428, 484
Prec. 1, Arrow Prec. 2, Chesley Prec. 3, Culdesac	- 35 - 48	10, 164 14, 041	3, 406 7, 716	1	685 1,379	411	1,427	5, 837 1, 794 7, 167	160 102 587	131 1, 211 945	397, 703 628, 900 1, 179, 735	50, 725 91, 000 161, 025	87,950	40, 910 47, 74 69, 42
		25, 026 39, 337	9,944 762	100	4, 177 140 2, 733		4,810	26, 947	6, 632	2,753	842,780 1,157,065	36, 250	19,575	12,65
Prec. 5, Gifford, Prec. 6, Hatwai. Prec. 7, Lapwai. Prec. 8, Leland, Prec. 9, Lepore	92 37 83	27, 104 9, 282 23, 350 25, 540	13, 919 1, 552 8, 775 14, 728	30 35 15	679	1, 173	1	4,888	167	- 955 814	634 054	1 115,200	73,300	81,70 90,63
Prec. 8, Leland Prec. 9, Lenore Prec. 14, Lewiston, Fifth Prec. 15, Lewiston, Sixth	- 106 - 71 - 27 - 3	23, 350 25, 540 21, 278 8, 096	14, 728	355	1,231	479 57 85	1.810	6.520	278	749 482		189, 750 92, 850 96, 920 7, 500	92.170	50.98
Dana Mi Mi			3, 108	110	2, 992		5			. 115				

¹ No farms in Kimama precinct.

NUMBER OF FARMS, FARM ACREAGE, AND SPECIFIED FARM VALUES, BY COUNTIES AND MINOR CIVIL DIVISIONS: 1930—Continued

										0				
		ALL LA	ND IH PAR	ME, API	n. 1, 1930,	CLASSIV	TED ACCO	RDING TO	use in 19	29	SPECIFIEL	FARM VAL	UES, APRIL 1	, 1930
	Num- ber of farms April 1, 1999	All land in farms		op land Crop jallure	• • • • • • • • • • • • • • • • • • •	n Gener I Magandharnan Jahan add	wood- iand	_	Wood- land not used for pasture	All other land in farms	Farm land and buildings	All farm buildings	Farmers' dwellings	Farm imple- ments and ma- chinery
			vested			(acres)	(acres)	(acres)	(acres)	(aeres)	(dollars)	(dollars)	(dollars)	(dollars)
Nez Perce County— Continued. Pres. 16, Lewiston, Soventh	4	(acres) 1, 510	(acres) 246	(acres)	(acres) 780 182		6,000	480 8, 562		4	97,000 111,000 819,850	6,700 11,600 102,900	2, 600 7, 700 46, 600	6, 240 6, 300 91, 863
Constituted. Prec. 14, Lewiston, Saventh Prec. 18, Lewiston, Ninth Prec. 23, Myrtle Prec. 24, Proc. 27, Peck. Prec. 24, Rinnrock. Prec. 26, Southwisk. Prec. 26, Southwisk. Prec. 26, Southwisk. Prec. 26, Standing. Prec. 27, Tammany. Prec. 26, Webb. Prec. 30, Webb. Reat Orchards precinct West Orchards precinct West Orchards precinct Mether minor civil diva. (5) .	8 45 42 8 22 8 28 7 7 8 8 8 7 7 8 8 8 7 7 8 8 8 7 7 8 8 8 7 7 8 8 8 7 7 8 8 8 7 8 7 8 8 7 8 8 7 8 7 8 7 8 7 8 7 8 7 8 7 8 7 8 7 8 7 8 7 8 7 8 7 8 7 8 7 8 7 8	10, 179 19, 303 10, 222 7, 637 35, 679 8, 335 10, 266 6, 369 25, 611 13, 149 21, 543 6, 151 2, 784 525	278 2, 614 2, 6137 1, 8125 2, 7130 2, 7130 1, 975 8, 143 4, 467 8, 954 4, 467 125 8, 845 145	50 5 68 	1, 120 1, 138 305 9, 768 1, 269 1, 269 1, 269 712 5, 581 80 2, 775 3, 683 1, 208 495	177 284 63 1, 207 73 100 984 643 245 825 827 212 212 50	2,008 125 2,290 117 1,708 1,033 24 12 930 3,063 7	4,578 4,554 1,772 5,224 8,427 1,592 8,129 7,149 12,105 20,192 7,464 560 1,114 339		48	225, 700 225, 470 2, 180, 196 308, 195 450, 175 225, 100 1, 504, 720 81, 700 729, 425 1, 487, 900 3822, 050 11, 600	34, 775 55, 600 270, 175 23, 100 59, 750 41, 750 140, 200 10, 400 83, 200 65, 790 430, 895 116, 200 2, 950	10, 960 32, 600 109, 000 12, 525 36, 525 21, 810 80, 250 6, 500 40, 950 37, 255 305, 100 88, 400 2, 200 798, 040	26, 169 17, 520 161, 120 24, 001 45, 805 18, 920 183, 025 54, 065 127, 455 24, 055 24, 055
Oneida County	756	933, 519	192, 804	4, 552	71, 084	18, 855		118, 525	-	22, 554	8, 299, 892 868, 240	45,700	23, 650	69, 821
Arbon precinct Buist Precinct Cherry Creek precinct Curiew precinct Trailed precinct Haibrook precinct Malad precinct Malad precinct Precamination Precinct Precinct Samaria precinct Seeping Springs precinct Twin Springs precinct Twin Springs precinct	- 25 - 6 - 23 - 24 - 41 - 77 - 41 - 13 - 13 - 13 - 38 - 130 - 130 - 17 - 38 - 17 - 38 - 38 - 17 - 38 - 38 - 38 - 38 - 38 - 38 - 38 - 38	27, 128 5, 642 11, 278 14, 117 15, 547 18, 487 18, 517 19, 487 46, 292 11, 662 29, 212 15, 320 17, 065 19, 185 9, 794	6, 479 535 2, 949 3, 877 4, 196 11, 259 19, 645 2, 185 16, 134 3, 336 4, 000 7, 911 11, 633 5, 585 2, 844 4, 285 4, 199	282 70 1, 380 058 175 229 283 283 284 299 299 299 299 299 299 299 299 299 29	- 1,935 9,877 8,253 1,865 5,891 2,739 2,537 7,726 6,968 1,654 4,085	801 801 1,121 801 101	3 380 40 40 479 3 3 5 5 8 82	7,942 10,033 11,484 13,810 - 4,700 16,483 - 5,28 - 2,644 - 3,49 - 6,60	90 574 400	- 80 - 262 - 1,048 - 630 3,773 - 1,044 - 275 - 4,376 - 220 - 1,899 - 1,483 - 2,572 - 8,218 - 205 - 457	85,890 189,470 270,825 240,400 798,235 557,000 91,320 1,764,675 160,165 458,801 657,990 1,330,945 497,165 265,071 295,780	2, 250 40, 475 48, 950 74, 270 55, 085 12, 200 349, 400 12, 344 97, 950 50, 960 240, 640 02, 064 240, 640 24, 643 200 24, 645 24, 645 25, 645 24, 645 25, 645 24, 64524, 645 24, 64524, 645 24, 64524, 645 24, 64524, 645 24, 64524, 645 24, 64524, 645	1,440 11,825 26,150 26,150 26,150 26,150 26,150 26,150 26,900 22,26,900 27,490 9,125,900 9,125,900 9,147,450 10,325 10,675 10,675	5,400 20,150 31,050 88,078 73,140 163,898 82,051 42,265 58,860 102,326 42,616 40,900 39,350
Complete Complete	700	308, 585	48, 44	441	1,714	5, 89	5 708	211, 16	8 778			_		
Bruneau precinct Oastie Creek presinet Claytanis precinct Daily precinct Carbust precinct Carbust precinct Grauners precinct Grauners precinct Housels precinct Housels precinct Housels precinct Murphy precinct Creases precinct King HI preciset Murphy precinct Creases precinct Reprecise Murphy precinct Graune precinct Creases precinct	45 722 944 	5,007 1,073 11,864 22,481 11,304 3,464 4,311 7,427 18,477 17,969 1,409 7,277 12,164 1,404 4,444 4,444 28,044 1,25,06 1,2	2,476 2,81 1,331 1,289 1,289 1,289 1,289 1,289 1,289 1,69 1,59 1,69 1,69 1,69 1,69 1,69 1,69 1,69 1,6	3 24 5 1 5 1 6 1 7 5 8 4 9 21 44 5 9 2 44 5 9 1 9 2 44 5 9 1 9 1 10 1 12 2 132 2	1 160 0 160 0 100 0 100 0 100 0 100 0 100 0 100 0 234 0 168 8 829 0 50 0 50 0 150 10 150 11 7	3 1 3 8,92 5 17 3 27 4 18 0 10 8	3 9 3 3 5 11 5 11 5 14 5 5 5 5 5 5 5 5 5 5 5 5 5 5 5 5 5 5 5 5 5 5 	27, 327 10, 77, 727 10, 75 10, 95 10, 95 10, 95 10, 95 17, 95 12, 95 2, 95 2, 95 18, 95 18, 8	6 7 6 7 6 9 86 15 13 15 16 17 64 14 13	7 3, 166 22 396 4, 801 4, 800 4, 800 4, 800 4, 800 1, 811 2, 241 3, 845 97 1, 111 1, 84 4, 85 4, 85 3, 66 4, 85 4, 85 4, 85 4, 85 5, 85 1, 97 1, 14 1, 97 1, 90 2, 66 2, 66 2, 66 2, 66 3, 66 3, 66 4, 80 4, 80 5, 97 1,	1 107,500 687,466 206,965 78,400 261,251 8 261,251 8 261,251 8 78,300 9 221,911 9 221,911 9 83,100 4 486,104 4 146,137 7 366,300 00 775,850 221,911 146,137 4 486,100 4 146,137 100 075,850 2 10,606 177,115 93,966 2 173,665	$\begin{array}{cccccccccccccccccccccccccccccccccccc$	$\begin{array}{cccccccccccccccccccccccccccccccccccc$	1 8, 860 0 1.06, 460 0 1.5, 675 1.5, 675 5, 140 5 5, 140 5 5, 140 5 2.3, 655 0 1.7, 870 0 1.6, 710 0 1.6, 710 0 1.6, 700 0 6, 225 0 27, 550 0 1.6, 568 0 1.8, 544 0 2.8, 221 0 1.5, 705 0 1.5, 605 0 1.4, 600 0 1.5, 705 0 1.4, 600 0 1.5, 705 0 1.4, 600 0 1.8, 800 0 1.7, 960
Fayette County	in the second se	and the second s			1, 20 15 21			2 83,9 9 2,9		0 6,11 19 64				5 106.413
Pres. 1. Neath Payette Pres. 2. West Payette Pres. 3. South Payette Pres. 4. East Payette Pres. 5. North Fruitland Pres. 7. East New Plymouth Pres. 7. East New Plymouth Pres. 4. West New Plymouth Pres. 9. Willow		8 6,66 1 4,81 2 6,81 9 16,21	0 2,6 0 1,8 0 3,4 6 3,8 9 6,5 7 3,4	09 54 22 62	9 7 14 14 14 14 14 14 14 14 14 14 14 14 14	12 54 5 10 9 14 2 12 8	2 58 11	1,7 1,7 3 4,6 3 4 8 1,0	41 1 82 1 78 01 28 71 1		6 127,40 5 868,55 0 829,10 75 1,296,75 25 1,168,20 79 1,318,07 33 940,10	$\begin{array}{c ccccccccccccccccccccccccccccccccccc$	00 41, 70 45 143, 61 00 66, 95 50 294, 44 75 165, 27 75 210, 50 85 157, 42	0 5, 570 .0 73, 425 .0 29, 795 .0 129, 489 75 105, 718 .00 128, 749 .75 85, 340
Power County		13 800,71	row Film and an and a second	· · · · · ·	53 106, 2	81 15,9	1,1	67 91, 1	57 5	79 25,40	6, 826, 5	28 987, 7	74 495, 4	1, 077, 509
American Falls precinct Arbon precinct. Bonarza har precinct. Crystal precinct. Fairview precinct. Landing presinct. Little Creak precinct. Neally precinct. Pleasant Valley precinct. Rockland precinct. Rockland precinct.		4 76, 60 12 36, 34 15 14, 30 10 25, 60 14 14, 90 14 14, 90 10 26, 6 11 17, 90 10 26, 6 11 17, 90 10 14, 10 14 14, 90 10 14, 10 10 14, 10 10 14, 10 10 14, 10 10 14, 10 10 14, 20 10 14, 20 10 14, 20 10 14, 20 10 14, 20 10 14, 20 10 24, 20 100 24, 21 100 24, 22 100 24, 30 11 14, 10 12 24 13 25 14 26 15 24 15 25<	は、13,2 17 15 14 11 14 15 15 15 15 15 15 15 15 15 15 15 15 15	170 (175 1 781 848	6.7 4.9 18 10,5 28 0.5 6 5.0	90 1, 1 91 1 42 2, 1 96 4 96 4 80 1 53 1.1	190 3 149 178 7 130 139 197 193 193 193 193	8, 2, 14 2, 50 10,	45 195 381 195 381 108 042 042 042 2450 	2,0 41 00 4,5 1,77 70 1,77 806 2,5	31 745, 9: 25 176, 8: 05 417, 6: 25 452, 5: 41 640, 2: 24 560, 1: 48 289, 5:	26 103, 7 20 28, 4 25 49, 7 00 78, 1 00 89, 3 65 68, 3 17 71, 0 40 28, 5 60 118, 5 85 157, 9	50 43, 4 00 17, 7 50 30, 6 60 45, 8 50 37, 8 444 19, 9 970 44, 4 450 14, 0 550 50, 0 985 90, 9	50 125, 176 10 34, 060 75 84, 120 00 58, 350 15 77, 551 35 106, 998 15 63, 194 50 91, 020 50 130, 955

Precinsts 10, Lewiston, First; 11, Lewiston, Second; 12, Lewiston, Third; 13, Lewiston, Fourth; and 17, Lewiston, Eighth.

BUREAU OF THE CENSUS 141 10 LIBRARY 141 NUMBER OF FARMS, FARM ACREAGE, AND SPECIFIED FARM VALUES, BY COUNTIES AND MINOR CIVIL DIVISIONS: 1930—Continued

COUNTY AND MINOB CIVIL DIVISION ber far Ap 1 Shoshone County	Turn- er of trms ppril 1, 1950 105 36 36 37 7 10 36 36 37 7 19 9 9 9 9 9 9 9 9 9 9 22	All land in farms (acres) 22, 378 5, 838 8, 784 912 4, 583 62 2, 472 514 778 2, 104 382 400 549	Crops har- vested (acres) 3, 267 463 639 183 832 7 561	Crop land failure (acres) 178	l Idle or fallow (acres) 816 23		Pasture li Wood- land (acres)		Wood- land not used for pasture	All other land in farms	Farm land and buildings	All farm buildings	Farmers'	Farm imple- ments
Shoshone County	173 25 20 10 36 3 24 5 7 19 9 6 9 9 470	(acres) 22, 378 3, 838 3, 784 912 4, 583 62 2, 472 514 778 2, 104 382 400	har- vested (acres) 3, 267 453 639 183 832 7 561	failure (acres) 178	fallow (acres) 818 23	able (acres)	land	All other	used for	land in	and		dwellings	
Big Creek precinct	25 20 10 36 3 24 5 7 19 9 6 9 470	22, 378 5, 838 3, 784 912 4, 583 62 2, 472 514 514 778 2, 104 382 400	3, 267 453 639 183 832 7 561	178	816 23		(acres)		k					and ma- chinery
Big Creek precinct	25 20 10 36 3 24 5 7 19 9 6 9 470	5, 838 3, 784 912 4, 583 62 2, 472 514 778 2, 104 382 400	453 639 183 832 7 561		23	1, 572	E Contraction	(acres)	(астев)	(acres)	(dollars)	(dollars)	(dollars)	(dollars)
Gem preduct	36 3 24 5 7 19 9 6 9 470	8, 784 912 4, 583 62 2, 472 514 778 2, 104 382 400	639 183 882 7 561	8	23		8,829	1, 716	8, 224	2,776	835,652	375, 465	208, 580	119, 968
Cache precinct Cedron precinct Chapin precinct Clouren precinct			83 147 814 64 13 21	9 9 6 96 86 86	30 201 79 18 72 278 67 33 4 4	12 150 229 75 131 125 185 538 111 1 15	1,867 1,299 111 1,986 1.539 322 99 1,029 1,029 100 802 175	966 309 148 34 21 70 2 15 16 135	897 1,235 32 713 8 8 37 50 40 2 0 150	1, 620 122 864 8 53 16 13 5 20 20 20 35	85,700 85,825 44,200 165,000 136,167 80,100 21,200 118,415 68,000 29,215 36,330	23, 400 21, 750 20, 740 84, 000 11, 800 67, 000 6, 150 54, 850 81, 100 16, 700 20, 475	13,850 13,500 12,650 45,250 3,000 8,400 8,400 87,450 14,250 7,430 8,400	6, 915 9, 375 6, 630 24, 425 21, 700 9, 350 1, 315 20, 922 2, 026 11, 145 4, 515
Cache precinct	22	149, 053	65, 817	2, 973	23, 606	3,931	8, 504	36, 568	85	12, 619	4, 308, 937	670, 815	874, 525	554,910
Victor precinct	29 32 45 34 56 76 28 37 55 22	5, 950 7, 468 7, 738 13, 591 25, 480 7, 959 11, 209 33, 119 8, 660 10, 860 9, 619 7, 400	2, 855 3, 220 8, 852 6, 181 11, 481 3, 584 4, 895 13, 675 2, 974 5, 750 5, 157 2, 743	22 44 308 520 111 191 819 170 893 42 353	770 203 79 785 9,018 883 571 6,006 2,545 1,533 603 1,110	200 150 928 200 206 1, 570 157 95 480 125	70 105 41 	1, 570 2, 789 3, 326 4, 040 2, 681 2, 443 8, 165 7, 812 2, 176 2, 690 1, 630 2, 246	 35 	463 1,001 896 1,399 1,760 895 480 2,396 730 399 1,427 773	192, 085 276, 950 287, 820 419, 195 578, 015 270, 105 376, 407 711, 565 183, 080 353, 600 474, 715 185, 400	37, 725 37, 350 65, 020 63, 400 52, 400 79, 500 100, 500 22, 250 51, 400 83, 870 29, 800	22, 225 18, 700 37, 600 34, 150 24, 400 33, 460 44, 730 52, 495 14, 200 26, 350 48, 250 13, 975	23, 050 26, 880 28, 595 43, 435 101, 290 85, 920 45, 625 88, 295 24, 760 44, 425 50, 380 32, 255
Twin Falls County 1 2,7	, 785	804, 873	196, 223	2, 030	13, 599	15, 800	389	51, 420	317	25, 645	43, 366, 684	7, 315, 093	4, 818, 040	4, 082, 921
Berger precinct 2 Buhl precinct 1 Castleford precinct 1 Clover precinct 1 Deep Creek precinct 2 Hanson precinct 2 Hanson precinct 2 Marca precinct 1 Marca precinct 1 Marca precinct 1 More precinct 1 Thometz precinct 1 Twin Falls precinct 3 1 Twin Falls precinct 4 1 Twin Falls precinct 4 1 Twin Falls precinct 6 1	$\begin{array}{c} 29\\ 72\\ 220\\ 102\\ 160\\ 177\\ 181\\ 211\\ 157\\ 76\\ 211\\ 61\\ 115\\ 119\\ 93\\ 50\\ 96\\ 96\\ 145\\ 171\\ 50\\ 123\\ 126 \end{array}$	$\begin{array}{c} 5, 489\\ 14, 713\\ 18, 830\\ 12, 670\\ 21, 023\\ 17, 640\\ 12, 888\\ 18, 162\\ 12, 634\\ 21, 808\\ 16, 326\\ 9, 233\\ 16, 326\\ 16, 326\\ 16, 326\\ 16, 328$	$\begin{array}{c} 3,323\\ 8,000\\ 13,576\\ 10,181\\ 13,580\\ 14,940\\ 10,295\\ 10,342\\ 14,940\\ 10,295\\ 5,235\\ 10,846\\ 10,763\\ 9,409\\ 8,353\\ 8,238\\ 7,769\\ 1,099\\ 3,927\\ 3,050\\ \end{array}$	312 178 100 777 1111 399 492 9 9 37 	992 4,664 15 198 88 351 2326 4,473 91 224 99 250 250 250 250 2980 109 466 39 13 32 171	369 188 2,231 1,055 1,654 1,655 817 1,359 350 285 200 2852 497 1,019 1,019 1,019 2334	4 93 71 11 10 105 14 7 13 3	370 1, 381 1, 142 1, 399 1, 262 1, 222 1, 222 1, 222 1, 222 1, 222 1, 222 1, 222 5, 555 8, 884 6, 04 4, 703 2, 955 8, 884 6, 04 1, 703 3, 24 2, 90 2,	11 60 120 47 28 49 2 2 	$\begin{array}{c} 123\\ 308\\ 1, 849\\ 683\\ 1, 853\\ 1, 773\\ 1, 493\\ 1, 305\\ 2, 388\\ 2, 388\\ 2, 388\\ 2, 388\\ 2, 388\\ 1, 014\\ 2, 211\\ 642\\ 2, 257\\ 1, 531\\ 1, 531\\ 630\\ 528\\ 738\\ 898\\ 989\\ 390\\ 346\end{array}$	412,700 1,123,620 3,167,175 3,500,958 2,833,902 3,538,890 3,538,890 3,538,890 3,538,890 3,538,890 3,874,550 697,740 3,872,550 697,740 1,006,530 697,740 1,622,800 1,622,800 1,622,800 1,622,800 1,509,500 1,509,500 1,395,614	52, 200 149, 300 541, 700 456, 250 311, 305 761, 025 761, 025 761, 025 761, 025 761, 025 761, 025 761, 025 363, 560 95, 550 310, 325 310, 325 310, 325 301, 305 361, 562 304, 250 304, 325 304, 325	35, 800 93, 185 410, 930 334, 000 279, 550 319, 975 175, 905 506, 315 318, 240 86, 565 873, 875 67, 500 163, 710 180, 175 187, 225 259, 675 2294, 750 96, 150 247, 805 213, 280	60,000 119,495 181,622 218,315 365,687 352,160 144,877 373,266 306,255 131,097 309,792 37,555 206,067 177,134 163,275 165,160 217,600 217,600 217,600 217,600 217,600 218,855 36,850 36,855 97,219
	807	104, 027	32, 402	780	3, 6 91	16, 542	22, 657	23, 922	1, 327	2,706	1, 948, 358	491, 400	246, 375	235, 422
Arling predict	20 42 44 82 77 15 18 3	7, 482 13, 041 17, 621 4, 856 26, 692 24, 610 6, 809 2, 356 560	3,016 4,885 6,111 247 8,805 6,782 2,196 292 68	70 42 324 241 86 17	205 487 691 1,297 778 229 4	239 2,027 3,921 1,320 6,666 1,399 438 2	1, 790 3, 3,82 1, 922 2, 530 3, 270 7, 101 1, 902 460 300	2,044 1,934 4,420 705 11,245 1,727 670 1,032 155	70 938 199 100 20	118 294 486 54 283 1,116 327 13 15	186, 900 243, 580 323, 640 47, 600 431, 058 504, 180 132, 100 66, 300 13, 000	44,050 50,250 88,125 4,500 141,700 98,000 37,200 21,225 6,350	19, 150 24, 275 47, 225 2, 800 69, 075 51, 000 12, 350 15, 350 5, 350	18, 125 30, 517 57, 485 2, 825 46, 710 54, 935 16, 500 6, 925 1, 400
Washington County 1,0	064	412, 745	59, 365	2, 379	22, 441	19, 181	8, 509	287, 510	906	17,454	8, 054, 823	1, 887, 469	1, 191, 080	782, 065
Prec. 2, Hale 11 Prec. 3, West Weiser 12 Prec. 4, Weiser 12 Prec. 5, Middle Weiser 12 Prec. 6, Bast Weiser 12 Prec. 7, Mann Creek 12 Prec. 8, Minoral 14 Prec. 9, Minoral 14 Prec. 12, Henth 14 Prec. 13, Dirle 14 Prec. 14, Lower Crane 14	83 106 31 9 26 236 88 7 166 187 23 26 48 28	23, 273 32, 931 2, 923 344 15, 922 47, 408 32, 677 12, 483 41, 579 87, 885 14, 683 15, 781 56, 056 28, 800	3, 115 4, 088 775 48 1, 052 9, 593 5, 751 360 9, 972 12, 164 725 3, 887 5, 128 2, 748	57 58 4 40 1,050 104 551 230 20 165 105	118 475 441 80 131 3,288 2,083 2,083 2,421 57 5,072 3,049 1,233	877 628 819 18 480 3,011 1,700 4 3,468 3,468 3,468 3,468 3,677 1,805	1 09 4 242 2,263 70 860	19, 325 21, 606 1, 276 154 14, 201 26, 748 22, 372 11, 467 20, 546 66, 628 18, 732 4, 650 41, 966 22, 839	20 20 440 446	281 6,080 108 9 108 3,629 663 643 2,867 643 39 1,103 1,211 570	549, 510 931, 270 207, 100 109, 625 1, 900, 960 601, 915 68, 080 1, 052, 208 1, 453, 546 145, 800 235, 819 407, 630 221, 160	148, 350 219, 125 118, 650 12, 425 34, 365 402, 845 140, 655 11, 200 243, 825 243, 825 243, 825 295, 010 23, 700 45, 064 58, 395 44, 060	103, 920 139, 225 85, 675 11, 450 25, 975 815, 675 91, 230 4, 810 150, 685 170, 110 18, 700 22, 326 33, 515 17, 585	55,225 83,835 16,180 2,700 8,245 55,407 8,800 108,606 140,140 11,990 45,932 41,691 24,205
Yellowstone National Park (part of) 4														

¹ Bates and Brown Bear precincts. ²No farms in Twin Falls precincts 1 or 2.

Bernard, Cinnabar, and Yellow Pine precincts.
 No farms in that part of Yellowstone National Park in the State of Idaho